1. Phase I Environmental Site Assessment for 2250 Seymour Avenue completed by Apex Companies – March 3, 2016

PHASE I ENVIRONMENTAL SITE ASSESSMENT

conducted on

Cincinnati Gardens 2250 Seymour Avenue Cincinnati, Hamilton County, Ohio 45212

March 3, 2016

Prepared for:

Port of Greater Cincinnati Development Authority 3 East Fourth Street, Suite 300 Cincinnati, OH 45202

Prepared by:



Apex Companies, LLC 155 Tri-County Parkway, Suite 250 Cincinnati, Ohio 45246

Apex Job No: 1200576

Table of Contents _____

EXEC	UTIVE	SUMMARY	ii					
1.0	INTR	INTRODUCTION						
	1.1	Purpose	1					
	1.2	Scope of Services	1					
	1.3	Significant Assumptions	1					
	1.4	Limitations and Exceptions	2					
	1.5	Special Terms and Conditions	3					
	1.6	User Reliance	3					
2.0	SITE	DESCRIPTION						
	2.1	Site Location and Ownership	5					
	2.2	Site and Vicinity General Characteristics	5					
	2.3	Current Site Use and Improvements	5					
	2.4	Current Use of Adjoining Properties	6					
3.0	USEF	R PROVIDED INFORMATION	7					
4.0	REC	ORDS REVIEW	8					
	4.1	Standard Environmental Record Sources	8					
	4.2	Additional Environmental Record Sources	10					
	4.3	Environmental Liens and AULs	14					
	4.4	Physical Setting Sources	15					
	4.5	Historical Use Information	15					
5.0	SITE	RECONNAISSANCE	22					
	5.1	Methodology and Limiting Conditions	22					
	5.2	Observations	22					
6.0	INTE	RVIEWS AND REGULATORY AGENCY FILE REVIEWS	26					
7.0	OPIN	IONS, CONCLUSIONS, AND DATA GAPS	28					
8.0	SIGN	ATURES AND EP STATEMENT	34					
	8.1	Statement of Responsible Environmental Professional	34					
	8.2	Qualifications of Environmental Professionals and Site Assessor						
9.0	REFE	RENCES	35					
10.0	TERM	/INOLOGY	36					



FIGURES

Figure 1 Site Location
Figure 2 Site Plan
Figure 3 Site Layout

APPENDICES

Appendix 1	Figures
Appendix 2	Representative Site Photographs
Appendix 3	ASTM Questionnaire and Other Documentation Provided by User
Appendix 4	Prior Reports
Appendix 5	Environmental Database Report
Appendix 6	Historical Documentation
Appendix 7	Agency Documentation
Appendix 8	Environmental Professional and Site Assessor Qualifications



EXECUTIVE SUMMARY

Apex Companies, LLC performed a Phase I Environmental Site Assessment (Phase I ESA) of the Cincinnati Gardens located at 2250 Seymour Avenue, Cincinnati, Hamilton County, Ohio 45212 in general conformance with the scope and limitations of ASTM Practice E1527-13 and additional terms and conditions required by contract with the Port of Greater Cincinnati Development Authority.

The Site consists of four parcel of land (Parcel Nos. 120-0004-0001-00, 120-0004-0003-00, 120-0004-0062-00, and 120-0004-0063-00) totaling 19.408 acres in size, currently owned by Cincinnati Gardens LLC., and located in an area of mixed residential, commercial, and industrial development. The Site is bisected by Seymour Avenue, which runs northwest to southeast. The western portion of the Site is improved with two asphalt paved parking lots utilized by customers of the Site. These parking lots are bisected by a tributary of the Mill Creek. The southwestern parking lot was occupied by what appeared to be roll-off dumpsters and tractor trailers and trailer containers. The eastern portion of the Site is improved with the existing Cincinnati Gardens arena, auxiliary skate building, and associated asphalt parking, concrete sidewalks, and landscaped areas. The easternmost portion of the Site east of Carthage Court is improved with a gravel paved parking lot. The Site is accessible from multiple entrances along Carthage Court, one entrance along Langdon Farm Road to the north, and multiple entrances along Seymour Avenue.

According to historical documentation reviews for this assessment, the Site was improved with the existing Cincinnati Gardens Arena in 1943 with the auxiliary skate building added to the southern side of the Arena sometime between 1961 and 1962. According to the circa 1948 photograph observed at the Site during the site reconnaissance, the easternmost gravel lot was once improved with what appears to be a former automotive sales facility in 1948 and a filling station in 1950. Surrounding properties to the north, east, and south have been improved with commercial/industrial properties including a gasoline station (existing Seymour Sunoco) to the north, a bulk oil station formerly identified as Arrow Petroleum Co. (existing Mike's Automotive) to the east of the Site, Smith Electrochemical Co. formerly a deburring, plating, and glue manufacturing facility to the southeast of the Site, automobile sales and service facilities to the south of the Site, multiple industrial properties beyond the railroad line to the east, and residential properties beyond the western Site parking lots to the west.

The Findings and Conclusions of our Phase I ESA are summarized below. Please refer to the entire report and appropriate Report Section for additional details regarding our findings.



	FINDINGS AND CONCLUSIONS SUMMARY							
Report Section		Further Action?	De Minimis Condition	REC	HREC	CREC	ASTM Non- Scope Condition	Comments
3.0	User Provided Information							
4.1	Standard Environmental Record Sources (Databases)	Yes – 1), 2), 5) Not at this time – 3), 4), 6)		1), 2), 3), 4), 5), 6)				1) Upgradient and adjoining east auto repair and gasoline stations 2) Upgradient and adjoining east Mike's Automotive/former bulk oil station 3) Upgradient Seymour Sunoco 4) Upgradient WRI/Fenton Rigging 5) Upgradient Former Barrows Corp. 6) Upgradient Hilton Davis, Co.
4.2	Additional Environmental Record Sources	Yes – 1), 2), 5), 12), 13) Not at this time – 3), 4), 6)		1), 2), 3), 4), 5), 6), 12), 13)				1) Upgradient and adjoining east auto repair and gasoline stations 2) Upgradient and adjoining east Mike's Automotive/former bulk oil station 3) Upgradient Seymour Sunoco 4) Upgradient WRI/Fenton Rigging 5) Upgradient Former Barrows Corp. 6) Upgradient Hilton Davis, Co. 12) Upgradient adjoining auto repair facilities 13) Upgradient Smith Electrochemical Company
4.5	Historical Records Sources	Yes – 8), 9), 10)		8), 9), 10)				8) Upgradient Former Machine Shop 9) Deburring, plating, and glue mfg 10) Former onsite gasoline filling station
5.0	Site Reconnaissance	Yes – 11) No – 14)	14)	11)				11) Generator oil staining 14) Forklift floor staining
6.0	Interviews and Regulatory Agency Files	Yes - 7)		7)				7) 10,000-gallon heating oil UST

REC - Recognized Environmental Condition

HREC - Historical REC

CREC - Controlled REC

BER - Business Environmental Risk

See Section 10.0 for Terminology



- 1) Several adjoining facilities to the east and southeast of the Site along Carthage Court are identified on the EDR US Historical Auto Stations database, including Kestler J WM at 8382 Carthage Pike (1925-1930), Ohio Refining Co at 7447 Carthage Pike (1925-1930), Midvale Garage Co T at 7450 Carthage Pike (1920), Suburban Oil Station at 7440 Carthage Pike (1925), and Kentucky Independent at 7436 Carthage Pike (1930). All of these historical facilities are identified as gasoline/automobile filling stations or as automobile garages. Apex also consulted the 1950 and 1981 Sanborn Maps for the Site which identify a Filling Station east of the Site at the intersection of Carthage Court (former Seymour/Carthage Avenue) and Langdon Farm Road (1950 Sanborn Map only) as well as a Bulk Oil Station (1950 and 1981 Sanborn Maps) with as many as nine (9) underground and/or above ground storage tanks. Due to their age, none of these facilities are listed on the Ohio Bureau of Underground Storage Tank Regulations (BUSTR) database. Apex interprets the general historical use of adjoining properties immediately to the east of the Site as automobile garages and gasoline/automobile filling stations and the presence of multiple bulk storage tanks as late as 1981 as a REC to the Site.
- 2) The adjoining facility to the east of the Site at 5930 Carthage Court is identified in the EDR database report as Arrow Petroleum Co. (1952) and as Mike's Automotive/Car Co. from 2001 2012. This facility was also observed as Mike's Automotive and an automobile storage/salvage lot during the site reconnaissance for this Phase I ESA. The photograph observed from 1948 of the Site and adjoining properties shows this adjoining facility as the same building with an automobile sales lot. Evidence of the gasoline dispensers on the northwestern corner of the Mike's Automotive building underneath the building's canopy was observed during the site reconnaissance and in the 1948 photograph. USTs of this age were typically installed beneath the building's canopy and beneath the dispensers. Based on the intact condition of the concrete underneath the building's canopy, it was not clear whether these USTs have been removed or not from this adjoining facility. This facility was also shown in the 1950 and 1981 Sanborn Maps to be a bulk oil station with seven gasoline and kerosene USTs. Apex interprets the presence of this former gasoline station, bulk oil station, and automotive repair garage since at least 1948 as a REC to the Site.
- 3) The facility to the north of the Site at 2098 Seymour Avenue is identified on the EDR database report as Bernhardis Sunoco Service Station (1952), Triangle Sunoco (1958), Daves Sunoco Service (1964), Swifton Sunoco Service (1969 to 1979), Compton Sunoco (1989), and Seymour Sunoco from 2000 to present. This facility is listed on the EDR US Historical Auto Stations, RCRA NonGen/NLR, FINDS, OH UST, OH Archive UST, and OH LUST databases. The RCRA NonGen/NLR database lists the waste generated at the facility as D001 ignitable waste with no violations found. The OH UST database identifies this gasoline station as having three currently in use underground storage tanks (USTs) including a 15,000-gallon gasoline (UST), a 6,000-



gallon gasoline UST, and a 4,000-gallon diesel UST. In addition, four historical USTs are identified as having been removed from the facility, including a two 6,000-gallon gasoline USTs and a 6,000-gallon diesel UST removed in November 2007, and a 550-gallon used oil UST removed in January 1999. The OH LUST identifies three former releases at the facility, including a release in December 1998 that received a No Further Action (NFA) status, a release in January 1999 that received a NFA status, and a release in January 2008 that is still being investigated. This active gasoline station is located at a similar elevation to the Site and is cross gradient based on anticipated groundwater flow to the west. Based on the regulatory status of this adjoining gasoline station and on the close proximity of the facility to the Site (approximately 100 feet north), Apex interprets this facility as a REC.

- 4) The adjoining facility to the northeast of the Site across Langdon Farm Road at 2150 Langdon Farm Road is identified as WRI, Inc. and Fenton Rigging Company on the OH Archive UST, OH LUST, OH UST, RCRA-SQG, and FINDS databases. The RCRA-SQG database identified hazardous waste generated at this facility including D001 ignitable waste, D002 corrosive waste, D003 reactive waste, and D026 cresol. No violations are reported for this database listing. The OH Archive UST database lists this facility with three previously removed USTs, including a 10,000-gallon gasoline UST removed in August 1998, and a 6,000-gallon gasoline UST and a 10,000-gallon diesel UST removed in September 2010. No currently in use USTs are identified on this or the OH UST database. The OH LUST database identified two former releases, one on September 1998 which has received NFA status and the other on September 2010 which is listed as being currently under investigation in a Tier 1 Notification. Based on the regulatory status of this facility and the location of this facility upgradient from the Site, Apex interprets this facility as a REC.
- 5) The adjoining facility, upgradient and approximately 200 feet to the east of the Site across the railroad line at 2205 Langdon Farm Road, is identified on the OH LUST, US Brownfields, and OH DERR databases as Former Barrows Corp. The US Brownfields database identifies this facility as an ACRES facility with a Supplemental Assessment having been completed in 2013. The OH LUST database identifies one historical release from this facility in June 1990 with a subsequent NFA status. The OH DERR database lists this facility in the Site Assessment program, but does not identify a date. Apex requested additional information for this facility from the Ohio DERR personnel. As of the date of this report, no additional information has been received for this facility. Based on the regulatory status of this facility and the facility's location immediately adjoining east and upgradient of the Site, Apex identifies this facility as a REC.
- 6) The adjoining industrial facility, upgradient and approximately 200 feet to the east of the Site



across the railroad line at 2235 Langdon Farm Road, is identified on the OH Archive UST, OH UST, OH LUST, CERCLIS-NFRAP, CORRACTS, RCRA-TSDF, RCRA-LQG, US Institutional Control, US Financial Assurance, 2020 Corrective Action, TRIS, RAATS, OH Financial Assurance, OH HIST LF, TSCA, OH DERR, OH Spills, and OH Airs databases as Hilton Davis, Co., Noveon Hilton Davis, and Emerald Materials Hilton Davis. This facility is identified on the CORRACTS database as a synthetic dye and pigment manufacturing facility. Multiple hazardous waste streams are identified as being generated at this facility with multiple notices of violation. UST/LUST database listings document one 2,000-gallon gasoline UST previously removed in 1991 and two releases, one in October 1989 and the other in August 1991, both with NFA status. The facility also operated as a former chemical landfill of approximately 4 acres, closed in 1985, and located 0.4 miles east of Seymour Avenue. Maps provided by the Cincinnati MSD and included in Appendix 7 show a sewer lateral labeled as originating from the Hilton Davis property and passing south of the Site, then crossing onto the Site bisecting the western parking lot. Multiple hazardous waste streams were documented on the Hilton Davis property and were possibly transported through these sewer laterals, potentially impacting the Site. Additional information provided in the databases includes notes stating that migration of contaminated groundwater is under control at the facility and that this contaminated groundwater will be monitored for confirmation, current human exposures under control. Based on the regulatory status of this facility and the location of portions of this facility approximately 200 feet upgradient from the eastern property boundary, Apex interprets this industrial facility as a REC for the Site.

- 7) Mr. Jerry Henderson, Site Maintenance Supervisor, noted that a 10,000-gallon heating oil UST was utilized for fuel supply to the onsite boilers, but that this UST is no longer being used. Mr. Henderson indicated that this UST might still be in the ground in the area beneath the existing trash compactor/dumpster on the eastern side of the Site. Apex interprets the heating oil UST as a REC.
- 8) The 1981 Sanborn Map shows adjoining properties upgradient and to the east of the Site, including a machine shop that coincides with the location of the existing commercial building just south of Mike's Automotive. Apex identifies this immediately adjoining east former machine shop as a REC for the Site.
- 9) The 1981 Sanborn map shows a deburring shop, plating works, and synthetic resin glue manufacturing commercial/industrial building located approximately 200 feet southeast and upgradient of the Site across Carthage Court. Apex interprets the historical use of this adjoining facility as a REC to the Site.



- 10) The 1951 Sanborn Map shows a gasoline filling station on the northeastern portion of the Site, observed in the 1948 photograph as an automobile sales lot. Apex interprets this former onsite gasoline station as a REC to the Site.
- 11) Apex noted oil staining in the generator room, with evidence suggesting that oil from the generator motor has historically leaked from the motor and out of the containment basin underneath the generator motor toward and into a floor drain adjacent to the generator motor. The staining appears to be thick, suggesting an ongoing release of oil from the generator motor. Apex interprets this staining and apparent ongoing release of oil onto the generator room floor and into the adjacent floor drain as a REC.
- 12) Two adjoining facilities to the south of the Site at 2270 and 2280 Seymour Avenue are identified on the EDR Historical Auto Stations, Resource Conservation Recovery Act Small Quantity Generator (RCRA-SQG) and FINDS databases as Marks Motors and Dealer Service. The facility at 2270 Seymour Avenue is identified as Marks Motors (1991) and Marks Auto Body from 2001 to 2012 and was observed as Marks Auto Body during the site reconnaissance. The facility at 2280 Seymour Avenue is identified as Carls Auto Repair (1979), Dealer Service (1991) and as Action Autobody from 2000 to 2004 as was observed as CAIs Towing and Recovery during the site reconnaissance. Hazardous waste reportedly generated at both of these adjoining facilities include D001 ignitable waste, D035 methyl ethyl ketone, and F003 and F005 spent nonhalogenated solvents. No violations are reported for either facility. Based on the location of these two facilities upgradient from the western portion of the Site, Apex interprets these adjoining automotive facilities as RECs for the Site.
- 13) The facility to the southeast of the Site at 5936 Carthage Court is identified on the EDR database report and was observed during the site reconnaissance as Smith Electrochemical Company. This adjoining facility is listed on the RCRA-SQG, US AIRS, and PA Manifest databases. Hazardous waste reportedly generated at the facility include F001 spent halogenated solvents, F006 wastewater treatment sludges from electroplating operations, and F009 spent stripping and cleaning bath solutions from electroplating operations. One written informal notice of violation was issued to the facility in 1987. This facility is listed on the PA manifest database as being involved with the shipment of several regulated hazardous wastes, including D002 Corrosive Waste, D003 Reactive Waste, D005 Barium, D007 Chromium, D008 Lead, and F009 spent stripping and cleaning bath solutions from electroplating operations. Based on the location of this facility upgradient from the western portion of the Site, Apex interprets this facility as a REC.



De Minimis Conditions

14) Apex noted staining on the floor around the fork lift storage area on the eastern side of the Arena in the equipment and materials storage area. Staining was likely from hydraulic oil from the forklifts and was limited in extent. Apex interprets this forklift staining as a de minimis condition for the Site and recommends that an absorbent material be used to clean up these areas. Apex also noted de minimis floor staining beneath the equipment/tool table in the boiler room.



1.0 INTRODUCTION

1.1 Purpose

Apex Companies, LLC (Apex) has prepared this Phase I Environmental Site Assessment (ESA) of the Cincinnati Gardens located at 2250 Seymour Avenue, Cincinnati, Ohio 45212 (Site). This Phase I ESA was performed at the request of the Port of Greater Cincinnati Development Authority in connection with a potential acquisition of the Site. The purpose of this ESA is to identify the potential for *recognized environmental conditions* to exist at the Site.

1.2 Scope of Services

This project was performed in accordance with Apex's proposal to the Port of Greater Cincinnati Development Authority dated February 3, 2016. This ESA complies with the general scope and limitations of the ASTM Standard Practice for ESAs: The Phase I ESA Process, Designation E1527-13 and the U.S. Environmental Protection Agency's Standards and Practices for All Appropriate Inquiries, 40 CFR, Part 312.

The scope of services comprising this Phase I ESA was conducted to provide a reasonable level of investigation to identify *recognized environmental conditions* (RECs). This term, as well as the associated terms Historical REC (HREC), Controlled REC (CREC), and *de minimis condition*, is defined by ASTM E1527-13 and these definitions are provided in **Section 10.0** of this report.

1.3 Significant Assumptions

Apex has performed the historical and environmental record searches in accordance with ASTM E1527-13 and current industry practice. The data, findings, and conclusions presented in this Phase I ESA are based upon a search, review, and analysis of documents and interviews as well as observations made during the Site reconnaissance.

Conclusions reached regarding the conditions of the Site do not represent a warranty that all areas within the Site are of a similar quality as may be inferred from observable site conditions and available Site history. As stated in the ASTM standard, no Phase I ESA can wholly eliminate uncertainty regarding the potential for environmental liability in connection with the Site. Apex's evaluation and analysis are intended to reduce, not eliminate, the potential for conditions that result in liability for the end user of this Phase I ESA.



1.4 Limitations and Exceptions

This report was prepared as a result of a contractual agreement that defined the approach and scope of services to be employed during the course of the investigation. The opinions and conclusions expressed in this study have been based strictly on the results of these contracted services. The scope of this Phase I ESA is intended to aid in the evaluation of RECs. Findings contained within this report are based on information collected from observations made on the day of the site reconnaissance and from reasonably ascertainable information obtained from certain public agencies and other referenced sources. The services provided by Apex should not be construed as a warranty or guarantee that no RECs exist at the Site or that all RECs have been uncovered. No conclusions are stated or implied concerning the suitability of the Site for its eventual use. This document is not intended for purposes other than those expressly set forth herein or for use by parties other than for whom it has been prepared.

As limited by the ASTM Standard for Phase I ESAs, and Apex's scope of work, this project was non-intrusive in nature and did not include sampling or testing of soils, groundwater, surface water, building materials, or other materials. Additionally, unless specifically described in this report, Apex's scope of work explicitly excluded issues that are outside the scope of ASTM E1527-13 and may constitute a business environmental risk as defined by ASTM (see **Section 10.0**, Terminology).

ASTM Standard Practice E1527-13 recognizes inherent limitations for Phase I ESAs, including, but not limited to:

- Uncertainty Not Eliminated No ESA can wholly eliminate uncertainty regarding the potential for RECs in connection with a property. Performance of this practice is intended to reduce, but not eliminate, uncertainty regarding the potential for RECs, and this practice recognizes reasonable limits of time and cost.
- Not Exhaustive All Appropriate Inquiry does not mean an exhaustive assessment of a property. There is a point at which the cost of information obtained or the time required to gather it outweighs the usefulness of the information and, in fact, may be a material detriment to the orderly completion of transactions.
- Level of Inquiry Is Variable Not every property will warrant the same level of assessment. Consistent with good commercial or customary practice, the appropriate level of environmental site assessment will be guided by the type of property, the expertise and risk tolerance of the user, and the information developed in the course of the inquiry.



In general, EPA does not regulate indoor air quality except to the extent that indoor air impacts are caused by releases of hazardous substances into subsurface soil or groundwater (vapor intrusion). ASTM E1527-13 defines "migrate" and "migration" as referring to the movement of hazardous substances or petroleum products in any form, including solid and liquid at the surface or subsurface, and vapor in the subsurface. Vapor migration in the subsurface is described in Guide E2600 – Guide for Vapor Encroachment Screening on Property Involved in Real Estate Transaction; however, nothing in ASTM E1527-13 requires application of the Guide E2600 standard to achieve compliance with all appropriate inquiries.

A Phase I ESA meeting or exceeding this practice and completed less than 180 days prior to the date of acquisition of the property or (for transactions not involving an acquisition) the date of the intended transaction, is presumed to be valid. A Phase I ESA meeting or exceeding this practice and for which the information was collected or updated within one year prior to the date of the intended transaction may be used provided that the following components of the ESA were conducted or updated within 180 days of the date of purchase or the date of the intended transaction:

- interviews with owners, operators, and occupants;
- searches for recorded environmental cleanup liens;
- reviews of federal, tribal, state, and local government records;
- visual inspections of the property and of adjoining properties, and;
- the declaration by the environmental professional responsible for the assessment or update.

1.5 Special Terms and Conditions

There are no other special terms or conditions concerning this project other than those specifically described in **Section 1.2**, Scope of Services.

1.6 User Reliance

This report documents the Phase I ESA of the Site performed by Apex at the explicit request and direction of the Port of Greater Cincinnati Development Authority and in general accordance with ASTM 1527-13 and the US EPA Standards and Practices for All Appropriate Inquiries, 40 CFR 312. The findings, opinions, and conclusions of this Phase I ESA are for the confidential and exclusive use of the Port of Greater Cincinnati Development Authority. Reliance on this report for any use or by parties other than specifically stated is prohibited without the expressed written consent of Apex, the Port of Greater Cincinnati Development Authority, and such use is at the sole risk of the user.



Apex understands that the Port of Greater Cincinnati Development Authority intends to base significant decisions upon the above referenced report. The report is based upon the services Apex provided to the Port of Greater Cincinnati Development Authority in conducting a Phase I ESA for the specific purposes of the Client as described in the report itself.



2.0 SITE DESCRIPTION

2.1 Site Location and Ownership

The Site is located at 2250 Seymour Avenue, Cincinnati, Hamilton County, Ohio 45212. According to information obtained from the Hamilton County Auditor's website, the Site consists of four parcels of land (Parcel Nos. 120-0004-0001-00, 120-0004-0003-00, 120-0004-0062-00, and 120-0004-0063-00) totaling 19.408 acres in size, currently owned by Cincinnati Gardens LLC. A Site Location Map is included as **Figure 1** and a Site Map is included as **Figure 2**, **Appendix 1**.

2.2 Site and Vicinity General Characteristics

The Site is located in Cincinnati, approximately 6 miles northeast of downtown Cincinnati in an area of mixed residential, commercial, and industrial development. The Site is bordered to the north by Langdon Farm Road beyond which are commercial properties, to the east by Carthage Court and a railroad line, beyond which are commercial/industrial properties, to the south by commercial and residential properties beyond which is Carthage Court and additional commercial/industrial properties, and to the west by residential properties. Details regarding adjoining properties are provided in **Section 2.4.** Photographs of the Site vicinity are provided in **Appendix 2**.

2.3 Current Site Use and Improvements

The Site is bisected by Seymour Avenue, which runs northwest to southeast. The western portion of the Site is improved with two asphalt paved parking lots utilized by customers of the Site. These parking lots are bisected by a tributary of the Mill Creek. The southwestern parking lot was occupied by what appeared to be roll-off dumpsters and tractor trailers and trailer containers. The eastern portion of the Site is improved with the existing Cincinnati Gardens arena, auxiliary skate building, and associated asphalt parking, concrete sidewalks, and landscaped areas. The north easternmost portion of the Site east of Carthage Court is improved with a gravel paved parking lot. The Site is accessible from multiple entrances along Carthage Court, one entrance along Langdon Farm Road to the north, and multiple entrances along Seymour Avenue.



2.4 Current Use of Adjoining Properties

Adjacent properties are defined as those sharing borders with the Site or separated only by a street, alley or other public right-of-way. A summary of adjacent land use as determined from aerial photographs and the site reconnaissance is included in the table below.

	ADJOINING PROPERTY INFORMATION					
Direction	Properties					
North	Commercial properties beyond Langdon Farm Road include a multi-tenant shopping center, a Sunoco gasoline station, and the former GA Avril Co. White Metal Product Division, the adjoining facility to the north across Langdon Farm Road at 2108 Eagle Court. North of the westernmost parking lot parcel beyond Langdon Farm Road is an automobile sales lot.					
East	Carthage Court and a railroad line, beyond which are commercial and industrial properties, including Mike's Automotive and accompanying auto storage/salvage yard and Smith Electrochemical Company metal finishing to the southeast.					
South	Residential and commercial properties, including Mark's Auto Body and CAI's Towing and Recovery beyond which is Carthage Court and Dick's Autocoustics. South of the southwestern parking lot are residential properties.					
West	West of the parcel with the Site building is Seymour Avenue beyond which are two Site parking lots. Beyond the Site's western and southwestern parking lots are residential properties. These two parking lots are bisected by a tributary of the Mill Creek.					

Nearby properties of potential environmental concern are discussed further in **Sections 4.0 and 7.0** of this report.



3.0 USER PROVIDED INFORMATION

ASTM E1527-13 defines "User" as the party seeking to use Practice E1527 to complete an environmental site assessment of the Site. Apex understands that the Port of Greater Cincinnati Development Authority is the User as defined by ASTM E1527-13. ASTM E1527-13 specifies that certain tasks associated with identifying potential *recognized environmental conditions* at the Site should be performed by the User and provided to the Environmental Professional (i.e., User Responsibilities). Accordingly, Apex provided a Questionnaire to the Port of Greater Cincinnati Development Authority requesting the above information. The Port of Greater Cincinnati Development Authority provided Apex with a completed questionnaire. The User Questionnaire is provided in **Appendix 3**.

USER PROVIDED INFORMATION				
Data Type	Information Provided			
Environmental Liens, AUL, Title Records	The User did not provide any information pertaining to the existence of environmental cleanup liens or activity use limitations in connection with the Site. An AUL and Environmental Lien search was not included in the scope for this project.			
Specialized User Knowledge	The User did not provide any specialized knowledge or experience related to the Site or nearby properties.			
Commonly Known or Reasonably Ascertainable Information	The User was not aware any commonly known or reasonably ascertainable information material to <i>recognized environmental conditions</i> at the Site.			
Valuation Reduction for Environmental Issues	The User is not aware of any conditions at the Site pertaining to the presence or lack of presence of any environmental issues that may result in a valuation reduction.			
Reason for Performing Phase I ESA	This Phase I ESA was performed in connection with a potential acquisition of the Site.			
Other User Provided Information	The User provided Apex with additional information utilized throughout the contents of this report and provided in Appendix 3. No previous environmental reports were provided for Apex's review during this assessment.			

Previous Reports Provided by User

No previous reports for the Site were provided to Apex for review during this assessment.



4.0 RECORDS REVIEW

4.1 Environmental Record Sources

Consistent with ASTM E1527-13, Apex obtained and reviewed ASTM Standard environmental databases and records to characterize the obvious and apparent uses of the Site. In addition, The ASTM E1527-13 standard provides for review and analysis of additional environmental record sources during the performance of a Phase I ESA at the discretion of the environmental professional. Relevant factors in determining whether additional environmental records sources should be reviewed include, but are not limited to:

- the completeness of data provided by standard environmental record sources;
- whether additional environmental records sources are reasonably ascertainable;
- whether additional environmental record sources are useful, accurate, and complete in light of the records review objectives, and;
- whether additional environmental record sources are customarily obtained pursuant to the type of commercial real estate transaction involved.

Apex retained Environmental Data Resources, Inc. (EDR) to provide a database and records search report. Apex has reviewed the listings provided by the database report and evaluated whether these listings should be considered RECs, and discusses listings pertaining to the Site, adjoining properties, or that are considered to be RECs in the sections below.

Environmental record sources required by the ASTM standard and other supplemental (non-ASTM) databases, included in Apex's review, are listed in the table below. A copy of the environmental records search report is presented in **Appendix 5**.

SUMMARY OF ENVIRONMENTAL DATABASE INFORMATION					
ASTM Standard Environmental Record	Search Distance (Miles)	No. of Sites Listed	Site Listed?		
Federal National Priorities Sites List (NPL)	1.0	0	No		
Federal Delisted NPL Sites	1.0	0	No		
Federal CERCLIS Sites	0.5	1	No		



SUMMARY OF ENVIRONMENTAL DATABASE INFORMATION					
ASTM Standard Environmental Record	Search Distance (Miles)	No. of Sites Listed	Site Listed?		
Federal CERCLIS NFRAP Sites	0.5	2	No		
Federal RCRA CORRACTS Facilities	1.0	2	No		
Federal RCRA Non-CORRACTS TSD Facilities List	0.5	2	No		
Federal RCRA Generators List	0.25	7	No		
Federal Institutional Control / Engineering Control Registries (IC/EC)	0.5	1	No		
Federal Emergency Response Notification System (ERNS) List	Site	0	No		
State / Tribal-Equivalent CERCLIS Sites	1.0	13	No		
State / Tribal-Equivalent Landfill and Solid Waste Disposal Sites	0.5	0	No		
State / Tribal-Equivalent Leaking Storage Tank (LUST) Sites	0.5	14	No		
State / Tribal Registered Storage Tank List	0.25	4	No		
State / Tribal Institutional Control / Engineering Control Registries (IC/EC)	0.5	0	No		
State / Tribal Voluntary Cleanup Sites (VCP)	0.5	1	No		
State / Tribal Brownfields Sites	0.5	0	No		
Non-ASTM Standard Environmental Record	Search Distance (Miles)	No. of Sites Listed	Site Listed?		
US Brownfields	0.5	5	No		
Locals Lists of Landfill / Solid Waste Disposal Sites	0.5	1	No		
OH Archive UST	0.25	4	No		
RCRA NonGen/NLR	0.25	3	No		
2020 COR ACTION	0.25	1	No		
FINDS	Site	1	Yes - 1		
PA Manifest	0.25	1	No		
EDR Historical Auto Station	0.125	14	No		
EDR Historical Cleaner	0.125	2	No		



4.2 Environmental Record Sources Summary

<u>Site</u>

The Site is identified on the FINDS database as an OH-CORE facility identified as Cincinnati Gardens, Inc. According to documentation provided in the database report, the OH-CORE database contains information commonly shared among the Ohio EPA environmental programs. The Site is not listed on any other databases searched during this assessment. In addition, Apex researched the Site on the USEPA Envirofacts database search engine for any environmental database listings for the Site. The Site was not listed on any additional USEPA databases. Apex does not interpret the listing of the Site on the FINDS (OH-CORE) database as a REC.

Adjoining Properties

Several surrounding facilities are identified on the databases reviewed during this assessment. A discussion of each of these surrounding facilities follows:

Several adjoining facilities to the east and southeast of the Site along Carthage Court are identified on the EDR US Historical Auto Stations database, including Kestler J WM at 8382 Carthage Pike (1925-1930), Ohio Refining Co at 7447 Carthage Pike (1925-1930), Midvale Garage Co T at 7450 Carthage Pike (1920), Suburban Oil Station at 7440 Carthage Pike (1925), and Kentucky Independent at 7436 Carthage Pike (1930). All of these historical facilities are identified as gasoline/automobile filling stations or as automobile garages. Apex also consulted the 1950 and 1981 Sanborn Maps for the Site which identify a Filling Station east of the Site at the intersection of Carthage Court (former Seymour/Carthage Avenue) and Langdon Farm Road (1950 Sanborn Map only) as well as a Bulk Oil Station (1950 and 1981 Sanborn Maps) with as many as nine (9) underground and/or above ground storage tanks. None of these facilities are listed on the Ohio Bureau of Underground Storage Tank Regulations (BUSTR) database. Apex interprets the general historical use of adjoining properties immediately to the east of the Site as automobile garages and gasoline/automobile filling stations and the presence of multiple bulk storage tanks as late as 1981 as a REC to the Site.

The adjoining facility to the southeast of the Site at 5930 Carthage Court is identified in the EDR database report as Arrow Petroleum Co. (1952) and as Mike's Automotive/Car Co. from 2001 to 2012. This facility was also observed as Mike's Automotive and an automobile storage/salvage lot during the site reconnaissance for this Phase I ESA. The photograph observed from 1948 of the Site and adjoining properties shows this adjoining facility as the same building with an automobile sales lot. Observed during the site reconnaissance and in the 1948 photo there was evidence of gasoline dispensers on the



northwestern corner of the Mike's Automotive building underneath the building's canopy. USTs of this age were typically installed beneath the building's canopy and beneath the dispensers. Based on the intact condition of the concrete underneath the building's canopy, it was not clear whether these USTs have been removed from this adjoining facility. This facility was also shown in the 1950 and 1981 Sanborn Maps to be a bulk oil station with seven gasoline and kerosene USTs. Apex interprets the presence of this former suspected gasoline station, bulk oil station, and automotive repair garage since at least 1948 as a REC to the Site.

The facility to the north of the Site at 2098 Seymour Avenue is identified on the EDR database report as Bernhardis Sunoco Service Station (1952), Triangle Sunoco (1958), Daves Sunoco Service (1964), Swifton Sunoco Service (1969 to 1979), Compton Sunoco (1989), and Seymour Sunoco from 2000 to present. This facility is listed on the EDR US Historical Auto Stations, RCRA NonGen/NLR, FINDS, OH UST, OH Archive UST, and OH LUST databases. The RCRA NonGen/NLR database lists the waste generated at the facility as D001 ignitable waste with no violations found. The OH UST database identifies this gasoline station as having three currently in use underground storage tanks (USTs) including a 15,000-gallon gasoline (UST), a 6,000-gallon gasoline UST, and a 4,000-gallon diesel UST. In addition, four historical USTs are identified as having been removed from the facility, including two 6,000-gallon gasoline USTs, a 6,000-gallon diesel UST removed in November 2007, and a 550-gallon used oil UST removed in January 1999. The OH LUST identifies three former releases at the facility, including a release in December 1998 that received a No Further Action (NFA) status, a release in January 1999 that received a NFA status, and a release in January 2008 that is still being investigated. This active gasoline station is located at similar and higher elevations to the Site and is potentially upgradient based on anticipated groundwater flow to the west. Based on the regulatory status of this adjoining gasoline station, on the close proximity of the facility to the Site (approximately 100 feet north) and on the upgradient location of this facility to western portions of the Site, Apex interprets this facility as a REC.

The adjoining facility to the northeast of the Site, across Langdon Farm Road at 2150 Langdon Farm Road, is identified as WRI, Inc. and Fenton Rigging Company on the OH Archive UST, OH LUST, OH UST, RCRA-SQG, and FINDS databases. This facility is also identified as a machine shop on the 1981 Sanborn Map, discussed in Section 4.5. The RCRA-SQG database identified hazardous waste generated at this facility including D001 ignitable waste, D002 corrosive waste, D003 reactive waste, and D026 cresol. No violations are reported for this database listing. The OH Archive UST database lists this facility with three previously removed USTs, including a 10,000-gallon gasoline UST removed in August 1998, and a 6,000-gallon gasoline UST and a 10,000-gallon diesel UST removed in September 2010. No currently in use USTs are identified on this or the OH UST database. The OH LUST database identified two former releases, one on September 1998 which has received NFA status and the other on



September 2010 which is listed as being currently under investigation in a Tier 1 Notification. Based on the regulatory status of this facility and the location of this facility upgradient from the Site, Apex interprets this facility as a REC.

The adjoining facility, upgradient and approximately 200 feet to the east of the Site across the railroad line at 2205 Langdon Farm Road, is identified on the OH LUST, US Brownfields, and OH DERR databases as Former Barrows Corp. The US Brownfields database identifies this facility as an ACRES facility with a Supplemental Assessment having been completed in 2013. The OH LUST database identifies one historical release from this facility in June 1990 with a subsequent NFA status. The OH DERR database lists this facility in the Site Assessment program, but does not identify a date. Apex requested additional information for this facility from the Ohio DERR personnel. As of the date of this report, no additional information has been received for this facility. Based on the regulatory status of this facility and the facility's location immediately adjoining east and upgradient of the Site, Apex identifies this facility as a REC.

The adjoining industrial facility, upgradient and approximately 200 feet to the east of the Site across the railroad line at 2235 Langdon Farm Road, is identified on the OH Archive UST, OH UST, OH LUST, CERCLIS-NFRAP, CORRACTS, RCRA-TSDF, RCRA-LQG, US Institutional Control, US Financial Assurance, 2020 Corrective Action, TRIS, RAATS, OH Financial Assurance, OH HIST LF, TSCA, OH DERR, OH Spills, and OH Airs databases as Hilton Davis, Co., Noveon Hilton Davis, and Emerald Materials Hilton Davis. This facility is identified on the CORRACTS database as a synthetic dye and pigment manufacturing facility. Multiple hazardous waste streams are identified as being generated at this facility with multiple notices of violation. UST/LUST database listings document one 2,000-gallon gasoline UST previously removed in 1991 and two releases, one in October 1989 and the other in August 1991, both with NFA status. The facility also operated as a former chemical landfill of approximately 4 acres, closed in 1985, and located 0.4 miles east of Seymour Avenue. Additional information provided in the databases includes notes stating that migration of contaminated groundwater is under control at the facility and that this contaminated groundwater will be monitored for confirmation that current human exposures are under control. Based on the regulatory status of this facility and the location of portions of this facility approximately 200 feet upgradient from the eastern property boundary, Apex interprets this industrial facility as a REC for the Site.

Two adjoining facilities to the south of the Site at 2270 and 2280 Seymour Avenue are identified on the EDR Historical Auto Stations, Resource Conservation Recovery Act Small Quantity Generator (RCRA-SQG) and FINDS databases as Marks Motors and Dealer Service. The facility at 2270 Seymour Avenue is identified as Marks Motors (1991) and Marks Auto Body from 2001 to 2012 and was observed as Marks Auto Body during the site reconnaissance. The facility at 2280 Seymour Avenue is identified as



Carls Auto Repair (1979), Dealer Service (1991) and as Action Autobody from 2000 to 2004 as was observed as CAIs Towing and Recovery during the site reconnaissance. Hazardous waste reportedly generated at both of these adjoining facilities include D001 ignitable waste, D035 methyl ethyl ketone, and F003 and F005 spent nonhalogenated solvents. No violations are reported for either facility. Based on the regulatory status of these facilities and on the location of these two facilities upgradient from the western portion of the Site, Apex interprets these adjoining automotive facilities as RECs for the Site.

The facility to the southeast of the Site at 5936 Carthage Court is identified on the EDR database report and was observed during the site reconnaissance as Smith Electrochemical Company. This adjoining facility is listed on the RCRA-SQG, US AIRS, and PA Manifest databases. Hazardous waste reportedly generated at the facility include F001 spent halogenated solvents, F006 wastewater treatment sludges from electroplating operations, and F009 spent stripping and cleaning bath solutions from electroplating operations. One written informal notice of violation was issued to the facility in 1987. This facility is listed on the PA manifest database as being involved with the shipment of several regulated hazardous wastes, including D002 Corrosive Waste, D003 Reactive Waste, D005 Barium, D007 Chromium, D008 Lead, and F009 spent stripping and cleaning bath solutions from electroplating operations. Based on the location of this facility upgradient from the western portion of the Site, Apex interprets this facility as a REC.

The adjoining facility to the north across Langdon Farm Road at 2108 Eagle Court is not identified on the EDR database report but is listed on the USEPA Envirofacts search engine website as the GA Avril Co White Metal Product Division. This facility was built in 1947 and appears to be the same building shown in the 1948 photograph as was observed during the site reconnaissance. This adjoining facility is identified on the USEPA Envirofacts website as being on the Toxic Release Inventory (TRI) database for fugitive, non-point, stack, or point emissions for lead compounds. There are no other database listings for this facility. Apex does not interpret this adjoining facility as a REC for the Site.

The adjoining facility to the north across Langdon Farm Road at 2020 Langdon Farm Road is identified on the EDR US Historical Auto Stations database as Egington Auto Car from 1999 to 2001 and as Hosss Auto Body and Repair in 2002. This facility was observed as an automobile sales lot, stereo installation and J&J Cycles repair facility during the site reconnaissance. This adjoining facility is not listed in any other databases searched during this assessment. Apex does not interpret this facility as a REC.

A former laundry/drycleaning facility, upgradient and approximately 400 feet to the east of the Site across the railroad line at 2204/2206 Langdon Farm Road, is identified on the EDR Historical Cleaner and RCRA-SQG databases as NCRGE Laundry Dry Cleaning Village (1969 to 1974), Custom Cleaning Center (1979 to 1983), Valet Cleaners (1989 to 1990), and the Washing Well from 2000 to 2003. Valet Cleaners is identified on the RCRA-SQG database as generating F002 spent halogenated solvents with



no violations found. Based on the regulatory status of this upgradient drycleaning facility lacking any indication of environmental impact and based on the distance from this former laundry/drycleaner to the Site (approximately 400 feet), Apex does not interpret this former laundry/drycleaner as a REC to the Site.

An industrial facility, upgradient and approximately 500 feet to the east of the Site across the railroad line at 2217/2219 Langdon Farm Road, is identified on the RCRA NonGen/NLR, FINDS, and US Brownfields databases as Cintech Industrial Coatings, Inc. and Langdon Farm Industrial Facility. The Cintech Industrial Coatings, Inc. facility is identified on the RCRA NonGen/NLR database as a former large quantity generator of D001 ignitable waste, D018 benzene, D035 methyl ethyl ketone, F003/F005 spent nonhalogenated solvents, and U107, U147, and U161 waste codes with multiple violations. This facility is also identified on the US Brownfields as an Assessment, Cleanup and Redevelopment Exchange System (ACRES) facility. Apex requested additional information for this facility from the Ohio DERR personnel. As of the date of this report, no additional information has been received for this facility.

Based on the regulatory status, distance from the Site, and downgradient or sidegradient location of the remaining facilities identified on the EDR regulatory database report, Apex does not interpret these remaining facilities as RECs for the Site.

Orphan Summary

Apex's review of the environmental database report identified a total of three (3) additional Orphan facilities. Orphan facilities are those that could not be mapped due to incomplete or incorrect address/geocoding information and are listed in the Orphan Summary of the database report. These facilities were reviewed and based on inferred location, type of facility, and/or the Environmental Professional's discretion, they were determined not to be RECs to the Site.

4.3 Environmental Liens and AULs

Environmental liens and activity use limitations (AULs) can commonly be found within recorded land title records (e.g., County Recorder/Registry of Deeds). The types of title reports that may disclose environmental liens and AULs include Preliminary Title Reports, Title Commitments, Condition of Title, and Title Abstracts. Chain of title reports will not normally disclose environmental liens or AULs. Environmental liens and AULs that are imposed by judicial authorities may be recorded or filed in judicial records only. An environmental liens and activity use limitations search was not included in the scope of work for this project.



4.4 Physical Setting Sources

Sources consulted to characterize the physical setting of the Site are identified in Section 9.0, References.

According to the USGS 7.5—minute topographic map of the area (Cincinnati East, 2013), the Site is located at an average elevation of approximately 614 feet above mean sea level (MSL). The Site is relatively flat with topography sloping away from the Site to the west and south. In addition, Apex noted a tributary to the Mill Creek crossing the western parking lots of the Site running southeast to northwest. Regionally, topography slopes gently to the south and west towards the Mill Creek Valley. Based on this regional topography, Apex interprets groundwater flow beneath the Site and surrounding area to likely be to the west/southwest. It should be noted that the direction of shallow groundwater flow in the vicinity of the Site is subject to numerous influences such as geological strata, subsurface foundations, de-watering, utilities, and other factors. Therefore, the actual depth and direction of shallow groundwater flow on the Site can only be determined by conducting an on-Site soil and groundwater investigation that would include the installation and long-term sampling of multiple monitoring wells, which was not part of this work scope.

The USFWS National Wetlands Inventory wetlands mapper did not identify any wetlands on the Site. However, Apex anticipates that small wetland zones not identified by the USFWS may exist along the tributary to the Mill Creek which cuts across the western parking lots of the Site from the southeast to the northwest.

According to the FEMA Flood Insurance Rate Map (FIRM) 39061C0237E, the Site is located in Zone X identified as a zone of minimal flood hazard.

According to the NCSS Web Soil Survey at websoilsurvey.nrcs.usda.gov, the primary soil type underlying the Site is Rossmoyne silt loam, a moderately well drained Hydrologic Group Class C soil with slow infiltration rates. The underlying geology of the area consists of Ordovician Period, Paleozoic Era interbedded shales and limestones.

4.5 Historical Use Information

Apex collected information from historical data sources consisting of aerial photographs, city directories, topographic maps and Sanborn maps for the Site and vicinity. Copies of historical resources are included as **Appendix 6** to this report.



A summary of the Site history from the above sources is presented below:

	SUMMARY OF SITE HISTORY					
Period	Source	Description				
1890s	Topographic Map	The 1898 topographic map shows the Site and surrounding properties as undeveloped. A tributary to the Mill Creek is shown cutting across the Site from southeast to northwest.				
1910s	Topographic Map	The 1914 topographic map shows the Site and surrounding properties as undeveloped. A tributary to the Mill Creek is shown cutting across the Site from southeast to northwest.				
1930s	Aerial Photograph	The 1938 aerial photograph shows the Site as undeveloped and partially wooded. Surrounding properties are shown undeveloped to the west, undeveloped and developed agriculturally and commercially to the north, developed commercially and industrially to the east, and developed commercially and residentially to the south.				
1940s	Aerial Photographs	The circa 1948 photograph observed in the museum at the Site during the site reconnaissance shows the Site improved with the existing Cincinnati Gardens Arena and corresponding parking lots to the north and west of the Arena building. The northeastern corner of the Site is improved with a commercial auto sales structure. Surrounding properties are shown developed commercially and industrially to the north, east, and south. Adjoining properties to the west are not shown in the photograph.				
		The 1949 aerial photograph shows the Site improved with the existing Cincinnati Gardens Arena and corresponding parking lots to the north and west of the Arena building. The northeastern corner of the Site is shown improved with the commercial building shown in the circa 1948 image. Surrounding properties are shown undeveloped to the west, developed commercially and industrially to the north and east, and developed commercially and residentially to the south.				
1950s	Aerial Photographs Topographic Map City Directories Sanborn Map	The 1950 aerial photograph shows the Site improved with the existing Cincinnati Gardens Arena and corresponding parking lots to the north and west of the Arena building. Surrounding properties are shown undeveloped to the west, developed commercially and industrially to the north and east, and developed residentially to the south.				
		The 1950 Sanborn Map does not show the Site but shows adjoining properties to the east of the Site. The summary of adjoining properties is the same as that discussed in review of the 1981 Sanborn Map below. In addition, shown on the northeastern portion of the Site is a gasoline filling station, observed in the 1948 photograph as an automobile sales lot. Apex interprets this former onsite gasoline station as a REC to the Site.				
		The 1952 city directory lists the Site as Cincinnati Gardens Inc. and Midwest Sportservice Corp. Surrounding properties are identified as residential and commercial/industrial properties including Arrow Petroleum Co. oil wholesale gas and oil (the bulk oil station shown on the 1981 Sanborn Map), Polymer Chemical Co glue manufacturers to the southeast of the Site (identified in the 1981 Sanborn map is a deburring shop, plating works, and synthetic resin glue manufacturing commercial/industrial building located approximately 200 feet southeast and upgradient of the Site across Carthage Court), Micro Metal Finishing Co. platers and Smith Electrochemical Co. platers to the southeast of the Site, and Bernhardts Sunoco Service Station Gasoline Station at 2098 Seymour Avenue north of the				



	SUMMARY OF SITE HISTORY					
Period	Source	Description				
		Site. The 1953 topographic map shows the Site developed with the existing Cincinnati Gardens Arena, though the auxiliary skate building to the south of the Arena is not shown. A tributary to the Mill Creek is shown cutting across the Site from southeast to northwest. Surrounding properties are shown developed commercially/industrially to the north, east, and south and are presumed to be developed residentially to the south and west based on aerial photography and red shading on the topographic map.				
		The 1956 aerial photograph shows the Site improved with the existing Cincinnati Gardens Arena and corresponding parking lots to the north and west of the Arena building. The auxiliary skate building on the southern side of the Arena is not shown. Surrounding properties are shown developed commercially/industrially to the north, east, and south and residentially to the west.				
		The 1958 city directory identifies the Site as Cincinnati Gardens Inc., Cincinnati Retail Grocers and Meat Dirs Assn, Cincinnati Royals, Citizens School of Foundation, Midwest Sportswire Concessionaires, and the Ohio National Guard 147 Infantry Division office. Surrounding properties are identified as residential and commercial/industrial properties including Arrow Petroleum Co. oil wholesale gas and oil (the bulk oil station shown on the 1981 Sanborn Map), Polymer Chemical Co glue manufacturers and Mireo Metal Finishing Co. to the southeast of the Site (identified in the 1981 Sanborn map is a deburring shop, plating works, and synthetic resin glue manufacturing commercial/industrial building located approximately 200 feet southeast and upgradient of the Site across Carthage Court), Smith Electrochemical Co. platers to the southeast of the Site, and Triangle Sunoco at 2098 Seymour Avenue north of the Site.				
1960s	Aerial Photographs Topographic Map City Directory	The 1961 topographic map shows the Site developed with the existing Cincinnati Gardens Arena, though the auxiliary skate building to the south of the Arena is not shown. A tributary to the Mill Creek is shown cutting across the Site from southeast to northwest. Surrounding properties are shown developed commercially/industrially to the north, east, and south and are presumed to be developed residentially to the south and west based on aerial photography and red shading on the topographic map.				
		The 1962 and 1968 aerial photographs show the Site improved with the existing Cincinnati Gardens Arena, auxiliary skate building on the south side of the Arena, and corresponding parking lots to the north and west of the Arena building. Surrounding properties are shown developed commercially/industrially to the north, east, and south and residentially to the south and west.				
		The 1969 city directory identifies the Site as Cincinnati Gardens Inc., Cincinnati Royals, Midwest Sportservice Inc. Concessions, Pro Basketball Club, and Theatre Candy & Popcorn Co. Concessioners. Surrounding properties are identified as residential and commercial/industrial properties including Arrow Petroleum Co. oil producers (the bulk oil station shown on the 1981 Sanborn Map), Norwood Welding Co. to the south of the Site, Smith Electrochemical Co. platers and micro Mechanical Finishing Co. to the southeast of the Site, Padget Paul Autos at 2280 Seymour Avenue south of the Site, and Swifton Sunoco Service at 2098 Seymour				



	SUMMARY OF SITE HISTORY					
Period	Source	Description				
		Avenue north of the Site.				
1970s	Aerial Photographs Topographic Maps City Directories	The 1970 and 1974 topographic maps show the Site developed with the existing Cincinnati Gardens Arena and auxiliary skate building. A tributary to the Mill Creek is shown cutting across the Site from southeast to northwest. Surrounding properties are shown developed commercially/industrially to the north, east, and south and are presumed to be developed residentially to the west based on aerial photography and red shading on the topographic map.				
		The 1974 city directory identifies the Site as Cincinnati Gardens Inc. amusement and Midwest Sportservice Inc. concessions. Surrounding properties are identified as residential and commercial/industrial properties including Arrow Petroleum Co. oil producers (the bulk oil station shown on the 1981 Sanborn Map), Buckeye Auto Sales garage to the south of the Site, Smith Electrochemical Co. platers to the southeast of the Site, Kenwood Chrysler Plymouth Garden Lot at 2020 Langdon Farm Road north of the eastern Site parking lot, Buckeye Auto Sales at 2280 Seymour Avenue south of the Site, and Swifton Sunoco Service at 2098 Seymour Avenue north of the Site.				
		The 1975 and 1977 aerial photographs show the Site improved with the existing Cincinnati Gardens Arena, auxiliary skate building on the south side of the Arena, and corresponding parking lots to the north and west of the Arena building. Surrounding properties are shown developed commercially/industrially to the north, east, and south and residentially to the south and west.				
		The 1979 city directory identifies the Site as Cincinnati Gardens Inc. amusement and Midwest Sportservice Inc. concessions. Surrounding properties are identified as residential and commercial/industrial properties including Arrow Petroleum Co. oil wholesales (the bulk oil station shown on the 1981 Sanborn Map), Smith Electrochemical Co. platers to the southeast of the Site, Country World Auto Action Inc. at 2020 Langdon Farm Road north of the eastern Site parking lot, Garden Auto Sales at 2270 Seymour Avenue south of the Site, Carls Auto Repair at 2280 Seymour Avenue south of the Site, and Swifton Sunoco Service at 2098 Seymour Avenue north of the Site.				
1980s	Aerial Photographs Topographic Map Sanborn Map City Directories	The 1981 Sanborn Map does not show the Site but shows adjoining properties to the east of the Site. The adjoining property that coincides with the existing location of Mike's Automotive immediately east of the Site across Carthage court is identified as a Bulk Oil Station (former Arrow Petroleum Co.) with seven (7) gasoline and kerosene tanks buried. Immediately south of this Bulk Oil Station is a machine shop that coincides with the location of the commercial building just south of Mike's Automotive. Apex identifies this immediately adjoining east former machine shop as a REC for the Site. East of the railroad line is a sheet metal works building that coincides with the Former Barrows Corp. property at 2205 Langdon Farm Road and the Hilton Davis Co. property at 2235 Langdon Farm Road. Northeast of the railroad line and north of Langdon Farm Road is a machine shop at 2150 Langdon Farm Road coinciding with the WRI, Inc. and Fenton Rigging Company discussed in Section 4.2. Apex identified Mike's Automotive, the Former Barrows Corp. property, the Hilton Davis Co. property, and the former machine shop/WRI, Inc./Fenton Rigging Company property as RECs in Section 4.2. Also identified in the 1981 Sanborn map is a deburring shop, plating works, and synthetic resin glue manufacturing commercial/industrial building located approximately 200 feet southeast and upgradient of the Site across Carthage				



	SUMMARY OF SITE HISTORY					
Period	Source	Description				
		Court. This former facility coincides with the location of the existing Smith Electrochemical Company facility. Apex interprets the historical use of this adjoining facility as a REC to the Site.				
		The 1981 topographic map shows the Site developed with the existing Cincinnati Gardens Arena and auxiliary skate building. A tributary to the Mill Creek is shown cutting across the Site from southeast to northwest. Surrounding properties are shown developed commercially/industrially to the north, east, and south and are presumed to be developed residentially to the west based on aerial photography and red shading on the topographic map.				
		The 1983 city directory identifies the Site as Cincinnati Gardens Inc. Rental Hall. Surrounding properties are identified as residential and commercial/industrial including Sala Sam Auto Body Shop to the south of the Site, Smith Electrochemical Co. platers to the southeast of the Site, and Swifton Sunoco Service at 2098 Seymour Avenue north of the Site.				
		The 1985 and 1988 aerial photographs show the Site improved with the existing Cincinnati Gardens Arena, auxiliary skate building on the south side of the Arena, and corresponding parking lots to the north and west of the Arena building. Surrounding properties are shown developed commercially/industrially to the north, east, and south and residentially to the south and west.				
		The 1989 city directory identifies the Site as Cincinnati Gardens Inc. Rental hall, Kenko Corporation property management, and Gerald Robinson lawyer. Surrounding properties are identified as residential and commercial/industrial including Smith Electrochemical Co. platers to the southeast of the Site, Norwood Auto Mart at 2020 Langdon Farm Road north of the eastern Site parking lot, Marks Motors used car sales and service at 2270 Seymour Avenue south of the Site, National Motor Car Co. sales at 2280 Seymour Avenue south of the Site, and Comptons Sunoco Service at 2098 Seymour Avenue north of the Site.				
1990s	Aerial Photograph City Directory	The 1994 aerial photograph shows the Site improved with the existing Cincinnati Gardens Arena, auxiliary skate building on the south side of the Arena, and corresponding parking lots to the north and west of the Arena building. Surrounding properties are shown developed commercially/industrially to the north, east, and south and residentially to the south and west.				
		The 1995 city directory lists the Site as Cincinnati Gardens, Cyclones Hockey Club, DJS Gold, EMC Corp. and Kenko Corp. Surrounding properties are identified as residential and commercial/industrial including Mike's Automotive to the east, Smith Electrochemical Co. to the southeast of the Site, Egington Auto Care/Seemore Auto Sale/Midwest Auto Exchange at 2020 Langdon Farm Road north of the eastern Site parking lot, Marks Auto Body at 2270 Seymour Avenue south of the Site, Harts Auto Body and Towing at 2280 Seymour Avenue south of the Site, and Seymour Sunoco at 2098 Seymour Avenue north of the Site.				
2000s	Aerial Photographs City Directories	The 2000, 2005 and 2009 aerial photographs show the Site and surrounding properties with improvements similar to those observed during the site reconnaissance. Surrounding properties to the north, east, and south are shown developed commercially/industrially and surrounding properties to the west and south are shown developed residentially.				



SUMMARY OF SITE HISTORY						
Period	Source	Description				
		The 2002 city directory lists the Site as Cincinnati Gardens, Cincinnati Mighty Ducks and Kenko Corporation. Surrounding properties are identified as residential and commercial/industrial including Mike's Automotive to the east, Smith Electrochemical Co. to the southeast of the Site, J&J Cycles/Rush Auto Sales at 2020 Langdon Farm Road north of the eastern Site parking lot, and Marks Auto Body at 2270 Seymour Avenue south of the Site.				
		The 2008 city directory lists the Site as Cincinnati Gardens, Cincinnati Mighty Ducks and Kenko Corporation. Surrounding properties are identified as residential and commercial/industrial, including Mike's Automotive to the east, Smith Electrochemical Co. to the southeast of the Site, J&J Cycles at 2020 Langdon Farm Road north of the eastern Site parking lot, Marks Auto Body at 2270 Seymour Avenue south of the Site, Autobody Repair at 2280 Seymour Avenue south of the Site, and Seymour Sunoco at 2098 Seymour Avenue to the north of the Site.				
2010s	Aerial Photographs Topographic Map City Directory	The 2010 and 2011 aerial photographs show the Site and surrounding properties as was observed during the site reconnaissance. Surrounding properties to the north, east, and south are shown developed commercially/industrially and surrounding properties to the west and south are shown developed residentially.				
		The 2013 topographic map does not show any details regarding structures or use of the Site or surrounding properties, though based on aerial photographs, the Site and surrounding properties are developed as was observed during the site reconnaissance. A tributary to the Mill Creek is shown cutting across the Site from southeast to northwest.				
		The 2013 city directory lists the Site as Cincinnati Gardens, Cincinnati mighty Ducks, and Kenko Corporation. Surrounding properties are identified as residential and commercial/industrial including Mike's Automotive to the east of the Site, Smith Electrochemical Co. to the southeast of the Site, Mack Storage/Nixs Networking Solutions/Xtreme Auto Sales/J&J Cycles/Uhaul Neighborhood Dealer to the north of the eastern Site parking lot across Langdon Farm Road at 2020 Langdon Farm Road, Seymour Sunoco at 2098 Seymour Avenue north of the Site, and Marks Auto Body at 2270 Seymour Avenue south of the Site.				

According to historical documentation reviews for this assessment, the Site was improved with the existing Cincinnati Gardens Arena in 1943 with the auxiliary skate building added to the southern side of the Arena sometime between 1961 and 1962. According to the circa 1948 photograph observed at the Site during the site reconnaissance, the easternmost gravel lot was once improved with what appears to be a former automotive sales facility in 1948 and a filling station in 1950. Surrounding properties to the north, east, and south have been improved with commercial/industrial properties including a gasoline station (existing Seymour Sunoco) to the north, a bulk oil station formerly identified as Arrow Petroleum Co. (existing Mike's Automotive) to the east of the Site, Smith Electrochemical Co. formerly a deburring, plating, and glue manufacturing facility to the southeast of the Site, automobile sales and service facilities



to the south of the Site, multiple industrial properties beyond the railroad line to the east (including a chemical waste landfill, Hilton Davis), and residential properties beyond the western Site parking lots to the east.



5.0 SITE RECONNAISSANCE _

5.1 Methodology and Limiting Conditions

Apex representative Adam Flege inspected the Site on February 12, 2016, beginning at approximately 3:00 PM EST. Weather conditions at the time of the reconnaissance were cloudy and rainy with a temperature of approximately 35 degrees Fahrenheit. Rainy conditions did not cause any weather-related limitations on site observations. The site reconnaissance consisted of a walk-through of interior and exterior areas of the Site. Apex was provided access to the Site building and outside parking and landscaped areas. Representative photographs are provided in **Appendix 2**.

5.2 Observations

A summary of Site observations is presented below:

SITE RECONNAISSANCESUMMARY						
Observation	Observed		2			
Observation	Yes	No	Comments			
Structures (existing)	Х		Main building			
Structures (evidence of former)		Х	None			
Aboveground Storage Tanks (ASTs)	Х		Several ASTs in boiler room			
Underground Storage Tanks (USTs)	Х		Vent pipe for suspected 10,000-gallon fuel oil UST			
Drums or Other Containers	Х		Miscellaneous Containers and drums			
Leaks, Spills, or Releases Around ASTs, USTs, and/or Chemical Storage Areas		Х	None noted around ASTs/USTs or chemical storage areas			
Stained or Corroded Floors, Walls, or Drains	Х		Staining in forklift storage area and in generator room			
Pipes of Unknown Origin or Use		Х	None			
Hydraulic Lifts, Elevators, Balers, Trash Compactors	Х		Trash Compactor and Elevators			
Transformers	Х		Multiple pole-mounted			
Hazardous Waste Disposal or Storage Areas		Х	None noted			
Uncontained Debris, Refuse, or Unidentified Waste Materials	Х		Miscellaneous debris on eastern gravel parking lot and east of auxiliary skate building			
Standing Water or Other Liquids	Х		Water from rain event and oil from fork lifts			



SITE RECONNAISSANCESUMMARY							
Observation	Observed		Comments				
Observation	Yes	No	Comments				
Floor Drains or Sumps	Х		Restroom/boiler room/janitorial closet floor drains and sump pump in basement				
Catch Basins, Dry Wells, and Storm Water Drainage	Х		Stormwater catch basins in parking areas				
Pits/Ponds/Lagoons		Х	None				
Waste or Wastewater Discharges	Х		Solid Waste trash receptacles and trash compactor				
Oil/Water Separators		Х	None				
On-Site Septic System		Х	No existing septic systems. Cincinnati MSD indicates Site has always been connected to the City's sewer utility.				
Unusual Odors		Х	None				
Stressed Vegetation/Stained Soil		Х	None				
Fill Material		Х	None				
Wells		Х	None noted				
Other Observations		Х	None				

Structures

The Site building consists of the Cincinnati Gardens Arena building and auxiliary skate building on the southern side of the Arena building. No evidence of prior structures were noted during the site reconnaissance.

ASTs/USTs

Two fuel oil ASTs were noted in the boiler room which were formerly used to fuel the boilers at the Site. No staining was noted in the area of these ASTs and, therefore, Apex does not consider these ASTs a REC to the Site. Apex also noted three boiler tanks in the basement boiler room.

Mr. Jerry Henderson, Site maintenance supervisor, noted that a 10,000-gallon heating oil UST was utilized for fuel supply to the boilers prior to the two boiler room ASTs and that the 10,000-gallon UST, while no longer used, might still be in the ground in the area beneath the existing trash compactor/dumpster on the eastern side of the Site. Apex interprets this heating oil UST as a REC.

No other ASTs/USTs were noted during the site reconnaissance.



Drums or Other Containers and Storage Areas

Numerous drums and containers of fluids were noted in various locations across the Site. Stored chemicals include hydraulic oil, equipment oils and degreasers, greases, paints, refrigeration oils, cleaning chemicals, cooling water treatment, petroleum products, and potassium hydroxide stored in large white and blue drums, and other miscellaneous chemicals. Apex also noted several unmarked metal drums stored east of the auxiliary skate building. Chemical storage areas appeared to be well maintained with no evidence of ground staining or spills. Apex does not interpret these drums of potassium hydroxide and other onsite chemicals to be a REC for the Site. Apex does recommend that these chemicals be properly disposed of if no longer needed for use at the Site and that the contents of the unmarked drums be determined and disposed of properly.

Stained or Corroded Floors, Walls, or Drains

Apex noted staining on the floor around the fork lift storage area on the eastern side of the Arena in the equipment and materials storage area. Staining was likely from hydraulic oil from the forklifts and was limited in extent. Apex interprets this forklift staining as a de minimis condition for the Site and recommends that an absorbent material be used to clean up these areas. Apex also noted de minimis floor staining beneath the equipment/tool table in the boiler room and on the ground in the equipment battery charging area.

Apex also noted oil staining in the generator room, with evidence suggesting that oil from the generator motor has historically leaked from the motor and out of the containment basin underneath the generator motor toward and into a floor drain adjacent to the generator motor. The staining appears to be thick, suggesting an ongoing release of oil from the generator motor. Apex interprets this staining and apparent ongoing release of oil onto the generator room floor and into the adjacent floor drain as a REC.

Trash Compactor and Elevator

Apex noted a trash compactor on the eastern side of the Site building near to the boiler room entrance. No significant staining was noted around this compactor during the site reconnaissance. Apex also noted two elevators on the southwestern and southeastern sides of the Site building. According to Mr. Jerry Henderson, the mechanical rooms for these elevators are on the third floor of the Arena and with no mechanical equipment or pistons below ground. Apex does not interpret these two pieces of equipment as RECs for the Site.



Transformers

Apex noted several pole-mounted transformers around the perimeter of the Site. All pole-mounted transformers appeared to be in good condition with no evidence of leaking or staining located on the ground beneath.

Uncontained Debris, Fill Materials, Stained Soils and Stressed Vegetation

Apex noted miscellaneous trash and debris on the eastern gravel parking area along the railroad line and along the fence line adjacent to Mike's Automotive. Apex also noted miscellaneous debris, used tires and plumbing materials stored beneath an exterior equipment storage trailer on the eastern side of the auxiliary skate building south of the trash compactor area and in the trash compactor area. Apex does not interpret this debris and stored materials as RECs for the Site. However, Apex recommends that this debris be properly dispose of from the Site.

Floor Drains and Sumps

A sump pump is located in the basement boiler room on the eastern side of the Site. In addition, floor drains were noted in the onsite restrooms, janitorial closets, equipment storage areas, generator room, and boiler room. The generator room floor drain, as was noted above, appears to have been impacted by a release of oil from the generator motor. Apex suspects this generator room floor drain to be connected with the sanitary sewer network that exists at the Site. However, based on the age of the Site building, it is possible that the material that this drain line was made of, concrete according to the Cincinnati Metropolitan Sewer District, may have failed over time. Apex interprets this staining and apparent ongoing release of oil onto the generator room floor and into the adjacent floor drain as a REC.

Catch Basins, Dry Wells, or Stormwater Drainage

Stormwater drainage is directed to catch basins located in the parking and drive lane areas at the Site. Stormwater is directed to local storm sewers. No staining or sheens were noted in or around the catch basins. Drainage from the parking lots to the creek was not noted during the site reconnaissance.

Solid Waste

Solid waste trash receptacles were noted throughout the Site building as well as being stored in the trash compactor area on the east side of the Site.



6.0 INTERVIEWS AND REGULATORY AGENCY FILE REVIEWS

The following interviews and information requests were completed to obtain additional information regarding the Site and potential recognized environmental conditions. Copies of Records of Communications and FOIA requests are provided in **Appendix 7**. Pertinent information is discussed below or in other sections of this report.

INTERVIEW					
Role	Name	Title/Company	Years Assoc. With Property	Interview Type	
Client	Ms. Melissa Johnson	Port of Greater Cincinnati Development Authority	<1	In Person	
Site Maintenance Supervisor	Jerry Henderson	Cincinnati Gardens	25	In Person	

Ms. Melissa Johnson accompanied Apex during the site reconnaissance. Ms. Johnson provided Apex with basic knowledge of the current use of the Site but was not knowledgeable of historical Site conditions of an environmental nature.

Mr. Jerry Henderson, Site Maintenance Supervisor, accompanied Apex during the site reconnaissance. Mr. Henderson was knowledgeable of current and historical Site operations. Specifically, Mr. Henderson noted that the Site has 2 elevators with elevator mechanics on the 3rd floor of the arena. In addition, Mr. Henderson noted that the two ASTs observed by Apex in the basement boiler room of the Site were no longer in use, but were historically used to supply fuel to the onsite boilers. Mr. Henderson also noted that a 10,000-gallon heating oil UST was utilized for fuel supply to the boilers prior to these two ASTs and that the 10,000-gallon UST, while no longer used, might still be in the ground in the area beneath the existing trash compactor/dumpster on the eastern side of the Site. Apex interprets this heating oil UST as a REC.

Agency Reviews and Information Requests

Information Requests			
Agency	Response Summary		
City of Cincinnati and Cincinnati Fire Department	No information has been received from this agency for the Site or surrounding properties.		
Ohio State Fire Marshall BUSTR	No information has been received from this agency for the Site or surrounding properties.		
Ohio EPA	No information has been received from this agency for the Site or surrounding properties.		



Information Requests			
Agency	Response Summary		
US EPA	No information has been received from this agency for the Site or surrounding properties.		
Cincinnati Metropolitan Sewer District	Apex spoke with Mr. Pat Sheehan with the Cincinnati MSD concerning the Site's sewer connections. According to Mr. Sheehan, records indicate the Site has always been connected to the Cincinnati sewer system. Mr. Sheehan also noted that the sewers were identified as being originally constructed of concrete. In addition, maps provided by the Cincinnati MSD and included in Appendix 7 show a sewer lateral labeled as originating from the Hilton Davis property, upgradient and to the east of the Site, passing south of the Site and then crossing onto the Site bisecting the western parking lot. Multiple hazardous waste streams were documented on the Hilton Davis property and were possibly transported through these sewer laterals, potentially impacting the Site.		



7.0 OPINIONS, CONCLUSIONS, AND DATA GAPS

Apex performed a Phase I Environmental Site Assessment in conformance with the scope and limitations of ASTM Practice E1527-13 and additional terms and conditions required by contract with the Port of Greater Cincinnati Development Authority of the Cincinnati Gardens located at 2250 Seymour Avenue, Cincinnati, Hamilton County, Ohio 45212. Any exceptions to, or deletions from, this practice are described in **Section 1.0** of this report. This assessment has revealed no evidence of RECs in connection with the Site, except the following:

- 1) Several adjoining facilities to the east and southeast of the Site along Carthage Court are identified on the EDR US Historical Auto Stations database, including Kestler J WM at 8382 Carthage Pike (1925-1930), Ohio Refining Co at 7447 Carthage Pike (1925-1930), Midvale Garage Co T at 7450 Carthage Pike (1920), Suburban Oil Station at 7440 Carthage Pike (1925), and Kentucky Independent at 7436 Carthage Pike (1930). All of these historical facilities are identified as gasoline/automobile filling stations or as automobile garages. Apex also consulted the 1950 and 1981 Sanborn Maps for the Site which identify a Filling Station east of the Site at the intersection of Carthage Court (former Seymour/Carthage Avenue) and Langdon Farm Road (1950 Sanborn Map only) as well as a Bulk Oil Station (1950 and 1981 Sanborn Maps) with as many as nine (9) underground and/or above ground storage tanks. Due to their age, none of these facilities are listed on the Ohio Bureau of Underground Storage Tank Regulations (BUSTR) database. Apex interprets the general historical use of adjoining properties immediately to the east of the Site as automobile garages and gasoline/automobile filling stations and the presence of multiple bulk storage tanks as late as 1981 as a REC to the Site.
- 2) The adjoining facility to the east of the Site at 5930 Carthage Court is identified in the EDR database report as Arrow Petroleum Co. (1952) and as Mike's Automotive/Car Co. from 2001 2012. This facility was also observed as Mike's Automotive and an automobile storage/salvage lot during the site reconnaissance for this Phase I ESA. The photograph observed from 1948 of the Site and adjoining properties shows this adjoining facility as the same building with an automobile sales lot. Observed during the site reconnaissance and in the 1948 was evidence of gasoline dispensers on the northwestern corner of the Mike's Automotive building underneath the building's canopy. USTs of this age were typically installed beneath the building's canopy and beneath the dispensers. Based on the intact condition of the concrete underneath the building's canopy, it was not clear whether these USTs have been removed or not from this adjoining facility. This facility was also shown in the 1950 and 1981 Sanborn Maps to be a bulk oil station with seven gasoline and kerosene USTs. Apex interprets the presence of this former suspected



gasoline station, bulk oil station, and automotive repair garage since at least 1948 as a REC to the Site.

- 3) The facility to the north of the Site at 2098 Seymour Avenue is identified on the EDR database report as Bernhardis Sunoco Service Station (1952), Triangle Sunoco (1958), Daves Sunoco Service (1964), Swifton Sunoco Service (1969 to 1979), Compton Sunoco (1989), and Seymour Sunoco from 2000 to present. This facility is listed on the EDR US Historical Auto Stations, RCRA NonGen/NLR, FINDS, OH UST, OH Archive UST, and OH LUST databases. The RCRA NonGen/NLR database lists the waste generated at the facility as D001 ignitable waste with no violations found. The OH UST database identifies this gasoline station as having three currently in use underground storage tanks (USTs) including a 15,000-gallon gasoline (UST), a 6,000gallon gasoline UST, and a 4,000-gallon diesel UST. In addition, four historical USTs are identified as having been removed from the facility, including a two 6,000-gallon gasoline USTs and a 6,000-gallon diesel UST removed in November 2007, and a 550-gallon used oil UST removed in January 1999. The OH LUST identifies three former releases at the facility, including a release in December 1998 that received a No Further Action (NFA) status, a release in January 1999 that received a NFA status, and a release in January 2008 that is still being investigated. This active gasoline station is located at a similar elevation to the Site and is cross gradient based on anticipated groundwater flow to the west. Based on the regulatory status of this adjoining gasoline station and on the close proximity of the facility to the Site (approximately 100 feet north), Apex interprets this facility as a REC.
- 4) The adjoining facility to the northeast of the Site across Langdon Farm Road at 2150 Langdon Farm Road is identified as WRI, Inc. and Fenton Rigging Company on the OH Archive UST, OH LUST, OH UST, RCRA-SQG, and FINDS databases. The RCRA-SQG database identified hazardous waste generated at this facility including D001 ignitable waste, D002 corrosive waste, D003 reactive waste, and D026 cresol. No violations are reported for this database listing. The OH Archive UST database lists this facility with three previously removed USTs, including a 10,000-gallon gasoline UST removed in August 1998, and a 6,000-gallon gasoline UST and a 10,000-gallon diesel UST removed in September 2010. No currently in use USTs are identified on this or the OH UST database. The OH LUST database identified two former releases, one on September 1998 which has received NFA status and the other on September 2010 which is listed as being currently under investigation in a Tier 1 Notification. Based on the regulatory status of this facility and the location of this facility upgradient from the Site, Apex interprets this facility as a REC.
- 5) The adjoining facility, upgradient and approximately 200 feet to the east of the Site across the



railroad line at 2205 Langdon Farm Road, is identified on the OH LUST, US Brownfields, and OH DERR databases as Former Barrows Corp. The US Brownfields database identifies this facility as an ACRES facility with a Supplemental Assessment having been completed in 2013. The OH LUST database identifies one historical release from this facility in June 1990 with a subsequent NFA status. The OH DERR database lists this facility in the Site Assessment program, but does not identify a date. Apex requested additional information for this facility from the Ohio DERR personnel. As of the date of this report, no additional information has been received for this facility. Based on the regulatory status of this facility and the facility's location immediately adjoining east and upgradient of the Site, Apex identifies this facility as a REC.

- The adjoining industrial facility, upgradient and approximately 200 feet to the east of the Site across the railroad line at 2235 Langdon Farm Road, is identified on the OH Archive UST, OH UST, OH LUST, CERCLIS-NFRAP, CORRACTS, RCRA-TSDF, RCRA-LQG, US Institutional Control, US Financial Assurance, 2020 Corrective Action, TRIS, RAATS, OH Financial Assurance, OH HIST LF, TSCA, OH DERR, OH Spills, and OH Airs databases as Hilton Davis, Co., Noveon Hilton Davis, and Emerald Materials Hilton Davis. This facility is identified on the CORRACTS database as a synthetic dye and pigment manufacturing facility. Multiple hazardous waste streams are identified as being generated at this facility with multiple notices of violation. UST/LUST database listings document one 2,000-gallon gasoline UST previously removed in 1991 and two releases, one in October 1989 and the other in August 1991, both with NFA status. The facility also operated as a former chemical landfill of approximately 4 acres, closed in 1985, and located 0.4 miles east of Seymour Avenue. Maps provided by the Cincinnati MSD and included in Appendix 7 show a sewer lateral labeled as originating from the Hilton Davis property and passing south of the Site, then crossing onto the Site bisecting the western parking lot. Multiple hazardous waste streams were documented on the Hilton Davis property and were possibly transported through these sewer laterals, potentially impacting the Site. Additional information provided in the databases includes notes stating that migration of contaminated groundwater is under control at the facility and that this contaminated groundwater will be monitored for confirmation, current human exposures under control. Based on the regulatory status of this facility and the location of portions of this facility approximately 200 feet upgradient from the eastern property boundary, Apex interprets this industrial facility as a REC for the Site.
- 7) Mr. Jerry Henderson, Site Maintenance Supervisor, noted that a 10,000-gallon heating oil UST was utilized for fuel supply to the onsite boilers, but that this UST is no longer being used. Mr. Henderson indicated that this UST might still be in the ground in the area beneath the existing trash compactor/dumpster on the eastern side of the Site. Apex interprets the heating oil UST as a REC.



- 8) The 1981 Sanborn Map shows adjoining properties upgradient and to the east of the Site, including a machine shop that coincides with the location of the existing commercial building just south of Mike's Automotive. Apex identifies this immediately adjoining east former machine shop as a REC for the Site.
- 9) The 1981 Sanborn map shows a deburring shop, plating works, and synthetic resin glue manufacturing commercial/industrial building located approximately 200 feet southeast and upgradient of the Site across Carthage Court. Apex interprets the historical use of this adjoining facility as a REC to the Site.
- 10) The 1951 Sanborn Map shows a gasoline filling station on the northeastern portion of the Site, observed in the 1948 photograph as an automobile sales lot. Apex interprets this former onsite gasoline station as a REC to the Site.
- 11) Apex noted oil staining in the generator room, with evidence suggesting that oil from the generator motor has historically leaked from the motor and out of the containment basin underneath the generator motor toward and into a floor drain adjacent to the generator motor. The staining appears to be thick, suggesting an ongoing release of oil from the generator motor. Apex interprets this staining and apparent ongoing release of oil onto the generator room floor and into the adjacent floor drain as a REC.
- 12) Two adjoining facilities to the south of the Site at 2270 and 2280 Seymour Avenue are identified on the EDR Historical Auto Stations, Resource Conservation Recovery Act Small Quantity Generator (RCRA-SQG) and FINDS databases as Marks Motors and Dealer Service. The facility at 2270 Seymour Avenue is identified as Marks Motors (1991) and Marks Auto Body from 2001 to 2012 and was observed as Marks Auto Body during the site reconnaissance. The facility at 2280 Seymour Avenue is identified as Carls Auto Repair (1979), Dealer Service (1991) and as Action Autobody from 2000 to 2004 as was observed as CAIs Towing and Recovery during the site reconnaissance. Hazardous waste reportedly generated at both of these adjoining facilities include D001 ignitable waste, D035 methyl ethyl ketone, and F003 and F005 spent nonhalogenated solvents. No violations are reported for either facility. Based on the regulatory status of these facilities and on the location of these two facilities upgradient from the western portion of the Site, Apex interprets these adjoining automotive facilities as RECs for the Site.
- 13) The facility to the southeast of the Site at 5936 Carthage Court is identified on the EDR database report and was observed during the site reconnaissance as Smith Electrochemical Company.



This adjoining facility is listed on the RCRA-SQG, US AIRS, and PA Manifest databases. Hazardous waste reportedly generated at the facility include F001 spent halogenated solvents, F006 wastewater treatment sludges from electroplating operations, and F009 spent stripping and cleaning bath solutions from electroplating operations. One written informal notice of violation was issued to the facility in 1987. This facility is listed on the PA manifest database as being involved with the shipment of several regulated hazardous wastes, including D002 Corrosive Waste, D003 Reactive Waste, D005 Barium, D007 Chromium, D008 Lead, and F009 spent stripping and cleaning bath solutions from electroplating operations. Based on the location of this facility upgradient from the western portion of the Site, Apex interprets this facility as a REC.

De Minimis Conditions

14) Apex noted staining on the floor around the fork lift storage area on the eastern side of the Arena in the equipment and materials storage area. Staining was likely from hydraulic oil from the forklifts and was limited in extent. Apex interprets this forklift staining as a de minimis condition for the Site and recommends that an absorbent material be used to clean up these areas. Apex also noted de minimis floor staining beneath the equipment/tool table in the boiler room.

Vapor Migration

Subject to the above limitations for vapor intrusion discussed in **Section 1.4** of this report, as part of Apex's evaluation of the Site for the presence of RECs, the potential presence of hazardous substances or petroleum products in any form, including soil vapor, was evaluated. Based on all resources evaluated as part of this ESA, Apex identified several RECs that may pose a potential for a vapor intrusion risk to the Site.

Data Gaps

The ASTM Standard requires that the report identify the following: 1) *obvious* uses of the Site since 1940 or first development, whichever is *earlier*; and 2) significant "data gaps" which affect the ability of the Environmental Professional to identify *recognized environmental conditions*. A data gap by itself is not inherently significant. The report is also to include information on the sources consulted to address the data gaps. The following data gaps were identified:

 Historical information which was reviewed for this project, including historical aerial photographs, city directories, Sanborn Maps and topographic maps, enabled Apex to identify the first developed commercial use of the Site around 1943. Data gaps of greater than 5-year intervals



were present in historical information reviewed. However, based on the similar usage of the Site over the time period reviewed, these data gaps are not considered to be significant.

- An environmental lien and AUL search was not provided by the User to Apex for review during this assessment and was not performed by Apex as part of the scope of services for this assessment. Based on the ASTM Standard requirements, Apex interprets the lack of environmental lien and AUL search as a data gap for this Phase I ESA.
- Apex did not receive responses to all regulatory agency FOIA requests. Based on the regulatory status of the surrounding properties, Apex interprets this as a data gap for this Phase I ESA.

8.0 SIGNATURES AND EP STATEMENT

8.1 Statement of Responsible Environmental Professional

We declare that, to the best of our professional knowledge and belief, we meet the definition of Environmental Professional as defined in § 312.10 part of 40 CFR 312. We have the specific qualifications based on education, training and experience to assess a property of the nature, history and setting of the Site. We have developed and performed the all appropriate inquiries in conformance with the standards and practices set forth in 40 CFR Part 312.

Jane Allan, PhD Environmental Professional Senior Reviewer

Adam Flege, PG Environmental Professional Site Assessor

Adam Flage

8.2 Qualifications of Environmental Professionals and Site Assessor

Qualifications for Apex personnel responsible for the completion of this report are as follows:

Mr. Adam Flege is a professional geologist with a B.S. and M.S. in Geology and 14 years of experience performing Phase I ESAs. Mr. Flege has background in all aspects of environmental due diligence, including Phase I and Phase II ESAs and site remediation design and implementation. Mr. Flege is familiar with the current ASTM Practice E1527-13 and is an environmental professional.

Ms. Allan is a civil engineer with 16 years of experience in environmental consulting and 8 years of research experience in the area of transport and remediation of contaminants in the subsurface. Ms. Allan's consulting experience includes due diligence associated with commercial and industrial property transactions, site investigation and remedial actions. Her research experience focused on the construction and monitoring of pilot scale studies on migration of chlorinated solvents and remediation using soil vapor extraction. Ms. Allan is currently involved in both the technical coordination and project management of environmental projects that address soil, groundwater and indoor air issues.



9.0 REFERENCES

Standard Practice for Environmental Site Assessments: Phase I Environmental Site Assessment Process, ASTM Designation E1527-13. November 6, 2013.

Proposal for Phase I ESA, February 3, 2016

HISTORICAL INFORMATION

EDR Radius Map Report with Geocheck, February 10, 2016, Inquiry Number: 4535102.2s.

Aerial Photographs, February 11, 2016, Inquiry Number: 4535102.9.

Historical Topographic Maps, February 10, 2016, Inquiry Number: 4535102.4.

City Directories, February 10, 2016, Inquiry Number: 4535102.5.

PHYSICAL SETTING SOURCES

United States Geological Survey (USGS) Topographic Map, Cincinnati East, OH Quadrangle Map, 7.5 Minute Series, dated 2013.

USFWS National Wetlands Inventory wetlands mapper (http://www.fws.gov/wetlands/Data/Mapper.html).

FEMA Flood Insurance Rate Map (FIRM) (http://www.fema.gov/floodplain-management/flood-insurance-rate-map-firm).

NCSS Web Soil Survey (websoilsurvey.nrcs.usda.gov).



10.0 TERMINOLOGY

The following provides definitions and descriptions of certain terms that may be used in this report. Italics indicate terms that are defined by ASTM Standard Practice E1527-13. The Standard Practice should be referenced for further detail (such as the precise wording), related definitions or additional explanation regarding the meaning of terms.

Recognized Environmental Condition (REC) - the presence or likely presence of any hazardous substances or petroleum products in, on, or at a property: 1) due to any release to the environment; 2) under conditions indicative of a release to the environment; or 3) under conditions that indicate pose a material threat of a future release to the environment. De minimis conditions are not recognized environmental conditions.

De minimis condition – a condition that generally does not present a threat to human health or the environment and that generally would not be the subject of an enforcement action if brought to the attention of appropriate governmental agencies. Conditions determined to be *de minimis* conditions are not recognized environmental conditions or controlled recognized environmental conditions.

Controlled Recognized Environmental Condition - A recognized environmental condition resulting from a past release of hazardous substances or petroleum products that has been addressed to the satisfaction of the applicable regulatory authority (for example, as evidenced by the issuance of a no further action letter or equivalent, or meeting risk-based criteria established by regulatory authority), with hazardous substances or petroleum products allowed to remain in place subject to the implementation of required controls (for example, property use restrictions, activity and use limitations, institutional controls, or engineering controls). For example, if a leaking underground storage tank has been cleaned up to a commercial use standard, but does not meet unrestricted residential cleanup criteria, this would be considered a controlled recognized environmental condition. The "control" is represented by the restriction that the property remains commercial. A condition considered by the environmental professional to be a controlled recognized environmental condition shall be listed in the findings section of the Phase I Environmental Site Assessment report, and as a recognized environmental condition in the conclusions section of the Phase I Environmental Site Assessment report. NOTE: A condition identified as a controlled recognized environmental condition does not imply that the environmental professional has evaluated or confirmed the adequacy, implementation, or continued effectiveness of the required control that has been, or is intended to be, implemented.



Historical Recognized Environmental Condition (HREC) - A past release of any hazardous substances or petroleum products that has occurred in connection with the property and has been addressed to the satisfaction of the applicable regulatory authority or meeting unrestricted residential use criteria established by a regulatory authority, without subjecting the property to any required controls (for example, property use restrictions, activity and use limitations, institutional controls, or engineering controls). Before calling the past release a historical recognized environmental condition, the environmental professional must determine whether the past release is a recognized environmental condition at the time the Phase I Environmental Site Assessment is conducted (for example, if there has been a change in the regulatory criteria). If the EP considers the past release to be a recognized environmental condition at the time the Phase I ESA is conducted, the condition shall be included in the conclusions section of the report as a recognized environmental condition.

Material Threat – a physically observable or obvious threat which is reasonably likely to lead to a release that, in the opinion of the environmental professional, is threatening and might result in impact to public health or the environment. An example might include an aboveground storage tank system that contains a hazardous substance and which shows evidence of damage such that it may cause or contribute to tank integrity failure with a release of contents to the environment.

Migrate/migration - refers to the movement of hazardous substances or petroleum products in any form, including, for example, solid and liquid at the surface or subsurface, and vapor in the subsurface.

Data Gap - a lack of or inability to obtain information required by this practice despite good faith efforts by the environmental professional to gather such information. Data gaps may result from incompleteness in any of the activities required by this practice, including, but not limited to site reconnaissance (for example, an inability to conduct the site reconnaissance), and interviews (for example, an inability to interview the key site manager, regulatory officials, etc.). The report shall identify and comment on significant data gaps that affect the ability of the EP to identify recognized environmental conditions and identify the sources of information that were consulted to address the data gaps. A data gap by itself is not inherently significant.

Business Environmental Risk - a risk which can have a material environmental or environmentally-driven impact on the business associated with the current or planned use of a parcel of commercial real estate, not necessarily limited to those environmental issues required to be investigated in this practice. Consideration of business environmental risk issues may involve addressing one or more non-scope considerations, some of which are identified in Section 13 of ASTM E1527-13 and include, but are not limited to, Asbestos-Containing Building Materials; Biological agents; Cultural and historic resources; Ecological resources; Endangered species; Health and safety; Indoor air quality unrelated to releases of



hazardous substances or petroleum products into the environment; Industrial hygiene; Lead-Based Paint; Lead in Drinking Water; Mold; Radon; Regulatory compliance; and Wetlands.

Appendix 1

Figures

Image Provided By EDR USGS Topographic Maps E SEYMOUR AVE ELBROOK AVE 561 BREMONT AVE 650 HAMMEL **Site Location** RD STOVER ROSEDALE AVE LANGD 42 PORTMAN AVEL VARELMAN AVE Bond DALE RD Hil CARTHAGE DALEWOOD PL GARDEN LN GLENSIDE AVE ANDINA AVE NORTHCUT AVE DREX AVE AVONLEA AVE BERKLEY AVE FELDMAN AVE CATALINA AVE



FIGURE 1 - SITE LOCATION MAP CINCINNATI GARDENS 2250 Seymour Avenue Cincinnati, Ohio 45212

PREPARED FOR: Port of Greater Cincinnati

PROJ. MGR: Jane Allan DATE: 2/12/2016
DRAWN BY: Adam Flege PROJ. #: 1200576

Image Provided By EDR Aerials





FIGURE 2 - SITE MAP CINCINNATI GARDENS 2250 Seymour Avenue Cincinnati, Ohio 45212

PREPARED FOR: Port of Greater Cincinnati

PROJ. MGR: Jane Allan DATE: 2/12/2016
DRAWN BY: Adam Flege PROJ. #: 1200576





FIGURE 3 - SITE LAYOUT CINCINNATI GARDENS 2250 Seymour Avenue Cincinnati, Ohio 45212

PREPARED FOR: Port of Greater Cincinnati

PROJ. MGR: Jane Allan DATE: 2/12/2016
DRAWN BY: Adam Flege PROJ. #: 1200576

Appendix 2

Representative Site Photographs



View of west side of Site looking southeast.



View of the west side of the Site looking northeast.



View of the north side of the Site looking east.



View of the south side of the Site and adjoining Mark's Auto Body.



View of the south side of the Site. Note trash compactor.



View of east side of the Site looking west.



View of east side of the Site looking northwest. Note trash compactor and suspected fuel oil UST location.



View of the eastern side of the Site looking west.



View of the northeastern portion of the Site looking north.



View of the east side of the Site looking south.



View of the north side of the Site looking south.



View of the western Site parking lot.



View of the south side off the Site. Note drum storage, pole mounted transformer, and equipment storage trailer.



View of the southeastern corner of the Site. Note maintenance garage, drum storage, and equipment storage trailer.



View of the south side of the Site building looking south. Note drum tire and plumbing storage beneath storage trailer.




Drum Storage, potassium hydroxide solution and unlabeled metal drums.



Drum storage, potassium hydroxide solution.



Drum tire and plumbing storage beneath storage trailer.



Drum tire and plumbing storage beneath storage trailer.



View of trash compactor hydraulics and solid waste trash receptacles. No surficial staining noted.



View of Mark's Auto Body and CAI's Towing and Recovery to the south of the Site.



View of Dick's Autocoustics at 2290 Seymour Avenue to the south of the Site.



View of CAI's Towing and Recovery and residential properties to the south of the Site along Carthage Court.




View of Smith Electrochemical Company metal finishing to the southeast of the Site across Carthage Court.



View of Mike's Automotive and former Machine Shop building to the east of the Site.




View of the former Machine Shop buildings south of Mike's Automotive garage to the east of the Site.



View of Mike's Automotive storage/salvage lot to the east of the Site. This lot was formerly occupied by a bulk oil station as late as 1981.



View of the vacant parking lot on the southwestern portion of the Site.



View of the northern parking lot looking east. Note former auto sales lot circa 1948 and filling station circa 1950 on the northeastern portion of the Site.



View of the northern parking lot looking northwest. Note adjoining gasoline station to the north.



View of the adjoining commercial properties and gasoline station to the north.



View of the railroad line on the eastern side of the eastern parking lot portion of the Site. The northeastern portion of the Site was historically improved as a filling station and an automobile sales lot.



View of eastern parking lot (former auto sales lot circa 1948 and filling station circa 1950) and adjoining commercial and industrial properties.



Southwestern parking lot with roll-off dumpsters, tractor trailers, and trailer containers.




Auxiliary skate building interior.



Battery charging area.



Boiler room with two boilers on right side of image. Suspected 10,000-gallon fuel oil UST outside on left side off image.



Boiler room. Note two fuel oil ASTs and three boiler tanks.



Cafeteria room.



Chemical storage.



Cleaning chemical storage area.



De Minimis staining in battery recharge area.



Equipment and chemical storage in auxiliary building.



Equipment and material storage.



Equipment materials and chemical storage.



Equipment storage.



Equipment tools in boiler room. Note de minimis floor staining beneath tools table.



Generator motor and oil staining running to floor drain.



Generator motor. Note oil pan and staining.



Heating oil ASTs formerly used to supply fuel to boilers.




Hydraulic oil floor staining from forklifts in eastern storage area.



Janitorial and equipment room with chemical storage.



Laundry room.



One of two onsite elevators with mechanical equipment located on 3rd floor.



Paint and equipment storage by office in boiler room.



Paint and fuel storage.



Storage area in southern auxiliary skate building.



Storage area underneath seating on eastern side of the Site building.



Storage area with refrigeration oil containers.



Sump pump in boiler room.



Typical hallway in the Site Arena building.



Typical janitorial sink.



Typical restroom at the Site.



Typical propane powered Site forklift.



View of the Site circa 1948.



View of former auto sales facility on the northeastern portion of the Site circa 1948 and location of former filling station circa 1950.




View of former commercial properties to the east of the Site circa 1948.



View of former commercial properties to the north of the Site circa 1948.



View of southern portion of the Site and adjoining property to the south circa 1948.



View of Arena seating at the Site.



View of the interior Arena.



View of the northeastern entrance to the Site building. Note standing water from rain event.

Appendix 3

ASTM Questionnaire and Other Documentation Provided by User



ASTM E1527-13 USER QUESTIONNAIRE

ASTM	LIJZI-IJ UJEN GULJIIONNAINE		
Site Name:	Cincinnati Gardens		
Site Address:	2250 Seymour Avenue		
Respondent Name:	Melissa Johnson		
Respondent Title/Company:	Dir. of Industrial Development;	ort of	f Greatinati
Date:	2/25/16	Dev.	Autho
must provide the following info provide this information could res	f 2001 (the "Brownfields Amendments", 40 CFR Part 3 promation (if available) to the environmental profession sult in a determination that "all appropriate inquiry" is not a may identify a "data gap" which could impact the Phase	al. Fai	lure to te, and
Question:		Yes	No
	ecords (or judicial records where appropriate) identify any diagainst the property under federal, tribal, state or local law?		
	nase I Environmental Site Assessment (ESA) includes a ental liens as an added-scope item (in accordance with).		
2. Activity and Land Use Limitation Did a search of recorded land title re AULs, such as engineering controls,	ecords (or judicial records where appropriate) identify any land use restrictions or institutional controls that are in place and or recorded against the property under federal, tribal, state		V
The scope of work for this Ph	nase I ESA includes a search of recorded AULs as an added-		

scope item (in accordance with ASTM E1527-13 Section 6.2).

of the chemicals and processes used by this type of business?

Do you have any specialized knowledge or experience related to the property or nearby properties? For example, are you involved in the same line of business as the current or former occupants of the property or an adjoining property so that you would have specialized knowledge

Does the purchase price being paid for this property reflect any adjustments from the fair market value of the property? (If you conclude that the value is lower than the fair market price, have you considered whether the lower purchase price is because contamination is known or believed to

3. Specialized Knowledge or Experience

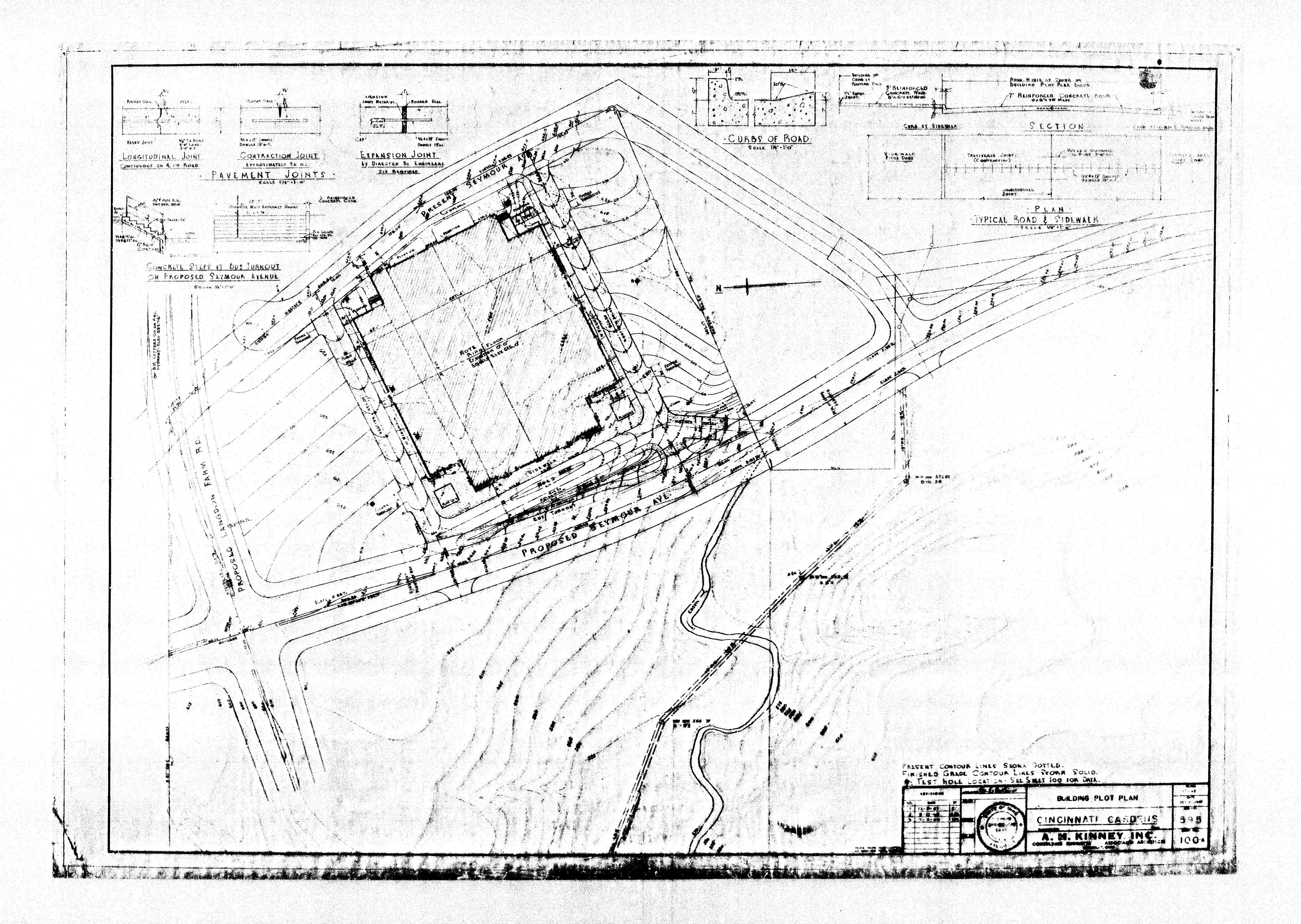
4. Purchase Price vs. Fair Market Value

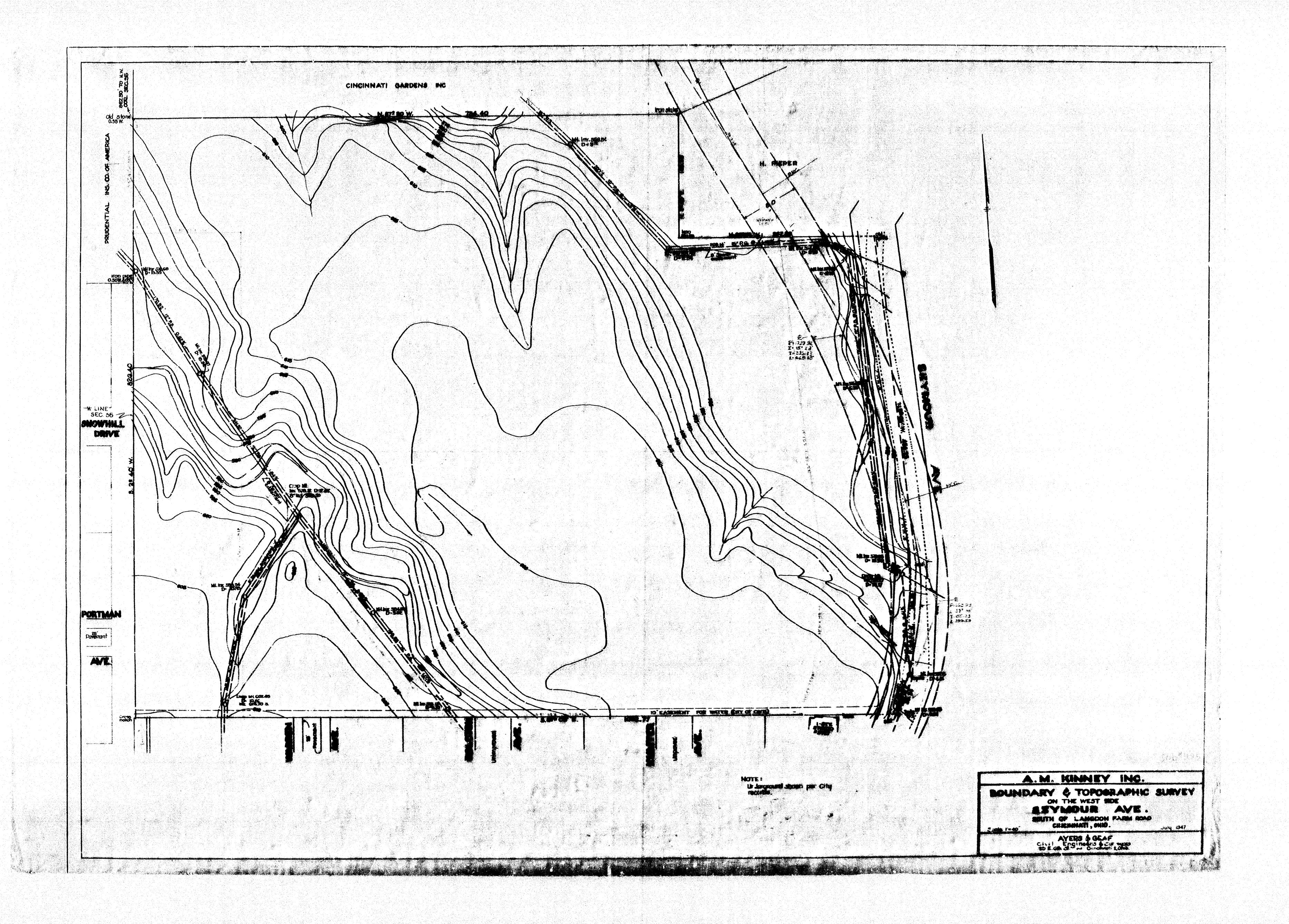
be present at the property?)

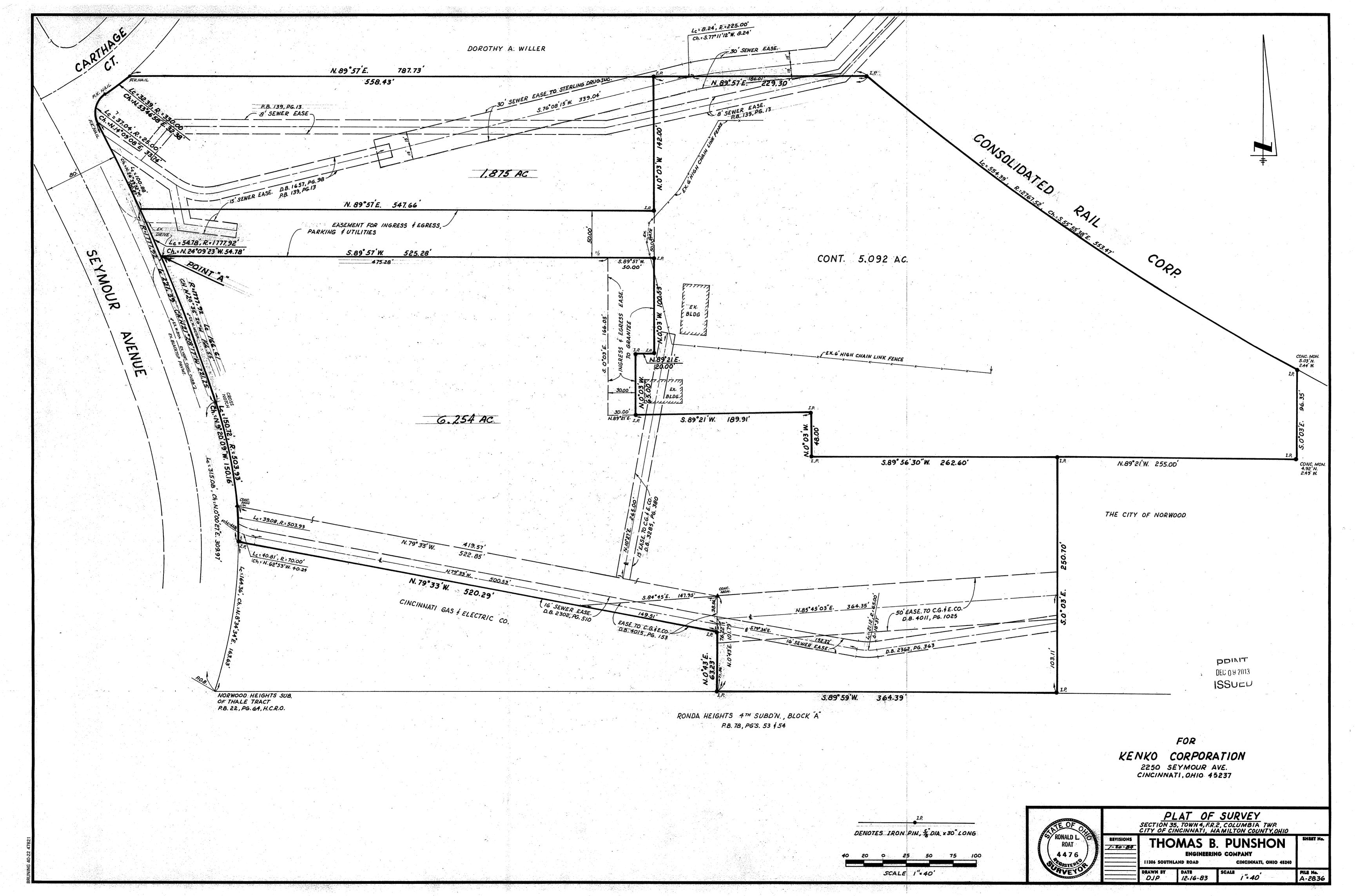


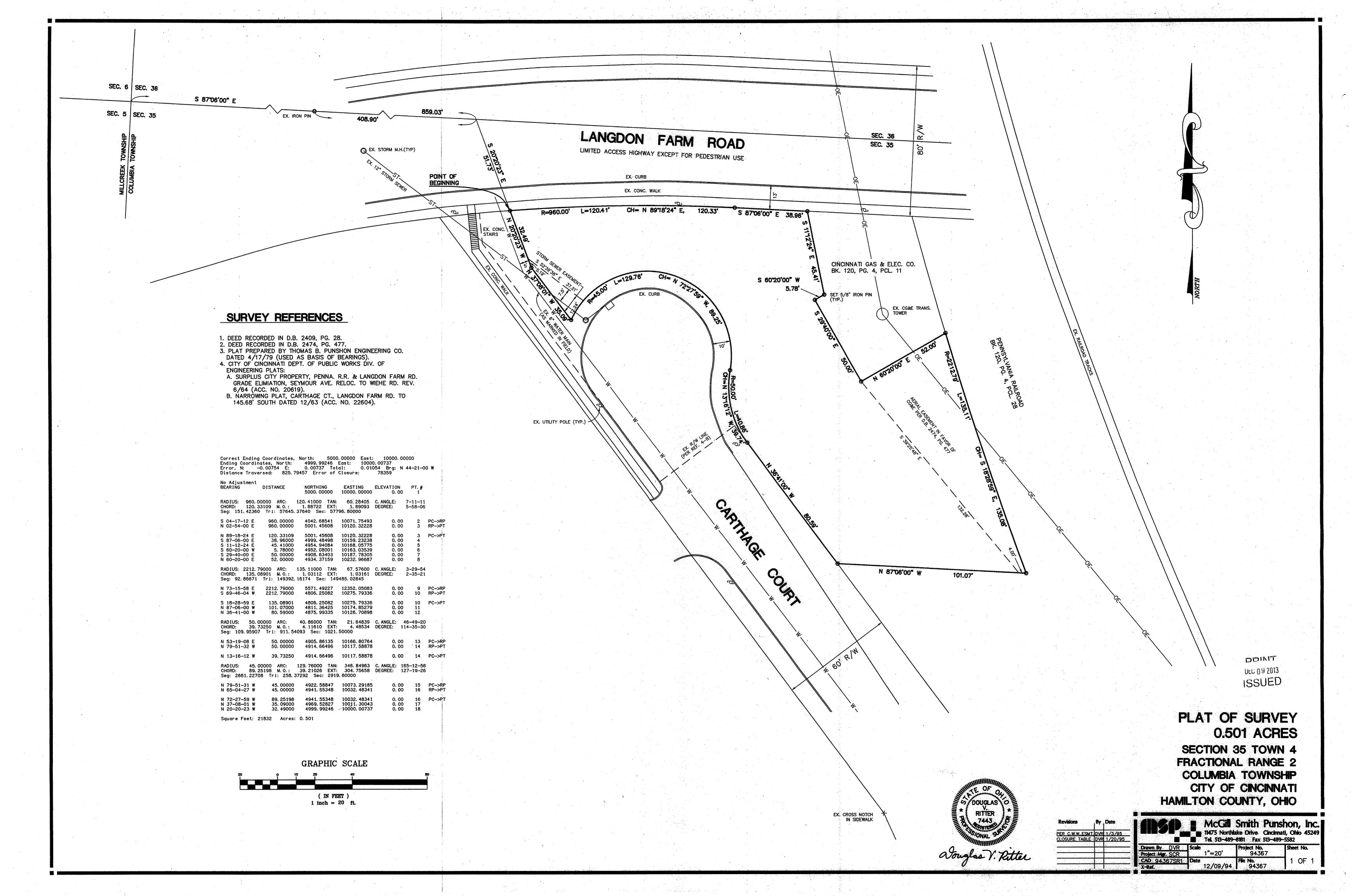
V
/

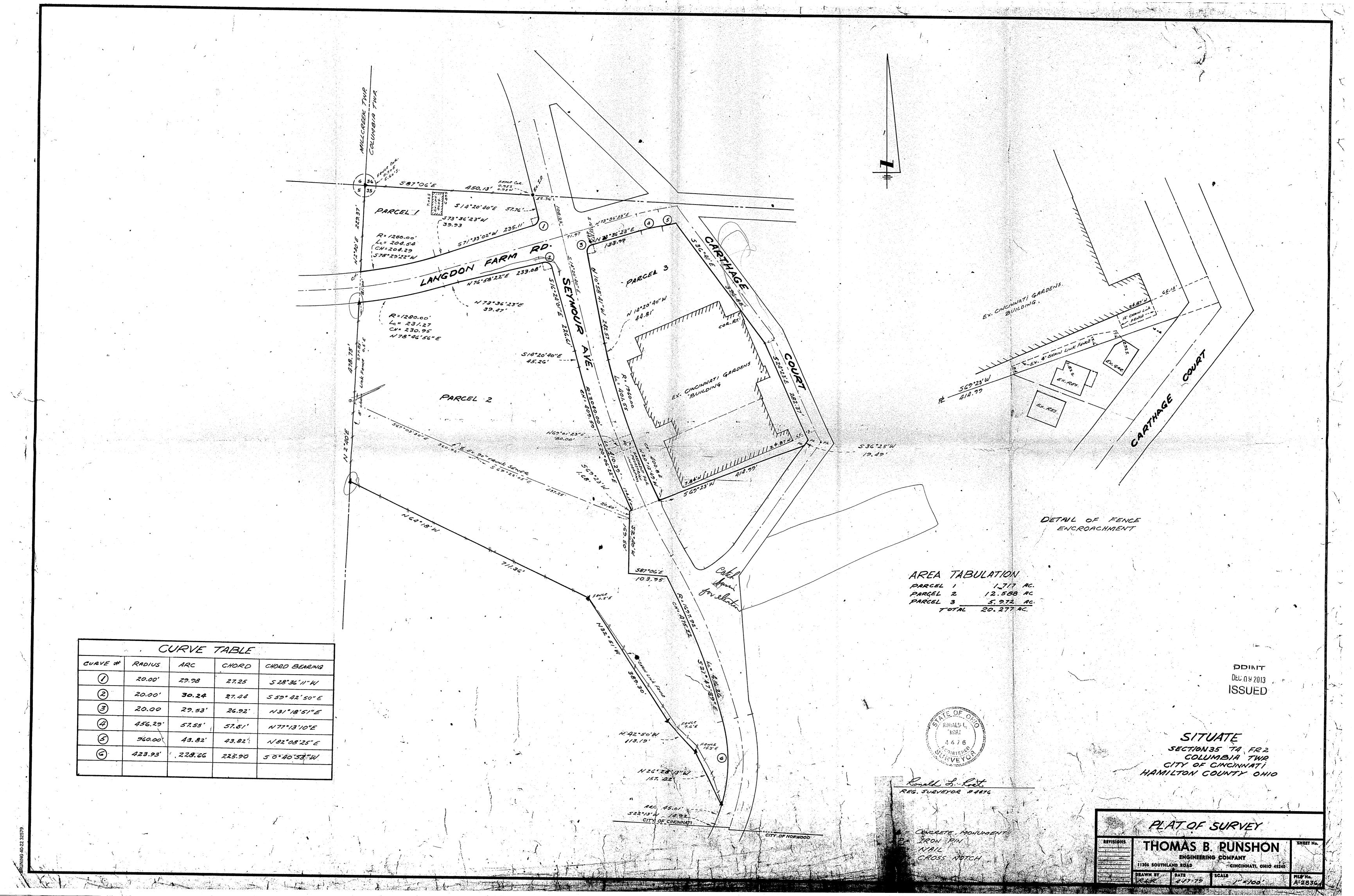
<u>PLEASE PROVIDE EXPLANATION FOR ALL "YES" ANSWERS, OR ATTACH SUPPORTING DOCUMENTS.</u>

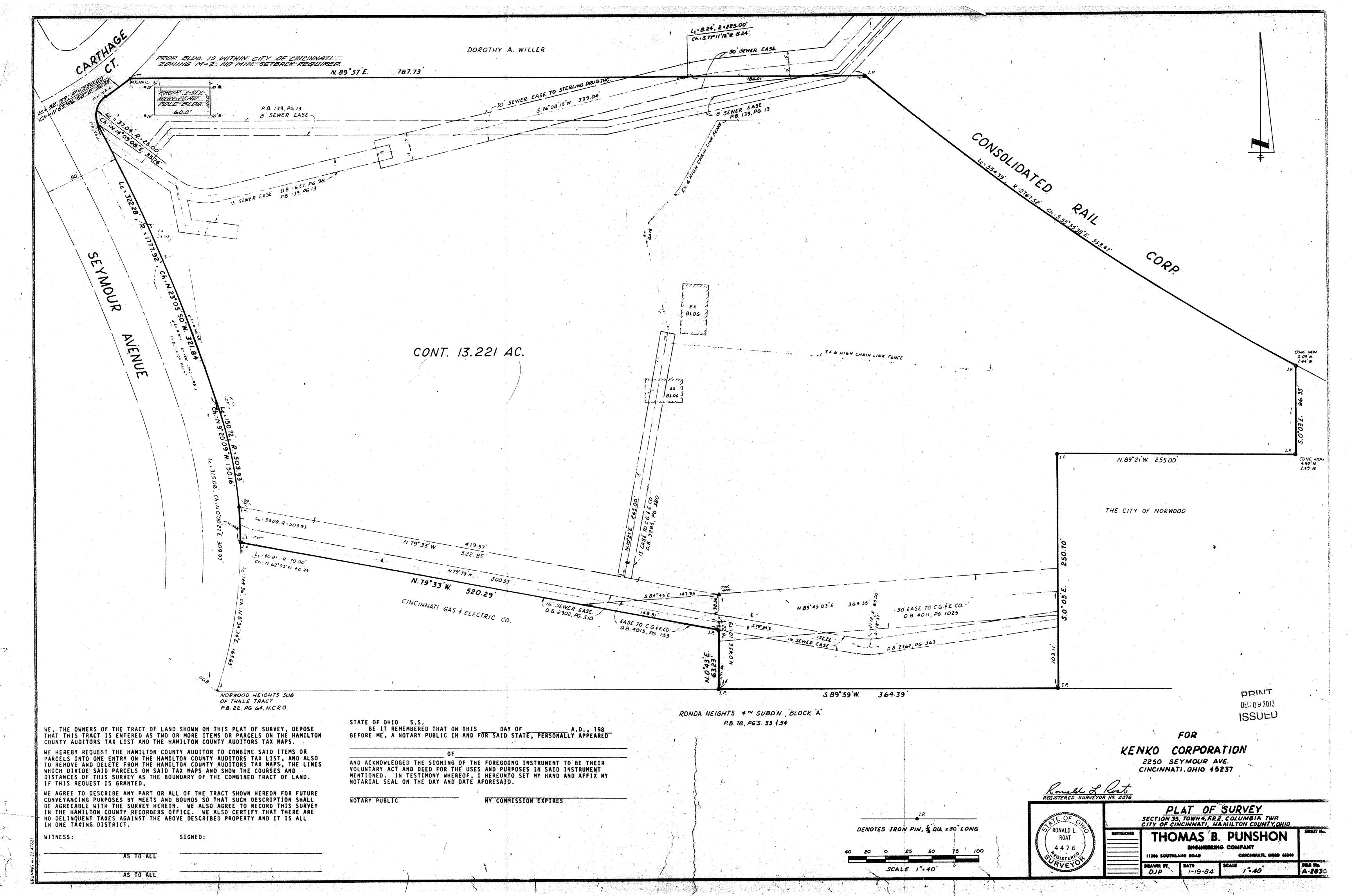


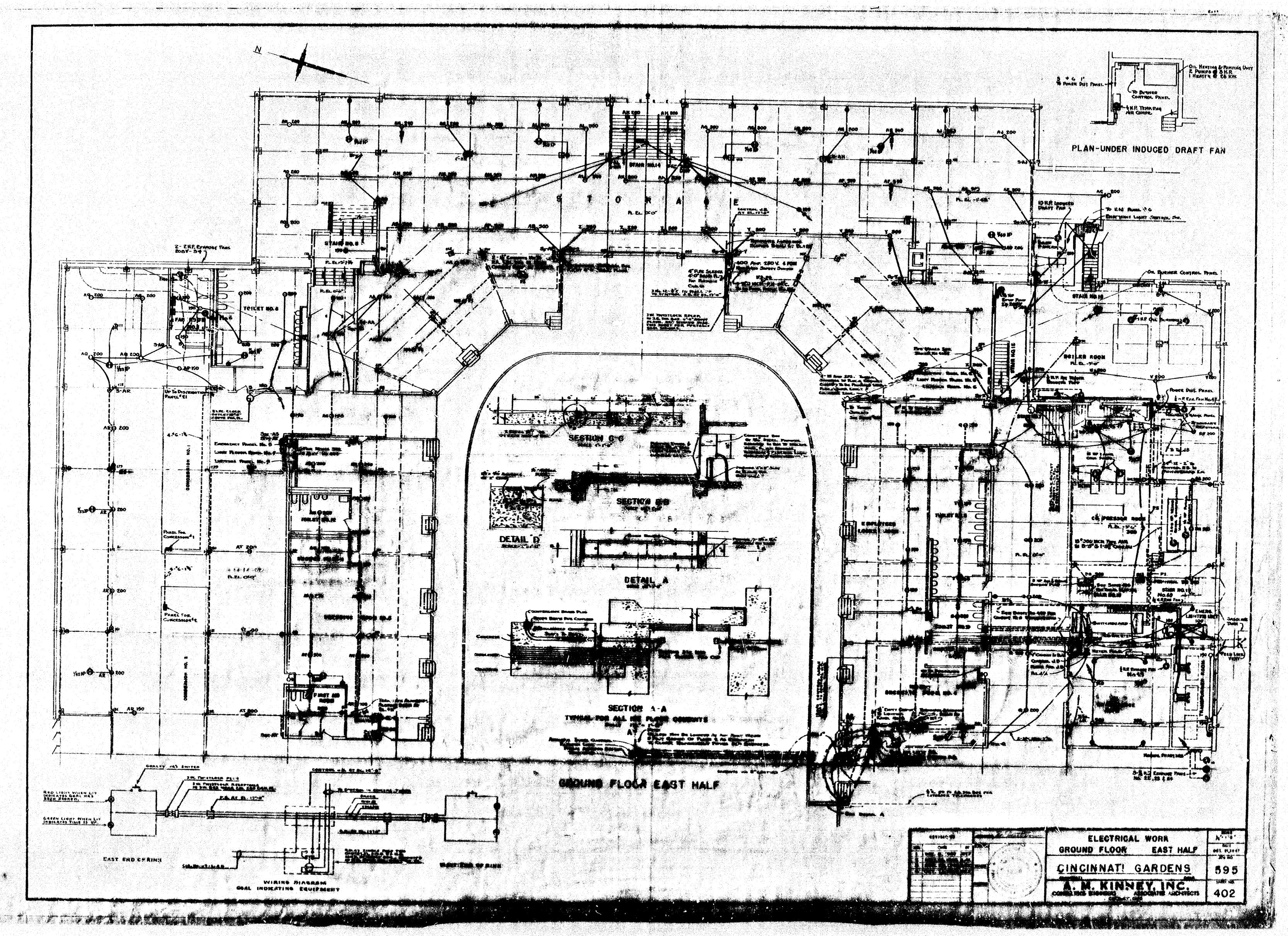




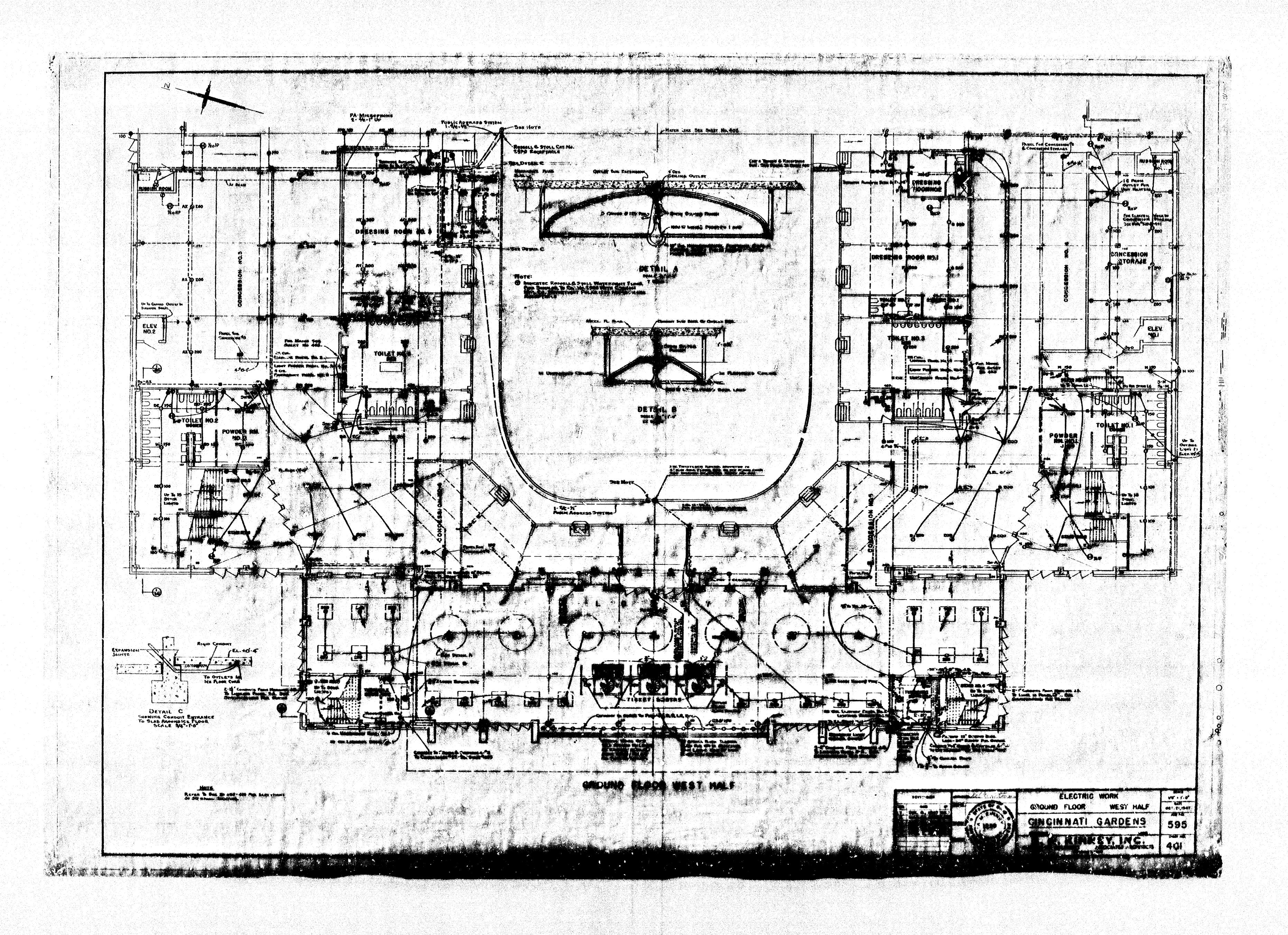


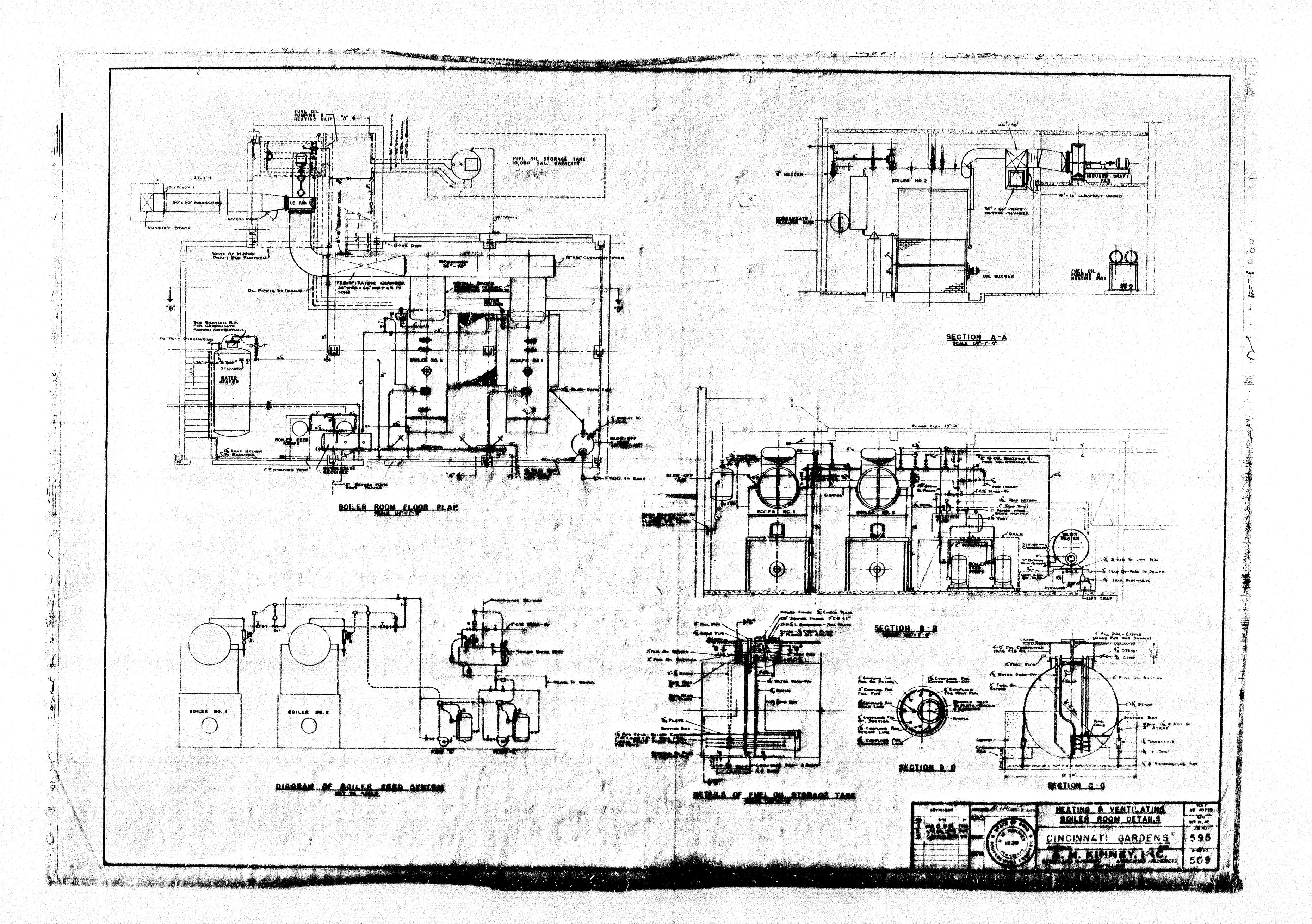






A Control of the Cont





Appendix 5

Environmental Database Report

Confidential 20-Acre Property

2250 Seymour Avenue Cincinnati, OH 45212

Inquiry Number: 4535102.2s

February 10, 2016

The EDR Radius Map™ Report with GeoCheck®

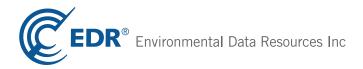


TABLE OF CONTENTS

SECTION	PAGE
Executive Summary	ES1
Overview Map.	2
Detail Map.	3
Map Findings Summary.	4
Map Findings.	8
Orphan Summary	
Government Records Searched/Data Currency Tracking	GR-1
GEOCHECK ADDENDUM	
Physical Setting Source Addendum	A-1
Physical Setting Source Summary	A-2
Physical Setting Source Map	A-10
Physical Setting Source Map Findings	A-11
Physical Setting Source Records Searched.	PSGR-

Thank you for your business. Please contact EDR at 1-800-352-0050 with any questions or comments.

Disclaimer - Copyright and Trademark Notice

This Report contains certain information obtained from a variety of public and other sources reasonably available to Environmental Data Resources, Inc. It cannot be concluded from this Report that coverage information for the target and surrounding properties does not exist from other sources. NO WARRANTY EXPRESSED OR IMPLIED, IS MADE WHATSOEVER IN CONNECTION WITH THIS REPORT. ENVIRONMENTAL DATA RESOURCES, INC. SPECIFICALLY DISCLAIMS THE MAKING OF ANY SUCH WARRANTIES, INCLUDING WITHOUT LIMITATION, MERCHANTABILITY OR FITNESS FOR A PARTICULAR USE OR PURPOSE. ALL RISK IS ASSUMED BY THE USER. IN NO EVENT SHALL ENVIRONMENTAL DATA RESOURCES, INC. BE LIABLE TO ANYONE, WHETHER ARISING OUT OF ERRORS OR OMISSIONS, NEGLIGENCE, ACCIDENT OR ANY OTHER CAUSE, FOR ANY LOSS OF DAMAGE, INCLUDING, WITHOUT LIMITATION, SPECIAL, INCIDENTAL, CONSEQUENTIAL, OR EXEMPLARY DAMAGES. ANY LIABILITY ON THE PART OF ENVIRONMENTAL DATA RESOURCES, INC. IS STRICTLY LIMITED TO A REFUND OF THE AMOUNT PAID FOR THIS REPORT. Purchaser accepts this Report "AS IS". Any analyses, estimates, ratings, environmental risk levels or risk codes provided in this Report are provided for illustrative purposes only, and are not intended to provide, nor should they be interpreted as providing any facts regarding, or prediction or forecast of, any environmental risk for any property. Only a Phase I Environmental Site Assessment performed by an environmental professional can provide information regarding the environmental risk for any property. Additionally, the information provided in this Report is not to be construed as legal advice.

Copyright 2016 by Environmental Data Resources, Inc. All rights reserved. Reproduction in any media or format, in whole or in part, of any report or map of Environmental Data Resources, Inc., or its affiliates, is prohibited without prior written permission.

EDR and its logos (including Sanborn and Sanborn Map) are trademarks of Environmental Data Resources, Inc. or its affiliates. All other trademarks used herein are the property of their respective owners.

EXECUTIVE SUMMARY

A search of available environmental records was conducted by Environmental Data Resources, Inc (EDR). The report was designed to assist parties seeking to meet the search requirements of EPA's Standards and Practices for All Appropriate Inquiries (40 CFR Part 312), the ASTM Standard Practice for Environmental Site Assessments (E 1527-13) or custom requirements developed for the evaluation of environmental risk associated with a parcel of real estate.

TARGET PROPERTY INFORMATION

ADDRESS

2250 SEYMOUR AVENUE CINCINNATI, OH 45212

COORDINATES

Latitude (North): 39.1813170 - 39° 10′ 52.74″ Longitude (West): 84.4552200 - 84° 27′ 18.79″

Universal Tranverse Mercator: Zone 16 UTM X (Meters): 719813.9 UTM Y (Meters): 4339774.5

Elevation: 614 ft. above sea level

USGS TOPOGRAPHIC MAP ASSOCIATED WITH TARGET PROPERTY

Target Property Map: 5964771 CINCINNATI EAST, OH

Version Date: 2013

AERIAL PHOTOGRAPHY IN THIS REPORT

Portions of Photo from: 20110822 Source: USDA

MAPPED SITES SUMMARY

Target Property Address: 2250 SEYMOUR AVENUE CINCINNATI, OH 45212

Click on Map ID to see full detail.

MAP ID	SITE NAME	ADDRESS	DATABASE ACRONYMS	RELATIVE ELEVATION	DIST (ft. & mi.) DIRECTION
1	CINCINNATI GARDENS I	2250 SEYMOUR AVE	FINDS		TP
A2	KESTLER J WM	8382 CARTHAGE PIKE	EDR Hist Auto	Higher	1 ft.
A3	OHIO REFINING CO	7447 CARTHAGE PIKE	EDR Hist Auto	Higher	1 ft.
A4	MIDVALE GARAGE CO T	7540 CARTHAGE PIKE	EDR Hist Auto	Higher	1 ft.
A5	SUBURBAN OIL STATION	7440 CARTHAGE PIKE	EDR Hist Auto	Higher	1 ft.
A6	KENTUCKY INDEPENDENT	7436 CARTHAGE PIKE	EDR Hist Auto	Higher	1 ft.
B7	MARKS MOTORS	2270 SEYMOUR AVE	RCRA-SQG, FINDS	Lower	22, 0.004, SSW
B8		2270 SEYMOUR AVE	EDR Hist Auto	Lower	22, 0.004, SSW
B9		2280 SEYMOUR AVE	EDR Hist Auto	Lower	57, 0.011, South
B10	DEALER SERVICE	2280 SEYMOUR	RCRA-SQG, FINDS	Lower	57, 0.011, South
C11	KEENAN OIL SERVICE	2350 SEYMOUR AVE	OHLUST	Lower	65, 0.012, South
C12	KEENAN OIL CO PLT 38	2350 SEYMOUR AVE	CERCLIS-NFRAP, CORRACTS, OH DERR, RCRA NonGe	n / Lower	65, 0.012, South
D13	SMITH ELECTRO CHEMIC	5936 CARTHAGE COURT	RCRA-SQG, US AIRS, PA MANIFEST	Lower	74, 0.014, SE
14		2020 LANGDON FARM R	EDR Hist Auto	Lower	75, 0.014, NW
D15	ARROW PETROLEUM CO	5930 CARTHAGE CT	EDR Hist Auto	Lower	112, 0.021, SE
E16	WRI, INC.	2150 LANGDON FARM RD	OH ARCHIVE UST	Higher	175, 0.033, NE
E17	WRI, INC.	2150 LANGDON FARM RD	OH LUST, OH UST	Higher	175, 0.033, NE
E18	FENTON RIGGING COMPA	2150 LANGDON FARM RD	RCRA-SQG, FINDS	Higher	175, 0.033, NE
E19	GEO DETZEL	2160 LANGDON FARM	RCRA-SQG, FINDS	Higher	221, 0.042, NE
F20		5722 CARTHAGE AVE	EDR Hist Auto	Lower	258, 0.049, South
F21	HOMESTEAD AUTO SALES	5722 CARTHAGE AVE	OH LUST, OH SPILLS	Lower	258, 0.049, South
G22	BARROWS CORP FORMER	2209 LANGDON FARM RD	US BROWNFIELDS	Higher	394, 0.075, ENE
G23	BARROWS CORP FORMER,	2209 LANGDON FARM RD	OH DERR	Higher	394, 0.075, ENE
G24	FORMER BARROWS CORP	2205 LANGDON FARM RD	OH LUST	Higher	406, 0.077, ENE
H25		2172 SEYMOUR AVE	EDR Hist Auto	Lower	419, 0.079, NNW
F26	VAN DYNE CROTTY INC	5706 CARTHAGE AVE	EDR Hist Cleaner	Higher	431, 0.082, South
H27		2098 SEYMOUR AVE	EDR Hist Auto	Lower	454, 0.086, NNW
H28	SEYMOUR SUNOCO	2098 SEYMOUR AVE	OH LUST, OH UST, OH ARCHIVE UST	Lower	454, 0.086, NNW
H29	SUNOCO SERVICE STATI	2098 SEYMOUR AVE	RCRA NonGen / NLR, FINDS	Lower	454, 0.086, NNW
G30	NCRGE LAUNDRY DRY CL	2204 LANGDON FARM	EDR Hist Cleaner	Higher	479, 0.091, ENE
G31	VALET CLEANERS	2204 TO 2206 LANGDON	RCRA-SQG	Higher	501, 0.095, ENE
l32	KALB LEONARD J	2060 DALE RD	EDR Hist Auto	Higher	522, 0.099, South
I33	UNITED DAIRY FARMERS	2059 DALE RD	OH LUST, OH UST, OH ARCHIVE UST	Higher	561, 0.106, South
l34	JIM S COMET SERVICE	2059 DALE RD	US AIRS, EDR Hist Auto	Higher	561, 0.106, South
G35	CINTECH INDUSTRIAL C	2217 LANGDON FARM RD	RCRA NonGen / NLR, FINDS	Higher	573, 0.109, ENE
G36	LANGDON FARM INDUSTR	2217 AND 2219 LANGDO	US BROWNFIELDS, FINDS	Higher	641, 0.121, ENE
J37	HILTON DAVIS CO.	2235 LANGDON FARM RD	OH ARCHIVE UST	Higher	796, 0.151, ENE
J38	NOVEON HILTON DAVIS	2235 LANGDON FARM RO	CERCLIS-NFRAP, CORRACTS, RCRA-TSDF, RCRA-LQG	, US.Higher	796, 0.151, ENE
J39	HILTON DAVIS CO.	2235 LANGDON FARM RD	OH LUST, OH UST	Higher	796, 0.151, ENE

MAPPED SITES SUMMARY

Target Property Address: 2250 SEYMOUR AVENUE CINCINNATI, OH 45212

Click on Map ID to see full detail.

MAP ID	SITE NAME	ADDRESS		ELATIVE LEVATION	DIST (ft. & mi.) DIRECTION
J40	HILTON-DAVIS CHEMICA	2235 LANGDON FARM RD	OH HIST LF, TSCA	Higher	796, 0.151, ENE
J41	EMERALD MATERIALS HI	2235 LANGDON FARM RD	OH DERR, OH SPILLS, OH AIRS	Higher	796, 0.151, ENE
42	FUSITE STAMPED PRODU	6265 WIEHE RD	OH DERR, OH VCP	Higher	1372, 0.260, NNE
43	JORDAN CROSSING	7030 SEYMOUR ROAD	US BROWNFIELDS, FINDS	Lower	1468, 0.278, WNW
K44	ROSE EXTERMINATOR CO	5421 CARTHAGE AVE	OH DERR	Higher	1532, 0.290, South
K45	ROSE EXTERMINATOR SI	5421 CARTHAGE AVENUE	CERCLIS, PRP	Higher	1532, 0.290, South
K46	ROSE EXTERMINATOR CO	5421 CARTHAGE AVENUE	US BROWNFIELDS	Higher	1532, 0.290, South
L47	IMPERIAL ADHESIVES,	6315 WIEHE RD	OH LUST, OH UST	Higher	1723, 0.326, NNE
L48	HENKEL CORPORATION (6315 WIEHE RD	OH DERR, OH SPILLS, RCRA NonGen / NLR, FTTS, HIST	Higher	1723, 0.326, NNE
49	SEYMOUR / JORDAN CRO	1931 SEYMOUR RAOD	US BROWNFIELDS, FINDS	Lower	1875, 0.355, NW
M50	SEYMOUR SHELL	1900 SEYMOUR	OH LUST, OH UST, OH ARCHIVE UST	Lower	2160, 0.409, NW
M51	HILLCREST SQUARE SHO	1880 SEYMOUR AVE	OH LUST, OH UST	Lower	2347, 0.445, NW
52	DEBARTOLO MALL	7030 READING RD	OH UNREG LTANKS, OH SPILLS	Lower	2413, 0.457, WNW
53	FORMER NORWOOD AUTO	5300 SECTION AVE	OH LUST, OH UST, OH ARCHIVE UST	Higher	2493, 0.472, SSW
N54	ASHLAND CHEMICAL CO,	1953 LOSANTIVILLE RD	OH DERR, OH ARCHIVE UST	Lower	2607, 0.494, North
N55	RECREATION COMMISSIO	1953 LOSANTIVILLE AV	OH LUST, OH UST	Lower	2607, 0.494, North
N56	MECHANICAL SUPPLIES	1953 LOSANTIVILLE AV	OH LUST, OH UST	Lower	2607, 0.494, North
N57	ASHLAND CHEMICAL CO	1953 LOSANTIVILLE RD	RCRA-TSDF, RCRA NonGen / NLR, US FIN ASSUR, FINDS,	Lower	2607, 0.494, North
58	EMERSON ELECTRIC CO	6000 FERNVIEW AVE	OH DERR, OH ARCHIVE UST, OH AIRS	Higher	3326, 0.630, ESE
59	GULF OIL GAS STATION	2290 LOSANTIVILLE AV	OH DERR	Lower	3460, 0.655, NNE
O 60	AMERICAN LAUNDRY MAC	5050 SECTION AVE	OH DERR, OH INST CONTROL, OH VCP	Higher	4044, 0.766, SSW
O61	NORCO, NORWOOD	4953 SECTION AVE	OH DERR, OH INST CONTROL, OH VCP, OH BROWNFIELD	OS,Higher	4073, 0.771, SSW
62	INNOVATIVE WOODWORKI	1901 ROSS AVE	OH DERR	Lower	4379, 0.829, SSW
63	SMITH & NIXON MFG FO	4817 SECTION AVE	OH DERR, OH BROWNFIELDS	Higher	4995, 0.946, SSW

TARGET PROPERTY SEARCH RESULTS

The target property was identified in the following records. For more information on this property see page 8 of the attached EDR Radius Map report:

Site Database(s) EPA ID

CINCINNATI GARDENS I 2250 SEYMOUR AVE CINCINNATI, OH 45212 FINDS

N/A

Registry ID:: 110006200681

DATABASES WITH NO MAPPED SITES

No mapped sites were found in EDR's search of available ("reasonably ascertainable ") government records either on the target property or within the search radius around the target property for the following databases:

STANDARD ENVIRONMENTAL RECORDS

Federal NPL site list

NPL..... National Priority List

Proposed NPL..... Proposed National Priority List Sites

NPL LIENS..... Federal Superfund Liens

Federal Delisted NPL site list

Delisted NPL..... National Priority List Deletions

Federal CERCLIS list

FEDERAL FACILITY..... Federal Facility Site Information listing

Federal RCRA generators list

RCRA-CESQG...... RCRA - Conditionally Exempt Small Quantity Generator

Federal institutional controls / engineering controls registries

LUCIS......Land Use Control Information System US ENG CONTROLS...... Engineering Controls Sites List

Federal ERNS list

ERNS..... Emergency Response Notification System

State- and tribal - equivalent CERCLIS

OH SHWS...... This state does not maintain a SHWS list. See the Federal CERCLIS list and Federal

NPL list.

State and tribal landfill and/or solid waste disposal site lists
--

OH SWF/LF..... Licensed Solid Waste Facilities

State and tribal leaking storage tank lists

INDIAN LUST..... Leaking Underground Storage Tanks on Indian Land

State and tribal registered storage tank lists

FEMA UST..... Underground Storage Tank Listing OH AST..... Above Ground Storage Tanks

INDIAN UST...... Underground Storage Tanks on Indian Land

State and tribal institutional control / engineering control registries

OH HIST ENG CONTROLS... Operation & Maintenance Agreements Database

OH HIST INST CONTROLS. Institutional Controls Database OH ENG CONTROLS...... Sites with Engineering Controls

State and tribal voluntary cleanup sites

INDIAN VCP..... Voluntary Cleanup Priority Listing

ADDITIONAL ENVIRONMENTAL RECORDS

Local Lists of Landfill / Solid Waste Disposal Sites

OH SWRCY..... Recycling Facility Listing

ODI...... Open Dump Inventory

Local Lists of Hazardous waste / Contaminated Sites

US HIST CDL..... National Clandestine Laboratory Register

OH CDL...... Clandestine Drug Lab Locations

US CDL..... Clandestine Drug Labs

Local Land Records

LIENS 2..... CERCLA Lien Information

Records of Emergency Release Reports

HMIRS..... Hazardous Materials Information Reporting System

Other Ascertainable Records

FUDS Formerly Used Defense Sites DOD Department of Defense Sites

SCRD DRYCLEANERS...... State Coalition for Remediation of Drycleaners Listing

EPA WATCH LIST..... EPA WATCH LIST

ICIS______ Integrated Compliance Information System MLTS_____ Material Licensing Tracking System

COAL ASH DOE...... Steam-Electric Plant Operation Data

COAL ASH EPA...... Coal Combustion Residues Surface Impoundments List

DOT OPS...... Incident and Accident Data

CONSENT..... Superfund (CERCLA) Consent Decrees

INDIAN RESERV...... Indian Reservations

UMTRA...... Uranium Mill Tailings Sites
LEAD SMELTERS.... Lead Smelter Sites
US MINES..... Mines Master Index File
OH COAL ASH..... Coal Ash Disposal Site Listing
OH DRYCLEANERS..... Drycleaner Facility Listing

OH HIST USD..... Urban Setting Designations Database

OH LEAD..... Lead Inspections Listing
OH TOWNGAS..... DERR Towngas Database

OH UIC...... Underground Injection Wells Listing OH USD...... Urban Setting Designation Sites

EDR HIGH RISK HISTORICAL RECORDS

EDR Exclusive Records

EDR MGP..... EDR Proprietary Manufactured Gas Plants

EDR RECOVERED GOVERNMENT ARCHIVES

Exclusive Recovered Govt. Archives

SURROUNDING SITES: SEARCH RESULTS

Surrounding sites were identified in the following databases.

Elevations have been determined from the USGS Digital Elevation Model and should be evaluated on a relative (not an absolute) basis. Relative elevation information between sites of close proximity should be field verified. Sites with an elevation equal to or higher than the target property have been differentiated below from sites with an elevation lower than the target property.

Page numbers and map identification numbers refer to the EDR Radius Map report where detailed data on individual sites can be reviewed.

Sites listed in **bold italics** are in multiple databases.

Unmappable (orphan) sites are not considered in the foregoing analysis.

STANDARD ENVIRONMENTAL RECORDS

Federal CERCLIS list

CERCLIS: The Comprehensive Environmental Response, Compensation and Liability Information System contains data on potentially hazardous waste sites that have been reported to the USEPA by states, municipalities, private companies and private persons, pursuant to Section 103 of the Comprehensive Environmental Response, Compensation and Liability Act (CERCLA). CERCLIS contains sites which are either proposed to or on the National Priorities List (NPL) and sites which are in the screening and assessment phase for possible inclusion on the NPL.

A review of the CERCLIS list, as provided by EDR, and dated 10/25/2013 has revealed that there is 1 CERCLIS site within approximately 0.5 miles of the target property.

Equal/Higher Elevation	Address	Direction / Distance	Map ID	Page
ROSE EXTERMINATOR SI	5421 CARTHAGE AVENUE	S 1/4 - 1/2 (0.290 mi.)	K45	120

Federal CERCLIS NFRAP site List

CERCLIS-NFRAP: Archived sites are sites that have been removed and archived from the inventory of CERCLIS sites. Archived status indicates that, to the best of EPA's knowledge, assessment at a site has been completed and that EPA has determined no further steps will be taken to list this site on the National Priorities List (NPL), unless information indicates this decision was not appropriate or other considerations require a recommendation for listing at a later time. This decision does not necessarily mean that there is no hazard associated with a given site; it only means that, based upon available information, the location is not judged to be a potential NPL site.

A review of the CERCLIS-NFRAP list, as provided by EDR, and dated 10/25/2013 has revealed that there are 2 CERCLIS-NFRAP sites within approximately 0.5 miles of the target property.

Equal/Higher Elevation	Address	Direction / Distance	Map ID	Page
NOVEON HILTON DAVIS	2235 LANGDON FARM RO	ENE 1/8 - 1/4 (0.151 mi.)	J38	79
Lower Elevation	Address	Direction / Distance	Map ID	Page
KEENAN OIL CO PLT 38	2350 SEYMOUR AVE	S 0 - 1/8 (0.012 mi.)	C12	14

Federal RCRA CORRACTS facilities list

CORRACTS: CORRACTS is a list of handlers with RCRA Corrective Action Activity. This report shows which nationally-defined corrective action core events have occurred for every handler that has had corrective action activity.

A review of the CORRACTS list, as provided by EDR, and dated 06/09/2015 has revealed that there are 2 CORRACTS sites within approximately 1 mile of the target property.

Equal/Higher Elevation	Address	Direction / Distance	Map ID	Page
NOVEON HILTON DAVIS	2235 LANGDON FARM RO	ENE 1/8 - 1/4 (0.151 mi.)	J38	79
Lower Elevation	Address	Direction / Distance	Map ID	Page
KEENAN OIL CO PLT 38	2350 SEYMOUR AVE	S 0 - 1/8 (0.012 mi.)	C12	14

Federal RCRA non-CORRACTS TSD facilities list

RCRA-TSDF: RCRAInfo is EPA's comprehensive information system, providing access to data supporting the Resource Conservation and Recovery Act (RCRA) of 1976 and the Hazardous and Solid Waste Amendments (HSWA) of 1984. The database includes selective information on sites which generate, transport, store, treat and/or dispose of hazardous waste as defined by the Resource Conservation and Recovery Act (RCRA). Transporters are individuals or entities that move hazardous waste from the generator offsite to a facility that can recycle, treat, store, or dispose of the waste. TSDFs treat, store, or dispose of the waste.

A review of the RCRA-TSDF list, as provided by EDR, and dated 06/09/2015 has revealed that there are 2 RCRA-TSDF sites within approximately 0.5 miles of the target property.

Equal/Higher Elevation	Address	Direction / Distance	Map ID	Page
NOVEON HILTON DAVIS	2235 LANGDON FARM RO	ENE 1/8 - 1/4 (0.151 mi.)	J38	79
Lower Elevation	Address	Direction / Distance	Map ID	Page
ASHLAND CHEMICAL CO	1953 LOSANTIVILLE RD	N 1/4 - 1/2 (0.494 mi.)	N57	167

Federal RCRA generators list

RCRA-LQG: RCRAInfo is EPA's comprehensive information system, providing access to data supporting the Resource Conservation and Recovery Act (RCRA) of 1976 and the Hazardous and Solid Waste Amendments (HSWA) of 1984. The database includes selective information on sites which generate, transport, store, treat and/or dispose of hazardous waste as defined by the Resource Conservation and Recovery Act (RCRA). Large quantity generators (LQGs) generate over 1,000 kilograms (kg) of hazardous waste, or over 1 kg of acutely hazardous waste per month.

A review of the RCRA-LQG list, as provided by EDR, and dated 06/09/2015 has revealed that there is 1 RCRA-LQG site within approximately 0.25 miles of the target property.

Equal/Higher Elevation	Address	Direction / Distance	Map ID	Page
NOVEON HILTON DAVIS	2235 LANGDON FARM RO	ENE 1/8 - 1/4 (0.151 mi.)	J38	<i>7</i> 9

RCRA-SQG: RCRAInfo is EPA's comprehensive information system, providing access to data supporting the Resource Conservation and Recovery Act (RCRA) of 1976 and the Hazardous and Solid Waste Amendments (HSWA) of 1984. The database includes selective information on sites which generate, transport, store, treat and/or dispose of hazardous waste as defined by the Resource Conservation and Recovery Act (RCRA). Small quantity generators (SQGs) generate between 100 kg and 1,000 kg of hazardous waste per month.

A review of the RCRA-SQG list, as provided by EDR, and dated 06/09/2015 has revealed that there are 6 RCRA-SQG sites within approximately 0.25 miles of the target property.

Equal/Higher Elevation	Address	Direction / Distance	Map ID	Page
FENTON RIGGING COMPA	2150 LANGDON FARM RD	NE 0 - 1/8 (0.033 mi.)	E18	37
GEO DETZEL	2160 LANGDON FARM	NE 0 - 1/8 (0.042 mi.)	E19	38
VALET CLEANERS	2204 TO 2206 LANGDON	ENE 0 - 1/8 (0.095 mi.)	G31	57
Lower Elevation	Address	Direction / Distance	Map ID	Page
MARKS MOTORS	2270 SEYMOUR AVE	SSW 0 - 1/8 (0.004 mi.)	<i>B7</i>	9
DEALER SERVICE	2280 SEYMOUR	S 0 - 1/8 (0.011 mi.)	B10	12

Lower Elevation	Address	Direction / Distance	Map ID	Page
SMITH ELECTRO CHEMIC	5936 CARTHAGE COURT	SE 0 - 1/8 (0.014 mi.)	D13	20

Federal institutional controls / engineering controls registries

US INST CONTROL: A listing of sites with institutional controls in place. Institutional controls include administrative measures, such as groundwater use restrictions, construction restrictions, property use restrictions, and post remediation care requirements intended to prevent exposure to contaminants remaining on site. Deed restrictions are generally required as part of the institutional controls.

A review of the US INST CONTROL list, as provided by EDR, and dated 09/10/2015 has revealed that there is 1 US INST CONTROL site within approximately 0.5 miles of the target property.

Equal/Higher Elevation	Address	Direction / Distance	Map ID	Page
NOVEON HILTON DAVIS	2235 LANGDON FARM RO	ENE 1/8 - 1/4 (0.151 mi.)	J38	<i>7</i> 9

State- and tribal - equivalent CERCLIS

OH DERR: The DERR database is an index of sites for which Ohio EPA maintains files. It includes sites with known or suspected contamination, but a site's inclusion in the database does not mean that it is now or has ever been contaminated.

A review of the OH DERR list, as provided by EDR, and dated 10/09/2015 has revealed that there are 13 OH DERR sites within approximately 1 mile of the target property.

Equal/Higher Elevation	Address	Direction / Distance	Map ID	Page
BARROWS CORP FORMER, Activity: SA DERR ld: 531003054	2209 LANGDON FARM RD	ENE 0 - 1/8 (0.075 mi.)	G23	43
EMERALD MATERIALS HI Activity: SA DERR Id: 531000773 DERR Id: 531002973	2235 LANGDON FARM RD	ENE 1/8 - 1/4 (0.151 mi.)	J41	116
FUSITE STAMPED PRODU Activity: VAP DERR Id: 531002799	6265 WIEHE RD	NNE 1/4 - 1/2 (0.260 mi.)	42	117
ROSE EXTERMINATOR CO Activity: SA DERR ld: 531002597	5421 CARTHAGE AVE	S 1/4 - 1/2 (0.290 mi.)	K44	120
HENKEL CORPORATION (EMERSON ELECTRIC CO Activity: RR DERR ld: 531001435	6315 WIEHE RD 6000 FERNVIEW AVE	NNE 1/4 - 1/2 (0.326 mi.) ESE 1/2 - 1 (0.630 mi.)	L48 58	136 178
AMERICAN LAUNDRY MAC Activity: COF, VAP DERR Id: 531002281	5050 SECTION AVE	SSW 1/2 - 1 (0.766 mi.)	O60	179
NORCO, NORWOOD	4953 SECTION AVE	SSW 1/2 - 1 (0.771 mi.)	O61	182

Activity: COF, VAP DERR Id: 531002790 SMITH & NIXON MFG FO **4817 SECTION AVE** SSW 1/2 - 1 (0.946 mi.) 63 185 Activity: COF DERR Id: 531002877 **Lower Elevation Address Direction / Distance** Map ID **Page KEENAN OIL CO PLT 38** 2350 SEYMOUR AVE S 0 - 1/8 (0.012 mi.) C12 14 Activity: SA DERR Id: 531000436 ASHLAND CHEMICAL CO, 1953 LOSANTIVILLE RD N 1/4 - 1/2 (0.494 mi.) N54 162 DERR Id: 531002967 DERR Id: 531003133 **GULF OIL GAS STATION** 2290 LOSANTIVILLE AV NNE 1/2 - 1 (0.655 mi.) 179 59 Activity: SA DERR ld: 531003182 INNOVATIVE WOODWORKI 1901 ROSS AVE SSW 1/2 - 1 (0.829 mi.) 185 62 Activity: SA DERR Id: 531003079

State and tribal leaking storage tank lists

OH LUST: The Leaking Underground Storage Tank Incident Reports contain an inventory of reported leaking underground storage tank incidents. The data come from the Department of Commerce Division of State Fire Marshal's List of Reported Petroleum Underground Storage Tank Release Incidents.

A review of the OH LUST list, as provided by EDR, and dated 11/15/2015 has revealed that there are 13 OH LUST sites within approximately 0.5 miles of the target property.

Equal/Higher Elevation	Address	Direction / Distance	Map ID	Page
WRI, INC. FR Status: Inactive FR Status: NFA: NFR Status: Active FR Status: T1N: Tie Facility Status: Inactive FR Status: NFFacility Status: Active FR Status: T1N	er 1 Notification FA: No Further Action	NE 0 - 1/8 (0.033 mi.)	E17	34
FORMER BARROWS CORP FR Status: Inactive FR Status: NFA: N Facility Status: Inactive FR Status: NFA		ENE 0 - 1/8 (0.077 mi.)	G24	44
UNITED DAIRY FARMERS FR Status: Inactive FR Status: NFA: N Facility Status: Inactive FR Status: NFA: N		S 0 - 1/8 (0.106 mi.)	133	58
HILTON DAVIS CO. FR Status: Inactive FR Status: NFA: N Facility Status: Inactive FR Status: NFA: N		ENE 1/8 - 1/4 (0.151 mi.)	J39	115
IMPERIAL ADHESIVES, FR Status: Inactive FR Status: NFA: N Facility Status: Inactive FR Status: NFA: N		NNE 1/4 - 1/2 (0.326 mi.)	L47	127
FORMER NORWOOD AUTO	5300 SECTION AVE	SSW 1/4 - 1/2 (0.472 mi.)	53	156

FR Status: Active FR Status: T1S: Tier 1 Source Investigation Facility Status: Active FR Status: T1S: Tier 1 Source Investigation

Lower Elevation	Address	Direction / Distance	Map ID	Page
KEENAN OIL SERVICE FR Status: Inactive FR Status: NFA: No Facility Status: Inactive FR Status: NFA		S 0 - 1/8 (0.012 mi.)	C11	14
HOMESTEAD AUTO SALES FR Status: Active FR Status: CLO: Clos Facility Status: Active FR Status: CLO:	- 	S 0 - 1/8 (0.049 mi.)	F21	41
SEYMOUR SUNOCO FR Status: Inactive FR Status: NFA: No FR Status: Active FR Status: T1N: Tier Facility Status: Inactive FR Status: NFA Facility Status: Active FR Status: T1N: Table	1 Notification : No Further Action	NNW 0 - 1/8 (0.086 mi.)	H28	45
SEYMOUR SHELL FR Status: Inactive FR Status: NFA: No Facility Status: Inactive FR Status: NFA		NW 1/4 - 1/2 (0.409 mi.)	M50	149
HILLCREST SQUARE SHO FR Status: Inactive FR Status: NFA: No Facility Status: Inactive FR Status: NFA		NW 1/4 - 1/2 (0.445 mi.)	M51	155
RECREATION COMMISSIO FR Status: Inactive FR Status: NFA: No Facility Status: Inactive FR Status: NFA		N 1/4 - 1/2 (0.494 mi.)	N55	165
MECHANICAL SUPPLIES FR Status: Inactive FR Status: NFA: No Facility Status: Inactive FR Status: NFA		N 1/4 - 1/2 (0.494 mi.)	N56	166

OH UNREG LTANKS: A suspected or confirmed release of petroleum from a non-regulated UST.

A review of the OH UNREG LTANKS list, as provided by EDR, and dated 08/25/1999 has revealed that there is 1 OH UNREG LTANKS site within approximately 0.5 miles of the target property.

Lower Elevation	Address	Direction / Distance	мар ір	Page
DEBARTOLO MALL	7030 READING RD	WNW 1/4 - 1/2 (0.457 mi.)	52	156
- W. O DDT				

Facility Status: RPT Facility Id: 311796

Incident Number: 31991200

State and tribal registered storage tank lists

OH UST: The Underground Storage Tank database contains registered USTs. USTs are regulated under Subtitle I of the Resource Conservation and Recovery Act (RCRA). The data come from the Department of Commerce Division of State Fire Marshal's Facility File.

A review of the OH UST list, as provided by EDR, and dated 11/15/2015 has revealed that there are 4

OH UST sites within approximately 0.25 miles of the target property.

Equal/Higher Elevation	Address	Direction / Distance	Map ID	Page
WRI, INC. Facility Id: 31000504 Tank Status: REM - Removed	2150 LANGDON FARM RD	NE 0 - 1/8 (0.033 mi.)	E17	34
UNITED DAIRY FARMERS Facility Id: 31000458 Tank Status: CIU - Currently In Use	2059 DALE RD	S 0 - 1/8 (0.106 mi.)	133	58
HILTON DAVIS CO. Facility Id: 31001037 Tank Status: REM - Removed	2235 LANGDON FARM RD	ENE 1/8 - 1/4 (0.151 mi.)	J39	115
Lower Elevation	Address	Direction / Distance	Map ID	Page
SEYMOUR SUNOCO Facility Id: 31000096 Tank Status: REM - Removed Tank Status: CIU - Currently In Use	2098 SEYMOUR AVE	NNW 0 - 1/8 (0.086 mi.)	H28	45

State and tribal voluntary cleanup sites

OH VCP: Ohio EPA, Voluntary Action Program Sites.

A review of the OH VCP list, as provided by EDR, and dated 10/09/2015 has revealed that there is 1 OH VCP site within approximately 0.5 miles of the target property.

Equal/Higher Elevation	Address	Direction / Distance	Map ID	Page
FUSITE STAMPED PRODU	6265 WIEHE RD	NNE 1/4 - 1/2 (0.260 mi.)	42	117
DERR ID: 531002799				

ADDITIONAL ENVIRONMENTAL RECORDS

Local Brownfield lists

US BROWNFIELDS: The EPA's listing of Brownfields properties from the Cleanups in My Community program, which provides information on Brownfields properties for which information is reported back to EPA, as well as areas served by Brownfields grant programs.

A review of the US BROWNFIELDS list, as provided by EDR, and dated 09/21/2015 has revealed that there are 5 US BROWNFIELDS sites within approximately 0.5 miles of the target property.

Equal/Higher Elevation	Address	Direction / Distance	Map ID	Page
BARROWS CORP FORMER	2209 LANGDON FARM RD	ENE 0 - 1/8 (0.075 mi.)	G22	41
LANGDON FARM INDUSTR	2217 AND 2219 LANGDO	ENE 0 - 1/8 (0.121 mi.)	G36	74
ROSE EXTERMINATOR CO	5421 CARTHAGE AVENUE	S 1/4 - 1/2 (0.290 mi.)	K46	124
Lower Elevation	Address	Direction / Distance	Map ID	Page
JORDAN CROSSING	7030 SEYMOUR ROAD	WNW 1/4 - 1/2 (0.278 mi.,	43	118

Lower Elevation	Address	Direction / Distance	Map ID	Page
SEYMOUR / JORDAN CRO	1931 SEYMOUR RAOD	NW 1/4 - 1/2 (0.355 mi.)	49	147

Local Lists of Landfill / Solid Waste Disposal Sites

OH HIST LF: A list of about 1200 old abandoned dumps or landfills. This database was developed from Ohio EPA staff notebooks and other information dating from the mid-1970s.

A review of the OH HIST LF list, as provided by EDR, and dated 01/01/1980 has revealed that there is 1 OH HIST LF site within approximately 0.5 miles of the target property.

Equal/Higher Elevation	Address	Direction / Distance	Map ID	Page
HILTON-DAVIS CHEMICA	2235 LANGDON FARM RD	ENE 1/8 - 1/4 (0.151 mi.)	J40	116

Local Lists of Registered Storage Tanks

OH ARCHIVE UST: Underground storage tank records that have been removed from the Underground Storage Tank database.

A review of the OH ARCHIVE UST list, as provided by EDR, and dated 11/15/2015 has revealed that there are 4 OH ARCHIVE UST sites within approximately 0.25 miles of the target property.

Equal/Higher Elevation	Address	Direction / Distance	Map ID	Page
WRI, INC. Tank Status: REM Facility Id: 31000504 Facility Number: 31000504	2150 LANGDON FARM RD	NE 0 - 1/8 (0.033 mi.)	E16	32
UNITED DAIRY FARMERS Tank Status: CIU Facility Id: 31000458 Facility Number: 31000458	2059 DALE RD	S 0 - 1/8 (0.106 mi.)	<i>1</i> 33	58
HILTON DAVIS CO. Tank Status: REM Facility Id: 31001037 Facility Number: 31001037	2235 LANGDON FARM RD	ENE 1/8 - 1/4 (0.151 mi.)	J37	78
Lower Elevation	Address	Direction / Distance	Map ID	Page
SEYMOUR SUNOCO Tank Status: CIU	2098 SEYMOUR AVE	NNW 0 - 1/8 (0.086 mi.)	H28	45

Tank Status: CIU
Tank Status: REM
Facility Id: 31000096
Facility Number: 31000096

Other Ascertainable Records

RCRA NonGen / NLR: RCRAInfo is EPA's comprehensive information system, providing access to data supporting the Resource Conservation and Recovery Act (RCRA) of 1976 and the Hazardous and Solid Waste Amendments (HSWA) of 1984. The database includes selective information on sites which generate, transport, store, treat and/or dispose of hazardous waste as defined by the Resource Conservation and Recovery Act (RCRA). Non-Generators do not presently generate hazardous waste.

A review of the RCRA NonGen / NLR list, as provided by EDR, and dated 06/09/2015 has revealed that there are 3 RCRA NonGen / NLR sites within approximately 0.25 miles of the target property.

Equal/Higher Elevation	Address	Direction / Distance	Map ID	Page
CINTECH INDUSTRIAL C	2217 LANGDON FARM RD	ENE 0 - 1/8 (0.109 mi.)	G35	63
Lower Elevation	Address	Direction / Distance	Map ID	Page
KEENAN OIL CO PLT 38	2350 SEYMOUR AVE	S 0 - 1/8 (0.012 mi.)	C12	14

2020 COR ACTION: The EPA has set ambitious goals for the RCRA Corrective Action program by creating the 2020 Corrective Action Universe. This RCRA cleanup baseline includes facilities expected to need corrective action. The 2020 universe contains a wide variety of sites. Some properties are heavily contaminated while others were contaminated but have since been cleaned up. Still others have not been fully investigated yet, and may require little or no remediation. Inclusion in the 2020 Universe does not necessarily imply failure on the part of a facility to meet its RCRA obligations.

A review of the 2020 COR ACTION list, as provided by EDR, and dated 04/22/2013 has revealed that there is 1 2020 COR ACTION site within approximately 0.25 miles of the target property.

Equal/Higher Elevation	Address	Direction / Distance	Map ID	Page
NOVEON HILTON DAVIS	2235 LANGDON FARM RO	ENE 1/8 - 1/4 (0.151 mi.)	J38	79

PA MANIFEST: Hazardous waste manifest information.

A review of the PA MANIFEST list, as provided by EDR, has revealed that there is 1 PA MANIFEST site within approximately 0.25 miles of the target property.

Lower Elevation	Address	Direction / Distance	Map ID	Page
SMITH ELECTRO CHEMIC	5936 CARTHAGE COURT	SE 0 - 1/8 (0.014 mi.)	D13	20
Generator EPA Id: OHD004236022				

EDR HIGH RISK HISTORICAL RECORDS

EDR Exclusive Records

EDR Hist Auto: EDR has searched selected national collections of business directories and has collected listings of potential gas station/filling station/service station sites that were available to EDR

researchers. EDR's review was limited to those categories of sources that might, in EDR's opinion, include gas station/filling station/service station establishments. The categories reviewed included, but were not limited to gas, gas station, gasoline station, filling station, auto, automobile repair, auto service station, service station, etc. This database falls within a category of information EDR classifies as "High Risk Historical Records", or HRHR. EDR's HRHR effort presents unique and sometimes proprietary data about past sites and operations that typically create environmental concerns, but may not show up in current government records searches.

A review of the EDR Hist Auto list, as provided by EDR, has revealed that there are 14 EDR Hist Auto sites within approximately 0.125 miles of the target property.

Equal/Higher Elevation	Address	Direction / Distance	Map ID	Page
KESTLER J WM	8382 CARTHAGE PIKE	0 - 1/8 (0.000 mi.)	A2	8
OHIO REFINING CO	7447 CARTHAGE PIKE	0 - 1/8 (0.000 mi.)	A3	8
MIDVALE GARAGE CO T	7540 CARTHAGE PIKE	0 - 1/8 (0.000 mi.)	A4	9
SUBURBAN OIL STATION	7440 CARTHAGE PIKE	0 - 1/8 (0.000 mi.)	A5	9
KENTUCKY INDEPENDENT	7436 CARTHAGE PIKE	0 - 1/8 (0.000 mi.)	A6	9
KALB LEONARD J	2060 DALE RD	S 0 - 1/8 (0.099 mi.)	132	58
JIM S COMET SERVICE	2059 DALE RD	S 0 - 1/8 (0.106 mi.)	<i>1</i> 34	62
Lower Elevation	Address	Direction / Distance	Map ID	Page
Lower Elevation Not reported	Address 2270 SEYMOUR AVE	Direction / Distance SSW 0 - 1/8 (0.004 mi.)	Map ID B8	Page
Not reported	2270 SEYMOUR AVE	SSW 0 - 1/8 (0.004 mi.)	B8	11
Not reported Not reported	2270 SEYMOUR AVE 2280 SEYMOUR AVE	SSW 0 - 1/8 (0.004 mi.) S 0 - 1/8 (0.011 mi.)	B8 B9	11 12
Not reported Not reported Not reported	2270 SEYMOUR AVE 2280 SEYMOUR AVE 2020 LANGDON FARM R	SSW 0 - 1/8 (0.004 mi.) S 0 - 1/8 (0.011 mi.) NW 0 - 1/8 (0.014 mi.)	B8 B9 14	11 12 31
Not reported Not reported Not reported ARROW PETROLEUM CO	2270 SEYMOUR AVE 2280 SEYMOUR AVE 2020 LANGDON FARM R 5930 CARTHAGE CT	SSW 0 - 1/8 (0.004 mi.) S 0 - 1/8 (0.011 mi.) NW 0 - 1/8 (0.014 mi.) SE 0 - 1/8 (0.021 mi.)	B8 B9 14 D15	11 12 31 31

EDR Hist Cleaner: EDR has searched selected national collections of business directories and has collected listings of potential dry cleaner sites that were available to EDR researchers. EDR's review was limited to those categories of sources that might, in EDR's opinion, include dry cleaning establishments. The categories reviewed included, but were not limited to dry cleaners, cleaners, laundry, laundromat, cleaning/laundry, wash & dry etc. This database falls within a category of information EDR classifies as "High Risk Historical Records", or HRHR. EDR's HRHR effort presents unique and sometimes proprietary data about past sites and operations that typically create environmental concerns, but may not show up in current government records searches.

A review of the EDR Hist Cleaner list, as provided by EDR, has revealed that there are 2 EDR Hist Cleaner sites within approximately 0.125 miles of the target property.

Equal/Higher Elevation	Address	Direction / Distance	Map ID	Page
VAN DYNE CROTTY INC	5706 CARTHAGE AVE	S 0 - 1/8 (0.082 mi.)	F26	44
NCRGE LAUNDRY DRY CL	2204 LANGDON FARM	ENE 0 - 1/8 (0.091 mi.)	G30	56

Due to poor or inadequate address information, the following sites were not mapped. Count: 3 records.

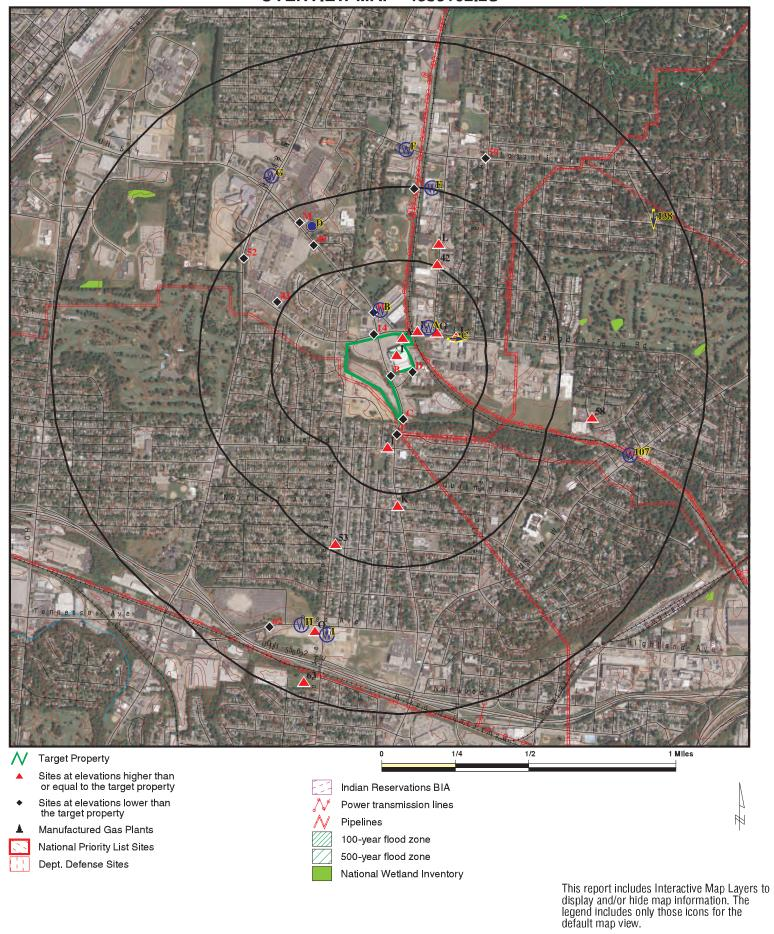
Site Name

GLOBE LOT NORWOOD

FRENCH PARK BALL FURNITURE Database(s)

OH DERR, OH ENG CONTROLS, OH INST CONTROL, OH VCP OH LUST, OH UST OH UNREG LTANKS

OVERVIEW MAP - 4535102.2S



CLIENT: CONTACT: APEX Companies LLC Adam Flege

INQUIRY#: 4535102.2s

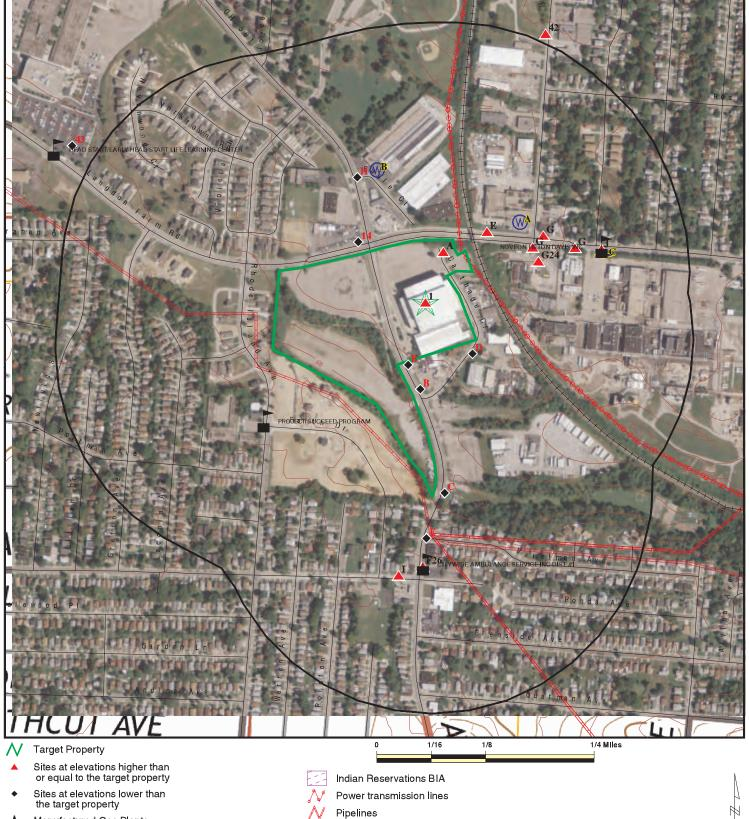
February 10, 2016 12:59 pm DATE:

Copyright © 2016 EDR, Inc. © 2015 TomTom Rel. 2015.

ADDRESS: 2250 Seymour Avenue

Cincinnati OH 45212 LAT/LONG: 39.181317 / 84.45522

DETAIL MAP - 4535102.2S



Manufactured Gas Plants

Sensitive Receptors

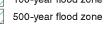
National Priority List Sites

Dept. Defense Sites





100-year flood zone



This report includes Interactive Map Layers to display and/or hide map information. The legend includes only those icons for the default map view.

SITE NAME: Confidential 20-Acre Property

ADDRESS: 2250 Seymour Avenue

Cincinnati OH 45212 LAT/LONG: 39.181317 / 84.45522 APEX Companies LLC Adam Flege

CLIENT: CONTACT: INQUIRY#: 4535102.2s

DATE: February 10, 2016 1:01 pm

Copyright © 2016 EDR, Inc. © 2015 TomTom Rel. 2015.

Database	Search Distance (Miles)	Target Property	< 1/8	1/8 - 1/4	1/4 - 1/2	1/2 - 1	> 1	Total Plotted	
STANDARD ENVIRONMENT	TAL RECORDS								
Federal NPL site list									
NPL Proposed NPL NPL LIENS	1.000 1.000 TP		0 0 NR	0 0 NR	0 0 NR	0 0 NR	NR NR NR	0 0 0	
Federal Delisted NPL sit	e list								
Delisted NPL	1.000		0	0	0	0	NR	0	
Federal CERCLIS list									
FEDERAL FACILITY CERCLIS	0.500 0.500		0 0	0 0	0 1	NR NR	NR NR	0 1	
Federal CERCLIS NFRAI	P site List								
CERCLIS-NFRAP	0.500		1	1	0	NR	NR	2	
Federal RCRA CORRACTS facilities list									
CORRACTS	1.000		1	1	0	0	NR	2	
Federal RCRA non-COR	RACTS TSD fa	acilities list							
RCRA-TSDF	0.500		0	1	1	NR	NR	2	
Federal RCRA generators list									
RCRA-LQG RCRA-SQG RCRA-CESQG	0.250 0.250 0.250		0 6 0	1 0 0	NR NR NR	NR NR NR	NR NR NR	1 6 0	
Federal institutional controls / engineering controls registries									
LUCIS US ENG CONTROLS US INST CONTROL	0.500 0.500 0.500		0 0 0	0 0 1	0 0 0	NR NR NR	NR NR NR	0 0 1	
Federal ERNS list	0.300		U	'	U	INIX	INIX	'	
ERNS	TP		NR	NR	NR	NR	NR	0	
State- and tribal - equiva		•	IVIX	IVIX	IVIX	IVIX	IVIX	O	
OH SHWS OH DERR	N/A 1.000		N/A 2	N/A 1	N/A 4	N/A 6	N/A NR	N/A 13	
State and tribal landfill and/or solid waste disposal site lists									
OH SWF/LF	0.500		0	0	0	NR	NR	0	
State and tribal leaking storage tank lists									
OH LUST INDIAN LUST OH UNREG LTANKS	0.500 0.500 0.500		6 0 0	1 0 0	6 0 1	NR NR NR	NR NR NR	13 0 1	

Database	Search Distance (Miles)	Target Property	< 1/8	1/8 - 1/4	1/4 - 1/2	1/2 - 1	> 1	Total Plotted	
State and tribal registered	storage tan	k lists							
FEMA UST OH UST OH AST INDIAN UST	0.250 0.250 0.250 0.250		0 3 0 0	0 1 0 0	NR NR NR NR	NR NR NR NR	NR NR NR NR	0 4 0 0	
State and tribal institutional control / engineering control registries									
OH HIST ENG CONTROLS OH HIST INST CONTROLS OH ENG CONTROLS OH INST CONTROL			0 0 0 0	0 0 0 0	0 0 0 0	NR NR NR NR	NR NR NR NR	0 0 0 0	
State and tribal voluntary	cleanup site	es							
OH VCP INDIAN VCP	0.500 0.500		0 0	0 0	1 0	NR NR	NR NR	1 0	
State and tribal Brownfield	ds sites								
OH BROWNFIELDS	0.500		0	0	0	NR	NR	0	
ADDITIONAL ENVIRONMENTAL RECORDS									
Local Brownfield lists									
US BROWNFIELDS	0.500		2	0	3	NR	NR	5	
Local Lists of Landfill / So Waste Disposal Sites									
OH SWRCY OH HIST LF INDIAN ODI DEBRIS REGION 9 ODI	0.500 0.500 0.500 0.500 0.500		0 0 0 0	0 1 0 0	0 0 0 0	NR NR NR NR NR	NR NR NR NR NR	0 1 0 0	
Local Lists of Hazardous waste / Contaminated Sites									
US HIST CDL OH CDL US CDL	TP TP TP		NR NR NR	NR NR NR	NR NR NR	NR NR NR	NR NR NR	0 0 0	
Local Lists of Registered Storage Tanks									
OH ARCHIVE UST	0.250		3	1	NR	NR	NR	4	
Local Land Records									
LIENS 2	TP		NR	NR	NR	NR	NR	0	
Records of Emergency Release Reports									
HMIRS OH SPILLS OH SPILLS 90	TP TP TP		NR NR NR	NR NR NR	NR NR NR	NR NR NR	NR NR NR	0 0 0	

Database	Search Distance (Miles)	Target Property	< 1/8	1/8 - 1/4	1/4 - 1/2	1/2 - 1	> 1	Total Plotted
OH SPILLS 80	TP		NR	NR	NR	NR	NR	0
Other Ascertainable Rec	ords							
RCRA NonGen / NLR FUDS DOD SCRD DRYCLEANERS US FIN ASSUR EPA WATCH LIST 2020 COR ACTION TSCA TRIS SSTS ROD RMP RAATS PRP PADS ICIS FTTS MLTS COAL ASH DOE COAL ASH EPA PCB TRANSFORMER RADINFO HIST FTTS DOT OPS CONSENT INDIAN RESERV UMTRA LEAD SMELTERS US MINES FINDS OH AIRS OH COAL ASH OH CRO OH DRYCLEANERS OH FINANCIAL OH CRO OH DRYCLEANERS OH TOWNGAS OH UIC OH USD	0.250 1.000 1.000 0.500 TP TP TP 0.250 TP TP 1.000 TP	1	3000RRORRRORRRRRRRRORRRROOORRORORORORORO	0000RR1RRRORRRRRRRRORRRROOORRORORORORORO	$N \circ \circ \circ N R R R R R R R R$	$N \circ \circ RRRRRRRRRRRRRRRRRRRRRRRRRRRRRRRRR$	RRRRRRRRRRRRRRRRRRRRRRRRRRRRRRRRRRR	3 0 0 0 0 0 0 0 0 0 0 0 0 0 0 0 0 0 0 0
EDR Exclusive Records EDR MGP	1.000		0	0	0	0	NR	0
LDI WIGI	1.000		U	U	U	U	INIX	U

Database	Search Distance (Miles)	Target Property	< 1/8	1/8 - 1/4	1/4 - 1/2	<u>1/2 - 1</u>	> 1	Total Plotted		
EDR Hist Auto EDR Hist Cleaner	0.125 0.125		14 2	NR NR	NR NR	NR NR	NR NR	14 2		
EDR RECOVERED GOVERNMENT ARCHIVES										
Exclusive Recovered	Govt. Archives									
OH RGA LF OH RGA LUST	TP TP		NR NR	NR NR	NR NR	NR NR	NR NR	0 0		
- Totals		1	44	11	17	6	0	79		

NOTES:

TP = Target Property

NR = Not Requested at this Search Distance

Sites may be listed in more than one database

N/A = This State does not maintain a SHWS list. See the Federal CERCLIS list.

Direction Distance

Distance Elevation Site EDR ID Number

EDR ID Number

EPA ID Number

1 CINCINNATI GARDENS INC FINDS 1005801490
Target 2250 SEYMOUR AVE N/A

Target 2250 SEYMOUR AVE Property CINCINNATI, OH 45212

FINDS:

Actual: Registry ID: 110006200681

614 ft.

Environmental Interest/Information System

The OH-CORE (Ohio - Core) database contains information commonly shared among the Ohio EPA environmental programs. The information is

facility-based, general in nature, and used to support specific

programmatic systems while simultaneously maintaining an inventory of

common facility-related data. Specific programmatic details are

maintained in programmatic databases.

A2 KESTLER J WM EDR Hist Auto 1009033522

8382 CARTHAGE PIKE N/A

< 1/8 CINCINNATI, OH

1 ft.

Site 1 of 5 in cluster A

Relative: EDR Historical Auto Stations:

Higher Name: KESTLER J WM

Year: 1925

Actual: Type: AUTOMOBILE GARAGES 617 ft.

Name: KESTLER J WM

Year: 1930

Type: AUTOMOBILE GARAGES

A3 OHIO REFINING CO EDR Hist Auto 1009033585 7447 CARTHAGE PIKE N/A

7447 CARTHAGE PIKE < 1/8 CINCINNATI, OH

1 ft.

Olivolività II, OII

1 16.

Site 2 of 5 in cluster A

Relative: EDR Historical Auto Stations:

Higher Name: OHIO REFINING CO

Year: 1925

Actual: Type: AUTOMOBILE FILLING STATIONS 616 ft.

Name: CITIES SERVICE OIL CO OF OHIO

Year: 1930

Type: GASOLINE AND OIL SERVICE STATIONS

Direction Distance

EDR ID Number Elevation Site **EPA ID Number** Database(s)

Α4 MIDVALE GARAGE CO THE **EDR Hist Auto** 1009033662 N/A

7540 CARTHAGE PIKE

CINCINNATI, OH < 1/8

1 ft.

Site 3 of 5 in cluster A

EDR Historical Auto Stations: Relative:

MIDVALE GARAGE CO THE Higher Name:

Year: 1920

Actual: Type: **AUTOMOBILE GARAGES**

617 ft.

Α5 SUBURBAN OIL STATION CO **EDR Hist Auto** 1009033257

N/A

7440 CARTHAGE PIKE

< 1/8 CINCINNATI, OH

1 ft.

Site 4 of 5 in cluster A

EDR Historical Auto Stations: Relative:

SUBURBAN OIL STATION CO Name: Higher

Year: 1925

Actual: AUTOMOBILE FILLING STATIONS Type:

617 ft.

KENTUCKY INDEPENDENT OIL CO THE **EDR Hist Auto** 1009033812 A6

7436 CARTHAGE PIKE N/A

CINCINNATI, OH < 1/8

1 ft.

Site 5 of 5 in cluster A

EDR Historical Auto Stations: Relative:

KENTUCKY INDEPENDENT OIL CO THE Name: Higher

Year: 1930

Actual: GASOLINE AND OIL SERVICE STATIONS Type: 617 ft.

В7 **MARKS MOTORS** RCRA-SQG 1000561531 SSW 2270 SEYMOUR AVE **FINDS** OHD987023595

CINCINNATI, OH 45212 < 1/8

0.004 mi.

22 ft. Site 1 of 4 in cluster B

RCRA-SQG: Relative:

Date form received by agency: 07/18/1991 Lower

Facility name: MARKS MOTORS Facility address: 2270 SEYMOUR AVE

Actual: 594 ft.

CINCINNATI, OH 45212

EPA ID: OHD987023595 Contact: MARK G HEFLIN Contact address: 2270 SEYMOUR AVE CINCINNATI, OH 45212

Contact country: US

Contact telephone: (513) 731-4273 Contact email: Not reported

EPA Region: 05

Classification: Small Small Quantity Generator

Description: Handler: generates more than 100 and less than 1000 kg of hazardous

> waste during any calendar month and accumulates less than 6000 kg of hazardous waste at any time; or generates 100 kg or less of hazardous waste during any calendar month, and accumulates more than 1000 kg of

Map ID MAP FINDINGS
Direction

Distance
Elevation Site Database(s)

MARKS MOTORS (Continued)

1000561531

EDR ID Number

EPA ID Number

hazardous waste at any time

Owner/Operator Summary:

Owner/operator name: HEFLIN MARK G

Owner/operator address: ADDRESS NOT REPORTED

NOT REPORTED, OH 00000

Owner/operator country: Not reported
Owner/operator telephone: (513) 731-4273
Legal status: Private

Owner/Operator Type: Owner
Owner/Op start date: Not reported
Owner/Op end date: Not reported

Handler Activities Summary:

U.S. importer of hazardous waste: No Mixed waste (haz. and radioactive): No Recycler of hazardous waste: No Transporter of hazardous waste: No Treater, storer or disposer of HW: No Underground injection activity: No On-site burner exemption: No Furnace exemption: No Used oil fuel burner: No Used oil processor: No User oil refiner: Nο Used oil fuel marketer to burner: Nο Used oil Specification marketer: No Used oil transfer facility: No Used oil transporter: No

. Waste code: D001

Waste name: IGNITABLE WASTE

. Waste code: D035

. Waste name: METHYL ETHYL KETONE

. Waste code: F003

. Waste name: THE FOLLOWING SPENT NONHALOGENATED SOLVENTS: XYLENE, ACETONE, ETHYL ACETATE, ETHYL BENZENE, ETHYL ETHER, METHYL ISOBUTYL KETONE, N-BUTYL

ALCOHOL, CYCLOHEXANONE, AND METHANOL; ALL SPENT SOLVENT MIXTURES/BLENDS CONTAINING, BEFORE USE, ONLY THE ABOVE SPENT NONHALOGENATED SOLVENTS; AND ALL SPENT SOLVENT MIXTURES/BLENDS CONTAINING, BEFORE USE, ONE OR MORE OF THE ABOVE NONHALOGENATED SOLVENTS, AND A TOTAL OF TEN PERCENT OR MORE (BY VOLUME) OF ONE OR MORE OF THOSE SOLVENTS LISTED IN F001, F002, F004, AND F005; AND STILL

BOTTOMS FROM THE RECOVERY OF THESE SPENT SOLVENTS AND SPENT SOLVENT

MIXTURES.

Waste code: F005

Waste name: THE FOLLOWING SPENT NONHALOGENATED SOLVENTS: TOLUENE, METHYL ETHYL

KETONE, CARBON DISULFIDE, ISOBUTANOL, PYRIDINE, BENZENE,

2-ETHOXYETHANOL, AND 2-NITROPROPANE; ALL SPENT SOLVENT MIXTURES/BLENDS CONTAINING, BEFORE USE, A TOTAL OF TEN PERCENT OR MORE (BY VOLUME) OF ONE OR MORE OF THE ABOVE NONHALOGENATED SOLVENTS OR THOSE SOLVENTS LISTED IN F001, F002, OR F004; AND STILL BOTTOMS FROM THE RECOVERY OF

THESE SPENT SOLVENTS AND SPENT SOLVENT MIXTURES.

MAP FINDINGS Map ID

Direction Distance

EDR ID Number Elevation Site Database(s) **EPA ID Number**

MARKS MOTORS (Continued)

1000561531

Violation Status:

No violations found

FINDS:

Registry ID: 110004685369

Environmental Interest/Information System

RCRAInfo is a national information system that supports the Resource Conservation and Recovery Act (RCRA) program through the tracking of events and activities related to facilities that generate, transport, and treat, store, or dispose of hazardous waste. RCRAInfo allows RCRA program staff to track the notification, permit, compliance, and corrective action activities required under RCRA.

The OH-CORE (Ohio - Core) database contains information commonly shared among the Ohio EPA environmental programs. The information is facility-based, general in nature, and used to support specific programmatic systems while simultaneously maintaining an inventory of common facility-related data. Specific programmatic details are maintained in programmatic databases.

B8 EDR Hist Auto 1015341670 N/A

ssw 2270 SEYMOUR AVE < 1/8 CINCINNATI, OH 45212

0.004 mi.

22 ft. Site 2 of 4 in cluster B

Relative: Lower

EDR Historical Auto Stations:

MARKS AUTO BODY Name:

Year: 2001

Actual: 594 ft.

Address: 2270 SEYMOUR AVE

MARKS AUTO BODY Name:

Year: 2002

Address: 2270 SEYMOUR AVE

MARKS AUTO BODY Name:

Year: 2003

Address: 2270 SEYMOUR AVE

Name: MARKS AUTO BODY

2006 Year:

Address: 2270 SEYMOUR AVE

Name: MARKS AUTO BODY

Year: 2007

Address: 2270 SEYMOUR AVE

MARKS AUTO BODY Name:

Year:

2270 SEYMOUR AVE Address:

Name: MARKS AUTO BODY

Year: 2010

Address: 2270 SEYMOUR AVE

MARKS AUTO BODY Name:

Direction Distance

Elevation Site Database(s) EPA ID Number

(Continued) 1015341670

Year: 2011

Address: 2270 SEYMOUR AVE

Name: MARKS AUTO BODY

Year: 2012

Address: 2270 SEYMOUR AVE

B9 EDR Hist Auto 1009037382

South 2280 SEYMOUR AVE < 1/8 CINCINNATI, OH 45212

0.011 mi.

57 ft. Site 3 of 4 in cluster B

Relative: EDR Historical Auto Stations:

Lower Name: CARL S AUTO REPAIR

Year: 1979

Actual: Type: AUTOMOBILE REPAIRING 588 ft.

Name: ACTION AUTOBODY

Year: 2000

Address: 2280 SEYMOUR AVE

Name: ACTION AUTOBODY

Year: 2001

Address: 2280 SEYMOUR AVE

Name: ACTION AUTOBODY

Year: 2002

Address: 2280 SEYMOUR AVE

Name: ACTION AUTOBODY

Year: 2003

Address: 2280 SEYMOUR AVE

Name: ACTION AUTOBODY

Year: 2004

Address: 2280 SEYMOUR AVE

B10 DEALER SERVICE RCRA-SQG 1000562090

South 2280 SEYMOUR < 1/8 CINCINNATI, OH 45237

0.011 mi.

57 ft. Site 4 of 4 in cluster B

Relative: RCRA-SQG:

Lower Date form received by agency: 07/01/1991
Facility name: DEALER SERVICE

Actual: Facility address: 2280 SEYMOUR 588 ft. CINCINNATI, OH 45237

EPA ID: OHD987029469
Contact: MEL HART
Contact address: 2280 SEYMOUR

CINCINNATI, OH 45237

Contact country: US

Contact telephone: (513) 731-2203 Contact email: Not reported **FINDS**

OHD987029469

EDR ID Number

N/A

Direction Distance Elevation

Site Database(s) EPA ID Number

DEALER SERVICE (Continued)

1000562090

EDR ID Number

EPA Region: 05

Classification: Small Small Quantity Generator

Description: Handler: generates more than 100 and less than 1000 kg of hazardous waste during any calendar month and accumulates less than 6000 kg of

hazardous waste at any time; or generates 100 kg or less of hazardous waste during any calendar month, and accumulates more than 1000 kg of

hazardous waste at any time

Owner/Operator Summary:

Owner/operator name: HART MEL

Owner/operator address: ADDRESS NOT REPORTED NOT REPORTED, OH 00000

Owner/operator country: Not reported
Owner/operator telephone: (513) 731-2203

Legal status: Private
Owner/Operator Type: Owner
Owner/Op start date: Not reported
Owner/Op end date: Not reported

Handler Activities Summary:

U.S. importer of hazardous waste: No Mixed waste (haz. and radioactive): No Recycler of hazardous waste: No Transporter of hazardous waste: No Treater, storer or disposer of HW: No Underground injection activity: Nο On-site burner exemption: No Furnace exemption: No Used oil fuel burner: No Used oil processor: No User oil refiner: No Used oil fuel marketer to burner: No Used oil Specification marketer: No Used oil transfer facility: No Used oil transporter: No

. Waste code: D001

. Waste name: IGNITABLE WASTE

. Waste code: D035

. Waste name: METHYL ETHYL KETONE

Waste code: F003

. Waste name: THE FOLLOWING SPENT NONHALOGENATED SOLVENTS: XYLENE, ACETONE, ETHYL ACETATE, ETHYL BENZENE, ETHYL ETHER, METHYL ISOBUTYL KETONE, N-BUTYL

ALCOHOL, CYCLOHEXANONE, AND METHANOL; ALL SPENT SOLVENT
MIXTURES/BLENDS CONTAINING, BEFORE USE, ONLY THE ABOVE SPENT
NONHALOGENATED SOLVENTS; AND ALL SPENT SOLVENT MIXTURES/BLENDS
CONTAINING, BEFORE USE, ONE OR MORE OF THE ABOVE NONHALOGENATED
SOLVENTS, AND A TOTAL OF TEN PERCENT OR MORE (BY VOLUME) OF ONE OR
MORE OF THOSE SOLVENTS LISTED IN F001, F002, F004, AND F005; AND STILL

BOTTOMS FROM THE RECOVERY OF THESE SPENT SOLVENTS AND SPENT SOLVENT

MIXTURES.

. Waste code: F005

. Waste name: THE FOLLOWING SPENT NONHALOGENATED SOLVENTS: TOLUENE, METHYL ETHYL

Direction Distance

Elevation Database(s) **EPA ID Number** Site

DEALER SERVICE (Continued)

1000562090

EDR ID Number

KETONE, CARBON DISULFIDE, ISOBUTANOL, PYRIDINE, BENZENE,

2-ETHOXYETHANOL, AND 2-NITROPROPANE; ALL SPENT SOLVENT MIXTURES/BLENDS CONTAINING, BEFORE USE, A TOTAL OF TEN PERCENT OR MORE (BY VOLUME) OF ONE OR MORE OF THE ABOVE NONHALOGENATED SOLVENTS OR THOSE SOLVENTS LISTED IN F001, F002, OR F004; AND STILL BOTTOMS FROM THE RECOVERY OF

THESE SPENT SOLVENTS AND SPENT SOLVENT MIXTURES.

Violation Status: No violations found

FINDS:

Registry ID: 110004689588

Environmental Interest/Information System

RCRAInfo is a national information system that supports the Resource Conservation and Recovery Act (RCRA) program through the tracking of events and activities related to facilities that generate, transport, and treat, store, or dispose of hazardous waste. RCRAInfo allows RCRA

program staff to track the notification, permit, compliance, and

corrective action activities required under RCRA.

C11 **KEENAN OIL SERVICE** OH LUST U004094268 N/A

2350 SEYMOUR AVE South < 1/8 CINCINNATI, OH 45212

0.012 mi.

65 ft. Site 1 of 2 in cluster C

LUST: Relative:

Release Number: 31010365-N00001 Lower

Release Date: Not reported

Actual: **Facility Status:** Inactive 589 ft.

LTF Status: 1 SUS/CON from regulated UST FR Status:

NFA: No Further Action

Priority:

Review Date: 06/20/2000

Class: Viable Responsible Party has been identified

C12 **KEENAN OIL CO PLT 38** CERCLIS-NFRAP 1000307269 OHD004237889 South 2350 SEYMOUR AVE CORRACTS

< 1/8 CINCINNATI, OH 45212 0.012 mi.

Site 2 of 2 in cluster C

65 ft.

CERCLIS-NFRAP: Relative: 0504181 Site ID: Lower

Federal Facility: Not a Federal Facility Actual: NPL Status: Not on the NPL 589 ft. Non NPL Status: Deferred to RCRA

CERCLIS-NFRAP Site Alias Name(s):

Alias Name: KEENAN REPROCESSING

Alias Address: Not reported

ОН

Alias Name: **KEENAN OIL CO PLT 38** OH DERR

FINDS

RCRA NonGen / NLR

MAP FINDINGS Map ID

Direction Distance

EDR ID Number Elevation Site Database(s) **EPA ID Number**

KEENAN OIL CO PLT 38 (Continued)

1000307269

Alias Address: Not reported

HAMILTON, OH

Program Priority:

Description: **RCRA Deferral Audit**

RCRA Deferral - Lead Confirmed Description:

CERCLIS-NFRAP Assessment History:

DISCOVERY Action:

Date Started: Date Completed: 04/01/79 Priority Level: Not reported

Action: PRELIMINARY ASSESSMENT

Date Started:

01/10/92 Date Completed:

Priority Level: Deferred to RCRA (Subtitle C)

Action: PRELIMINARY ASSESSMENT

Date Started: 11

Date Completed:

Priority Level: Low priority for further assessment

ARCHIVE SITE Action:

Date Started:

Date Completed: 12/27/95 Priority Level: Not reported

CORRACTS:

EPA ID: OHD004237889

EPA Region:

Area Name: **ENTIRE FACILITY**

Actual Date: 20060701 Action: CA002IL NAICS Code(s): Not reported Original schedule date: Not reported Schedule end date: Not reported

EPA ID: OHD004237889

EPA Region: 5

Area Name: **ENTIRE FACILITY**

Actual Date: 19920331

Action: CA075LO - CA Prioritization, Facility or area was assigned a low

corrective action priority

NAICS Code(s): Not reported Original schedule date: Not reported Schedule end date: Not reported

DERR:

DERR ID: 531000436 **SWDO** District:

Lat/Long: 39.2083 -84.4538 Program: Site Assessment

Direction Distance

Elevation Site Database(s) EPA ID Number

KEENAN OIL CO PLT 38 (Continued)

1000307269

EDR ID Number

Decode for ActivitySite Assessment

RCRA NonGen / NLR:

Date form received by agency: 01/21/1997

Facility name: KEENAN OIL CO PLT 38 Facility address: 2350 SEYMOUR AVE

CINCINNATI, OH 45212

EPA ID: OHD004237889
Mailing address: P O BOX 3249

SHAWNEE, KS 66203

Contact: SEAN WHITE Contact address: P O BOX 3249

SHAWNEE, KS 66203

Contact country: US

Contact telephone: (913) 631-3300 Contact email: Not reported

EPA Region: 05

Land type: Facility is not located on Indian land. Additional information is not known.

Classification: Non-Generator

Description: Handler: Non-Generators do not presently generate hazardous waste

Owner/Operator Summary:

Owner/operator name: KEENAN OIL COMPANY
Owner/operator address: 2350 SEYMOUR AVE
CINCINNATI, OH 45212

Owner/operator country: Not reported
Owner/operator telephone: (513) 631-2900

Legal status: Private
Owner/Operator Type: Owner
Owner/Op start date: Not reported
Owner/Op end date: Not reported

Owner/operator name: KEENAN OIL COMPANY
Owner/operator address: 2350 SEYMOUR AVE

CITY NOT REPORTED, OH 99998

Owner/operator country: Not reported
Owner/operator telephone: (513) 631-2900
Legal status: Private
Owner/Operator Type: Operator

Owner/Operator Type: Operator
Owner/Op start date: Not reported
Owner/Op end date: Not reported

Handler Activities Summary:

U.S. importer of hazardous waste: No Mixed waste (haz. and radioactive): No Recycler of hazardous waste: No Transporter of hazardous waste: No Treater, storer or disposer of HW: No Underground injection activity: No On-site burner exemption: No Furnace exemption: No Used oil fuel burner: No No Used oil processor: User oil refiner: No Used oil fuel marketer to burner: No Used oil Specification marketer: No

Map ID MAP FINDINGS
Direction

Distance
Elevation Site

vation Site Database(s) EPA ID Number

KEENAN OIL CO PLT 38 (Continued)

1000307269

EDR ID Number

Used oil transfer facility: No Used oil transporter: No

. Waste code: D000
. Waste name: Not Defined

Waste code: D001

Waste name: IGNITABLE WASTE

. Waste code: F001

. Waste name: THE FOLLOWING SPENT HALOGENATED SOLVENTS USED IN DEGREASING:

TETRACHLOROETHYLENE, TRICHLORETHYLENE, METHYLENE CHLORIDE, 1,1,1-TRICHLOROETHANE, CARBON TETRACHLORIDE AND CHLORINATED

FLUOROCARBONS; ALL SPENT SOLVENT MIXTURES/BLENDS USED IN DEGREASING CONTAINING, BEFORE USE, A TOTAL OF TEN PERCENT OR MORE (BY VOLUME) OF ONE OR MORE OF THE ABOVE HALOGENATED SOLVENTS OR THOSE SOLVENTS LISTED

IN F002, F004, AND F005; AND STILL BOTTOMS FROM THE RECOVERY OF THESE

SPENT SOLVENTS AND SPENT SOLVENT MIXTURES.

Waste code: F002

Waste name: THE FOLLOWING SPENT HALOGENATED SOLVENTS: TETRACHLOROETHYLENE,

METHYLENE CHLORIDE, TRICHLOROETHYLENE, 1,1,1-TRICHLOROETHANE,

CHLOROBENZENE, 1,1,2-TRICHLORO-1,2,2-TRIFLUOROETHANE, ORTHO-DICHLOROBENZENE, TRICHLOROFLUOROMETHANE, AND 1,1,2,

TRICHLOROETHANE; ALL SPENT SOLVENT MIXTURES/BLENDS CONTAINING, BEFORE USE, A TOTAL OF TEN PERCENT OR MORE (BY VOLUME) OF ONE OR MORE OF THE ABOVE HALOGENATED SOLVENTS OR THOSE SOLVENTS LISTED IN F001, F004, AND F005; AND STILL BOTTOMS FROM THE RECOVERY OF THESE SPENT SOLVENTS AND

SPENT SOLVENT MIXTURES.

. Waste code: F003

. Waste name: THE FOLLOWING SPENT NONHALOGENATED SOLVENTS: XYLENE, ACETONE, ETHYL

ACETATE, ETHYL BENZENE, ETHYL ETHER, METHYL ISOBUTYL KETONE, N-BUTYL

ALCOHOL, CYCLOHEXANONE, AND METHANOL; ALL SPENT SOLVENT MIXTURES/BLENDS CONTAINING, BEFORE USE, ONLY THE ABOVE SPENT NONHALOGENATED SOLVENTS; AND ALL SPENT SOLVENT MIXTURES/BLENDS CONTAINING, BEFORE USE, ONE OR MORE OF THE ABOVE NONHALOGENATED SOLVENTS, AND A TOTAL OF TEN PERCENT OR MORE (BY VOLUME) OF ONE OR MORE OF THOSE SOLVENTS LISTED IN F001, F002, F004, AND F005; AND STILL BOTTOMS FROM THE RECOVERY OF THESE SPENT SOLVENTS AND SPENT SOLVENT

MIXTURES.

. Waste code: F005

. Waste name: THE FOLLOWING SPENT NONHALOGENATED SOLVENTS: TOLUENE, METHYL ETHYL

KETONE, CARBON DISULFIDE, ISOBUTANOL, PYRIDINE, BENZENE,

2-ETHOXYETHANOL, AND 2-NITROPROPANE; ALL SPENT SOLVENT MIXTURES/BLENDS CONTAINING, BEFORE USE, A TOTAL OF TEN PERCENT OR MORE (BY VOLUME) OF ONE OR MORE OF THE ABOVE NONHALOGENATED SOLVENTS OR THOSE SOLVENTS LISTED IN F001, F002, OR F004; AND STILL BOTTOMS FROM THE RECOVERY OF

THESE SPENT SOLVENTS AND SPENT SOLVENT MIXTURES.

Historical Generators:

Date form received by agency: 11/19/1980

Site name: KEENAN OIL CO PLT 38
Classification: Not a generator, verified

. Waste code: F001

Direction Distance Elevation

ion Site Database(s) EPA ID Number

KEENAN OIL CO PLT 38 (Continued)

1000307269

EDR ID Number

. Waste name: THE FOLLOWING SPENT HALOGENATED SOLVENTS USED IN DEGREASING:

TETRACHLOROETHYLENE, TRICHLORETHYLENE, METHYLENE CHLORIDE, 1,1,1-TRICHLOROETHANE, CARBON TETRACHLORIDE AND CHLORINATED

FLUOROCARBONS; ALL SPENT SOLVENT MIXTURES/BLENDS USED IN DEGREASING CONTAINING, BEFORE USE, A TOTAL OF TEN PERCENT OR MORE (BY VOLUME) OF ONE OR MORE OF THE ABOVE HALOGENATED SOLVENTS OR THOSE SOLVENTS LISTED IN F002, F004, AND F005; AND STILL BOTTOMS FROM THE RECOVERY OF THESE

SPENT SOLVENTS AND SPENT SOLVENT MIXTURES.

. Waste code: F002

Waste name: THE FOLLOWING SPENT HALOGENATED SOLVENTS: TETRACHLOROETHYLENE,

METHYLENE CHLORIDE, TRICHLOROETHYLENE, 1,1,1-TRICHLOROETHANE,

CHLOROBENZENE, 1,1,2-TRICHLORO-1,2,2-TRIFLUOROETHANE,

ORTHO-DICHLOROBENZENE, TRICHLOROFLUOROMETHANE, AND 1,1,2,

TRICHLOROETHANE; ALL SPENT SOLVENT MIXTURES/BLENDS CONTAINING, BEFORE USE, A TOTAL OF TEN PERCENT OR MORE (BY VOLUME) OF ONE OR MORE OF THE ABOVE HALOGENATED SOLVENTS OR THOSE SOLVENTS LISTED IN F001, F004, AND F005; AND STILL BOTTOMS FROM THE RECOVERY OF THESE SPENT SOLVENTS AND

SPENT SOLVENT MIXTURES.

Waste code: F003

. Waste name: THE FOLLOWING SPENT NONHALOGENATED SOLVENTS: XYLENE, ACETONE, ETHYL

 ${\tt ACETATE}, {\tt ETHYL} \ {\tt BENZENE}, {\tt ETHYL} \ {\tt ETHER}, {\tt METHYL} \ {\tt ISOBUTYL} \ {\tt KETONE}, {\tt N-BUTYL}$

ALCOHOL, CYCLOHEXANONE, AND METHANOL; ALL SPENT SOLVENT
MIXTURES/BLENDS CONTAINING, BEFORE USE, ONLY THE ABOVE SPENT
NONHALOGENATED SOLVENTS; AND ALL SPENT SOLVENT MIXTURES/BLENDS
CONTAINING, BEFORE USE, ONE OR MORE OF THE ABOVE NONHALOGENATED
SOLVENTS, AND A TOTAL OF TEN PERCENT OR MORE (BY VOLUME) OF ONE OR
MORE OF THOSE SOLVENTS LISTED IN F001, F002, F004, AND F005; AND STILL
BOTTOMS FROM THE RECOVERY OF THESE SPENT SOLVENTS AND SPENT SOLVENT

MIXTURES.

. Waste code: F005

Waste name: THE FOLLOWING SPENT NONHALOGENATED SOLVENTS: TOLUENE, METHYL ETHYL

KETONE, CARBON DISULFIDE, ISOBUTANOL, PYRIDINE, BENZENE,

2-ETHOXYETHANOL, AND 2-NITROPROPANE; ALL SPENT SOLVENT MIXTURES/BLENDS CONTAINING, BEFORE USE, A TOTAL OF TEN PERCENT OR MORE (BY VOLUME) OF ONE OR MORE OF THE ABOVE NONHALOGENATED SOLVENTS OR THOSE SOLVENTS LISTED IN F001, F002, OR F004; AND STILL BOTTOMS FROM THE RECOVERY OF

THESE SPENT SOLVENTS AND SPENT SOLVENT MIXTURES.

Date form received by agency: 01/01/1979

Site name: KEENAN OIL CO PLT 38

Classification: Conditionally Exempt Small Quantity Generator

Corrective Action Summary:

Event date: 03/31/1992

Event: CA Prioritization, Facility or area was assigned a low corrective

action priority.

Event date: 07/01/2006 Event: CA002IL

Facility Has Received Notices of Violations:

Regulation violated:

Area of violation:

SR - 3745-52-20

Generators - Manifest

Direction Distance

Elevation Site Database(s) EPA ID Number

KEENAN OIL CO PLT 38 (Continued)

1000307269

EDR ID Number

Date violation determined: 06/30/1995
Date achieved compliance: Not reported

Violation lead agency: State

Enforcement action: FINAL 3008(A) COMPLIANCE ORDER

Enforcement action date: 12/31/1996
Enf. disposition status: Not reported
Enf. disp. status date: Not reported
Enforcement lead agency: State
Proposed penalty amount: Not reported
Final penalty amount: 36000
Paid penalty amount: Not reported

Regulation violated: SR - 3745-52-11
Area of violation: Generators - General

Date violation determined: 06/30/1995
Date achieved compliance: Not reported
Violation lead agency: State

Enforcement action: FINAL 3008(A) COMPLIANCE ORDER

Enforcement action date: 12/31/1996
Enf. disposition status: Not reported
Enf. disp. status date: Not reported
Enforcement lead agency: State
Proposed penalty amount: Not reported

Final penalty amount: 36000
Paid penalty amount: Not reported
Not reported

Regulation violated: SR - 3734.02(F)

Area of violation: TSD - Closure/Post-Closure

Date violation determined: 06/30/1995
Date achieved compliance: Not reported Violation lead agency: State

Enforcement action: FINAL 3008(A) COMPLIANCE ORDER

Enforcement action date: 12/31/1996
Enf. disposition status: Not reported
Enf. disp. status date: Not reported
Enforcement lead agency: State
Proposed penalty amount: Not reported
Final penalty amount: 36000
Paid penalty amount: Not reported

Regulation violated: SR - 3745-53-11
Area of violation: Transporters - General

Date violation determined: 06/30/1995
Date achieved compliance: Not reported
Violation lead agency: State

Enforcement action: FINAL 3008(A) COMPLIANCE ORDER

Enforcement action date: 12/31/1996
Enf. disposition status: Not reported
Enf. disp. status date: Not reported
Enforcement lead agency: State
Proposed penalty amount: Not reported
Final penalty amount: 36000
Paid penalty amount: Not reported

Evaluation Action Summary:

Evaluation date: 06/30/1995

Evaluation: FOCUSED COMPLIANCE INSPECTION

Direction Distance

Elevation Site Database(s) EPA ID Number

KEENAN OIL CO PLT 38 (Continued)

1000307269

EDR ID Number

Area of violation: TSD - Closure/Post-Closure

Date achieved compliance: Not reported

Evaluation lead agency: State

Evaluation date: 06/30/1995

Evaluation: FOCUSED COMPLIANCE INSPECTION

Area of violation: Generators - Manifest

Date achieved compliance: Not reported Evaluation lead agency: State

Evaluation date: 06/30/1995

Evaluation: FOCUSED COMPLIANCE INSPECTION

Area of violation: Transporters - General

Date achieved compliance: Not reported

Evaluation lead agency: State

Evaluation date: 06/30/1995

Evaluation: FOCUSED COMPLIANCE INSPECTION

Area of violation: Generators - General

Date achieved compliance: Not reported Evaluation lead agency: State

FINDS:

Registry ID: 110004593501

Environmental Interest/Information System

NCDB (National Compliance Data Base) supports implementation of the Federal Insecticide, Fungicide, and Rodenticide Act (FIFRA) and the Toxic Substances Control Act (TSCA). The system tracks inspections in regions and states with cooperative agreements, enforcement actions, and settlements.

RCRAInfo is a national information system that supports the Resource Conservation and Recovery Act (RCRA) program through the tracking of events and activities related to facilities that generate, transport, and treat, store, or dispose of hazardous waste. RCRAInfo allows RCRA program staff to track the notification, permit, compliance, and corrective action activities required under RCRA.

The OH-CORE (Ohio - Core) database contains information commonly shared among the Ohio EPA environmental programs. The information is facility-based, general in nature, and used to support specific programmatic systems while simultaneously maintaining an inventory of common facility-related data. Specific programmatic details are maintained in programmatic databases.

D13 SMITH ELECTRO CHEMICAL CO SE 5936 CARTHAGE COURT < 1/8 CINCINNATI, OH 45212 RCRA-SQG 1000405790 US AIRS OHD004236022 PA MANIFEST

0.014 mi.

74 ft. Site 1 of 2 in cluster D

Relative: RCRA-SQG:

Lower Date form received by agency: 08/18/1980

Facility name: SMITH ELECTRO CHEMICAL CO Facility address: 5936 CARTHAGE COURT

Actual: Facility address: 5936 CARTHAGE C

MAP FINDINGS Map ID

Direction Distance

EDR ID Number Elevation Site Database(s) **EPA ID Number**

SMITH ELECTRO CHEMICAL CO (Continued)

1000405790

CINCINNATI, OH 45212

EPA ID: OHD004236022

CHARLES BROERMAN Contact: Contact address: 5936 CARTHAGE COURT

CINCINNATI, OH 45212

Contact country: US

Contact telephone: (513) 351-7227 Contact email: Not reported

EPA Region: 05

Land type: Facility is not located on Indian land. Additional information is not known.

Classification: Small Small Quantity Generator

Description: Handler: generates more than 100 and less than 1000 kg of hazardous

> waste during any calendar month and accumulates less than 6000 kg of hazardous waste at any time; or generates 100 kg or less of hazardous waste during any calendar month, and accumulates more than 1000 kg of

hazardous waste at any time

Owner/Operator Summary:

Owner/operator name: NAME NOT REPORTED Owner/operator address: ADDRESS NOT REPORTED

CITY NOT REPORTED, AK 99998

Owner/operator country: Not reported Owner/operator telephone: (312) 555-1212 Legal status: Private

Owner/Operator Type: Operator Owner/Op start date: Not reported Owner/Op end date: Not reported

Owner/operator name: KIFER DONALD SMITH MICHAIL Owner/operator address: ADDRESS NOT REPORTED CITY NOT REPORTED, AK 99998

Owner/operator country: Not reported

Owner/operator telephone: (312) 555-1212 Legal status: Private Owner/Operator Type: Owner Owner/Op start date: Not reported Owner/Op end date: Not reported

Handler Activities Summary:

U.S. importer of hazardous waste: Nο Mixed waste (haz. and radioactive): No Recycler of hazardous waste: No Transporter of hazardous waste: No Treater, storer or disposer of HW: No Underground injection activity: No On-site burner exemption: No Furnace exemption: No Used oil fuel burner: No Used oil processor: No User oil refiner: No Used oil fuel marketer to burner: No Used oil Specification marketer: No Used oil transfer facility: No Used oil transporter: No

Waste code: D000

Direction Distance

Elevation Site Database(s) EPA ID Number

SMITH ELECTRO CHEMICAL CO (Continued)

1000405790

EDR ID Number

. Waste name: Not Defined

Waste code: F001

. Waste name: THE FOLLOWING SPENT HALOGENATED SOLVENTS USED IN DEGREASING:

TETRACHLOROETHYLENE, TRICHLORETHYLENE, METHYLENE CHLORIDE, 1,1,1-TRICHLOROETHANE, CARBON TETRACHLORIDE AND CHLORINATED

FLUOROCARBONS; ALL SPENT SOLVENT MIXTURES/BLENDS USED IN DEGREASING CONTAINING, BEFORE USE, A TOTAL OF TEN PERCENT OR MORE (BY VOLUME) OF ONE OR MORE OF THE ABOVE HALOGENATED SOLVENTS OR THOSE SOLVENTS LISTED

IN F002, F004, AND F005; AND STILL BOTTOMS FROM THE RECOVERY OF THESE

SPENT SOLVENTS AND SPENT SOLVENT MIXTURES.

Waste code: F006

. Waste name: WASTEWATER TREATMENT SLUDGES FROM ELECTROPLATING OPERATIONS, EXCEPT

FROM THE FOLLOWING PROCESSES: (1) SULFURIC ACID ANODIZING OF ALUMINUM; (2) TIN PLATING ON CARBON STEEL; (3) ZINC PLATING (SEGREGATED BASIS) ON CARBON STEEL; (4) ALUMINUM OR ZINC-ALUMINUM PLATING ON CARBON STEEL; (5) CLEANING/STRIPPING ASSOCIATED WITH TIN, ZINC, AND ALUMINUM PLATING ON CARBON STEEL; AND (6) CHEMICAL ETCHING AND MILLING OF

ALUMINUM.

. Waste code: F009

Waste name: SPENT STRIPPING AND CLEANING BATH SOLUTIONS FROM ELECTROPLATING

OPERATIONS IN WHICH CYANIDES ARE USED IN THE PROCESS.

Facility Has Received Notices of Violations:

Regulation violated: Not reported

Area of violation: Generators - General

Date violation determined: 01/26/1987
Date achieved compliance: 09/25/1987
Violation lead agency: State

Enforcement action: WRITTEN INFORMAL

Enforcement action date: 01/27/1987
Enf. disposition status: Not reported Enf. disp. status date: Not reported Enforcement lead agency: State
Proposed penalty amount: Not reported Paid penalty amount: Not reported Not reported

Evaluation Action Summary:

Evaluation date: 01/26/1987

Evaluation: COMPLIANCE EVALUATION INSPECTION ON-SITE

Area of violation: Generators - General

Date achieved compliance: 09/25/1987 Evaluation lead agency: State

US AIRS MINOR:

Envid: 1000405790

Region Code: 05

Programmatic ID: AIR OH0000001431370923

Facility Registry ID: 110002113016
D and B Number: Not reported
Primary SIC Code: Not reported
NAICS Code: 332312
Default Air Classification Code: MIN

Facility Type of Ownership Code: Not reported

Direction Distance

Elevation Site Database(s) EPA ID Number

SMITH ELECTRO CHEMICAL CO (Continued)

1000405790

EDR ID Number

Air CMS Category Code: Not reported HPV Status: Not reported

US AIRS MINOR:

Region Code: 05

Programmatic ID: AIR OH0000001431370923

Facility Registry ID: 110002113016

Air Operating Status Code: OPR
Default Air Classification Code: MIN

Air Program: MACT Standards (40 CFR Part 63)

Activity Date: 2010-01-27 00:00:00
Activity Status Date: 2015-09-23 19:05:01
Activity Group: Compliance Monitoring
Activity Type: Inspection/Evaluation

Activity Status: Active

Region Code: 05

Programmatic ID: AIR OH0000001431370923

Facility Registry ID: 110002113016

Air Operating Status Code: OPR Default Air Classification Code: MIN

Air Program: MACT Standards (40 CFR Part 63)

Activity Date: 2015-04-16 00:00:00
Activity Status Date: 2015-09-23 19:16:13
Activity Group: Compliance Monitoring
Activity Type: Inspection/Evaluation

Activity Status: Active

Region Code: 05

Programmatic ID: AIR OH0000001431370923

Facility Registry ID: 110002113016

Air Operating Status Code: OPR Default Air Classification Code: MIN

Air Program: National Emission Standards for Hazardous Air Pollutants (40 CFR Part 61)

Activity Date: 2015-04-16 00:00:00
Activity Status Date: 2015-09-23 19:16:13
Activity Group: Compliance Monitoring
Activity Type: Inspection/Evaluation

Activity Status: Active

Region Code: 05

Programmatic ID: AIR OH0000001431370923

Facility Registry ID: 110002113016

Air Operating Status Code: OPR Default Air Classification Code: MIN

Air Program: State Implementation Plan for National Primary and Secondary Ambient Air Quality Standards

Activity Date: 2002-09-27 00:00:00
Activity Status Date: 2015-09-23 19:05:00
Activity Group: Compliance Monitoring
Activity Type: Inspection/Evaluation

Activity Status: Active

Region Code: 05

Programmatic ID: AIR OH0000001431370923

Facility Registry ID: 110002113016

Air Operating Status Code: OPR
Default Air Classification Code: MIN

Air Program: State Implementation Plan for National Primary and Secondary Ambient Air Quality Standards

Direction Distance

Elevation Site Database(s) EPA ID Number

SMITH ELECTRO CHEMICAL CO (Continued)

1000405790

EDR ID Number

Activity Date: 2006-07-19 00:00:00
Activity Status Date: 2015-09-23 19:05:00
Activity Group: Compliance Monitoring
Activity Type: Inspection/Evaluation

Activity Status: Active

Region Code: 05

Programmatic ID: AIR OH0000001431370923

Facility Registry ID: 110002113016

Air Operating Status Code: OPR
Default Air Classification Code: MIN

Air Program: State Implementation Plan for National Primary and Secondary Ambient Air Quality Standards

Activity Date: 2010-01-27 00:00:00
Activity Status Date: 2015-09-23 19:05:01
Activity Group: Compliance Monitoring
Activity Type: Inspection/Evaluation

Activity Status: Active

Region Code: 05

Programmatic ID: AIR OH0000001431370923

Facility Registry ID: 110002113016 Air Operating Status Code: OPR

Default Air Classification Code: MIN

Air Program: State Implementation Plan for National Primary and Secondary Ambient Air Quality Standards

Activity Date: 2015-04-16 00:00:00
Activity Status Date: 2015-09-23 19:16:13
Activity Group: Compliance Monitoring
Activity Type: Inspection/Evaluation

Activity Status: Active

Region Code: 05

Programmatic ID: AIR OH0000001431370923

Facility Registry ID: 110002113016

Air Operating Status Code: OPR Default Air Classification Code: MIN

Air Program: State Implementation Plan for National Primary and Secondary Ambient Air Quality Standards

Activity Date: 1988-04-11 00:00:00

Activity Status Date: Not reported

Activity Group: Compliance Monitoring
Activity Type: Inspection/Evaluation

Activity Status: Not reported

Region Code: 05

Programmatic ID: AIR OH0000001431370923

Facility Registry ID: 110002113016

Air Operating Status Code: OPR Default Air Classification Code: MIN

Air Program: State Implementation Plan for National Primary and Secondary Ambient Air Quality Standards

Activity Date: 1991-09-09 00:00:00

Activity Status Date: Not reported

Activity Group: Compliance Monitoring
Activity Type: Inspection/Evaluation

Activity Status: Not reported

Region Code: 05

Programmatic ID: AIR OH0000001431370923

Facility Registry ID: 110002113016

Direction Distance

EDR ID Number Elevation Site Database(s) **EPA ID Number**

SMITH ELECTRO CHEMICAL CO (Continued)

1000405790

OPR Air Operating Status Code: Default Air Classification Code: MIN

Air Program: State Implementation Plan for National Primary and Secondary Ambient Air Quality Standards

Activity Date: 1997-03-11 00:00:00

Activity Status Date: Not reported

Activity Group: Compliance Monitoring Inspection/Evaluation Activity Type: Activity Status:

Not reported

Manifest Details:

2010 Year:

002788489FLE Manifest Number: Manifest Type: **TSD Copy** Generator EPA Id: OHD004236022 Generator Date: 11/04/2010 Mailing Address: Not reported Mailing City, St, Zip: Not reported Contact Name: Not reported 513-351-7227 Contact Phone: TSD EPA Id: PAD002365849 TSD Date: Not reported

TSD Facility Name: ABINGTON RELDAN METALS LLC TSD Facility Address: **4924 WELLINGTON STREET**

TSD Facility City: **PHILADELPHIA**

TSD Facility State: PΑ

Not reported Facility Telephone:

Page Number: Line Number: D008 Waste Number: Container Number: 2

Container Type: Fiberboard or plastic drums, barrels, kegs

Waste Quantity:

Gallons (liquids only) Unit:

Not reported Handling Code: TSP EPA Id: Not reported Date TSP Sig: Not reported

Year: 2010

002788489FLE Manifest Number: Manifest Type: TSD Copy Generator EPA Id: OHD004236022 Generator Date: 11/04/2010 Mailing Address: Not reported Mailing City,St,Zip: Not reported Contact Name: Not reported Contact Phone: 513-351-7227 PAD002365849 TSD EPA Id: TSD Date: Not reported

TSD Facility Name: ABINGTON RELDAN METALS LLC TSD Facility Address: **4924 WELLINGTON STREET**

TSD Facility City: **PHILADELPHIA**

TSD Facility State: PΑ

Facility Telephone: Not reported

Page Number: Line Number: D002 Waste Number:

Direction Distance

EDR ID Number Elevation Site Database(s) **EPA ID Number**

SMITH ELECTRO CHEMICAL CO (Continued)

1000405790

Container Number: 2

Fiberboard or plastic drums, barrels, kegs Container Type:

Waste Quantity:

Gallons (liquids only) Unit: Handling Code: Not reported TSP EPA Id: Not reported Date TSP Sig: Not reported

2010 Year:

Manifest Number: 002788489FLE TSD Copy Manifest Type: Generator EPA Id: OHD004236022 11/04/2010 Generator Date: Mailing Address: Not reported Mailing City, St, Zip: Not reported Contact Name: Not reported Contact Phone: 513-351-7227 TSD EPA Id: PAD002365849 TSD Date: Not reported

TSD Facility Name: ABINGTON RELDAN METALS LLC TSD Facility Address: **4924 WELLINGTON STREET**

TSD Facility City: **PHILADELPHIA**

TSD Facility State: PA

Facility Telephone: Not reported

Page Number: Line Number: 1 Waste Number: F009 Container Number:

Container Type: Fiberboard or plastic drums, barrels, kegs

Not reported

Waste Quantity:

Gallons (liquids only) Unit: Handling Code: Not reported TSP EPA Id: Not reported

2010 Year:

Date TSP Sig:

Manifest Number: 002788489FLE Manifest Type: TSD Copy OHD004236022 Generator EPA Id: Generator Date: 11/04/2010 Mailing Address: Not reported Mailing City, St, Zip: Not reported Contact Name: Not reported Contact Phone: 513-351-7227 TSD EPA Id: PAD002365849 TSD Date: Not reported

TSD Facility Name: ABINGTON RELDAN METALS LLC TSD Facility Address: **4924 WELLINGTON STREET**

TSD Facility City: PHILADELPHIA

РΑ TSD Facility State:

Facility Telephone: Not reported

Page Number: Line Number: 1 Waste Number: D003 Container Number:

Container Type: Fiberboard or plastic drums, barrels, kegs

Waste Quantity:

Direction Distance Elevation

on Site Database(s) EPA ID Number

SMITH ELECTRO CHEMICAL CO (Continued)

1000405790

EDR ID Number

Unit: Gallons (liquids only)

Handling Code: Not reported TSP EPA Id: Not reported Date TSP Sig: Not reported

Year: 2010

002788489FLE Manifest Number: Manifest Type: TSD Copy Generator EPA Id: OHD004236022 Generator Date: 11/04/2010 Mailing Address: Not reported Not reported Mailing City, St, Zip: Contact Name: Not reported Contact Phone: 513-351-7227 TSD EPA Id: PAD002365849 TSD Date: Not reported

TSD Facility Name: ABINGTON RELDAN METALS LLC
TSD Facility Address: 4924 WELLINGTON STREET

TSD Facility City: PHILADELPHIA

TSD Facility State: PA

Facility Telephone: Not reported

Page Number: 1
Line Number: 2
Waste Number: NONE
Container Number: 1

Container Type: Fiberboard or plastic drums, barrels, kegs

Waste Quantity: 42
Unit: Pounds
Handling Code: Not reported
TSP EPA Id: Not reported
Date TSP Sig: Not reported

Year: 2006

Manifest Number: PAE9239440 TSD Copy Manifest Type: Generator EPA Id: OHD004236022 Generator Date: 04/25/2006 Mailing Address: Not reported Mailing City, St, Zip: Not reported Contact Name: Not reported Contact Phone: Not reported TSD EPA Id: PAD087561015 TSD Date: Not reported TSD Facility Name: **INMETCO**

TSD Facility Address: 245 PORTERSVILLE ROAD

TSD Facility City: ELLWOOD CITY

TSD Facility State: PA

Facility Telephone: 513-351-7227

Page Number: 1
Line Number: 1
Waste Number: D007
Container Number: 1

Container Type: Fiberboard or plastic drums, barrels, kegs

Waste Quantity: 55

Unit: Gallons (liquids only)
Handling Code: Not reported
TSP EPA Id: Not reported

Direction Distance Elevation

e EDR ID Number on Site Database(s) EPA ID Number

SMITH ELECTRO CHEMICAL CO (Continued)

1000405790

Date TSP Sig: Not reported

Year: 2006

Manifest Number: PAE9239440 Manifest Type: TSD Copy Generator EPA Id: OHD004236022 Generator Date: 04/25/2006 Mailing Address: Not reported Mailing City, St, Zip: Not reported Contact Name: Not reported Contact Phone: Not reported TSD EPA Id: PAD087561015 TSD Date: Not reported TSD Facility Name: **INMETCO**

TSD Facility Address: 245 PORTERSVILLE ROAD

TSD Facility City: ELLWOOD CITY

TSD Facility State: PA

Facility Telephone: 513-351-7227

Page Number: 1
Line Number: 2
Waste Number: D007
Container Number: 3

Container Type: Fiberboard or plastic drums, barrels, kegs

Waste Quantity: 165

Unit: Gallons (liquids only)

Handling Code: Not reported TSP EPA Id: Not reported Date TSP Sig: Not reported

Year: 2006

Manifest Number: PAE9239510 Manifest Type: TSD Copy Generator EPA Id: OHD004236022 Generator Date: 06/27/2006 Mailing Address: Not reported Mailing City, St, Zip: Not reported Contact Name: Not reported Contact Phone: Not reported PAD087561015 TSD EPA Id: TSD Date: Not reported TSD Facility Name: **INMETCO**

TSD Facility Address: 245 PORTERSVILLE ROAD

TSD Facility City: ELLWOOD CITY

TSD Facility State: PA

Facility Telephone: 513-351-7227

Page Number: 1
Line Number: 1
Waste Number: D008
Container Number: 2

Container Type: Metal drums, barrels, kegs

Waste Quantity: 2000
Unit: Pounds
Handling Code: Not reported
TSP EPA Id: Not reported
Date TSP Sig: Not reported

Year: 2006

Direction Distance Elevation

Site Database(s) EPA ID Number

SMITH ELECTRO CHEMICAL CO (Continued)

1000405790

EDR ID Number

Manifest Number: PAE9239440 Manifest Type: TSD Copy Generator EPA Id: OHD004236022 Generator Date: 04/25/2006 Mailing Address: Not reported Mailing City, St, Zip: Not reported Contact Name: Not reported Contact Phone: Not reported TSD EPA Id: PAD087561015 TSD Date: Not reported **INMETCO** TSD Facility Name:

TSD Facility Address: 245 PORTERSVILLE ROAD

TSD Facility City: ELLWOOD CITY

TSD Facility State: PA

Facility Telephone: 513-351-7227

Page Number: 1
Line Number: 2
Waste Number: D002
Container Number: 3

Container Type: Fiberboard or plastic drums, barrels, kegs

Waste Quantity: 165

Unit: Gallons (liquids only)

Handling Code: Not reported TSP EPA Id: Not reported Date TSP Sig: Not reported

Year: 2006

Manifest Number: PAE9239440 Manifest Type: TSD Copy Generator EPA Id: OHD004236022 Generator Date: 04/25/2006 Mailing Address: Not reported Mailing City, St, Zip: Not reported Contact Name: Not reported Contact Phone: Not reported TSD EPA Id: PAD087561015 TSD Date: Not reported TSD Facility Name: **INMETCO**

TSD Facility Address: 245 PORTERSVILLE ROAD

TSD Facility City: ELLWOOD CITY

TSD Facility State: PA

Facility Telephone: 513-351-7227

Page Number: 1
Line Number: 1
Waste Number: D002
Container Number: 1

Container Type: Fiberboard or plastic drums, barrels, kegs

Waste Quantity: 5

Unit: Gallons (liquids only)

Handling Code: Not reported TSP EPA Id: Not reported Date TSP Sig: Not reported

Year: 2006

Manifest Number: PAE9239440
Manifest Type: TSD Copy
Generator EPA Id: OHD004236022

Direction Distance Elevation

on Site Database(s) EPA ID Number

SMITH ELECTRO CHEMICAL CO (Continued)

1000405790

EDR ID Number

Generator Date: 04/25/2006 Mailing Address: Not reported Mailing City, St, Zip: Not reported Contact Name: Not reported Contact Phone: Not reported TSD EPA Id: PAD087561015 TSD Date: Not reported TSD Facility Name: **INMETCO**

TSD Facility Address: 245 PORTERSVILLE ROAD

TSD Facility City: ELLWOOD CITY

TSD Facility State: PA

Facility Telephone: 513-351-7227

Page Number: 1
Line Number: 2
Waste Number: D005
Container Number: 3

Container Type: Fiberboard or plastic drums, barrels, kegs

Waste Quantity: 165

Unit: Gallons (liquids only)

Handling Code: Not reported TSP EPA Id: Not reported Date TSP Sig: Not reported

Year: 2006

Manifest Number: PAE9239440 TSD Copy Manifest Type: OHD004236022 Generator EPA Id: Generator Date: 04/25/2006 Mailing Address: Not reported Mailing City, St, Zip: Not reported Not reported Contact Name: Contact Phone: Not reported TSD EPA Id: PAD087561015 TSD Date: Not reported **INMETCO** TSD Facility Name:

TSD Facility Address: 245 PORTERSVILLE ROAD

TSD Facility City: ELLWOOD CITY

TSD Facility State: PA

Facility Telephone: 513-351-7227

 Page Number:
 1

 Line Number:
 1

 Waste Number:
 D008

 Container Number:
 1

Container Type: Fiberboard or plastic drums, barrels, kegs

Waste Quantity: 55

Unit: Gallons (liquids only)

Handling Code: Not reported TSP EPA Id: Not reported Date TSP Sig: Not reported

Year: 2006

Manifest Number: PAE9239440
Manifest Type: TSD Copy
Generator EPA Id: OHD004236022
Generator Date: 04/25/2006
Mailing Address: Not reported
Mailing City,St,Zip: Not reported

Direction Distance

Distance Elevation Site EDR ID Number

Database(s) EPA ID Number

SMITH ELECTRO CHEMICAL CO (Continued)

1000405790

Contact Name: Not reported
Contact Phone: Not reported
TSD EPA Id: PAD087561015
TSD Date: Not reported
TSD Facility Name: INMETCO

TSD Facility Address: 245 PORTERSVILLE ROAD

TSD Facility City: ELLWOOD CITY

TSD Facility State: PA

Facility Telephone: 513-351-7227

 Page Number:
 1

 Line Number:
 2

 Waste Number:
 D008

 Container Number:
 3

Container Type: Fiberboard or plastic drums, barrels, kegs

Waste Quantity: 165

Unit: Gallons (liquids only)

Handling Code: Not reported TSP EPA Id: Not reported Date TSP Sig: Not reported

14 EDR Hist Auto 1015308176 NW 2020 LANGDON FARM RD N/A

NW 2020 LANGDON FARM RD < 1/8 CINCINNATI, OH 45237

0.014 mi. 75 ft.

Relative: EDR Historical Auto Stations:

Lower Name: EGINGTON AUTO CARE

Year: 1999

Actual: Address: 2020 LANGDON FARM RD

612 ft.

Name: EGINGTON AUTO CARE

Year: 2000

Address: 2020 LANGDON FARM RD

Name: EGINGTONS AUTO CARE

Year: 2001

Address: 2020 LANGDON FARM RD

Name: HOSSS AUTO BODY & REPAIR

Year: 2002

Address: 2020 LANGDON FARM RD

 D15
 ARROW PETROLEUM CO
 EDR Hist Auto
 1009035080

 SE
 5930
 CARTHAGE CT
 N/A

< 1/8 CINCINNATI, OH

0.021 mi.

112 ft. Site 2 of 2 in cluster D

Relative: EDR Historical Auto Stations:

Lower Name: ARROW PETROLEUM CO

Year: 1952

Actual: Type: GASOLINE STATIONS 609 ft.

Name: MIKES AUTOMOTIVE

Year: 2001

Direction Distance

EDR ID Number Elevation Site Database(s) **EPA ID Number**

ARROW PETROLEUM CO (Continued)

1009035080

Address: 5930 CARTHAGE CT

CAR CO Name: Year: 2002

Address: 5930 CARTHAGE CT

CAR CO Name: Year: 2003

Address: 5930 CARTHAGE CT

Name: MIKES AUTOMOTIVE

Year: 2004

5930 CARTHAGE CT Address:

MIKES AUTOMOTIVE Name:

Year: 2005

5930 CARTHAGE CT Address:

Name: MIKES AUTOMOTIVE

2006 Year:

Address: 5930 CARTHAGE CT

Name: MIKES AUTOMOTIVE

Year: 2007

Address: 5930 CARTHAGE CT

Name: MIKES AUTOMOTIVE

Year: 2008

5930 CARTHAGE CT Address:

MIKES AUTOMOTIVE Name:

Year: 2009

Address: 5930 CARTHAGE CT

MIKES AUTOMOTIVE Name:

Year: 2010

Address: 5930 CARTHAGE CT

MIKES AUTOMOTV Name:

Year: 2011

Address: 5930 CARTHAGE CT

Name: MIKES AUTOMOTIVE

Year: 2012

5930 CARTHAGE CT Address:

OH ARCHIVE UST U000892279 E16 WRI, INC. ΝE 2150 LANGDON FARM RD N/A

CINCINNATI, OH 45237 < 1/8

0.033 mi.

Site 1 of 4 in cluster E 175 ft.

ARCHIVE UST: Relative:

31000504 Facility Number: Higher Owner Name: WRI, INC.

Actual: 2150 LANGDON FARM RD Owner Address: 616 ft. CINCINNATI, OH 45237 Owner City,St,Zip:

Direction
Distance
Elevation

nce EDR ID Number tition Site Database(s) EPA ID Number

WRI, INC. (Continued) U000892279

Permit:

Facility Id: 31000504
Permit Id: P00001
Permit Status: Expired
Issued Date: 10/6/1999
LFD Permit Id: Not reported

Facility Id: 31000504
Permit Id: P00001
Permit Status: Expired
Issued Date: 10/6/1999
LFD Permit Id: Not reported

 Facility Id:
 31000504

 Permit Id:
 P00002

 Permit Status:
 Closed

 Issued Date:
 11/1/2010

 LFD Permit Id:
 14820

Inspection:

Facility Id: 31000504
Permit Number: P00002
Code: 101
Inspection Type: Final

Facility Id: 31000504
Permit Number: P00001
Code: 103
Inspection Type: Final

Tank ID: T00001 Tank Type: Steel Tank Status: Removed Install Date: Not reported Content: Gasoline Capacity: 10000 Corrosion Protection Tank: Not reported 8006-61-9 CAS #: Regulated: Yes Overfill Device Installed: No Spill Device Installed: No

Release Detection On Tank: Not reported B4/20/1998 Date Last Use: 8/20/1998 Date Abandoned/Closed: Not reported AST/UST: UST Corrosion Protection Piping: Not reported Piping Material: Bare Steel

Piping Type: Suction: valve at tank

Release Detection On Piping: Not reported

Tank ID: T00002
Tank Type: Steel
Tank Status: Removed

Direction Distance

Elevation Site Database(s) **EPA ID Number**

WRI, INC. (Continued) U000892279

Install Date: 1/1/1966 Diesel Content: 10000 Capacity:

Corrosion Protection Tank: None Required CAS #: 68334-30-5 Regulated: Yes

Overfill Device Installed: Yes Spill Device Installed: Yes

Release Detection On Tank: Automatic Tank Gauging

Date Removed: 9/17/2010 9/17/2010 Date Last Use: Date Abandoned/Closed: Not reported AST/UST: UST

Corrosion Protection Piping: None Required Piping Material: Double Walled Piping Type: Suction: valve at tank

Release Detection On Piping: No Monitoring Suction/Gravity System

Tank ID: T00003 Tank Type: Steel **Tank Status:** Removed Install Date: 1/1/1966 Content: Gasoline Capacity: 6000 Corrosion Protection Tank: None Required CAS #: 8006-61-9 Regulated: Yes

Overfill Device Installed: Yes Spill Device Installed: Yes

Release Detection On Tank: Automatic Tank Gauging

Date Removed: 9/17/2010 Date Last Use: 9/17/2010 Date Abandoned/Closed: Not reported AST/UST: UST

Corrosion Protection Piping: None Required Double Walled Piping Material: Piping Type: Suction: valve at tank

Release Detection On Piping: No Monitoring Suction/Gravity System

E17 WRI, INC. OH LUST U004206300 **OH UST** N/A

2150 LANGDON FARM RD NE < 1/8 CINCINNATI, OH 45237 0.033 mi.

175 ft. Site 2 of 4 in cluster E

LUST: Relative:

Release Number: 31000504-N00001 Higher

Release Date: 09/09/1998 Facility Status: Inactive

Actual: 616 ft. LTF Status: 6 Closure of regulated UST

FR Status: NFA: No Further Action

Priority:

Review Date: 09/02/2003

Class: Viable Responsible Party has been identified

Release Number: 31000504-N00002 Release Date: 09/29/2010

Direction Distance

Elevation Site Database(s) EPA ID Number

WRI, INC. (Continued) U004206300

Facility Status: Active

LTF Status: 1 SUS/CON from regulated UST

FR Status: T1N: Tier 1 Notification

Priority: 2

Review Date: 10/21/2015

Class: E

UST:

Facility Id: 31000504
Facility Type: Gas Station
Owner Name: Not reported
Owner Address: Not reported
Owner City/State/Zip: Not reported

Tank Number: T00001

Status: REM - Removed

UST Capacity: 10000 Tank Content: Gasoline Installation Date: Not reported Construction: BM - Bare Metal 08/20/1998 Date Last Used: Date TCL Closed: Not reported Date Removed: 08/20/1998 CAS Number: 8006-61-9 Abandoned Approved: Not reported Regulated: YES Sensitive Area: NO

Date Of Sensitivity:

UST Configurations:

Construction Comments:

Corrosion Protections:

Corrosion Protection Comments:

Not reported
Not reported
Not reported
Not reported

Primary Release Detection: AMO - Alternative Method (Other, explain)

Secondary Release Detection:
Release Detection Comments:
Piping Configuration:
Piping Configuration Comments:
Piping Styles:
Piping Constructions:
Piping Construction Comments:
Piping Construction Comments:
Piping Construction Comments:

Not reported
Not reported
S - Suction
BM - Bare Metal
Bare Steel

Piping Corrosion Protections: OTH - Other (explain)

Piping Corrosion Protection Comments: Not reported

Piping Release Detections: OTH - Other(explain)
Piping Release Detection Comments: Not reported
Spill Prevention Manholes: NP - None Present

Spill Prevention Manhole Comments: No

OverFill Prevention:

OverFill Prevention Comment:

OverFill Spill: No
Comments:

Not reported

Tank Number: T00002

Status: REM - Removed

UST Capacity: 10000
Tank Content: Diesel
Installation Date: 01/01/1966
Construction: BM - Bare Metal

Direction Distance

Elevation Site Database(s) EPA ID Number

WRI, INC. (Continued) U004206300

Date Last Used: 09/17/2010
Date TCL Closed: Not reported
Date Removed: 09/17/2010
CAS Number: 68334-30-5
Abandoned Approved: Not reported
Regulated: YES
Sensitive Area: NO

Date Of Sensitivity: Not reported UST Configurations: Not reported Construction Comments: Steel

Corrosion Protections: NR - None Required by Rule

Corrosion Protection Comments: Not reported

Primary Release Detection: ATG - Automatic Tank Gauging

Secondary Release Detection: Not reported

Release Detection Comments: RDTank: Automatic Tank Gauging / RDLine:

Piping Configuration:

Piping Configuration Comments:

Piping Styles:

Not reported

Not reported

S - Suction

Piping Constructions: OTH - Other (explain)
Piping Construction Comments: Double Walled

Piping Corrosion Protections: NR - None required by rule

Piping Corrosion Protection Comments: Not reported
Piping Release Detections: SS - Safe Suction

Piping Release Detection Comments: No Monitoring Suction/Gravity System Spill Prevention Manholes: Spill Containment Manhole (bucket)

Spill Prevention Manhole Comments: Yes

OverFill Prevention:
OverFill Prevention Comment:
OverFill Spill: Yes
Comments:
Not reported

Tank Number: T00003

Status: REM - Removed

UST Capacity: 6000 Tank Content: Gasoline Installation Date: 01/01/1966 BM - Bare Metal Construction: Date Last Used: 09/17/2010 Date TCL Closed: Not reported Date Removed: 09/17/2010 CAS Number: 8006-61-9 Abandoned Approved: Not reported Regulated: YES NO Sensitive Area: Date Of Sensitivity: Not reported

Date Of Sensitivity: Not reported UST Configurations: Not reported

Construction Comments: Steel

Corrosion Protections: NR - None Required by Rule

Corrosion Protection Comments: Not reported

Primary Release Detection: ATG - Automatic Tank Gauging

Secondary Release Detection: Not reported

Release Detection Comments: RDTank: Automatic Tank Gauging / RDLine:

Piping Configuration:

Piping Configuration Comments:

Piping Styles:

Not reported

Not reported

S - Suction

Piping Constructions: OTH - Other (explain)
Piping Construction Comments: Double Walled

Direction Distance

Elevation Site Database(s) **EPA ID Number**

WRI, INC. (Continued) U004206300

Piping Corrosion Protections: NR - None required by rule

Piping Corrosion Protection Comments: Not reported Piping Release Detections: SS - Safe Suction

Piping Release Detection Comments: No Monitoring Suction/Gravity System Spill Prevention Manholes: SB - Spill Containment Manhole (bucket)

Spill Prevention Manhole Comments: Yes

OverFill Prevention: Not reported OverFill Prevention Comment: OverFill Spill: Yes Not reported Comments:

FENTON RIGGING COMPANY RCRA-SQG E18 1001233390 ΝE 2150 LANGDON FARM RD **FINDS** OHR000033373

< 1/8 0.033 mi.

175 ft. Site 3 of 4 in cluster E

RCRA-SQG: Relative:

Date form received by agency: 10/30/1998 Higher

CINCINNATI, OH 45237

FENTON RIGGING COMPANY Facility name: Actual: Facility address: 2150 LANGDON FARM RD 616 ft.

CINCINNATI, OH 45237

EPA ID: OHR000033373 Contact: TED WALLACE

2150 LANGDON FARM RD Contact address:

CINCINNATI, OH 45237

Contact country: US

Contact telephone: (513) 631-5500 Contact email: Not reported

EPA Region: 05

Land type: Facility is not located on Indian land. Additional information is not known.

Classification: Small Small Quantity Generator

Description: Handler: generates more than 100 and less than 1000 kg of hazardous

> waste during any calendar month and accumulates less than 6000 kg of hazardous waste at any time; or generates 100 kg or less of hazardous waste during any calendar month, and accumulates more than 1000 kg of

hazardous waste at any time

Owner/Operator Summary:

THE FENTON RIGGING CO Owner/operator name: Owner/operator address: 2150 LANGDON FARM RD

CINCINNATI, OH 45237

Owner/operator country: Not reported (513) 631-5500 Owner/operator telephone: Legal status: Private

Owner/Operator Type: Owner Owner/Op start date: Not reported Owner/Op end date: Not reported

Handler Activities Summary:

U.S. importer of hazardous waste: No Mixed waste (haz. and radioactive): No Recycler of hazardous waste: Nο Transporter of hazardous waste: No Treater, storer or disposer of HW: No Underground injection activity: No On-site burner exemption: No Furnace exemption: No

Direction Distance

EDR ID Number Elevation Site Database(s) **EPA ID Number**

FENTON RIGGING COMPANY (Continued)

1001233390

Used oil fuel burner: No Used oil processor: No User oil refiner: No Used oil fuel marketer to burner: No Used oil Specification marketer: No Used oil transfer facility: No Used oil transporter: No

Waste code: D001

Waste name: **IGNITABLE WASTE**

D002 Waste code:

CORROSIVE WASTE Waste name:

Waste code: D003

Waste name: REACTIVE WASTE

Waste code: D026 Waste name: CRESOL

Violation Status: No violations found

Evaluation Action Summary:

Evaluation date: 10/18/2010

NON-FINANCIAL RECORD REVIEW Evaluation:

Area of violation: Not reported Date achieved compliance: Not reported Evaluation lead agency: State

FINDS:

Registry ID: 110004731407

Environmental Interest/Information System

RCRAInfo is a national information system that supports the Resource Conservation and Recovery Act (RCRA) program through the tracking of events and activities related to facilities that generate, transport, and treat, store, or dispose of hazardous waste. RCRAInfo allows RCRA program staff to track the notification, permit, compliance, and

corrective action activities required under RCRA.

E19 **GEO DETZEL** 2160 LANGDON FARM ΝE < 1/8 CINCINNATI, OH 45222

0.042 mi.

221 ft. Site 4 of 4 in cluster E

RCRA-SQG: Relative:

Date form received by agency: 09/11/1986 Higher

Facility name: GEO DETZEL

Actual: Facility address: 2160 LANGDON FARM 616 ft.

CINCINNATI, OH 45222 EPA ID: OHD981779184

Contact: MELVIN WOHLFROM Contact address: 2160 LANGDON FARM CINCINNATI, OH 45222

Contact country: US 1000110528

OHD981779184

RCRA-SQG

FINDS

Direction Distance

EDR ID Number Elevation Site Database(s) **EPA ID Number**

GEO DETZEL (Continued) 1000110528

Contact telephone: (513) 631-5500 Contact email: Not reported

EPA Region: 05

Classification: Small Small Quantity Generator

Description: Handler: generates more than 100 and less than 1000 kg of hazardous waste during any calendar month and accumulates less than 6000 kg of hazardous waste at any time; or generates 100 kg or less of hazardous waste during any calendar month, and accumulates more than 1000 kg of

hazardous waste at any time

Owner/Operator Summary:

Owner/operator name: NAME NOT REPORTED Owner/operator address: ADDRESS NOT REPORTED CITY NOT REPORTED, AK 99998

Owner/operator country: Not reported Owner/operator telephone: (312) 555-1212 Legal status: Private Owner/Operator Type: Operator Owner/Op start date: Not reported Owner/Op end date: Not reported

Owner/operator name: LARRY ROY

Owner/operator address: ADDRESS NOT REPORTED

CITY NOT REPORTED, AK 99998

Owner/operator country: Not reported Owner/operator telephone: (312) 555-1212 Legal status: Private Owner/Operator Type: Owner Owner/Op start date: Not reported Owner/Op end date: Not reported

Handler Activities Summary:

U.S. importer of hazardous waste: No Mixed waste (haz. and radioactive): No Recycler of hazardous waste: No Transporter of hazardous waste: No Treater, storer or disposer of HW: No Underground injection activity: No On-site burner exemption: No Furnace exemption: Nο Used oil fuel burner: No Used oil processor: No User oil refiner: No Used oil fuel marketer to burner: No Used oil Specification marketer: No Used oil transfer facility: No Used oil transporter: No

D000 Waste code: Waste name: Not Defined

Waste code: D001

IGNITABLE WASTE Waste name:

F002 Waste code:

Waste name: THE FOLLOWING SPENT HALOGENATED SOLVENTS: TETRACHLOROETHYLENE,

Direction Distance

Elevation **EPA ID Number** Site Database(s)

GEO DETZEL (Continued)

1000110528

EDR ID Number

METHYLENE CHLORIDE, TRICHLOROETHYLENE, 1,1,1-TRICHLOROETHANE,

CHLOROBENZENE, 1,1,2-TRICHLORO-1,2,2-TRIFLUOROETHANE,

ORTHO-DICHLOROBENZENE, TRICHLOROFLUOROMETHANE, AND 1,1,2,

TRICHLOROETHANE; ALL SPENT SOLVENT MIXTURES/BLENDS CONTAINING, BEFORE USE, A TOTAL OF TEN PERCENT OR MORE (BY VOLUME) OF ONE OR MORE OF THE ABOVE HALOGENATED SOLVENTS OR THOSE SOLVENTS LISTED IN F001, F004, AND F005; AND STILL BOTTOMS FROM THE RECOVERY OF THESE SPENT SOLVENTS AND

SPENT SOLVENT MIXTURES.

Waste code: F004

THE FOLLOWING SPENT NONHALOGENATED SOLVENTS: CRESOLS, CRESYLIC ACID, Waste name:

AND NITROBENZENE; AND THE STILL BOTTOMS FROM THE RECOVERY OF THESE SOLVENTS; ALL SPENT SOLVENT MIXTURES/BLENDS CONTAINING, BEFORE USE, A TOTAL OF TEN PERCENT OR MORE (BY VOLUME) OF ONE OR MORE OF THE ABOVE NONHALOGENATED SOLVENTS OR THOSE SOLVENTS LISTED IN F001, F002, AND F005; AND STILL BOTTOMS FROM THE RECOVERY OF THESE SPENT SOLVENTS AND

SPENT SOLVENT MIXTURES.

Violation Status: No violations found

FINDS:

Registry ID: 110004644617

Environmental Interest/Information System

RCRAInfo is a national information system that supports the Resource Conservation and Recovery Act (RCRA) program through the tracking of

events and activities related to facilities that generate, transport.

and treat, store, or dispose of hazardous waste. RCRAInfo allows RCRA

program staff to track the notification, permit, compliance, and corrective action activities required under RCRA.

F20 1015557915 **EDR Hist Auto** N/A

South **5722 CARTHAGE AVE** < 1/8 CINCINNATI, OH 45212

0.049 mi.

258 ft. Site 1 of 3 in cluster F **EDR Historical Auto Stations:**

Relative: Name: GREGS HOMESTEAD AUTO SERVICE Lower

> Year: 2002

Actual: Address: 5722 CARTHAGE AVE 612 ft.

Name:

GREGS HOMESTEAD AUTO SERV

Year: 2003

Address: 5722 CARTHAGE AVE

GREGS HOMESTEAD AUTO SERVICE Name:

Year: 2004

Address: 5722 CARTHAGE AVE

GREGS HOMESTEAD AUTO SERVICE Name:

Year: 2008

5722 CARTHAGE AVE Address:

STAFFORDS AUTO SVC Name:

2010 Year:

Direction Distance

EDR ID Number Elevation Site Database(s) **EPA ID Number**

(Continued) 1015557915

Address: 5722 CARTHAGE AVE

S112826634 F21 **HOMESTEAD AUTO SALES & SERVICE** OH LUST **5722 CARTHAGE AVE OH SPILLS** South N/A

NORWOOD, OH 45212 < 1/8

0.049 mi.

258 ft. Site 2 of 3 in cluster F

LUST: Relative:

Release Number: 31010978-N00001 Lower

Release Date: 04/22/2009 Actual: Facility Status: Active

612 ft.

LTF Status: 6 Closure of regulated UST

FR Status: **CLO: Closure**

Priority:

Review Date: 11/04/2015

Class: Viable Responsible Party has been identified

SPILLS:

Spill No .: 1404-31-0776 Spill Number: 776 Spill Month/Year: 4/2014 Date Spill Reported: 04/28/2014 Reporter Name: SCOTT GLUM Confidential: Not reported District Code: SW 1799 Employee Number: District C Decode: South West Product Spilled Name: NO SPILL

Lat/Long: 3910389 / 8427175

G22 **BARROWS CORP FORMER US BROWNFIELDS** 1016951957 **ENE** 2209 LANGDON FARM RD N/A

< 1/8 CINCINNATI, OH 45237

0.075 mi.

394 ft. Site 1 of 7 in cluster G

Relative: Higher

Actual:

US BROWNFIELDS:

Recipient name: Ohio Environmental Protection Agency

Grant type: Section 128(a) State/Tribal BARROWS CORP FORMER Property name:

618 ft. Property #: Not reported Parcel size: 3.23

> Property Description: Property is owned by Garrett Well, LLC.

39.181697 Latitude: Longitude: -84.452932

Address Matching-House Number HCM label:

Map scale: Not reported

Point of reference: Entrance Point of a Facility or Station North American Datum of 1983 Datum:

ACRES property ID: 173346 Start date: Not reported Completed date: Not reported Acres cleaned up: Not reported Cleanup funding: Not reported Cleanup funding source: Not reported

Direction Distance Elevation

Site Database(s) EPA ID Number

BARROWS CORP FORMER (Continued)

1016951957

EDR ID Number

Assessment funding: 17162

Assessment funding source: US EPA - State & Tribal Section 128(a) Funding

Redevelopment funding:
Redev. funding source:
Redev. funding entity name:
Redevelopment start date:
Assessment funding entity:

Not reported
Not reported
EPA

Cleanup funding entity: Not reported

Grant type: N/A

Accomplishment type: Supplemental Assessment

Accomplishment count: 1

Cooperative agreement #: 01E01051
Ownership entity: Private

Current owner: Garrett Well, LLC.

Did owner change:

Cleanup required:

Video available:

Photo available:

No
Institutional controls required:

U

IC Category proprietary controls:
IC cat. info. devices:
IC cat. gov. controls:
IC cat. enforcement permit tools:
IC in place date:
IC in place:
IC

State/tribal program date: 06/20/2013 00:00:00 State/tribal program ID: 531-003054

State/tribal NFA date: Not reported Air contaminated: Not reported Air cleaned: Not reported Not reported Asbestos found: Asbestos cleaned: Not reported Controled substance found: Not reported Controled substance cleaned: Not reported Not reported Drinking water affected: Drinking water cleaned: Not reported

Groundwater affected: Y

Groundwater cleaned: Not reported

Lead contaminant found: Y

Lead cleaned up: Not reported No media affected: Not reported Unknown media affected: Not reported Other cleaned up: Not reported

Other metals found:

Other metals cleaned: Not reported Other contaminants found: Not reported Other contams found description: Not reported

PAHs found:

PAHs cleaned up:

PCBs found:

PCBs cleaned up:

PCBs cleaned up:

Petro products found:

Petro products cleaned:

Not reported

Soil affected:

Soil cleaned up: Not reported

Direction Distance

EDR ID Number Elevation Site Database(s) **EPA ID Number**

BARROWS CORP FORMER (Continued)

1016951957

Surface water cleaned: Not reported VOCs found: VOCs cleaned: Not reported Cleanup other description: Not reported Num. of cleanup and re-dev. jobs: Not reported Past use greenspace acreage: Not reported Past use residential acreage: Not reported Not reported Past use commercial acreage: Past use industrial acreage: 3.23

Future use greenspace acreage: Not reported Not reported Future use residential acreage: Not reported Future use commercial acreage: Future use industrial acreage: Not reported Greenspace acreage and type: Not reported Superfund Fed. landowner flag: Not reported Arsenic cleaned up: Not reported Cadmium cleaned up: Not reported Chromium cleaned up: Not reported Copper cleaned up: Not reported Iron cleaned up: Not reported Not reported mercury cleaned up: nickel cleaned up: Not reported No clean up: Not reported Pesticides cleaned up: Not reported Selenium cleaned up: Not reported Not reported SVOCs cleaned up: Unknown clean up: Not reported Arsenic contaminant found: Not reported

Cadmium contaminant found: Υ Chromium contaminant found: Υ

Copper contaminant found: Not reported Iron contaminant found: Not reported Mercury contaminant found: Not reported Nickel contaminant found: Not reported Not reported No contaminant found: Pesticides contaminant found: Not reported

Selenium contaminant found: SVOCs contaminant found:

Unknown contaminant found: Not reported Not reported Future Use: Multistory

Media affected Bluiding Material:

Media affected indoor air: Not reported Building material media cleaned up: Not reported Indoor air media cleaned up: Not reported Not reported Unknown media cleaned up: Past Use: Multistory Not reported

G23 **BARROWS CORP FORMER, CINCINNATI**

2209 LANGDON FARM RD **ENE** < 1/8 CINCINNATI, OH 45237

0.075 mi.

394 ft. Site 2 of 7 in cluster G

DERR: Relative:

DERR ID: 531003054 Higher District: **SWDO** Actual: Lat/Long: Not reported 618 ft. Program: Site Assessment

TC4535102.2s Page 43

OH DERR \$113868389

N/A

Direction Distance

EDR ID Number Elevation Site Database(s) **EPA ID Number**

BARROWS CORP FORMER, CINCINNATI (Continued)

S113868389

N/A

Decode for ActivitySite Assessment

OH LUST U004090629 **G24** FORMER BARROWS CORP

ENE 2205 LANGDON FARM RD CINCINNATI, OH 43527 < 1/8

0.077 mi.

406 ft. Site 3 of 7 in cluster G

LUST: Relative:

Release Number: 31010030-N00001 Higher

Release Date: 06/19/1990 Actual: Facility Status: Inactive

620 ft.

LTF Status: 1 SUS/CON from regulated UST FR Status: **NFA: No Further Action**

Priority:

Review Date: 01/09/2003

Class: Viable Responsible Party has been identified

H25 **EDR Hist Auto** 1015329769

NNW 2172 SEYMOUR AVE N/A

CINCINNATI, OH 45237 < 1/8

0.079 mi.

419 ft. Site 1 of 4 in cluster H

EDR Historical Auto Stations: Relative:

Name: AZTEC AUTOMOTIVE INC Lower

Year: 2001

Actual: Address: 2172 SEYMOUR AVE 611 ft.

Name: AZTEC AUTOMOTIVE INC

Year: 2002

> 2172 SEYMOUR AVE Address:

AZTEC AUTOMOTIVE INC Name:

Year: 2003

Address: 2172 SEYMOUR AVE

F26 **VAN DYNE CROTTY INC EDR Hist Cleaner** 1009155339 N/A

South **5706 CARTHAGE AVE** CINCINNATI, OH < 1/8

0.082 mi.

431 ft. Site 3 of 3 in cluster F

EDR Historical Cleaners: Relative:

VAN DYNE CROTTY INC Higher Name:

Year: 1961

Actual: **LAUNDRIES** Type:

626 ft.

Direction Distance

Elevation Site Database(s) EPA ID Number

H27 EDR Hist Auto 1009034719
NNW 2098 SEYMOUR AVE N/A

NNW 2098 SEYMOUR AVE < 1/8 CINCINNATI, OH 45237

0.086 mi.

454 ft. Site 2 of 4 in cluster H

Relative: EDR Historical Auto Stations:

Lower Name: BERNHARDIS SUNOCO SERVICE STA

Year: 1952

Actual: Type: GASOLINE STATIONS 611 ft.

Name: ,TRIANGLE SUNOCO

Year: 1958

Type: GASOLINE STATIONS

Name: DAVE S SUNOCO SERVICE

Year: 1964

Type: GASOLINE STATIONS

Name: SWIFTGN SUNCCC SERVICE

Year: 1969

Type: GASOLINE STATIONS

Name: SWIFTON SUNOCO SERVICE

Year: 1974

Type: GASOLINE STATIONS

Name: SWIFTON SUNOCO SERVICE

Year: 1979

Type: GASOLINE STATIONS

Name: COMPTON S SUNOCO SERVICE

Year: 1989

Type: GASOLINE STATIONS

Name: SEYMOUR SUNOCO

Year: 2000

Address: 2098 SEYMOUR AVE

Name: SEYMOUR SUNOCO

Year: 2009

Address: 2098 SEYMOUR AVE

Name: SEYMOUR SUNOCO

Year: 2010

Address: 2098 SEYMOUR AVE

 H28
 SEYMOUR SUNOCO
 OH LUST
 U000695280

 NNW
 2098 SEYMOUR AVE
 OH UST
 N/A

NNW 2098 SEYMOUR AVE < 1/8 CINCINNATI, OH 45237

0.086 mi.

454 ft. Site 3 of 4 in cluster H

Relative: LUST:

Lower Release Number: 31000096-N00001

Release Date: 12/03/1998
Facility Status: Inactive

Actual: Facility Status: Inactive
611 ft. LTF Status: 1 SUS/CON from regulated UST

FR Status: NFA: No Further Action

Priority: 2

TC4535102.2s Page 45

OH ARCHIVE UST

Direction Distance

Elevation Site Database(s) **EPA ID Number**

SEYMOUR SUNOCO (Continued)

Review Date: 04/03/2014

Viable Responsible Party has been identified Class:

Release Number: 31000096-N00002 Release Date: 01/25/1999 Facility Status: Inactive

LTF Status: 6 Closure of regulated UST FR Status: **NFA: No Further Action**

Priority: 2

Review Date: 05/12/2008

Viable Responsible Party has been identified Class:

Release Number: 31000096-N00003 Release Date: 01/09/2008 Facility Status: Active

LTF Status: 1 SUS/CON from regulated UST FR Status: T1N: Tier 1 Notification

Priority:

Review Date: 10/22/2015

Viable Responsible Party has been identified Class:

UST:

Facility Id: 31000096 Facility Type: Gas Station

Owner Name: DISI BROTHERS LAND LLC Owner Address: 10960 HAMILTON AVE

Owner City/State/Zip: 45231

Tank Number: T00001

REM - Removed Status:

UST Capacity: 6000 Tank Content: Gasoline Installation Date: 01/01/1968 CS-Clad Steel Construction: Date Last Used: 11/30/2007 Date TCL Closed: Not reported Date Removed: 11/30/2007 CAS Number: 8006-61-9 Abandoned Approved: Not reported YES Regulated: Sensitive Area: NO Date Of Sensitivity: Not reported

UST Configurations: Not reported

Construction Comments: Composite (Steel with Fiberglass)

Corrosion Protections: IL - Internally Lined Corrosion Protection Comments: Not reported

Primary Release Detection: ATG - Automatic Tank Gauging

Secondary Release Detection: Not reported

Release Detection Comments: RDTank: Automatic Tank Gauging / RDLine:

Piping Configuration: Not reported **Piping Configuration Comments:** Not reported Piping Styles: P - Pressure

Piping Constructions: FRP - Fiberglass Reinforced Plastic **Piping Construction Comments:** Fiberglass Reinforced Plastic Piping Corrosion Protections: NR - None required by rule

Piping Corrosion Protection Comments: Not reported

Piping Release Detections: ELLD - Electronic Line Leak Detector **EDR ID Number**

U000695280

Map ID MAP FINDINGS
Direction

Distance EDR ID Number
Elevation Site EDR ID Number
Database(s) EPA ID Number

SEYMOUR SUNOCO (Continued)

U000695280

Piping Release Detection Comments: Electronic Line Leak Detector

Spill Prevention Manholes: SB - Spill Containment Manhole (bucket)

Spill Prevention Manhole Comments: Yes
OverFill Prevention: Not reported
OverFill Prevention Comment: OverFill Spill: Yes
Comments: Not reported

Tank Number: T00002

Status: REM - Removed

UST Capacity: 6000 Tank Content: Gasoline Installation Date: 01/01/1968 Construction: CS-Clad Steel Date Last Used: 11/30/2007 Date TCL Closed: Not reported 11/30/2007 Date Removed: CAS Number: 8006-61-9 Abandoned Approved: Not reported Regulated: YES Sensitive Area: NO

Date Of Sensitivity: Not reported UST Configurations: Not reported

Construction Comments: Composite (Steel with Fiberglass)

Corrosion Protections: IL - Internally Lined
Corrosion Protection Comments: Not reported

Primary Release Detection: ATG - Automatic Tank Gauging

Secondary Release Detection: Not reported

Release Detection Comments: RDTank: Automatic Tank Gauging / RDLine:

Piping Configuration: Not reported Piping Configuration Comments: Not reported Piping Styles: P - Pressure

Piping Constructions: FRP - Fiberglass Reinforced Plastic
Piping Construction Comments: Fiberglass Reinforced Plastic
Piping Corrosion Protections: NR - None required by rule

Piping Corrosion Protection Comments: Not reported

Piping Release Detections: ELLD - Electronic Line Leak Detector

Piping Release Detection Comments: Electronic Line Leak Detector

Spill Prevention Manholes: SB - Spill Containment Manhole (bucket)

Spill Prevention Manhole Comments: Yes

OverFill Prevention: Not reported
OverFill Prevention Comment: OverFill Spill: Yes
Comments: Not reported

Tank Number: T00003

Status: REM - Removed

UST Capacity: 6000 Tank Content: Diesel Installation Date: 01/01/1968 Construction: CS-Clad Steel Date Last Used: 11/30/2007 Date TCL Closed: Not reported Date Removed: 11/30/2007 CAS Number: 68334-30-5 Not reported Abandoned Approved: Regulated: YES

Direction Distance

EDR ID Number Elevation Site Database(s) **EPA ID Number**

SEYMOUR SUNOCO (Continued)

U000695280

Sensitive Area: NO

Date Of Sensitivity: Not reported **UST Configurations:** Not reported

Construction Comments: Composite (Steel with Fiberglass)

Corrosion Protections: IL - Internally Lined Corrosion Protection Comments: Not reported

Primary Release Detection: ATG - Automatic Tank Gauging

Secondary Release Detection: Not reported

Release Detection Comments: RDTank: Automatic Tank Gauging / RDLine:

Piping Configuration: Not reported Piping Configuration Comments: Not reported Piping Styles: P - Pressure

Piping Constructions: FRP - Fiberglass Reinforced Plastic **Piping Construction Comments:** Fiberglass Reinforced Plastic Piping Corrosion Protections: NR - None required by rule

Piping Corrosion Protection Comments: Not reported

ELLD - Electronic Line Leak Detector Piping Release Detections:

Piping Release Detection Comments: Electronic Line Leak Detector

Spill Prevention Manholes: SB - Spill Containment Manhole (bucket)

Spill Prevention Manhole Comments: Yes

OverFill Prevention: Not reported OverFill Prevention Comment: OverFill Spill: Yes Not reported Comments:

Tank Number: T00004

Status: REM - Removed

UST Capacity: 550 Tank Content: Used Oil 01/01/1968 Installation Date: BM - Bare Metal Construction: Date Last Used: 01/25/1999 Date TCL Closed: Not reported Date Removed: 01/25/1999 CAS Number: Not reported Not reported Abandoned Approved: Regulated: YES Sensitive Area: NO

Date Of Sensitivity: Not reported **UST Configurations:** Not reported Construction Comments: Steel Corrosion Protections: Not reported **Corrosion Protection Comments:** Not reported

Primary Release Detection: AMO - Alternative Method (Other, explain)

Secondary Release Detection: Not reported Release Detection Comments: RDTank: / RDLine: Piping Configuration: Not reported Piping Configuration Comments: Not reported Piping Styles: NA - Not Applicable Piping Constructions: BM - Bare Metal **Piping Construction Comments:** Bare Steel

Piping Corrosion Protections: OTH - Other (explain)

Piping Corrosion Protection Comments: Not reported Piping Release Detections: OTH - Other(explain)

Piping Release Detection Comments: Not reported NP - None Present Spill Prevention Manholes:

Spill Prevention Manhole Comments: No

MAP FINDINGS Map ID Direction

Elevation

Distance

Site Database(s) **EPA ID Number**

SEYMOUR SUNOCO (Continued)

U000695280

EDR ID Number

OverFill Prevention: Not reported OverFill Spill: No OverFill Prevention Comment: Not reported Comments:

T00005 Tank Number:

CIU - Currently In Use Status:

UST Capacity: 15000 Tank Content: Gasoline Installation Date: 01/18/2008

FRP-Fiberglass Reinforced Plastic Construction:

Date Last Used: Not reported Date TCL Closed: Not reported Date Removed: Not reported CAS Number: 8006-61-9 Abandoned Approved: Not reported Regulated: YES Sensitive Area: NO Date Of Sensitivity: Not reported

Not reported **UST Configurations:**

DW - FRP - Fiberglass **Construction Comments:** Corrosion Protections: NR - None Required by Rule

Corrosion Protection Comments: Not reported

Primary Release Detection: ATG - Automatic Tank Gauging

Secondary Release Detection: Not reported

Release Detection Comments: RDTank: Automatic Tank Gauging / RDLine:

Piping Configuration: Not reported **Piping Configuration Comments:** Not reported Piping Styles: P - Pressure

Piping Constructions: FPTP - Flexible Plastic Technology Piping

Piping Construction Comments: DW FPTP - Flex Pipe Piping Corrosion Protections: NR - None required by rule

Piping Corrosion Protection Comments: Not reported

Piping Release Detections: ELLD - Electronic Line Leak Detector Piping Release Detection Comments: Electronic Line Leak Detector

Spill Prevention Manholes: SB - Spill Containment Manhole (bucket)

Spill Prevention Manhole Comments: Yes

OverFill Prevention: Not reported OverFill Prevention Comment: OverFill Spill: Yes Comments: Not reported

Tank Number: T00006

CIU - Currently In Use Status:

UST Capacity: 6000 Tank Content: Gasoline Installation Date: 01/18/2007

Construction: FRP-Fiberglass Reinforced Plastic

Date Last Used: Not reported Date TCL Closed: Not reported Date Removed: Not reported CAS Number: 8006-61-9 Not reported Abandoned Approved: Regulated: YES Sensitive Area: NO

Date Of Sensitivity: Not reported **UST Configurations:** Not reported Map ID MAP FINDINGS
Direction

Distance

Elevation Site Database(s) EPA ID Number

SEYMOUR SUNOCO (Continued)

U000695280

EDR ID Number

Construction Comments: DW - FRP - Fiberglass
Corrosion Protections: NR - None Required by Rule

Corrosion Protection Comments: Not reported

Primary Release Detection: ATG - Automatic Tank Gauging

Secondary Release Detection: Not reported

Release Detection Comments: RDTank: Automatic Tank Gauging / RDLine:

Piping Configuration: Not reported Piping Configuration Comments: Not reported Piping Styles: P - Pressure

Piping Constructions: FPTP - Flexible Plastic Technology Piping

Piping Construction Comments: DW FPTP - Flex Pipe
Piping Corrosion Protections: NR - None required by rule

Piping Corrosion Protection Comments: Not reported

Piping Release Detections: ELLD - Electronic Line Leak Detector

Piping Release Detection Comments: Electronic Line Leak Detector

Spill Prevention Manholes: SB - Spill Containment Manhole (bucket)

Spill Prevention Manhole Comments: Yes

OverFill Prevention: Not reported
OverFill Prevention Comment: OverFill Spill: Yes
Comments: Not reported

Tank Number: T00007

Status: CIU - Currently In Use

UST Capacity: 4000
Tank Content: Diesel
Installation Date: 01/18/2007

Construction: FRP-Fiberglass Reinforced Plastic

Date Last Used:

Date TCL Closed:

Date Removed:

CAS Number:

Abandoned Approved:

Regulated:

Sensitive Area:

Not reported

Not reported

Not reported

YES

NO

Date Of Sensitivity: Not reported UST Configurations: Not reported

Construction Comments: DW - FRP - Fiberglass
Corrosion Protections: NR - None Required by Rule

Corrosion Protection Comments: Not reported

Primary Release Detection: ATG - Automatic Tank Gauging

Secondary Release Detection: Not reported

Release Detection Comments: RDTank: Automatic Tank Gauging / RDLine:

Piping Configuration:

Piping Configuration Comments:

Piping Styles:

Not reported

Not reported

P - Pressure

Piping Constructions: FPTP - Flexible Plastic Technology Piping

Piping Construction Comments: DW FPTP - Flex Pipe
Piping Corrosion Protections: NR - None required by rule

Piping Corrosion Protection Comments: Not reported

Piping Release Detections: ELLD - Electronic Line Leak Detector
Piping Release Detection Comments: Electronic Line Leak Detector
Spill Prevention Manholes: SB - Spill Containment Manhole (bucket)

Spill Prevention Manhole Comments:

OverFill Prevention:

OverFill Prevention Comment:

Comments:

Not reported

OverFill Spill: Yes

Not reported

Direction Distance Elevation

ation Site Database(s) EPA ID Number

SEYMOUR SUNOCO (Continued)

U000695280

EDR ID Number

ARCHIVE UST:

Facility Number: 31000096

Owner Name: DISI BROTHERS LAND LLC
Owner Address: 10960 HAMILTON AVE
Owner City, St, Zip: CINCINNATI, OH 45231

Permit:

Facility Id: 31000096
Permit Id: P00001
Permit Status: Expired
Issued Date: 7/22/1999
LFD Permit Id: Not reported

 Facility Id:
 31000096

 Permit Id:
 P00002

 Permit Status:
 Closed

 Issued Date:
 11/3/1998

 LFD Permit Id:
 05855

 Facility Id:
 31000096

 Permit Id:
 P00003

 Permit Status:
 Closed

 Issued Date:
 11/29/2007

 LFD Permit Id:
 14212

 Facility Id:
 31000096

 Permit Id:
 P00004

 Permit Status:
 Closed

 Issued Date:
 11/29/2007

 LFD Permit Id:
 14212

Inspection:

Facility Id: 31000096
Permit Number: P00001
Code: 103
Inspection Type: Final

Facility Id: 31000096
Permit Number: P00003
Code: 103
Inspection Type: Final

Facility Id: 31000096
Permit Number: P00003
Code: 203
Inspection Type: Preliminary

Facility Id: 31000096
Permit Number: P00003
Code: 203
Inspection Type: Preliminary

Facility Id: 31000096
Permit Number: P00003
Code: 103
Inspection Type: Final

Direction Distance

Elevation Site Database(s) EPA ID Number

SEYMOUR SUNOCO (Continued)

U000695280

EDR ID Number

Facility Id: 3100096
Permit Number: P00003
Code: 203
Inspection Type: Final

Tank ID: T00001

Tank Type: Composite (Steel with Fiberglass)

Tank Status: Removed Install Date: 1/1/1968 Gasoline Content: 6000 Capacity: Corrosion Protection Tank: Lining CAS #: 8006-61-9 Regulated: Yes Overfill Device Installed: Yes Spill Device Installed: Yes

Release Detection On Tank: Automatic Tank Gauging

Date Removed: 11/30/2007
Date Last Use: 11/30/2007
Date Abandoned/Closed: Not reported
AST/UST: UST
Corrosion Protection Piping: None Required

Corrosion Protection Piping: None Required
Piping Material: Fiberglass Reinforced Plastic

Piping Type: Pressure

Release Detection On Piping: Electronic Line Leak Detector

Tank ID: T00002

Tank Type: Composite (Steel with Fiberglass)

Tank Status: Removed Install Date: 1/1/1968 Content: Gasoline Capacity: 6000 Corrosion Protection Tank: Lining 8006-61-9 CAS #: Regulated: Yes Overfill Device Installed: Yes Spill Device Installed: Yes

Release Detection On Tank: Automatic Tank Gauging

Date Removed: 11/30/2007
Date Last Use: 11/30/2007
Date Abandoned/Closed: Not reported

AST/UST: UST

Corrosion Protection Piping: None Required

Piping Material: Fiberglass Reinforced Plastic

Piping Type: Pressure

Release Detection On Piping: Electronic Line Leak Detector

Tank ID: T00003

Tank Type: Composite (Steel with Fiberglass)

Tank Status:RemovedInstall Date:1/1/1968Content:DieselCapacity:6000Corrosion Protection Tank:Lining

Direction Distance

Elevation Site Database(s) EPA ID Number

SEYMOUR SUNOCO (Continued)

U000695280

EDR ID Number

CAS #: 68334-30-5
Regulated: Yes
Overfill Device Installed: Yes
Spill Device Installed: Yes

Release Detection On Tank: Automatic Tank Gauging

Date Removed: 11/30/2007
Date Last Use: 11/30/2007
Date Abandoned/Closed: Not reported
AST/UST: UST

Corrosion Protection Piping: None Required

Piping Material: Fiberglass Reinforced Plastic

Piping Type: Pressure

Release Detection On Piping: Electronic Line Leak Detector

Tank ID: T00004
Tank Type: Steel
Tank Status: Removed
Install Date: 1/1/1968
Content: Used Oil
Capacity: 550

Carosion Protection Tank: Not reported Not reported

Regulated: Yes
Overfill Device Installed: No
Spill Device Installed: No

Release Detection On Tank: Not reported Date Removed: 1/25/1999 Date Last Use: 1/25/1999 Date Abandoned/Closed: Not reported AST/UST: UST Corrosion Protection Piping: Not reported Piping Material: Bare Steel Piping Type: Not reported

Release Detection On Piping: Not reported

Tank ID: T00005

Tank Type: DW - FRP - Fiberglass **Tank Status:** Currently In Use

 Install Date:
 1/18/2008

 Content:
 Gasoline

 Capacity:
 15000

Corrosion Protection Tank: NR - None Required by Rule

CAS #: 8006-61-9
Regulated: Yes
Overfill Device Installed: Yes
Spill Device Installed: Yes

Release Detection On Tank: Automatic Tank Gauging

Date Removed: Not reported
Date Last Use: Not reported
Date Abandoned/Closed: Not reported

AST/UST: UST

Corrosion Protection Piping: NR - None Required Piping Material: DW FPTP - Flex Pipe

Piping Type: Pressure

Release Detection On Piping: Electronic Line Leak Detector

Direction Distance

Elevation Site Database(s) **EPA ID Number**

SEYMOUR SUNOCO (Continued)

Tank ID: T00006

DW - FRP - Fiberglass Tank Type: Tank Status: **Currently In Use** Install Date: 1/18/2007 Content: Gasoline Capacity: 6000

Corrosion Protection Tank: NR - None Required by Rule

CAS #: 8006-61-9 Regulated: Yes Overfill Device Installed: Yes Spill Device Installed: Yes

Release Detection On Tank: Automatic Tank Gauging

Date Removed: Not reported Date Last Use: Not reported Date Abandoned/Closed: Not reported AST/UST: UST

NR - None Required Corrosion Protection Piping: DW FPTP - Flex Pipe Piping Material:

Piping Type: Pressure

Release Detection On Piping: Electronic Line Leak Detector

Tank ID: T00007

Tank Type: DW - FRP - Fiberglass Tank Status: **Currently In Use** Install Date: 1/18/2007

Content: Diesel Capacity: 4000

Corrosion Protection Tank: NR - None Required by Rule

68334-30-5 CAS #: Regulated: Yes Overfill Device Installed: Yes Spill Device Installed: Yes

Release Detection On Tank: Automatic Tank Gauging

Not reported Date Removed: Not reported Date Last Use: Date Abandoned/Closed: Not reported AST/UST: UST

Corrosion Protection Piping: NR - None Required Piping Material: DW FPTP - Flex Pipe

Piping Type: Pressure

Release Detection On Piping: Electronic Line Leak Detector

H29 SUNOCO SERVICE STATION NNW 2098 SEYMOUR AVE < 1/8

CINCINNATI, OH 45212

454 ft. Site 4 of 4 in cluster H

0.086 mi.

RCRA NonGen / NLR: Relative: Date form received by agency: 08/20/1980 Lower

SUNOCO SERVICE STATION Facility name:

Actual: Facility address: 2098 SEYMOUR AVE

611 ft. CINCINNATI, OH 45212

> EPA ID: OHD000673400 Contact: GIL LOVELL

Contact address: 2098 SEYMOUR AVE

CINCINNATI, OH 45212

U000695280

EDR ID Number

OHD000673400

RCRA NonGen / NLR 1000330814

FINDS

Direction Distance

EDR ID Number Elevation Site Database(s) **EPA ID Number**

SUNOCO SERVICE STATION (Continued)

1000330814

Contact country: US

(313) 358-2540 Contact telephone: Not reported Contact email:

EPA Region: 05

Classification: Non-Generator

Description: Handler: Non-Generators do not presently generate hazardous waste

Owner/Operator Summary:

Owner/operator name: NAME NOT REPORTED Owner/operator address: ADDRESS NOT REPORTED CITY NOT REPORTED, AK 99998

Owner/operator country: Not reported Owner/operator telephone: (312) 555-1212 Legal status: Private Owner/Operator Type: Operator Owner/Op start date: Not reported Owner/Op end date: Not reported

Owner/operator name: NAME NOT REPORTED Owner/operator address: ADDRESS NOT REPORTED

CITY NOT REPORTED, AK 99998

Owner/operator country: Not reported Owner/operator telephone: (312) 555-1212 Legal status: Private Owner/Operator Type: Owner Owner/Op start date: Not reported Owner/Op end date: Not reported

Handler Activities Summary:

U.S. importer of hazardous waste: No Mixed waste (haz. and radioactive): No Recycler of hazardous waste: No Transporter of hazardous waste: No Treater, storer or disposer of HW: No Underground injection activity: No On-site burner exemption: No Furnace exemption: No Used oil fuel burner: No Used oil processor: No User oil refiner: No Used oil fuel marketer to burner: No Used oil Specification marketer: No Used oil transfer facility: No Used oil transporter: No

Waste code: D000 Waste name: Not Defined

D001 Waste code:

IGNITABLE WASTE Waste name:

Violation Status: No violations found

FINDS:

Registry ID: 110009658012

Direction Distance

EDR ID Number Elevation Site Database(s) **EPA ID Number**

SUNOCO SERVICE STATION (Continued)

1000330814

Environmental Interest/Information System

RCRAInfo is a national information system that supports the Resource Conservation and Recovery Act (RCRA) program through the tracking of events and activities related to facilities that generate, transport, and treat, store, or dispose of hazardous waste. RCRAInfo allows RCRA program staff to track the notification, permit, compliance, and corrective action activities required under RCRA.

The OH-CORE (Ohio - Core) database contains information commonly shared among the Ohio EPA environmental programs. The information is facility-based, general in nature, and used to support specific programmatic systems while simultaneously maintaining an inventory of common facility-related data. Specific programmatic details are maintained in programmatic databases.

G30 NCRGE LAUNDRY DRY CLEANING VILLAGE **ENE** 2204 LANGDON FARM RD

EDR Hist Cleaner 1009153042

N/A

< 1/8 0.091 mi. CINCINNATI, OH

479 ft. Site 4 of 7 in cluster G

EDR Historical Cleaners: Relative:

NCRGE LAUNDRY DRY CLEANING VILLAGE Higher Name:

Year:

Actual: LAUNDRIES SELF SERVE Type:

617 ft.

Name: NORGE LAUNDRY & DRY CLEANING VILLAGE

1974 Year:

LAUNDRIES SELF SERVE Type:

Name: **CUSTOM CLEANING CENTER**

Year: 1979

LAUNDRIES SELF SERVE Type:

Name: CUSTOM CLEANING CENTER

Year: 1979

LAUNDRIES SELF SERVE Type:

CUSTOM CLEANING CENTER Name:

Year:

Type: LAUNDRIES SELF SERVE

VALET CLEANERS Name:

Year:

Type: **CLEANERS AND DYERS**

WASHING WELL THE Name:

Year: 2000

Address: 2204 LANGDON FARM RD

WASHING WELL Name:

Year: 2001

Address: 2204 LANGDON FARM RD

WASHING WELL Name:

Year: 2002

Address: 2204 LANGDON FARM RD

Direction Distance

Elevation Site Database(s) **EPA ID Number**

NCRGE LAUNDRY DRY CLEANING VILLAGE (Continued)

Name: WASHING WELL

2003 Year:

Address: 2204 LANGDON FARM RD

G31 **VALET CLEANERS** RCRA-SQG 1000467539

ENE 2204 TO 2206 LANGDON FARM RD

CINCINNATI, OH 45237 < 1/8

0.095 mi.

Site 5 of 7 in cluster G 501 ft.

RCRA-SQG: Relative:

Date form received by agency: 11/16/1990 Higher

Facility name: VALET CLEANERS

Actual: Facility address: 2204 TO 2206 LANGDON FARM RD

618 ft. CINCINNATI, OH 45237

EPA ID: OHD987007457 CHARLES DEGARO Contact:

Contact address: 2204 TO 2206 LANGDON FARM RD

CINCINNATI, OH 45237

Contact country: US

Contact telephone: (513) 521-0690 Contact email: Not reported

EPA Region: 05

Classification: Small Small Quantity Generator

Description: Handler: generates more than 100 and less than 1000 kg of hazardous

> waste during any calendar month and accumulates less than 6000 kg of hazardous waste at any time; or generates 100 kg or less of hazardous waste during any calendar month, and accumulates more than 1000 kg of

hazardous waste at any time

Owner/Operator Summary:

Owner/operator name: DEGARO CHARLES V Owner/operator address: 2204 LANGDON FARM RD CINCINNATI, OH 45237

Not reported

Owner/operator country: Owner/operator telephone: (513) 521-0690 Legal status: Private

Owner/Operator Type: Owner Owner/Op start date: Not reported Owner/Op end date: Not reported

Handler Activities Summary:

U.S. importer of hazardous waste: No Mixed waste (haz. and radioactive): No Recycler of hazardous waste: No Transporter of hazardous waste: No Treater, storer or disposer of HW: No Underground injection activity: No On-site burner exemption: No Furnace exemption: No Used oil fuel burner: No Used oil processor: Nο User oil refiner: No Used oil fuel marketer to burner: No Used oil Specification marketer: No Used oil transfer facility: No Used oil transporter: No **EDR ID Number**

1009153042

OHD987007457

Direction Distance

EDR ID Number Elevation Site Database(s) **EPA ID Number**

VALET CLEANERS (Continued)

1000467539

Waste code: F002

THE FOLLOWING SPENT HALOGENATED SOLVENTS: TETRACHLOROETHYLENE, Waste name:

METHYLENE CHLORIDE, TRICHLOROETHYLENE, 1,1,1-TRICHLOROETHANE,

CHLOROBENZENE, 1,1,2-TRICHLORO-1,2,2-TRIFLUOROETHANE,

ORTHO-DICHLOROBENZENE, TRICHLOROFLUOROMETHANE, AND 1,1,2,

TRICHLOROETHANE; ALL SPENT SOLVENT MIXTURES/BLENDS CONTAINING, BEFORE USE, A TOTAL OF TEN PERCENT OR MORE (BY VOLUME) OF ONE OR MORE OF THE ABOVE HALOGENATED SOLVENTS OR THOSE SOLVENTS LISTED IN F001, F004, AND F005: AND STILL BOTTOMS FROM THE RECOVERY OF THESE SPENT SOLVENTS AND

SPENT SOLVENT MIXTURES.

Violation Status: No violations found

1009035872 132 **KALB LEONARD J EDR Hist Auto**

South 2060 DALE RD N/A

< 1/8 **CINCINNATI, OH**

0.099 mi.

522 ft. Site 1 of 3 in cluster I

EDR Historical Auto Stations: Relative:

KALB LEONARD J Name: Higher

Year: 1961

Actual: Type: **GASOLINE STATIONS**

625 ft.

133 U000686849 **UNITED DAIRY FARMERS #071** OH LUST

South **2059 DALE RD OH UST** N/A **OH ARCHIVE UST** CINCINNATI, OH 45212

< 1/8 0.106 mi.

561 ft. Site 2 of 3 in cluster I

Relative:

LUST: Release Number: 31000458-N00001 Higher

Release Date: Not reported

Actual: **Facility Status:** Inactive 626 ft.

LTF Status: 1 SUS/CON from regulated UST FR Status: NFA: No Further Action

Priority:

Review Date: 06/20/2000

Class: Viable Responsible Party has been identified

UST:

Facility Id: 31000458 Gas Station Facility Type:

UNITED DAIRY FARMERS Owner Name: Owner Address: 3955 MONTGOMERY RD

Owner City/State/Zip: 45212

Tank Number: T00001

CIU - Currently In Use Status:

UST Capacity: 10000 Tank Content: Gasoline Installation Date: 01/01/1990

Construction: FRP-Fiberglass Reinforced Plastic

Date Last Used: Not reported Date TCL Closed: Not reported Not reported Date Removed: CAS Number: 8006-61-9

Direction Distance Elevation

vation Site Database(s) EPA ID Number

UNITED DAIRY FARMERS #071 (Continued)

U000686849

EDR ID Number

Abandoned Approved: Not reported Regulated: YES Sensitive Area: NO Date Of Sensitivity: Not reported

Date Of Sensitivity: Not reported
UST Configurations: SW - Single Wall
Construction Comments: Not reported

Corrosion Protections: NR - None Required by Rule

Corrosion Protection Comments: Not reported

Primary Release Detection: ATG - Automatic Tank Gauging Secondary Release Detection: ATG - Automatic Tank Gauging

Release Detection Comments:

Piping Configuration:

Piping Configuration Comments:

Piping Styles:

Not reported

Not reported

P - Pressure

Piping Constructions: FRP - Fiberglass Reinforced Plastic

Piping Construction Comments: Not reported

Piping Corrosion Protections: NR - None required by rule

Piping Corrosion Protection Comments: Not reported

Piping Release Detections: ELLD - Electronic Line Leak Detector

Piping Release Detection Comments: Not reported

Spill Prevention Manholes: SB - Spill Containment Manhole (bucket)

Spill Prevention Manhole Comments: Not reported

OverFill Prevention: FILL - Fill Pipe (drop tube flapper)

OverFill Prevention Comment: Not reported Comments: Not reported

Tank Number: T00002

Status: CIU - Currently In Use

UST Capacity: 10000
Tank Content: Gasoline
Installation Date: 01/01/1990

Construction: FRP-Fiberglass Reinforced Plastic

Date Last Used: Not reported Date TCL Closed: Not reported Not reported Date Removed: CAS Number: 8006-61-9 Abandoned Approved: Not reported Regulated: YES Sensitive Area: NO Date Of Sensitivity: Not reported

Date Of Sensitivity: Not reported UST Configurations: SW - Single Wall Construction Comments: Not reported

Corrosion Protections: NR - None Required by Rule

Corrosion Protection Comments: Not reported

Primary Release Detection: ATG - Automatic Tank Gauging Secondary Release Detection: ATG - Automatic Tank Gauging

Release Detection Comments:

Piping Configuration:

Piping Configuration Comments:

Piping Styles:

Not reported

Not reported

Ported

Piping Constructions: FRP - Fiberglass Reinforced Plastic

Piping Construction Comments: Not reported

Piping Corrosion Protections: NR - None required by rule

Piping Corrosion Protection Comments: Not reported

Piping Release Detections: ELLD - Electronic Line Leak Detector

Piping Release Detection Comments: Not reported

Direction Distance

Elevation Site Database(s) EPA ID Number

UNITED DAIRY FARMERS #071 (Continued)

U000686849

EDR ID Number

Spill Prevention Manholes: SB - Spill Containment Manhole (bucket)

Spill Prevention Manhole Comments: Not reported

OverFill Prevention: FILL - Fill Pipe (drop tube flapper)

OverFill Prevention Comment: Not reported Comments: Not reported

Tank Number: T00003

Status: CIU - Currently In Use

UST Capacity: 4000
Tank Content: Diesel
Installation Date: 01/01/1990

Construction: FRP-Fiberglass Reinforced Plastic

Date Last Used:

Date TCL Closed:

Not reported

Date Removed:

CAS Number:

Abandoned Approved:

Regulated:

Sensitive Area:

Not reported

Not reported

Not reported

YES

NO

Date Of Sensitivity:

UST Configurations:

Construction Comments:

Not reported

Not reported

Corrosion Protections: NR - None Required by Rule

Corrosion Protection Comments: Not reported

Primary Release Detection: ATG - Automatic Tank Gauging Secondary Release Detection: ATG - Automatic Tank Gauging

Release Detection Comments:

Piping Configuration:

Piping Configuration Comments:

Piping Styles:

Not reported

Not reported

P - Pressure

Piping Constructions: FRP - Fiberglass Reinforced Plastic

Piping Construction Comments: Not reported

Piping Corrosion Protections: NR - None required by rule

Piping Corrosion Protection Comments: Not reported

Piping Release Detections: ELLD - Electronic Line Leak Detector

Piping Release Detection Comments: Not reported

Spill Prevention Manholes: SB - Spill Containment Manhole (bucket)

Spill Prevention Manhole Comments: Not reported

OverFill Prevention: FILL - Fill Pipe (drop tube flapper)

OverFill Prevention Comment: Not reported Comments: Not reported

ARCHIVE UST:

Facility Number: 31000458

Owner Name: UNITED DAIRY FARMERS
Owner Address: 3955 MONTGOMERY RD
Owner City, St, Zip: CINCINNATI, OH 45212

Permit:

Facility Id: 31000458
Permit Id: P00001
Permit Status: Closed
Issued Date: 4/26/2001
LFD Permit Id: Not reported

Facility Id: 31000458

Direction Distance

Elevation Site Database(s) EPA ID Number

UNITED DAIRY FARMERS #071 (Continued)

U000686849

EDR ID Number

Permit Id: P00002
Permit Status: Closed
Issued Date: 4/13/2010
LFD Permit Id: Not reported

Inspection:

Facility Id: 31000458
Permit Number: P00001
Code: 302
Inspection Type: Final

Facility Id: 31000458
Permit Number: P00002
Code: 503
Inspection Type: Final

Tank ID: T00001

Tank Type: Fiberglass Reinforced Plastic

Tank Status: Currently In Use

Install Date: 1/1/1990
Content: Gasoline
Capacity: 10000
Corrosion Protection Tank: None Required

CAS #: 8006-61-9
Regulated: Yes
Overfill Device Installed: Yes
Spill Device Installed: Yes

Release Detection On Tank: Automatic Tank Gauging

Date Removed: Not reported
Date Last Use: Not reported
Date Abandoned/Closed: Not reported

AST/UST: UST

Corrosion Protection Piping: None Required

Piping Material: Fiberglass Reinforced Plastic

Piping Type: Pressure

Release Detection On Piping: Electronic Line Leak Detector

Tank ID: T00002

Tank Type: Fiberglass Reinforced Plastic

Tank Status: Currently In Use

Install Date: 1/1/1990
Content: Gasoline
Capacity: 10000
Corrosion Protection Tank: None Required
CAS #: 8006-61-9

Regulated: Yes
Overfill Device Installed: Yes
Spill Device Installed: Yes

Release Detection On Tank: Automatic Tank Gauging

Date Removed:
Date Last Use:
Not reported
Not reported
Not reported
Not reported
Not reported
Not reported
UST

Corrosion Protection Piping: None Required

Piping Material: Fiberglass Reinforced Plastic

MAP FINDINGS Map ID

Direction Distance

Elevation Site Database(s) **EPA ID Number**

UNITED DAIRY FARMERS #071 (Continued)

U000686849

EDR ID Number

Piping Type: Pressure

Release Detection On Piping: Electronic Line Leak Detector

Tank ID: T00003

Tank Type: Fiberglass Reinforced Plastic

Tank Status: **Currently In Use** Install Date: 1/1/1990

Diesel Content: Capacity: 4000 Corrosion Protection Tank: None Required

68334-30-5 CAS #: Regulated: Yes Overfill Device Installed: Yes Spill Device Installed: Yes

Release Detection On Tank: **Automatic Tank Gauging**

Not reported Date Removed: Date Last Use: Not reported Date Abandoned/Closed: Not reported AST/UST: UST

Corrosion Protection Piping: None Required

Piping Material: Fiberglass Reinforced Plastic

Piping Type: Pressure

Release Detection On Piping: Electronic Line Leak Detector

134 JIM S COMET SERVICE **US AIRS** 1009035862 South 2059 DALE RD **EDR Hist Auto** N/A

< 1/8

0.106 mi.

561 ft. Site 3 of 3 in cluster I

CINCINNATI, OH

US AIRS MINOR: Relative:

1009035862 Higher Envid:

Region Code: 05

Actual: AIR OH0000001431372711 Programmatic ID: 626 ft.

Facility Registry ID: 110006312677 D and B Number: Not reported Primary SIC Code: Not reported NAICS Code: 447190 Default Air Classification Code: UNK Facility Type of Ownership Code: Not reported

Air CMS Category Code: Not reported **HPV Status:** Not reported

US AIRS MINOR:

Region Code: 05

Programmatic ID: AIR OH0000001431372711

Facility Registry ID: 110006312677

Air Operating Status Code: OPR Default Air Classification Code: UNK

Air Program: State Implementation Plan for National Primary and Secondary Ambient Air Quality Standards

Activity Date: Not reported Activity Status Date: Not reported Activity Group: Case File Activity Type: Case File Activity Status: Notified

Region Code: 05

Direction Distance

EDR ID Number Elevation Site Database(s) **EPA ID Number**

JIM S COMET SERVICE (Continued)

1009035862

OHD001851302

FINDS

Programmatic ID: AIR OH0000001431372711

110006312677 Facility Registry ID:

Air Operating Status Code: OPR Default Air Classification Code: UNK

Air Program: State Implementation Plan for National Primary and Secondary Ambient Air Quality Standards

Activity Date: 2011-11-15 00:00:00 Activity Status Date: 2011-11-15 00:00:00 Activity Group: **Enforcement Action** Activity Type: Administrative - Informal

Activity Status: Achieved

EDR Historical Auto Stations:

JIM S COMET SERVICE

Year: 1961

Type: **GASOLINE STATIONS**

G35 **CINTECH INDUSTRIAL COATINGS INC** RCRA NonGen / NLR 1000280578

ENE 2217 LANGDON FARM RD. < 1/8

CINCINNATI, OH 45237

0.109 mi.

573 ft. Site 6 of 7 in cluster G

RCRA NonGen / NLR: Relative:

Date form received by agency: 02/06/2013 Higher Facility name: CINTECH INDUSTRIAL COATINGS INC

Actual: Facility address: 2217 LANGDON FARM RD

622 ft.

CINCINNATI, OH 452374712

EPA ID: OHD001851302 Contact: Not reported Contact address: Not reported

Not reported

Contact country: US

Contact telephone: Not reported Contact email: Not reported EPA Region: 05 Land type: Private

Classification: Non-Generator

Description: Handler: Non-Generators do not presently generate hazardous waste

Owner/Operator Summary:

Owner/operator name: CINTECH INDUSTRIAL COATINGS, INC

Owner/operator address: 2217 LANGDON FARM RD

CINCINNATI, OH 45237

Owner/operator country: US

Owner/operator telephone: Not reported Legal status: Private Owner/Operator Type: Operator Owner/Op start date: 01/03/2003 Owner/Op end date: Not reported

CINTECH INDUSTRIAL COATINGS, INC Owner/operator name:

Owner/operator address: 2217 LANGDON FARM RD

CINCINNATI, OH 45237

Owner/operator country: US

Owner/operator telephone: Not reported Legal status: Private

Direction Distance

EDR ID Number Elevation Site **EPA ID Number** Database(s)

CINTECH INDUSTRIAL COATINGS INC (Continued)

1000280578

Owner/Operator Type: Owner Owner/Op start date: 01/03/2003 Owner/Op end date: Not reported

Handler Activities Summary:

U.S. importer of hazardous waste: No Mixed waste (haz. and radioactive): No Recycler of hazardous waste: No Transporter of hazardous waste: No Treater, storer or disposer of HW: No Underground injection activity: No On-site burner exemption: Nο Furnace exemption: No Used oil fuel burner: No Used oil processor: No User oil refiner: No Used oil fuel marketer to burner: No Used oil Specification marketer: No Used oil transfer facility: No Used oil transporter: No

Historical Generators:

Date form received by agency: 02/03/2010

CINTECH INDUSTRIAL COATINGS INC Site name:

Classification: Large Quantity Generator

Waste code: D001

IGNITABLE WASTE Waste name:

D035 Waste code:

Waste name: METHYL ETHYL KETONE

Waste code: F003

THE FOLLOWING SPENT NONHALOGENATED SOLVENTS: XYLENE, ACETONE, ETHYL Waste name: ACETATE, ETHYL BENZENE, ETHYL ETHER, METHYL ISOBUTYL KETONE, N-BUTYL

ALCOHOL, CYCLOHEXANONE, AND METHANOL; ALL SPENT SOLVENT MIXTURES/BLENDS CONTAINING, BEFORE USE, ONLY THE ABOVE SPENT NONHALOGENATED SOLVENTS; AND ALL SPENT SOLVENT MIXTURES/BLENDS

CONTAINING, BEFORE USE, ONE OR MORE OF THE ABOVE NONHALOGENATED SOLVENTS, AND A TOTAL OF TEN PERCENT OR MORE (BY VOLUME) OF ONE OR MORE OF THOSE SOLVENTS LISTED IN F001, F002, F004, AND F005; AND STILL BOTTOMS FROM THE RECOVERY OF THESE SPENT SOLVENTS AND SPENT SOLVENT

MIXTURES.

Waste code: F005

THE FOLLOWING SPENT NONHALOGENATED SOLVENTS: TOLUENE, METHYL ETHYL Waste name:

KETONE, CARBON DISULFIDE, ISOBUTANOL, PYRIDINE, BENZENE,

2-ETHOXYETHANOL, AND 2-NITROPROPANE; ALL SPENT SOLVENT MIXTURES/BLENDS CONTAINING, BEFORE USE, A TOTAL OF TEN PERCENT OR MORE (BY VOLUME) OF ONE OR MORE OF THE ABOVE NONHALOGENATED SOLVENTS OR THOSE SOLVENTS LISTED IN F001, F002, OR F004; AND STILL BOTTOMS FROM THE RECOVERY OF

THESE SPENT SOLVENTS AND SPENT SOLVENT MIXTURES.

Date form received by agency: 01/26/2009

CINTECH INDUSTRIAL COATINGS, INC. Site name:

Classification: Large Quantity Generator Map ID MAP FINDINGS Direction

Distance

EDR ID Number Elevation **EPA ID Number** Site Database(s)

CINTECH INDUSTRIAL COATINGS INC (Continued)

1000280578

Waste code: D001

IGNITABLE WASTE Waste name:

Waste code: Waste name: **BENZENE**

Waste code: D035

Waste name: METHYL ETHYL KETONE

Waste code: F003

Waste name: THE FOLLOWING SPENT NONHALOGENATED SOLVENTS: XYLENE, ACETONE, ETHYL

ACETATE, ETHYL BENZENE, ETHYL ETHER, METHYL ISOBUTYL KETONE, N-BUTYL

ALCOHOL, CYCLOHEXANONE, AND METHANOL; ALL SPENT SOLVENT MIXTURES/BLENDS CONTAINING, BEFORE USE, ONLY THE ABOVE SPENT NONHALOGENATED SOLVENTS; AND ALL SPENT SOLVENT MIXTURES/BLENDS CONTAINING, BEFORE USE, ONE OR MORE OF THE ABOVE NONHALOGENATED SOLVENTS, AND A TOTAL OF TEN PERCENT OR MORE (BY VOLUME) OF ONE OR MORE OF THOSE SOLVENTS LISTED IN F001, F002, F004, AND F005; AND STILL BOTTOMS FROM THE RECOVERY OF THESE SPENT SOLVENTS AND SPENT SOLVENT

MIXTURES.

Waste code: F005

THE FOLLOWING SPENT NONHALOGENATED SOLVENTS: TOLUENE. METHYL ETHYL Waste name:

KETONE, CARBON DISULFIDE, ISOBUTANOL, PYRIDINE, BENZENE,

2-ETHOXYETHANOL, AND 2-NITROPROPANE; ALL SPENT SOLVENT MIXTURES/BLENDS CONTAINING, BEFORE USE, A TOTAL OF TEN PERCENT OR MORE (BY VOLUME) OF ONE OR MORE OF THE ABOVE NONHALOGENATED SOLVENTS OR THOSE SOLVENTS LISTED IN F001, F002, OR F004; AND STILL BOTTOMS FROM THE RECOVERY OF

THESE SPENT SOLVENTS AND SPENT SOLVENT MIXTURES.

Date form received by agency: 08/26/2008

Site name: CINTECH INDUSTRIAL COATINGS INC

Classification: Large Quantity Generator

Waste code: D035

METHYL ETHYL KETONE Waste name:

Waste code: F003

THE FOLLOWING SPENT NONHALOGENATED SOLVENTS: XYLENE, ACETONE, ETHYL Waste name:

ACETATE, ETHYL BENZENE, ETHYL ETHER, METHYL ISOBUTYL KETONE, N-BUTYL

ALCOHOL, CYCLOHEXANONE, AND METHANOL; ALL SPENT SOLVENT MIXTURES/BLENDS CONTAINING, BEFORE USE, ONLY THE ABOVE SPENT NONHALOGENATED SOLVENTS; AND ALL SPENT SOLVENT MIXTURES/BLENDS CONTAINING, BEFORE USE, ONE OR MORE OF THE ABOVE NONHALOGENATED SOLVENTS, AND A TOTAL OF TEN PERCENT OR MORE (BY VOLUME) OF ONE OR MORE OF THOSE SOLVENTS LISTED IN F001, F002, F004, AND F005; AND STILL BOTTOMS FROM THE RECOVERY OF THESE SPENT SOLVENTS AND SPENT SOLVENT

MIXTURES.

F005 Waste code:

THE FOLLOWING SPENT NONHALOGENATED SOLVENTS: TOLUENE, METHYL ETHYL Waste name:

KETONE, CARBON DISULFIDE, ISOBUTANOL, PYRIDINE, BENZENE,

2-ETHOXYETHANOL, AND 2-NITROPROPANE; ALL SPENT SOLVENT MIXTURES/BLENDS CONTAINING, BEFORE USE, A TOTAL OF TEN PERCENT OR MORE (BY VOLUME) OF ONE OR MORE OF THE ABOVE NONHALOGENATED SOLVENTS OR THOSE SOLVENTS LISTED IN F001, F002, OR F004; AND STILL BOTTOMS FROM THE RECOVERY OF

THESE SPENT SOLVENTS AND SPENT SOLVENT MIXTURES.

Direction Distance Elevation

EDR ID Number EPA ID Number Site Database(s)

CINTECH INDUSTRIAL COATINGS INC (Continued)

1000280578

Date form received by agency: 02/07/2008

CINTECH INDUSTRIAL COATINGS INC Site name:

Classification: Large Quantity Generator

Waste code: D001

IGNITABLE WASTE Waste name:

Waste code: D018 Waste name: **BENZENE**

Waste code: D035

METHYL ETHYL KETONE Waste name:

Waste code: F003

Waste name: THE FOLLOWING SPENT NONHALOGENATED SOLVENTS: XYLENE, ACETONE, ETHYL

ACETATE, ETHYL BENZENE, ETHYL ETHER, METHYL ISOBUTYL KETONE, N-BUTYL

ALCOHOL, CYCLOHEXANONE, AND METHANOL; ALL SPENT SOLVENT MIXTURES/BLENDS CONTAINING, BEFORE USE, ONLY THE ABOVE SPENT NONHALOGENATED SOLVENTS; AND ALL SPENT SOLVENT MIXTURES/BLENDS CONTAINING, BEFORE USE, ONE OR MORE OF THE ABOVE NONHALOGENATED SOLVENTS, AND A TOTAL OF TEN PERCENT OR MORE (BY VOLUME) OF ONE OR MORE OF THOSE SOLVENTS LISTED IN F001, F002, F004, AND F005; AND STILL BOTTOMS FROM THE RECOVERY OF THESE SPENT SOLVENTS AND SPENT SOLVENT

MIXTURES.

Waste code: F005

Waste name: THE FOLLOWING SPENT NONHALOGENATED SOLVENTS: TOLUENE, METHYL ETHYL

KETONE, CARBON DISULFIDE, ISOBUTANOL, PYRIDINE, BENZENE,

2-ETHOXYETHANOL, AND 2-NITROPROPANE; ALL SPENT SOLVENT MIXTURES/BLENDS CONTAINING, BEFORE USE, A TOTAL OF TEN PERCENT OR MORE (BY VOLUME) OF ONE OR MORE OF THE ABOVE NONHALOGENATED SOLVENTS OR THOSE SOLVENTS LISTED IN F001, F002, OR F004; AND STILL BOTTOMS FROM THE RECOVERY OF

THESE SPENT SOLVENTS AND SPENT SOLVENT MIXTURES.

Date form received by agency: 01/24/2007

CINTECH INDUSTRIAL COATINGS INC Site name:

Classification: Large Quantity Generator

Waste code: D001

IGNITABLE WASTE Waste name:

Waste code: D018 Waste name: **BENZENE**

D035 Waste code:

Waste name: METHYL ETHYL KETONE

Waste code: F003

Waste name: THE FOLLOWING SPENT NONHALOGENATED SOLVENTS: XYLENE, ACETONE, ETHYL

ACETATE, ETHYL BENZENE, ETHYL ETHER, METHYL ISOBUTYL KETONE, N-BUTYL

ALCOHOL, CYCLOHEXANONE, AND METHANOL; ALL SPENT SOLVENT MIXTURES/BLENDS CONTAINING, BEFORE USE, ONLY THE ABOVE SPENT NONHALOGENATED SOLVENTS; AND ALL SPENT SOLVENT MIXTURES/BLENDS CONTAINING, BEFORE USE, ONE OR MORE OF THE ABOVE NONHALOGENATED SOLVENTS, AND A TOTAL OF TEN PERCENT OR MORE (BY VOLUME) OF ONE OR MORE OF THOSE SOLVENTS LISTED IN F001, F002, F004, AND F005; AND STILL BOTTOMS FROM THE RECOVERY OF THESE SPENT SOLVENTS AND SPENT SOLVENT Map ID MAP FINDINGS
Direction

Distance Elevation

Site Database(s) EPA ID Number

CINTECH INDUSTRIAL COATINGS INC (Continued)

1000280578

EDR ID Number

MIXTURES.

Waste code: F005

. Waste name: THE FOLLOWING SPENT NONHALOGENATED SOLVENTS: TOLUENE, METHYL ETHYL

KETONE, CARBON DISULFIDE, ISOBUTANOL, PYRIDINE, BENZENE,

2-ETHOXYETHANOL, AND 2-NITROPROPANE; ALL SPENT SOLVENT MIXTURES/BLENDS CONTAINING, BEFORE USE, A TOTAL OF TEN PERCENT OR MORE (BY VOLUME) OF ONE OR MORE OF THE ABOVE NONHALOGENATED SOLVENTS OR THOSE SOLVENTS LISTED IN F001, F002, OR F004; AND STILL BOTTOMS FROM THE RECOVERY OF

THESE SPENT SOLVENTS AND SPENT SOLVENT MIXTURES.

Date form received by agency: 02/17/2006

Site name: CINTECH INDUSTRIAL COATINGS INC

Classification: Large Quantity Generator

Waste code: D001

Waste name: IGNITABLE WASTE

Waste code: D018
Waste name: BENZENE

Waste code: D035

. Waste name: METHYL ETHYL KETONE

Waste code: F003

. Waste name: THE FOLLOWING SPENT NONHALOGENATED SOLVENTS: XYLENE, ACETONE, ETHYL

ACETATE, ETHYL BENZENE, ETHYL ETHER, METHYL ISOBUTYL KETONE, N-BUTYL

ALCOHOL, CYCLOHEXANONE, AND METHANOL; ALL SPENT SOLVENT
MIXTURES/BLENDS CONTAINING, BEFORE USE, ONLY THE ABOVE SPENT
NONHALOGENATED SOLVENTS; AND ALL SPENT SOLVENT MIXTURES/BLENDS
CONTAINING, BEFORE USE, ONE OR MORE OF THE ABOVE NONHALOGENATED
SOLVENTS, AND A TOTAL OF TEN PERCENT OR MORE (BY VOLUME) OF ONE OR
MORE OF THOSE SOLVENTS LISTED IN F001, F002, F004, AND F005; AND STILL
BOTTOMS FROM THE RECOVERY OF THESE SPENT SOLVENTS AND SPENT SOLVENT

MIXTURES.

. Waste code: F005

Waste name: THE FOLLOWING SPENT NONHALOGENATED SOLVENTS: TOLUENE, METHYL ETHYL

KETONE, CARBON DISULFIDE, ISOBUTANOL, PYRIDINE, BENZENE,

2-ETHOXYETHANOL, AND 2-NITROPROPANE; ALL SPENT SOLVENT MIXTURES/BLENDS CONTAINING, BEFORE USE, A TOTAL OF TEN PERCENT OR MORE (BY VOLUME) OF ONE OR MORE OF THE ABOVE NONHALOGENATED SOLVENTS OR THOSE SOLVENTS LISTED IN F001, F002, OR F004; AND STILL BOTTOMS FROM THE RECOVERY OF

THESE SPENT SOLVENTS AND SPENT SOLVENT MIXTURES.

Date form received by agency: 02/07/2005

Site name: CINTECH INDUSTRIAL COATINGS INC

Classification: Large Quantity Generator

Date form received by agency: 02/04/2004

Site name: CINTECH INDUSTRIAL COATINGS INC

Classification: Large Quantity Generator

Waste code: D001

. Waste name: IGNITABLE WASTE

. Waste code: D018

Map ID MAP FINDINGS Direction

Distance

EDR ID Number Elevation **EPA ID Number** Site Database(s)

CINTECH INDUSTRIAL COATINGS INC (Continued)

1000280578

Waste name: **BENZENE**

D035 Waste code:

Waste name: METHYL ETHYL KETONE

Waste code:

Waste name: THE FOLLOWING SPENT NONHALOGENATED SOLVENTS: XYLENE, ACETONE, ETHYL

ACETATE, ETHYL BENZENE, ETHYL ETHER, METHYL ISOBUTYL KETONE, N-BUTYL

ALCOHOL, CYCLOHEXANONE, AND METHANOL; ALL SPENT SOLVENT MIXTURES/BLENDS CONTAINING, BEFORE USE, ONLY THE ABOVE SPENT NONHALOGENATED SOLVENTS; AND ALL SPENT SOLVENT MIXTURES/BLENDS CONTAINING, BEFORE USE, ONE OR MORE OF THE ABOVE NONHALOGENATED SOLVENTS, AND A TOTAL OF TEN PERCENT OR MORE (BY VOLUME) OF ONE OR MORE OF THOSE SOLVENTS LISTED IN F001, F002, F004, AND F005; AND STILL BOTTOMS FROM THE RECOVERY OF THESE SPENT SOLVENTS AND SPENT SOLVENT

MIXTURES.

Waste code: F005

Waste name: THE FOLLOWING SPENT NONHALOGENATED SOLVENTS: TOLUENE, METHYL ETHYL

KETONE, CARBON DISULFIDE, ISOBUTANOL, PYRIDINE, BENZENE,

2-ETHOXYETHANOL, AND 2-NITROPROPANE; ALL SPENT SOLVENT MIXTURES/BLENDS CONTAINING, BEFORE USE, A TOTAL OF TEN PERCENT OR MORE (BY VOLUME) OF ONE OR MORE OF THE ABOVE NONHALOGENATED SOLVENTS OR THOSE SOLVENTS LISTED IN F001, F002, OR F004; AND STILL BOTTOMS FROM THE RECOVERY OF

THESE SPENT SOLVENTS AND SPENT SOLVENT MIXTURES.

Date form received by agency: 02/17/2003

Site name: CINTECH INDUSTRIAL COATINGS INC

Classification: Large Quantity Generator

Waste code: D001

Waste name: **IGNITABLE WASTE**

Waste code: D018 **BENZENE** Waste name:

Waste code: D035

Waste name: METHYL ETHYL KETONE

Waste code: F003

Waste name: THE FOLLOWING SPENT NONHALOGENATED SOLVENTS: XYLENE, ACETONE, ETHYL

ACETATE, ETHYL BENZENE, ETHYL ETHER, METHYL ISOBUTYL KETONE, N-BUTYL

ALCOHOL, CYCLOHEXANONE, AND METHANOL; ALL SPENT SOLVENT MIXTURES/BLENDS CONTAINING, BEFORE USE, ONLY THE ABOVE SPENT NONHALOGENATED SOLVENTS; AND ALL SPENT SOLVENT MIXTURES/BLENDS CONTAINING, BEFORE USE, ONE OR MORE OF THE ABOVE NONHALOGENATED SOLVENTS, AND A TOTAL OF TEN PERCENT OR MORE (BY VOLUME) OF ONE OR MORE OF THOSE SOLVENTS LISTED IN F001, F002, F004, AND F005; AND STILL BOTTOMS FROM THE RECOVERY OF THESE SPENT SOLVENTS AND SPENT SOLVENT

MIXTURES.

Waste code: F005

THE FOLLOWING SPENT NONHALOGENATED SOLVENTS: TOLUENE, METHYL ETHYL Waste name:

KETONE, CARBON DISULFIDE, ISOBUTANOL, PYRIDINE, BENZENE,

2-ETHOXYETHANOL, AND 2-NITROPROPANE; ALL SPENT SOLVENT MIXTURES/BLENDS CONTAINING, BEFORE USE, A TOTAL OF TEN PERCENT OR MORE (BY VOLUME) OF ONE OR MORE OF THE ABOVE NONHALOGENATED SOLVENTS OR THOSE SOLVENTS

Direction Distance

Elevation Site Database(s) EPA ID Number

CINTECH INDUSTRIAL COATINGS INC (Continued)

1000280578

EDR ID Number

LISTED IN F001, F002, OR F004; AND STILL BOTTOMS FROM THE RECOVERY OF THESE SPENT SOLVENTS AND SPENT SOLVENT MIXTURES.

Date form received by agency: 10/02/2002

Site name: CINTECH INDUSTRIAL COATINGS INC

Classification: Large Quantity Generator

Date form received by agency: 02/01/2000

Site name: CINTECH INDUSTRIAL COATINGS INC

Classification: Large Quantity Generator

Date form received by agency: 02/11/1998

Site name: CINTECH INDUSTRIAL COATINGS INC

Classification: Large Quantity Generator

Date form received by agency: 02/26/1996

Site name: CINTECH INDUSTRIAL COATINGS INC

Classification: Large Quantity Generator

Date form received by agency: 01/03/1991

Site name: CINTECH INDUSTRIAL COATINGS

Classification: Large Quantity Generator

. Waste code: U107

. Waste name: 1,2-BENZENEDICARBOXYLIC ACID, DIOCTYL ESTER (OR) DI-N-OCTYL PHTHALATE

. Waste code: U147

. Waste name: 2,5-FURANDIONE (OR) MALEIC ANHYDRIDE

. Waste code: U161

Waste name: 4-METHYL-2-PENTANONE (I) (OR) METHYL ISOBUTYL KETONE (I) (OR)

PENTANOL, 4-METHYL-

Facility Has Received Notices of Violations:

Regulation violated: Not reported

Area of violation: Generators - Records/Reporting

Date violation determined: 08/21/2013
Date achieved compliance: 09/11/2013
Violation lead agency: State

Enforcement action: WRITTEN INFORMAL

Enforcement action date: 08/21/2013

Enf. disposition status: Not reported
Enf. disp. status date: Not reported
Enforcement lead agency: State
Proposed penalty amount: Not reported
Final penalty amount: Not reported
Paid penalty amount: Not reported

Regulation violated: SR - 3745-65-33

Area of violation: Generators - Pre-transport

Date violation determined: 09/05/2002 Date achieved compliance: 03/14/2003 Violation lead agency: State

Enforcement action: WRITTEN INFORMAL

Enforcement action date: 09/12/2002 Enf. disposition status: Not reported Enf. disp. status date: Not reported

Direction Distance Elevation

ation Site Database(s) EPA ID Number

CINTECH INDUSTRIAL COATINGS INC (Continued)

1000280578

EDR ID Number

Enforcement lead agency:
Proposed penalty amount:
Final penalty amount:
Paid penalty amount:

Not reported
Not reported

Regulation violated: SR - 3745-65-52(A) thru (F)
Area of violation: Generators - Pre-transport

Date violation determined: 09/05/2002
Date achieved compliance: 03/14/2003
Violation lead agency: State

Enforcement action: WRITTEN INFORMAL

Enforcement action date: 09/12/2002
Enf. disposition status: Not reported
Enf. disp. status date: Not reported
Enforcement lead agency: State
Proposed penalty amount: Not reported
Paid penalty amount: Not reported
Not reported

Regulation violated: SR - 3745-65-55

Area of violation: Generators - Pre-transport

Date violation determined: 09/05/2002
Date achieved compliance: 03/14/2003
Violation lead agency: State

Enforcement action: WRITTEN INFORMAL

Enforcement action date: 09/12/2002
Enf. disposition status: Not reported
Enf. disp. status date: Not reported
Enforcement lead agency: State
Proposed penalty amount: Not reported
Final penalty amount: Not reported
Paid penalty amount: Not reported

Regulation violated: SR - 3745-52-34(A)(2)&(3)
Area of violation: Generators - Pre-transport

Date violation determined: 09/05/2002
Date achieved compliance: 03/14/2003
Violation lead agency: State

Enforcement action: WRITTEN INFORMAL

Enforcement action date: 09/12/2002
Enf. disposition status: Not reported
Enf. disp. status date: Not reported
Enforcement lead agency: State
Proposed penalty amount: Not reported
Final penalty amount: Not reported
Paid penalty amount: Not reported

Regulation violated: SR - 3745-66-74

Area of violation: Generators - Pre-transport

Date violation determined: 09/05/2002
Date achieved compliance: 03/14/2003
Violation lead agency: State

Enforcement action: WRITTEN INFORMAL

Enforcement action date: 09/12/2002
Enf. disposition status: Not reported
Enf. disp. status date: Not reported
Enforcement lead agency: State

Direction Distance Elevation

ation Site Database(s) EPA ID Number

CINTECH INDUSTRIAL COATINGS INC (Continued)

1000280578

EDR ID Number

Proposed penalty amount: Not reported Final penalty amount: Not reported Paid penalty amount: Not reported

Regulation violated: SR - 3745-65-16(A) thru (E) Area of violation: Generators - Pre-transport

Date violation determined: 09/05/2002
Date achieved compliance: 03/14/2003
Violation lead agency: State

Enforcement action: WRITTEN INFORMAL

Enforcement action date: 09/12/2002
Enf. disposition status: Not reported
Enf. disp. status date: Not reported
Enforcement lead agency: State
Proposed penalty amount: Not reported
Final penalty amount: Not reported
Paid penalty amount: Not reported

Regulation violated: Not reported

Area of violation: Generators - General

Date violation determined: 09/16/1986
Date achieved compliance: 11/03/1986
Violation lead agency: State

Enforcement action: FINAL 3008(A) COMPLIANCE ORDER

Enforcement action date: 09/22/1986
Enf. disposition status: Not reported
Enf. disp. status date: Not reported
Enforcement lead agency: State
Proposed penalty amount: Not reported

Proposed penalty amount: Not reported Final penalty amount: Not reported Paid penalty amount: Not reported Not reported

Regulation violated: Not reported
Area of violation: Generators - General

Date violation determined: 09/16/1986
Date achieved compliance: 11/03/1986
Violation lead agency: State

Enforcement action: WRITTEN INFORMAL

Enforcement action date: 09/22/1986
Enf. disposition status: Not reported
Enf. disp. status date: Not reported
Enforcement lead agency: State
Proposed penalty amount: Not reported
Final penalty amount: Not reported

Regulation violated: Not reported

Area of violation: Generators - General

Not reported

Date violation determined: 08/06/1985
Date achieved compliance: 11/03/1986
Violation lead agency: State

Paid penalty amount:

Enforcement action: WRITTEN INFORMAL

Enforcement action date: 08/21/1985
Enf. disposition status: Not reported
Enf. disp. status date: Not reported
Enforcement lead agency: State
Proposed penalty amount: Not reported

Direction Distance

Elevation Site Database(s) EPA ID Number

CINTECH INDUSTRIAL COATINGS INC (Continued)

1000280578

EDR ID Number

Final penalty amount: Not reported Paid penalty amount: Not reported

Regulation violated: Not reported
Area of violation: Generators - General

Date violation determined: 08/06/1985
Date achieved compliance: 11/03/1986
Violation lead agency: State

Enforcement action: WRITTEN INFORMAL

Enforcement action date: 10/03/1985
Enf. disposition status: Not reported
Enf. disp. status date: Not reported
Enforcement lead agency: State
Proposed penalty amount: Not reported
Paid penalty amount: Not reported

Evaluation Action Summary:

Evaluation date: 08/21/2013

Evaluation: NON-FINANCIAL RECORD REVIEW Area of violation: Generators - Records/Reporting

Date achieved compliance: 09/11/2013 Evaluation lead agency: State

Evaluation date: 02/06/2013

Evaluation: FOCUSED COMPLIANCE INSPECTION

Area of violation:

Date achieved compliance:

Evaluation lead agency:

Not reported

Not reported

State

Evaluation date: 08/26/2008

Evaluation: COMPLIANCE EVALUATION INSPECTION ON-SITE

Area of violation:

Date achieved compliance:
Evaluation lead agency:

Not reported
Not reported
State

Evaluation date: 03/14/2003

Evaluation: FOLLOW-UP INSPECTION

Area of violation: Not reported
Date achieved compliance: Not reported
Evaluation lead agency: State

Evaluation date: 09/05/2002

Evaluation: COMPLIANCE EVALUATION INSPECTION ON-SITE

Area of violation: Generators - Pre-transport

Date achieved compliance: 03/14/2003 Evaluation lead agency: State

Evaluation date: 06/10/1998

Evaluation: COMPLIANCE EVALUATION INSPECTION ON-SITE

Area of violation: Not reported Date achieved compliance: Not reported Evaluation lead agency: State

Evaluation date: 06/10/1991

Evaluation: COMPLIANCE EVALUATION INSPECTION ON-SITE

Area of violation: Not reported

Map ID MAP FINDINGS
Direction

Distance Elevation Site

Database(s)

EDR ID Number EPA ID Number

CINTECH INDUSTRIAL COATINGS INC (Continued)

1000280578

Date achieved compliance: Not reported Evaluation lead agency: State

Evaluation date: 09/16/1986

Evaluation: COMPLIANCE EVALUATION INSPECTION ON-SITE

Area of violation: Generators - General

Date achieved compliance: 11/03/1986 Evaluation lead agency: State

Evaluation date: 08/06/1985

Evaluation: COMPLIANCE EVALUATION INSPECTION ON-SITE

Area of violation: Generators - General

Date achieved compliance: 11/03/1986 Evaluation lead agency: State

FINDS:

Registry ID: 110000393048

Environmental Interest/Information System

AIR EMISSIONS CLASSIFICATION UNKNOWN

US EPA TRIS (Toxics Release Inventory System) contains information from facilities on the amounts of over 300 listed toxic chemicals that these facilities release directly to air, water, land, or that are transported off-site.

RCRAInfo is a national information system that supports the Resource Conservation and Recovery Act (RCRA) program through the tracking of events and activities related to facilities that generate, transport, and treat, store, or dispose of hazardous waste. RCRAInfo allows RCRA program staff to track the notification, permit, compliance, and corrective action activities required under RCRA.

HAZARDOUS WASTE BIENNIAL REPORTER

The OH-CORE (Ohio - Core) database contains information commonly shared among the Ohio EPA environmental programs. The information is facility-based, general in nature, and used to support specific programmatic systems while simultaneously maintaining an inventory of common facility-related data. Specific programmatic details are maintained in programmatic databases.

SSTS (Section Seven Tracking System) evolved from the FIFRA and TSCA Enforcement System (FATES). SSTS tracks the registration of all pesticide-producing establishments and tracks annually the types and amounts of pesticides, active ingredients, and related devices that are produced, sold, or distributed each year.

Direction Distance

Distance Elevation Site EDR ID Number

EDR ID Number

EPA ID Number

G36 LANGDON FARM INDUSTRIAL FACILITY US BROWNFIELDS 1016447428
ENE 2217 AND 2219 LANGDON FARM ROAD FINDS N/A

< 1/8 CINCINNATI, OH 45237

0.121 mi.

641 ft. Site 7 of 7 in cluster G

Relative: Higher US BROWNFIELDS:

Recipient name: Port of Greater Cincinnati Development Authority

Grant type: Assessment

Actual: Property name: LANGDON FARM INDUSTRIAL FACILITY
627 ft. Property #: 12000040017

Property #: 12000040017 Parcel size: 1.42

Property Description: Not reported Latitude: 39.181655 Longitude: -84.452156

HCM label: Address Matching-House Number

Map scale: Not reported

Point of reference: Entrance Point of a Facility or Station
Datum: North American Datum of 1983

ACRES property ID: 151621
Start date: Not reported
Completed date: Not reported
Acres cleaned up: Not reported
Cleanup funding: Not reported
Cleanup funding source: Not reported

Assessment funding: 7450

Assessment funding source: US EPA - Brownfields Assessment Cooperative Agreement

Redevelopment funding: Not reported Redev. funding source: Not reported Redev. funding entity name: Not reported Redevelopment start date: Not reported Assessment funding entity: EPA

Cleanup funding entity: Not reported

Grant type:

Accomplishment type: Phase I Environmental Assessment

Accomplishment count: 1

Cooperative agreement #: 00E00392
Ownership entity: Private

Current owner: Pompilio S. Muller

Did owner change:

Cleanup required:

Video available:

Photo available:

Institutional controls required:

Yes

IC Category proprietary controls: Not reported

IC cat. info. devices:

IC cat. gov. controls:
IC cat. enforcement permit tools:
IC in place date:
IC in place:
IC in place:
Not reported
Not reported
Not reported
Not reported
Not reported

State/tribal program ID: Not reported State/tribal NFA date: Not reported Air contaminated: Not reported Not reported Air cleaned: Asbestos found: Not reported Asbestos cleaned: Not reported Controled substance found: Not reported Controled substance cleaned: Not reported

Direction Distance Elevation

nce EDR ID Number tion Site Database(s) EPA ID Number

Not reported

Not reported

LANGDON FARM INDUSTRIAL FACILITY (Continued)

Drinking water affected:

1016447428

Drinking water cleaned: Not reported Groundwater affected: Υ Not reported Groundwater cleaned: Lead contaminant found: Not reported Lead cleaned up: Not reported No media affected: Not reported Not reported Unknown media affected: Other cleaned up: Not reported Other metals found: Not reported Not reported

Other metals cleaned: Not reported Other contaminants found: Not reported Other contams found description: PAHs found: Not reported PAHs cleaned up: Not reported PCBs found: Not reported PCBs cleaned up: Not reported Petro products found: Not reported Petro products cleaned: Not reported Sediments found: Not reported

Soil affected: Y

Soil cleaned up: Not reported Surface water cleaned: Not reported

VOCs found:

Sediments cleaned:

VOCs cleaned: Not reported Cleanup other description: Not reported Num. of cleanup and re-dev. jobs: Not reported Past use greenspace acreage: Not reported Past use residential acreage: Not reported Past use commercial acreage: Not reported Past use industrial acreage: Not reported Future use greenspace acreage: Not reported Future use residential acreage: Not reported Not reported Future use commercial acreage:

Future use industrial acreage: 1.42

Greenspace acreage and type: Not reported Superfund Fed. landowner flag: Not reported Arsenic cleaned up: Not reported Cadmium cleaned up: Not reported Not reported Chromium cleaned up: Copper cleaned up: Not reported Iron cleaned up: Not reported Not reported mercury cleaned up: Not reported nickel cleaned up: No clean up: Not reported Pesticides cleaned up: Not reported Selenium cleaned up: Not reported SVOCs cleaned up: Not reported Not reported Unknown clean up: Arsenic contaminant found: Not reported Cadmium contaminant found: Not reported Chromium contaminant found: Not reported Not reported Copper contaminant found: Iron contaminant found: Not reported Mercury contaminant found: Not reported Nickel contaminant found: Not reported

Direction Distance Elevation

stance EDR ID Number evation Site Database(s) EPA ID Number

LANGDON FARM INDUSTRIAL FACILITY (Continued)

1016447428

No contaminant found: Not reported Not reported Pesticides contaminant found: Not reported Selenium contaminant found: Not reported SVOCs contaminant found: Unknown contaminant found: Not reported Not reported Future Use: Multistory Not reported Media affected Bluiding Material: Media affected indoor air: Not reported Building material media cleaned up: Not reported Indoor air media cleaned up: Not reported Unknown media cleaned up: Not reported Past Use: Multistory Not reported

Recipient name: Port of Greater Cincinnati Development Authority

Grant type: Assessment

Property name: LANGDON FARM INDUSTRIAL FACILITY

Property #: 12000040017

Parcel size: 1.42

Property Description: Not reported Latitude: 39.181655 Longitude: -84.452156

HCM label: Address Matching-House Number

Map scale: Not reported

Point of reference: Entrance Point of a Facility or Station
Datum: North American Datum of 1983

ACRES property ID: 151621
Start date: Not reported
Completed date: Not reported
Acres cleaned up: Not reported
Cleanup funding: Not reported
Cleanup funding source: Not reported
Assessment funding: 49583

Assessment funding source: US EPA - Brownfields Assessment Cooperative Agreement

Redevelopment funding:
Redev. funding source:
Redev. funding entity name:
Redevelopment start date:
Assessment funding entity:
Cleanup funding entity:

Not reported
Not reported
Not reported
EPA
Not reported

Grant type: H

Accomplishment type: Phase II Environmental Assessment

Accomplishment count: 0

Cooperative agreement #: 00E00392
Ownership entity: Private

Current owner: Pompilio S. Muller

Did owner change:

Cleanup required:

Video available:

Photo available:

Institutional controls required:

N

Yes

IC Category proprietary controls: Not reported

IC cat. info. devices:

IC cat. gov. controls:
IC cat. enforcement permit tools:
IC in place date:

Not reported
Not reported
Not reported

IC in place: No

State/tribal program date: Not reported

Map ID MAP FINDINGS
Direction

Distance Elevation

Site Database(s) EPA ID Number

LANGDON FARM INDUSTRIAL FACILITY (Continued)

1016447428

EDR ID Number

State/tribal program ID: Not reported State/tribal NFA date: Not reported Not reported Air contaminated: Not reported Air cleaned: Asbestos found: Not reported Asbestos cleaned: Not reported Controled substance found: Not reported Not reported Controled substance cleaned: Drinking water affected: Not reported Drinking water cleaned: Not reported

Groundwater affected:

Groundwater cleaned: Not reported Lead contaminant found: Not reported Lead cleaned up: Not reported No media affected: Not reported Unknown media affected: Not reported Not reported Other cleaned up: Other metals found: Not reported Other metals cleaned: Not reported Other contaminants found: Not reported Other contams found description: Not reported PAHs found: Not reported PAHs cleaned up: Not reported PCBs found: Not reported PCBs cleaned up: Not reported Not reported Petro products found: Petro products cleaned: Not reported Sediments found: Not reported Sediments cleaned: Not reported

Soil affected: Y
Soil cleaned up: Not reported
Surface water cleaned: Not reported

VOCs found:

VOCs cleaned: Not reported Not reported Cleanup other description: Num. of cleanup and re-dev. jobs: Not reported Past use greenspace acreage: Not reported Past use residential acreage: Not reported Past use commercial acreage: Not reported Past use industrial acreage: Not reported Not reported Future use greenspace acreage: Future use residential acreage: Not reported Future use commercial acreage: Not reported

Future use industrial acreage: 1.42 Not reported Greenspace acreage and type: Superfund Fed. landowner flag: Not reported Arsenic cleaned up: Not reported Cadmium cleaned up: Not reported Chromium cleaned up: Not reported Not reported Copper cleaned up: Iron cleaned up: Not reported mercury cleaned up: Not reported nickel cleaned up: Not reported Not reported No clean up: Pesticides cleaned up: Not reported Selenium cleaned up: Not reported SVOCs cleaned up: Not reported

MAP FINDINGS Map ID

Direction Distance

EDR ID Number Elevation Site Database(s) **EPA ID Number**

LANGDON FARM INDUSTRIAL FACILITY (Continued)

1016447428

Unknown clean up: Not reported Not reported Arsenic contaminant found: Not reported Cadmium contaminant found: Chromium contaminant found: Not reported Copper contaminant found: Not reported Not reported Iron contaminant found: Not reported Mercury contaminant found: Not reported Nickel contaminant found: Not reported No contaminant found: Pesticides contaminant found: Not reported Not reported Selenium contaminant found: Not reported SVOCs contaminant found: Unknown contaminant found: Not reported Future Use: Multistory Not reported Media affected Bluiding Material: Not reported Media affected indoor air: Not reported Building material media cleaned up: Not reported Indoor air media cleaned up: Not reported Unknown media cleaned up: Not reported Past Use: Multistory Not reported

FINDS:

Registry ID: 110056254565

Environmental Interest/Information System

US EPA Assessment, Cleanup and Redevelopment Exchange System (ACRES)

is an federal online database for Brownfields Grantees to

electronically submit data directly to EPA.

OH ARCHIVE UST U004093084 J37 HILTON DAVIS CO. **ENE** 2235 LANGDON FARM RD N/A

1/8-1/4 0.151 mi.

796 ft. Site 1 of 5 in cluster J

Relative: Higher

ARCHIVE UST:

CINCINNATI, OH 45237

31001037 Facility Number:

HILTON DAVIS CO. Owner Name:

Actual: Owner Address: 2235 LANGDON FARM RD 631 ft. Owner City, St, Zip: CINCINNATI, OH 45237

> Tank ID: T00001

Tank Type: Fiberglass Reinforced Plastic; STEEL FRP Composit

Tank Status: Removed Install Date: 9/1/1982 Content: Gasoline Capacity: 2000 Corrosion Protection Tank: Not reported CAS #: 8006-61-9 Regulated: Yes Overfill Device Installed: No Spill Device Installed: No

Release Detection On Tank: Not reported Date Removed: 9/6/1991 9/1/1991 Date Last Use:

MAP FINDINGS Map ID

Direction Distance

EDR ID Number Elevation Site Database(s) **EPA ID Number**

HILTON DAVIS CO. (Continued) U004093084

Date Abandoned/Closed: Not reported AST/UST: UST Corrosion Protection Piping: Not reported

Piping Material: Cathodically Protected

Piping Type: Not reported Release Detection On Piping: Not reported

J38 **NOVEON HILTON DAVIS INC** CERCLIS-NFRAP 1000416745 **ENE** 2235 LANGDON FARM ROAD 45237HLTND2235L CORRACTS

CINCINNATI, OH 1/8-1/4

0.151 mi. 796 ft. Site 2 of 5 in cluster J **US INST CONTROL**

US FIN ASSUR Relative: 2020 COR ACTION Higher

TRIS RAATS

Actual: **OH Financial Assurance** 631 ft.

CERCLIS-NFRAP:

0504183 Site ID:

Federal Facility: Not a Federal Facility NPL Status: Not on the NPL

Non NPL Status: NFRAP-Site does not qualify for the NPL based on existing information

CERCLIS-NFRAP Site Alias Name(s):

Alias Name: HILTON-DAVIS CHEM CO DIV

Alias Address: Not reported

OH

Alias Name: STERLING DRUG-HILTON-DAVIS CHEM CO

Alias Address: Not reported

HAMILTON, OH

CERCLIS-NFRAP Assessment History:

Action: **DISCOVERY** Date Started: 08/01/80 Date Completed: Priority Level: Not reported

Action: PRELIMINARY ASSESSMENT

Date Started: 03/01/83 Date Completed:

Priority Level: Higher priority for further assessment

PRELIMINARY ASSESSMENT Action:

Date Started: // Date Completed: 08/13/90

Priority Level: NFRAP-Site does not qualify for the NPL based on existing information

Action: ARCHIVE SITE

Date Started: // Date Completed: 08/13/90 Priority Level: Not reported

CORRACTS:

RCRA-TSDF

RCRA-LQG

Direction Distance

Elevation Site Database(s) EPA ID Number

NOVEON HILTON DAVIS INC (Continued)

1000416745

EDR ID Number

EPA ID: OHD004240313

EPA Region: 5

Area Name: ENTIRE FACILITY

Actual Date: 20051101

Action: CA340 - CMS Report Received

NAICS Code(s): 32513

Synthetic Dye and Pigment Manufacturing

Original schedule date: Not reported Schedule end date: Not reported

EPA ID: OHD004240313

EPA Region: 5

Area Name: ENTIRE FACILITY

Actual Date: 20080708

Action: CA350 - CMS Approved

NAICS Code(s): 32513

Synthetic Dye and Pigment Manufacturing

Original schedule date: Not reported Schedule end date: Not reported

EPA ID: OHD004240313

EPA Region: 5

Area Name: ENTIRE FACILITY

Actual Date: 20010608

Action: CA200 - RFI Approved

NAICS Code(s): 32513

Synthetic Dye and Pigment Manufacturing

Original schedule date: Not reported Schedule end date: Not reported

EPA ID: OHD004240313

EPA Region: 5

Area Name: ENTIRE FACILITY

Actual Date: 19880915

Action: CA150 - RFI Workplan Approved

NAICS Code(s): 32513

Synthetic Dye and Pigment Manufacturing

Original schedule date: Not reported Schedule end date: Not reported

EPA ID: OHD004240313

EPA Region: 5

Area Name: ENTIRE FACILITY

Actual Date: 19900418

Action: CA190 - RFI Report Received

NAICS Code(s): 32513

Synthetic Dye and Pigment Manufacturing

Original schedule date: 19900418 Schedule end date: Not reported

EPA ID: OHD004240313

EPA Region: 5

Area Name: ENTIRE FACILITY

Actual Date: 20140318 Action: CA550RC NAICS Code(s): 32513

Direction Distance

Elevation Site Database(s) EPA ID Number

NOVEON HILTON DAVIS INC (Continued)

1000416745

EDR ID Number

Synthetic Dye and Pigment Manufacturing

Original schedule date: Not reported Schedule end date: Not reported

EPA ID: OHD004240313

EPA Region: 5

Area Name: ENTIRE FACILITY

Actual Date: 20080320

Action: CA305 - CMS Supplemental Information Requested By Agency

NAICS Code(s): 32513

Synthetic Dye and Pigment Manufacturing

Original schedule date: Not reported Schedule end date: Not reported

EPA ID: OHD004240313

EPA Region: 5

Area Name: ENTIRE FACILITY

Actual Date: 19860521

Action: CA050 - RFA Completed

NAICS Code(s): 32513

Synthetic Dye and Pigment Manufacturing

Original schedule date: Not reported Schedule end date: Not reported

EPA ID: OHD004240313

EPA Region: 5

Area Name: ENTIRE FACILITY

Actual Date: 19860521

Action: CA070YE - RFA Determination Of Need For An RFI, RFI is Necessary

NAICS Code(s): 32513

Synthetic Dye and Pigment Manufacturing

Original schedule date: Not reported Schedule end date: Not reported

EPA ID: OHD004240313

EPA Region: 5

Area Name: ENTIRE FACILITY

Actual Date: 20061122

Action: CA340 - CMS Report Received

NAICS Code(s): 32513

Synthetic Dye and Pigment Manufacturing

Original schedule date: Not reported Schedule end date: Not reported

EPA ID: OHD004240313

EPA Region: 5

Area Name: ENTIRE FACILITY

Actual Date: 19880922

Action: CA180 - RFI Supplemental Implementation Begun

NAICS Code(s): 32513

Synthetic Dye and Pigment Manufacturing

Original schedule date: 19880922 Schedule end date: Not reported

EPA ID: OHD004240313

EPA Region: 5

Area Name: ENTIRE FACILITY

Direction Distance

Elevation Site Database(s) EPA ID Number

NOVEON HILTON DAVIS INC (Continued)

1000416745

EDR ID Number

Actual Date: 20110923

Action: CA500 - CMI Workplan Approved

NAICS Code(s): 32513

Synthetic Dye and Pigment Manufacturing

Original schedule date: Not reported Schedule end date: Not reported

EPA ID: OHD004240313

EPA Region: 5

Area Name: ENTIRE FACILITY

 Actual Date:
 20130625

 Action:
 CA772PR

 NAICS Code(s):
 32513

Synthetic Dye and Pigment Manufacturing

Original schedule date: Not reported Schedule end date: Not reported

EPA ID: OHD004240313 EPA Region: 5

Area Name: ENTIRE FACILITY

Actual Date: 19910927

Action: CA075ME - CA Prioritization, Facility or area was assigned a medium

corrective action priority

NAICS Code(s): 32513

Synthetic Dye and Pigment Manufacturing

Original schedule date: Not reported Schedule end date: Not reported

EPA ID: OHD004240313

EPA Region: 5

Area Name: ENTIRE FACILITY

Actual Date: 19861028

Action: CA100DC - RFI Imposition, Focused data collection required for

stabilization evaluation

NAICS Code(s): 32513

Synthetic Dye and Pigment Manufacturing

Original schedule date: Not reported Schedule end date: Not reported

EPA ID: OHD004240313

EPA Region: 5

Area Name: ENTIRE FACILITY

Actual Date: 20110928

Action: CA750YE - Migration of Contaminated Groundwater under Control, Yes,

Migration of Contaminated Groundwater Under Control has been verified

NAICS Code(s): 32513

Synthetic Dye and Pigment Manufacturing

Original schedule date: Not reported Schedule end date: Not reported

EPA ID: OHD004240313

EPA Region: 5

Area Name: ENTIRE FACILITY

Actual Date: 20080930

Action: CA725YE - Current Human Exposures Under Control, Yes, Current Human

Exposures Under Control has been verified

NAICS Code(s): 32513

Direction Distance

Elevation Site Database(s) EPA ID Number

NOVEON HILTON DAVIS INC (Continued)

1000416745

EDR ID Number

Synthetic Dye and Pigment Manufacturing

Original schedule date: Not reported Schedule end date: Not reported

RCRA-TSDF:

Date form received by agency: 02/21/2014

Facility name: EMERALD MATERIALS HILTON DAVIS

Facility address: 2235 LANGDON FARM RD

CINCINNATI, OH 452374712

EPA ID: OHD004240313

Mailing address: 2675 HENKLE DRIVE

LEBANON, OH 45036 Contact: CARL DANOWSKI

Contact address: 2235 LANGDON FARM RD

CINCINNATI, OH 452374712

Contact country: US

Contact telephone: (513) 841-4073

Contact email: CARL.DANOWSKI@EMERALDMATERIALS.COM

EPA Region: 05
Land type: Private
Classification: TSDF

Description: Handler is engaged in the treatment, storage or disposal of hazardous

waste

Classification: Large Quantity Generator

Description: Handler: generates 1,000 kg or more of hazardous waste during any

calendar month; or generates more than 1 kg of acutely hazardous waste during any calendar month; or generates more than 100 kg of any residue or contaminated soil, waste or other debris resulting from the cleanup of a spill, into or on any land or water, of acutely hazardous waste during any calendar month; or generates 1 kg or less of acutely hazardous waste during any calendar month, and accumulates more than 1 kg of acutely hazardous waste at any time; or generates 100 kg or less of any residue or contaminated soil, waste or other debris resulting from the cleanup of a spill, into or on any land or water, of acutely

hazardous waste during any calendar month, and accumulates more than

100 kg of that material at any time

Owner/Operator Summary:

Owner/operator name: EMERALD PERFORMANCE MATERIALS, LLC

Owner/operator address: 2020 FRONT STREET, SUITE 100

CUYAHOGA FALLS, OH 44221

Owner/operator country: US

Owner/operator telephone: (330) 916-6700

Legal status: Private

Owner/Operator Type: Owner
Owner/Op start date: 05/01/2006
Owner/Op end date: Not reported

Owner/operator name: EMERALD MATERIALS HILTON DAVIS

Owner/operator address: 2235 LANGDON FARM ROAD

CINCINNATI, OH 45237

Owner/operator country: US

Owner/operator telephone: (513) 841-4000

Legal status: Private
Owner/Operator Type: Operator
Owner/Op start date: 05/01/2006

Map ID MAP FINDINGS
Direction

Distance EDR ID Number
Elevation Site EDR ID Number
Database(s) EPA ID Number

Not reported

NOVEON HILTON DAVIS INC (Continued)

1000416745

Handler Activities Summary:

Owner/Op end date:

U.S. importer of hazardous waste: No Mixed waste (haz. and radioactive): No Recycler of hazardous waste: No Transporter of hazardous waste: No Treater, storer or disposer of HW: No Underground injection activity: No On-site burner exemption: No Furnace exemption: No Used oil fuel burner: Nο Used oil processor: No User oil refiner: No Used oil fuel marketer to burner: No Used oil Specification marketer: No Used oil transfer facility: No Used oil transporter: No

Waste code: D001

Waste name: IGNITABLE WASTE

Waste code: D002

. Waste name: CORROSIVE WASTE

. Waste code: D003

. Waste name: REACTIVE WASTE

Waste code: D018
Waste name: BENZENE

Historical Generators:

Date form received by agency: 02/27/2012

Site name: EMERALD MATERIALS HILTON DAVIS

Classification: Large Quantity Generator

Waste code: D001

. Waste name: IGNITABLE WASTE

Waste code: D002

Waste name: CORROSIVE WASTE

Waste code: D038
Waste name: PYRIDINE

Waste code: F003

Waste name: THE FOLLOWING SPENT NONHALOGENATED SOLVENTS: XYLENE, ACETONE, ETHYL

ACETATE, ETHYL BENZENE, ETHYL ETHER, METHYL ISOBUTYL KETONE, N-BUTYL

ALCOHOL, CYCLOHEXANONE, AND METHANOL; ALL SPENT SOLVENT MIXTURES/BLENDS CONTAINING, BEFORE USE, ONLY THE ABOVE SPENT NONHALOGENATED SOLVENTS; AND ALL SPENT SOLVENT MIXTURES/BLENDS CONTAINING, BEFORE USE, ONE OR MORE OF THE ABOVE NONHALOGENATED SOLVENTS, AND A TOTAL OF TEN PERCENT OR MORE (BY VOLUME) OF ONE OR MORE OF THOSE SOLVENTS LISTED IN F001, F002, F004, AND F005; AND STILL

BOTTOMS FROM THE RECOVERY OF THESE SPENT SOLVENTS AND SPENT SOLVENT

MIXTURES.

Direction Distance Elevation

Site Database(s) EPA ID Number

NOVEON HILTON DAVIS INC (Continued)

1000416745

EDR ID Number

. Waste code: U031

. Waste name: 1-BUTANOL (I) (OR) N-BUTYL ALCOHOL (I)

. Waste code: U112

. Waste name: ACETIC ACID, ETHYL ESTER (I) (OR) ETHYL ACETATE (I)

Waste code: U154

. Waste name: METHANOL (I) (OR) METHYL ALCOHOL (I)

Date form received by agency: 05/13/2011

Site name: EMERALD MATERIALS HILTON DAVIS

Classification: Large Quantity Generator

Waste code: D001

Waste name: IGNITABLE WASTE

Waste code: D038
Waste name: PYRIDINE

. Waste code: F003

. Waste name: THE FOLLOWING SPENT NONHALOGENATED SOLVENTS: XYLENE, ACETONE, ETHYL

ACETATE, ETHYL BENZENE, ETHYL ETHER, METHYL ISOBUTYL KETONE, N-BUTYL

ALCOHOL, CYCLOHEXANONE, AND METHANOL; ALL SPENT SOLVENT
MIXTURES/BLENDS CONTAINING, BEFORE USE, ONLY THE ABOVE SPENT
NONHALOGENATED SOLVENTS; AND ALL SPENT SOLVENT MIXTURES/BLENDS
CONTAINING, BEFORE USE, ONE OR MORE OF THE ABOVE NONHALOGENATED
SOLVENTS, AND A TOTAL OF TEN PERCENT OR MORE (BY VOLUME) OF ONE OR
MORE OF THOSE SOLVENTS LISTED IN F001, F002, F004, AND F005; AND STILL
BOTTOMS FROM THE RECOVERY OF THESE SPENT SOLVENTS AND SPENT SOLVENT

MIXTURES.

. Waste code: U190

Waste name: 1,3-ISOBENZOFURANDIONE (OR) PHTHALIC ANHYDRIDE

Date form received by agency: 02/24/2010

Site name: EMERALD MATERIALS HILTON DAVIS

Classification: Large Quantity Generator

Waste code: D001

. Waste name: IGNITABLE WASTE

Waste code: D002

Waste name: CORROSIVE WASTE

Waste code: D038
Waste name: PYRIDINE

Waste code: F003

. Waste name: THE FOLLOWING SPENT NONHALOGENATED SOLVENTS: XYLENE, ACETONE, ETHYL

ACETATE, ETHYL BENZENE, ETHYL ETHER, METHYL ISOBUTYL KETONE, N-BUTYL

ACCITATE, ETHTL BENZENE, ETHTL ETHER, METHTL ISOBOTTE RETONE, N-BOTTL ALCOHOL, CYCLOHEXANONE, AND METHANOL; ALL SPENT SOLVENT MIXTURES/BLENDS CONTAINING, BEFORE USE, ONLY THE ABOVE SPENT NONHALOGENATED SOLVENTS; AND ALL SPENT SOLVENT MIXTURES/BLENDS CONTAINING, BEFORE USE, ONE OR MORE OF THE ABOVE NONHALOGENATED SOLVENTS, AND A TOTAL OF TEN PERCENT OR MORE (BY VOLUME) OF ONE OR MORE OF THOSE SOLVENTS LISTED IN F001, F002, F004, AND F005; AND STILL

BOTTOMS FROM THE RECOVERY OF THESE SPENT SOLVENTS AND SPENT SOLVENT

Map ID MAP FINDINGS
Direction

Distance Elevation

Site Database(s) EPA ID Number

NOVEON HILTON DAVIS INC (Continued)

1000416745

EDR ID Number

MIXTURES.

Date form received by agency: 02/21/2009

Site name: EMERALD MATERIALS HILTON DAVIS

Classification: Large Quantity Generator

Date form received by agency: 02/19/2008

Site name: EMERALD MATERIALS HILTON DAVIS

Classification: Large Quantity Generator

Date form received by agency: 02/12/2007

Site name: EMERALD MATERIALS HILTON DAVIS

Classification: Large Quantity Generator

Date form received by agency: 08/24/2006

Site name: EMERALD HILTON DAVIS LLC Classification: Large Quantity Generator

. Waste code: D001

. Waste name: IGNITABLE WASTE

. Waste code: D002

. Waste name: CORROSIVE WASTE

. Waste code: D005 . Waste name: BARIUM

Waste code: D007
Waste name: CHROMIUM

. Waste code: D008 . Waste name: LEAD

Waste code: D035

Waste name: METHYL ETHYL KETONE

Waste code: F003

Waste name: THE FOLLOWING SPENT NONHALOGENATED SOLVENTS: XYLENE, ACETONE, ETHYL

ACETATE, ETHYL BENZENE, ETHYL ETHER, METHYL ISOBUTYL KETONE, N-BUTYL $\,$

ALCOHOL, CYCLOHEXANONE, AND METHANOL; ALL SPENT SOLVENT MIXTURES/BLENDS CONTAINING, BEFORE USE, ONLY THE ABOVE SPENT NONHALOGENATED SOLVENTS; AND ALL SPENT SOLVENT MIXTURES/BLENDS CONTAINING, BEFORE USE, ONE OR MORE OF THE ABOVE NONHALOGENATED SOLVENTS, AND A TOTAL OF TEN PERCENT OR MORE (BY VOLUME) OF ONE OR MORE OF THOSE SOLVENTS LISTED IN F001, F002, F004, AND F005; AND STILL

BOTTOMS FROM THE RECOVERY OF THESE SPENT SOLVENTS AND SPENT SOLVENT MIXTURES.

Waste code: U108

. Waste name: 1,4-DIETHYLENEOXIDE (OR) 1,4-DIOXANE

Waste code: U159

. Waste name: 2-BUTANONE (I,T) (OR) METHYL ETHYL KETONE (MEK) (I,T)

. Waste code: U190

. Waste name: 1,3-ISOBENZOFURANDIONE (OR) PHTHALIC ANHYDRIDE

Map ID MAP FINDINGS
Direction

Distance Elevation Site

on Site Database(s) EPA ID Number

NOVEON HILTON DAVIS INC (Continued)

1000416745

EDR ID Number

Date form received by agency: 06/02/2006

Site name: EMERALD PERFORMANCE MATERIALS LLC

Classification: Large Quantity Generator

Waste code: D001

. Waste name: IGNITABLE WASTE

Waste code: D002

. Waste name: CORROSIVE WASTE

. Waste code: D005
. Waste name: BARIUM

. Waste code: D007 . Waste name: CHROMIUM

Waste code: D008
Waste name: LEAD

Waste code: D035

. Waste name: METHYL ETHYL KETONE

Waste code: F003

Waste name: THE FOLLOWING SPENT NONHALOGENATED SOLVENTS: XYLENE, ACETONE, ETHYL

ACETATE, ETHYL BENZENE, ETHYL ETHER, METHYL ISOBUTYL KETONE, N-BUTYL

ALCOHOL, CYCLOHEXANONE, AND METHANOL; ALL SPENT SOLVENT MIXTURES/BLENDS CONTAINING, BEFORE USE, ONLY THE ABOVE SPENT NONHALOGENATED SOLVENTS; AND ALL SPENT SOLVENT MIXTURES/BLENDS CONTAINING, BEFORE USE, ONE OR MORE OF THE ABOVE NONHALOGENATED SOLVENTS, AND A TOTAL OF TEN PERCENT OR MORE (BY VOLUME) OF ONE OR MORE OF THOSE SOLVENTS LISTED IN F001, F002, F004, AND F005; AND STILL BOTTOMS FROM THE RECOVERY OF THESE SPENT SOLVENTS AND SPENT SOLVENT

MIXTURES.

. Waste code: U107

. Waste name: 1,2-BENZENEDICARBOXYLIC ACID, DIOCTYL ESTER (OR) DI-N-OCTYL PHTHALATE

Waste code: U122

. Waste name: FORMALDEHYDE

. Waste code: U190

. Waste name: 1,3-ISOBENZOFURANDIONE (OR) PHTHALIC ANHYDRIDE

Date form received by agency: 02/13/2006

Site name: NOVEON HILTON DAVIS
Classification: Large Quantity Generator

Date form received by agency: 09/15/2005

Site name: NOVEON HILTON DAVIS INC Classification: Large Quantity Generator

. Waste code: D001

. Waste name: IGNITABLE WASTE

. Waste code: D005 . Waste name: BARIUM

Direction Distance Elevation

vation Site Database(s) EPA ID Number

NOVEON HILTON DAVIS INC (Continued)

EDR ID Number

1000416745

. Waste code: D007
. Waste name: CHROMIUM

. Waste code: D008 . Waste name: LEAD

Waste code: D035

. Waste name: METHYL ETHYL KETONE

. Waste code: U108

. Waste name: 1,4-DIETHYLENEOXIDE (OR) 1,4-DIOXANE

Waste code: U159

. Waste name: 2-BUTANONE (I,T) (OR) METHYL ETHYL KETONE (MEK) (I,T)

Waste code: U190

. Waste name: 1,3-ISOBENZOFURANDIONE (OR) PHTHALIC ANHYDRIDE

Date form received by agency: 02/22/2005

Site name: NOVEON HILTON DAVIS
Classification: Large Quantity Generator

Date form received by agency: 02/19/2004

Site name: NOVEON HILTON DAVIS INC Classification: Large Quantity Generator

Date form received by agency: 02/21/2003

Site name: NOVEON HILTON DAVIS INC Classification: Large Quantity Generator

Date form received by agency: 05/30/2002

Site name: NOVEON HILTON DAVIS INC Classification: Large Quantity Generator

Date form received by agency: 06/18/2001

Site name: NOVEON HILTON DAVIS INC Classification: Large Quantity Generator

. Waste code: D001

Waste name: IGNITABLE WASTE

Waste code: D002

Waste name: CORROSIVE WASTE

Waste code: D003

Waste name: REACTIVE WASTE

. Waste code: D005 . Waste name: BARIUM

. Waste code: D006 . Waste name: CADMIUM

. Waste code: D007
. Waste name: CHROMIUM

. Waste name: CHROMIUM

. Waste code: D008

Direction Distance

Elevation Site Database(s) EPA ID Number

NOVEON HILTON DAVIS INC (Continued)

1000416745

EDR ID Number

. Waste name: LEAD

Waste code: F002

. Waste name: THE FOLLOWING SPENT HALOGENATED SOLVENTS: TETRACHLOROETHYLENE,

METHYLENE CHLORIDE, TRICHLOROETHYLENE, 1,1,1-TRICHLOROETHANE,

CHLOROBENZENE, 1,1,2-TRICHLORO-1,2,2-TRIFLUOROETHANE,

ORTHO-DICHLOROBENZENE, TRICHLOROFLUOROMETHANE, AND 1,1,2,

TRICHLOROETHANE; ALL SPENT SOLVENT MIXTURES/BLENDS CONTAINING, BEFORE USE, A TOTAL OF TEN PERCENT OR MORE (BY VOLUME) OF ONE OR MORE OF THE ABOVE HALOGENATED SOLVENTS OR THOSE SOLVENTS LISTED IN F001, F004, AND F005; AND STILL BOTTOMS FROM THE RECOVERY OF THESE SPENT SOLVENTS AND

SPENT SOLVENT MIXTURES.

Waste code: F003

Waste name: THE FOLLOWING SPENT NONHALOGENATED SOLVENTS: XYLENE, ACETONE, ETHYL

ACETATE, ETHYL BENZENE, ETHYL ETHER, METHYL ISOBUTYL KETONE, N-BUTYL

ALCOHOL, CYCLOHEXANONE, AND METHANOL; ALL SPENT SOLVENT MIXTURES/BLENDS CONTAINING, BEFORE USE, ONLY THE ABOVE SPENT NONHALOGENATED SOLVENTS; AND ALL SPENT SOLVENT MIXTURES/BLENDS CONTAINING, BEFORE USE, ONE OR MORE OF THE ABOVE NONHALOGENATED SOLVENTS, AND A TOTAL OF TEN PERCENT OR MORE (BY VOLUME) OF ONE OR MORE OF THOSE SOLVENTS LISTED IN F001, F002, F004, AND F005; AND STILL BOTTOMS FROM THE RECOVERY OF THESE SPENT SOLVENTS AND SPENT SOLVENT

MIXTURES.

Waste code: F005

. Waste name: THE FOLLOWING SPENT NONHALOGENATED SOLVENTS: TOLUENE, METHYL ETHYL

KETONE, CARBON DISULFIDE, ISOBUTANOL, PYRIDINE, BENZENE,

2-ETHOXYETHANOL, AND 2-NITROPROPANE; ALL SPENT SOLVENT MIXTURES/BLENDS CONTAINING, BEFORE USE, A TOTAL OF TEN PERCENT OR MORE (BY VOLUME) OF ONE OR MORE OF THE ABOVE NONHALOGENATED SOLVENTS OR THOSE SOLVENTS LISTED IN F001. F002. OR F004: AND STILL BOTTOMS FROM THE RECOVERY OF

THESE SPENT SOLVENTS AND SPENT SOLVENT MIXTURES.

Date form received by agency: 02/29/2000

Site name: BFGOODRICH HILTON DAVIS INC

Classification: Large Quantity Generator

Date form received by agency: 05/12/1998

Site name: NOVEON HILTON DAVIS INC Classification: Large Quantity Generator

Date form received by agency: 03/01/1998

Site name: BF GOODRICH HILTON DAVIS INC

Classification: Large Quantity Generator

Date form received by agency: 03/01/1996
Site name: HILTON DAVIS CO
Classification: Large Quantity Generator

Date form received by agency: 02/28/1994
Site name: HILTON DAVIS CO
Classification: Large Quantity Generator

Date form received by agency: 03/02/1992

Site name: HILTON DAVIS CO
Classification: Large Quantity Generator

Map ID MAP FINDINGS
Direction

Distance Elevation Site

tion Site Database(s) EPA ID Number

NOVEON HILTON DAVIS INC (Continued)

1000416745

EDR ID Number

Date form received by agency: 08/21/1991

Site name: NOVEON HILTON DAVIS INC Classification: Large Quantity Generator

Date form received by agency: 03/01/1990

Site name: HILTON DAVIS CO
Classification: Large Quantity Generator

Date form received by agency: 11/25/1987

Site name: NOVEON HILTON DAVIS INC Classification: Large Quantity Generator

Date form received by agency: 11/19/1980

Site name: NOVEON HILTON DAVIS INC Classification: Not a generator, verified

. Waste code: D001

. Waste name: IGNITABLE WASTE

. Waste code: D002

Waste name: CORROSIVE WASTE

Waste code: D003

. Waste name: REACTIVE WASTE

. Waste code: D007
. Waste name: CHROMIUM

. Waste code: D008 . Waste name: LEAD

Waste code: F002

Waste name: THE FOLLOWING SPENT HALOGENATED SOLVENTS: TETRACHLOROETHYLENE,

METHYLENE CHLORIDE, TRICHLOROETHYLENE, 1,1,1-TRICHLOROETHANE,

 $CHLOROBENZENE,\,1,1,2\text{-}TRICHLORO\text{-}1,2,2\text{-}TRIFLUOROETHANE},$

ORTHO-DICHLOROBENZENE, TRICHLOROFLUOROMETHANE, AND 1,1,2,

TRICHLOROETHANE; ALL SPENT SOLVENT MIXTURES/BLENDS CONTAINING, BEFORE USE, A TOTAL OF TEN PERCENT OR MORE (BY VOLUME) OF ONE OR MORE OF THE ABOVE HALOGENATED SOLVENTS OR THOSE SOLVENTS LISTED IN F001, F004, AND F005; AND STILL BOTTOMS FROM THE RECOVERY OF THESE SPENT SOLVENTS AND

SPENT SOLVENT MIXTURES.

. Waste code: F003

Waste name: THE FOLLOWING SPENT NONHALOGENATED SOLVENTS: XYLENE, ACETONE, ETHYL ACETATE, ETHYL BENZENE, ETHYL ETHER, METHYL ISOBUTYL KETONE, N-BUTYL

ALCOHOL, CYCLOHEXANONE, AND METHANOL; ALL SPENT SOLVENT MIXTURES/BLENDS CONTAINING, BEFORE USE, ONLY THE ABOVE SPENT NONHALOGENATED SOLVENTS; AND ALL SPENT SOLVENT MIXTURES/BLENDS CONTAINING, BEFORE USE, ONE OR MORE OF THE ABOVE NONHALOGENATED SOLVENTS, AND A TOTAL OF TEN PERCENT OR MORE (BY VOLUME) OF ONE OR MORE OF THOSE SOLVENTS LISTED IN F001, F002, F004, AND F005; AND STILL BOTTOMS FROM THE RECOVERY OF THESE SPENT SOLVENTS AND SPENT SOLVENT

MIXTURES.

. Waste code: F005

. Waste name: THE FOLLOWING SPENT NONHALOGENATED SOLVENTS: TOLUENE, METHYL ETHYL

KETONE, CARBON DISULFIDE, ISOBUTANOL, PYRIDINE, BENZENE,

Direction Distance Elevation

Elevation Site Database(s) EPA ID Number

NOVEON HILTON DAVIS INC (Continued)

1000416745

EDR ID Number

2-ETHOXYETHANOL, AND 2-NITROPROPANE; ALL SPENT SOLVENT MIXTURES/BLENDS CONTAINING, BEFORE USE, A TOTAL OF TEN PERCENT OR MORE (BY VOLUME) OF ONE OR MORE OF THE ABOVE NONHALOGENATED SOLVENTS OR THOSE SOLVENTS LISTED IN F001, F002, OR F004; AND STILL BOTTOMS FROM THE RECOVERY OF THESE SPENT SOLVENTS AND SPENT SOLVENT MIXTURES.

. Waste code: P028

. Waste name: BENZENE, (CHLOROMETHYL)- (OR) BENZYL CHLORIDE

Biennial Reports:

Last Biennial Reporting Year: 2013

Annual Waste Handled:

Waste code: D001

Waste name: IGNITABLE HAZARDOUS WASTES ARE THOSE WASTES WHICH HAVE A FLASHPOINT OF

LESS THAN 140 DEGREES FAHRENHEIT AS DETERMINED BY A PENSKY-MARTENS CLOSED CUP FLASH POINT TESTER. ANOTHER METHOD OF DETERMINING THE FLASH POINT OF A WASTE IS TO REVIEW THE MATERIAL SAFETY DATA SHEET, WHICH CAN BE OBTAINED FROM THE MANUFACTURER OR DISTRIBUTOR OF THE MATERIAL. LACQUER THINNER IS AN EXAMPLE OF A COMMONLY USED SOLVENT

WHICH WOULD BE CONSIDERED AS IGNITABLE HAZARDOUS WASTE.

Amount (Lbs): 37290

Waste code: D002

Waste name: A WASTE WHICH HAS A PH OF LESS THAN 2 OR GREATER THAN 12.5 IS

CONSIDERED TO BE A CORROSIVE HAZARDOUS WASTE. SODIUM HYDROXIDE, A CAUSTIC SOLUTION WITH A HIGH PH, IS OFTEN USED BY INDUSTRIES TO CLEAN OR DEGREASE PARTS. HYDROCHLORIC ACID, A SOLUTION WITH A LOW PH, IS USED BY MANY INDUSTRIES TO CLEAN METAL PARTS PRIOR TO PAINTING. WHEN THESE CAUSTIC OR ACID SOLUTIONS BECOME CONTAMINATED AND MUST BE

DISPOSED, THE WASTE WOULD BE A CORROSIVE HAZARDOUS WASTE.

Amount (Lbs): 1510

Waste code: F003

Waste name: THE FOLLOWING SPENT NON-HALOGENATED SOLVENTS: XYLENE, ACETONE, ETHYL

ACETATE, ETHYL BENZENE, ETHYL ETHER, METHYL ISOBUTYL KETONE, N-BUTYL

ALCOHOL, CYCLOHEXANONE, AND METHANOL; ALL SPENT SOLVENT MIXTURES/BLENDS CONTAINING, BEFORE USE, ONLY THE ABOVE SPENT NON-HALOGENATED SOLVENTS; AND ALL SPENT SOLVENT MIXTURES/BLENDS CONTAINING, BEFORE USE, ONE OR MORE OF THE ABOVE NON-HALOGENATED SOLVENTS, AND, A TOTAL OF TEN PERCENT OR MORE (BY VOLUME) OF ONE OR MORE OF THOSE SOLVENTS LISTED IN F001, F002, F004, AND F005, AND STILL BOTTOMS FROM THE RECOVERY OF THESE SPENT SOLVENTS AND SPENT SOLVENT

MIXTURES.

Amount (Lbs): 13550

Waste code: F005

Waste name: THE FOLLOWING SPENT NON-HALOGENATED SOLVENTS: TOLUENE, METHYL ETHYL

KETONE, CARBON DISULFIDE, ISOBUTANOL, PYRIDINE, BENZENE,

2-ETHOXYETHANOL, AND 2-NITROPROPANE; ALL SPENT SOLVENT MIXTURES/BLENDS CONTAINING, BEFORE USE, A TOTAL OF TEN PERCENT OR MORE (BY VOLUME) OF ONE OR MORE OF THE ABOVE NON-HALOGENATED SOLVENTS OR THOSE SOLVENTS LISTED IN F001, F002, OR F004; AND STILL BOTTOMS FROM THE RECOVERY OF

THESE SPENT SOLVENTS AND SPENT SOLVENT MIXTURES.

Amount (Lbs): 13550

Waste code: U031

Direction Distance Elevation

evation Site Database(s) EPA ID Number

NOVEON HILTON DAVIS INC (Continued)

1000416745

EDR ID Number

Waste name: 1-BUTANOL (I)

Amount (Lbs): 13550

Waste code: U112

Waste name: ACETIC ACID ETHYL ESTER (I)

Amount (Lbs): 13550

Waste code: U154

Waste name: METHANOL (I)

Amount (Lbs): 13550

Corrective Action Summary:

Event date: 05/21/1986 Event: RFA Completed

Event date: 05/21/1986

Event: RFA Determination Of Need For An RFI, RFI is Necessary;

Event date: 10/28/1986

Event: RFI Imposition, Focused data collection required for stabilization

evaluation.

Event date: 09/15/1988

Event: RFI Workplan Approved

Event date: 09/22/1988

Event: RFI Supplemental Implementation Begun

Event date: 04/18/1990

Event: RFI Report Received

Event date: 09/27/1991

Event: CA Prioritization, Facility or area was assigned a medium corrective

action priority.

Event date: 06/08/2001 Event: RFI Approved

Event date: 11/01/2005

Event: CMS Report Received

Event date: 11/22/2006

Event: CMS Report Received

Event date: 03/20/2008

Event: CMS Supplemental Information Requested By Agency

Event date: 07/08/2008 Event: CMS Approved

Event date: 09/30/2008

Event: Current Human Exposures under Control, Yes, Current Human Exposures

Under Control has been verified. Based on a review of information contained in the EI determination, current human exposures are expected to be under control at the facility under current and reasonably expected conditions. This determination will be

Direction Distance

EDR ID Number Elevation Site **EPA ID Number** Database(s)

NOVEON HILTON DAVIS INC (Continued)

1000416745

re-evaluated when the Agency/State becomes aware of significant

changes at the facility.

Event date: 09/23/2011

Event: CMI Workplan Approved

Event date: 09/28/2011

Event: Igration of Contaminated Groundwater under Control, Yes, Migration of

Contaminated Groundwater Under Control has been verified. Based on a review of information contained in the EI determination, it has been determined that migration of contaminated groundwater is under control at the facility. Specifically, this determination indicates that the migration of contaminated groundwater is under control, and that monitoring will be conducted to confirm that contaminated groundwater remains within the existing area of contaminated groundwater. This determination will be re-evaluated when the Agency becomes aware of

significant changes at the facility.

Event date: 06/25/2013 Event: CA772PR

Event date: 03/18/2014 CA550RC Event:

Facility Has Received Notices of Violations: Regulation violated: Not reported

Area of violation: Formal Enforcement Agreement or Order

Date violation determined: 09/30/2013 Date achieved compliance: 04/06/2015 Violation lead agency: State

WRITTEN INFORMAL Enforcement action:

Enforcement action date: 10/03/2013 Enf. disposition status: Not reported Enf. disp. status date: Not reported Enforcement lead agency: State Proposed penalty amount: Not reported Final penalty amount: Not reported Paid penalty amount: Not reported

Regulation violated: Not reported

Area of violation: Formal Enforcement Agreement or Order

Date violation determined: 05/21/2012 Date achieved compliance: 04/06/2015 Violation lead agency: State

Enforcement action: WRITTEN INFORMAL

Enforcement action date: 05/21/2012 Enf. disposition status: Not reported Enf. disp. status date: Not reported State Enforcement lead agency: Proposed penalty amount: Not reported Final penalty amount: Not reported Paid penalty amount: Not reported

Regulation violated: Not reported

Area of violation: Formal Enforcement Agreement or Order

Date violation determined: 05/21/2012 Date achieved compliance: 07/16/2012

Direction Distance

Elevation Site Database(s) EPA ID Number

NOVEON HILTON DAVIS INC (Continued)

1000416745

EDR ID Number

Violation lead agency: State

Enforcement action: WRITTEN INFORMAL

Enforcement action date: 05/21/2012
Enf. disposition status: Not reported
Enf. disp. status date: Not reported
Enforcement lead agency: State
Proposed penalty amount: Not reported
Final penalty amount: Not reported
Paid penalty amount: Not reported

Regulation violated: Not reported

Area of violation: TSD IS-Container Use and Management

Date violation determined: 05/09/2011
Date achieved compliance: 05/13/2011
Violation lead agency: State

Enforcement action: WRITTEN INFORMAL

Enforcement action date: 06/07/2011
Enf. disposition status: Not reported
Enf. disp. status date: Not reported
Enforcement lead agency: State

Proposed penalty amount: Not reported Final penalty amount: Not reported Paid penalty amount: Not reported

Regulation violated: Not reported

Area of violation: Generators - Pre-transport

Date violation determined: 05/09/2011
Date achieved compliance: 07/01/2011
Violation lead agency: State

Enforcement action: WRITTEN INFORMAL

Enforcement action date: 06/07/2011
Enf. disposition status: Not reported
Enf. disp. status date: Not reported
Enforcement lead agency: State
Proposed penalty amount: Not reported
Paid penalty amount: Not reported
Not reported

Regulation violated: Not reported

Area of violation: Generators - Pre-transport

Date violation determined: 05/09/2011
Date achieved compliance: 05/09/2011
Violation lead agency: State

Enforcement action: WRITTEN INFORMAL

Enforcement action date: 06/07/2011
Enf. disposition status: Not reported
Enf. disp. status date: Not reported
Enforcement lead agency: State
Proposed penalty amount: Not reported
Final penalty amount: Not reported
Paid penalty amount: Not reported

Regulation violated: Not reported

Area of violation: TSD IS-Financial Requirements

Date violation determined: 11/09/2006
Date achieved compliance: 04/30/2009
Violation lead agency: State

Direction Distance

Elevation Site Database(s) **EPA ID Number**

NOVEON HILTON DAVIS INC (Continued)

1000416745

Enforcement action: WRITTEN INFORMAL 11/21/2008 Enforcement action date: Enf. disposition status: Not reported Not reported Enf. disp. status date: Enforcement lead agency: State Proposed penalty amount: Not reported

Final penalty amount: Not reported Paid penalty amount: Not reported

Regulation violated: Not reported

Area of violation: TSD IS-Financial Requirements

Date violation determined: 11/09/2006 Date achieved compliance: 04/30/2009 Violation lead agency: State

Enforcement action: WRITTEN INFORMAL

Enforcement action date: 11/09/2006 Enf. disposition status: Not reported Enf. disp. status date: Not reported Enforcement lead agency: State Proposed penalty amount: Not reported Not reported Final penalty amount: Paid penalty amount: Not reported

Regulation violated: SR - 3745-65-33

Area of violation: Generators - Pre-transport

Date violation determined: 09/08/2004 Date achieved compliance: 10/21/2004 Violation lead agency: State

WRITTEN INFORMAL Enforcement action:

Enforcement action date: 09/22/2004 Enf. disposition status: Not reported Enf. disp. status date: Not reported Enforcement lead agency: State Proposed penalty amount: Not reported Final penalty amount: Not reported Paid penalty amount: Not reported

Regulation violated: SR - 3745-65-73(B)(6)

Area of violation: TSD - Manifest/Records/Reporting

Date violation determined: 03/25/1999 08/26/1999 Date achieved compliance: Violation lead agency: State

WRITTEN INFORMAL Enforcement action:

Enforcement action date: 06/11/1999 Enf. disposition status: Not reported Enf. disp. status date: Not reported Enforcement lead agency: State

Proposed penalty amount: Not reported Final penalty amount: Not reported Paid penalty amount: Not reported

Regulation violated: SR - 3745-65-94(B)(2)

Area of violation: TSD IS-Ground-Water Monitoring

Date violation determined: 03/13/1996 Date achieved compliance: 10/01/1996 Violation lead agency: State

Enforcement action: WRITTEN INFORMAL **EDR ID Number**

Direction Distance

Elevation Site Database(s) EPA ID Number

NOVEON HILTON DAVIS INC (Continued)

1000416745

EDR ID Number

Enforcement action date: 05/30/1996
Enf. disposition status: Not reported
Enf. disp. status date: Not reported
Enforcement lead agency: State
Proposed penalty amount: Not reported
Final penalty amount: Not reported
Paid penalty amount: Not reported

Regulation violated: SR - 3745-66-42/3745-66-44
Area of violation: TSD - Financial Requirements

Date violation determined: 06/19/1995
Date achieved compliance: 09/20/1996
Violation lead agency: State

Enforcement action: WRITTEN INFORMAL

Enforcement action date: 06/28/1995
Enf. disposition status: Not reported
Enf. disp. status date: Not reported
Enforcement lead agency: State
Proposed penalty amount: Not reported
Paid penalty amount: Not reported
Not reported

Regulation violated: SR - 3745-66-42/3745-66-44
Area of violation: TSD - Financial Requirements

Date violation determined: 06/19/1995
Date achieved compliance: 09/20/1996
Violation lead agency: State

Enforcement action: WRITTEN INFORMAL

Enforcement action date: 10/23/1995
Enf. disposition status: Not reported
Enf. disp. status date: Not reported
Enforcement lead agency: State
Proposed penalty amount: Not reported
Final penalty amount: Not reported

Regulation violated: SR - 3745-66-44

Area of violation: TSD - Financial Requirements

Not reported

Date violation determined: 06/28/1994
Date achieved compliance: 07/14/1994
Violation lead agency: State

Paid penalty amount:

Enforcement action: WRITTEN INFORMAL

Enforcement action date: 07/11/1994
Enf. disposition status: Not reported
Enf. disp. status date: Not reported
Enforcement lead agency: State

Proposed penalty amount: Not reported Final penalty amount: Not reported Paid penalty amount: Not reported Not reported

Regulation violated: SR - 3745-65-31

Area of violation: Generators - Pre-transport

Date violation determined: 01/28/1994
Date achieved compliance: 10/21/1994
Violation lead agency: State

Enforcement action: WRITTEN INFORMAL

Enforcement action date: 01/31/1994

Direction Distance

Elevation Site Database(s) **EPA ID Number**

NOVEON HILTON DAVIS INC (Continued)

1000416745

EDR ID Number

Enf. disposition status: Not reported Enf. disp. status date: Not reported Enforcement lead agency: State Proposed penalty amount: Not reported Final penalty amount: Not reported Paid penalty amount: Not reported

Regulation violated: SR - 3745-65-33

Area of violation: Generators - Pre-transport

Date violation determined: 01/28/1994 Date achieved compliance: 10/21/1994 Violation lead agency: State

WRITTEN INFORMAL Enforcement action:

Enforcement action date: 01/31/1994 Enf. disposition status: Not reported Enf. disp. status date: Not reported Enforcement lead agency: State Proposed penalty amount: Not reported Final penalty amount: Not reported Paid penalty amount: Not reported

Regulation violated: FR - 40 CFR 266.103

Specific - Boilers and Industrial Furnaces Area of violation:

Date violation determined: 03/24/1993 Date achieved compliance: 03/28/1997 **EPA** Violation lead agency:

Enforcement action: FINAL 3008(A) COMPLIANCE ORDER

Enforcement action date: 03/28/1997 Enf. disposition status: Not reported Enf. disp. status date: Not reported Enforcement lead agency: **EPA** Proposed penalty amount: Not reported Final penalty amount: 64500 64500

FR - 40 CFR 266.100 Regulation violated:

Area of violation: Specific - Boilers and Industrial Furnaces

Date violation determined: 03/24/1993 Date achieved compliance: 03/28/1997 Violation lead agency: **EPA**

Paid penalty amount:

INITIAL 3008(A) COMPLIANCE Enforcement action:

Enforcement action date: 06/24/1994 Enf. disposition status: Not reported Enf. disp. status date: Not reported Enforcement lead agency: **EPA** Proposed penalty amount: 1623278 Final penalty amount: Not reported Paid penalty amount: Not reported

Regulation violated: FR - 40 CFR 266.100

Area of violation: Specific - Boilers and Industrial Furnaces

Date violation determined: 03/24/1993 Date achieved compliance: 03/28/1997 Violation lead agency: **EPA**

Enforcement action: FINAL 3008(A) COMPLIANCE ORDER

03/28/1997 Enforcement action date: Enf. disposition status: Not reported

Direction Distance

Elevation Site Database(s) EPA ID Number

NOVEON HILTON DAVIS INC (Continued)

1000416745

EDR ID Number

Enf. disp. status date: Not reported Enforcement lead agency: EPA Proposed penalty amount: Not reported Final penalty amount: 64500 Paid penalty amount: 64500

Regulation violated: FR - 40 CFR 266.103

Area of violation: Specific - Boilers and Industrial Furnaces

Date violation determined: 03/24/1993
Date achieved compliance: 03/28/1997
Violation lead agency: EPA

Enforcement action: INITIAL 3008(A) COMPLIANCE

Enforcement action date: 06/24/1994
Enf. disposition status: Not reported
Enf. disp. status date: Not reported
Enforcement lead agency: EPA
Proposed penalty amount: 1623278
Final penalty amount: Not reported
Paid penalty amount: Not reported

Regulation violated: SR - 3745-66-42

Area of violation: TSD - Financial Requirements

Date violation determined: 03/19/1993
Date achieved compliance: 09/17/1993
Violation lead agency: State

Enforcement action: WRITTEN INFORMAL

Enforcement action date: 03/24/1993
Enf. disposition status: Not reported
Enf. disp. status date: Not reported
Enforcement lead agency: State
Proposed penalty amount: Not reported
Final penalty amount: Not reported
Paid penalty amount: Not reported

Regulation violated: SR - 3745-66-44

Area of violation: TSD - Financial Requirements

Date violation determined: 03/19/1993
Date achieved compliance: 06/28/1995
Violation lead agency: State

Enforcement action: WRITTEN INFORMAL

Enforcement action date: 03/24/1993
Enf. disposition status: Not reported
Enf. disp. status date: Not reported
Enforcement lead agency: State
Proposed penalty amount: Not reported

Final penalty amount: Not reported Not reported Paid penalty amount: Not reported Not reported Not reported

Regulation violated: SR - 3745-66-43/3745-66-45
Area of violation: TSD - Financial Requirements

Date violation determined: 03/19/1993
Date achieved compliance: 09/17/1993
Violation lead agency: State

Enforcement action: WRITTEN INFORMAL

Enforcement action date: 03/24/1993
Enf. disposition status: Not reported
Enf. disp. status date: Not reported

Direction Distance

Elevation Site Database(s) EPA ID Number

NOVEON HILTON DAVIS INC (Continued)

1000416745

EDR ID Number

Enforcement lead agency: State
Proposed penalty amount: Not reported
Final penalty amount: Not reported
Paid penalty amount: Not reported

Regulation violated: SR - 3745-66-47

Area of violation: TSD - Financial Requirements

Date violation determined: 03/19/1993
Date achieved compliance: 09/17/1993
Violation lead agency: State

Enforcement action: WRITTEN INFORMAL

Enforcement action date: 03/24/1993
Enf. disposition status: Not reported
Enf. disp. status date: Not reported
Enforcement lead agency: State
Proposed penalty amount: Not reported
Paid penalty amount: Not reported
Not reported
Not reported

Regulation violated: SR - 3745-66-44

Area of violation: TSD - Financial Requirements

Date violation determined: 03/19/1993
Date achieved compliance: 06/28/1995
Violation lead agency: State

Enforcement action: WRITTEN INFORMAL

Enforcement action date: 07/11/1994
Enf. disposition status: Not reported
Enf. disp. status date: Not reported
Enforcement lead agency: State
Proposed penalty amount: Not reported
Final penalty amount: Not reported
Paid penalty amount: Not reported

Regulation violated: SR - 3745-66-44

Area of violation: TSD - Financial Requirements

Date violation determined: 03/19/1993
Date achieved compliance: 06/28/1995
Violation lead agency: State

Enforcement action: WRITTEN INFORMAL

Enforcement action date: 09/17/1993
Enf. disposition status: Not reported
Enf. disp. status date: Not reported
Enforcement lead agency: State
Proposed penalty amount: Not reported
Final penalty amount: Not reported
Paid penalty amount: Not reported

Regulation violated: SR - 3745-66-43/3745-66-45 Area of violation: TSD - Financial Requirements

Date violation determined: 04/24/1992
Date achieved compliance: 03/24/1993
Violation lead agency: State

Enforcement action: WRITTEN INFORMAL

Enforcement action date: 04/30/1992
Enf. disposition status: Not reported
Enf. disp. status date: Not reported
Enforcement lead agency: State

Direction Distance Elevation

evation Site Database(s) EPA ID Number

NOVEON HILTON DAVIS INC (Continued)

1000416745

EDR ID Number

Proposed penalty amount: Not reported Final penalty amount: Not reported Paid penalty amount: Not reported

Regulation violated: SR - 3745-66-74

Area of violation: Generators - Pre-transport

Date violation determined: 12/18/1991
Date achieved compliance: 02/26/1993
Violation lead agency: State

Enforcement action: WRITTEN INFORMAL

Enforcement action date: 02/25/1992
Enf. disposition status: Not reported
Enf. disp. status date: Not reported
Enforcement lead agency: State
Proposed penalty amount: Not reported
Final penalty amount: Not reported
Paid penalty amount: Not reported

Regulation violated: SR - 3745-65-33

Area of violation: Generators - Pre-transport

Date violation determined: 12/18/1991
Date achieved compliance: 02/26/1993
Violation lead agency: State

Enforcement action: WRITTEN INFORMAL

Enforcement action date: 02/25/1992
Enf. disposition status: Not reported
Enf. disp. status date: Not reported
Enforcement lead agency: State
Proposed penalty amount: Not reported
Final penalty amount: Not reported
Paid penalty amount: Not reported

Regulation violated: SR - 3745-66-74(B)
Area of violation: Generators - Pre-transport

Date violation determined: 12/18/1991
Date achieved compliance: 02/26/1993
Violation lead agency: State

Enforcement action: WRITTEN INFORMAL

Enforcement action date: 02/25/1992
Enf. disposition status: Not reported
Enf. disp. status date: Not reported
Enforcement lead agency: State
Proposed penalty amount: Not reported
Final penalty amount: Not reported
Paid penalty amount: Not reported

Regulation violated: Not reported

Area of violation: TSD - Financial Requirements

Date violation determined: 02/08/1991
Date achieved compliance: 04/22/1991
Violation lead agency: State

Enforcement action: WRITTEN INFORMAL

Enforcement action date: 02/20/1991
Enf. disposition status: Not reported
Enf. disp. status date: Not reported
Enforcement lead agency: State
Proposed penalty amount: Not reported

Direction Distance Elevation

vation Site Database(s) EPA ID Number

NOVEON HILTON DAVIS INC (Continued)

1000416745

EDR ID Number

Final penalty amount: Not reported Paid penalty amount: Not reported

Regulation violated: Not reported

Area of violation: TSD IS-Ground-Water Monitoring

Date violation determined: 12/18/1990
Date achieved compliance: 03/26/1991
Violation lead agency: State

Enforcement action: WRITTEN INFORMAL

Enforcement action date: 04/10/1991
Enf. disposition status: Not reported
Enf. disp. status date: Not reported
Enforcement lead agency: State
Proposed penalty amount: Not reported
Paid penalty amount: Not reported
Not reported

Regulation violated: SR - 3745-52-34(A)(2)
Area of violation: TSD - General
Date violation determined: 03/16/1990

Date achieved compliance: 03/26/1991 Violation lead agency: State

Enforcement action: Not reported Enforcement action date: Not reported Enf. disposition status: Not reported Enf. disp. status date: Not reported Enforcement lead agency: Not reported Proposed penalty amount: Not reported Final penalty amount: Not reported Paid penalty amount: Not reported

Regulation violated: SR - 3745-52-34(A)(2)
Area of violation: TSD - General
Date violation determined: 03/16/1990

Date achieved compliance: 03/26/1991 Violation lead agency: State

Enforcement action: WRITTEN INFORMAL

Enforcement action date: 04/25/1990
Enf. disposition status: Not reported
Enf. disp. status date: Not reported
Enforcement lead agency: State
Proposed penalty amount: Not reported
Final penalty amount: Not reported
Paid penalty amount: Not reported

Regulation violated: SR - 3745-66-93(F)(1)

Area of violation: LDR - General Date violation determined: 03/16/1990 Date achieved compliance: 03/26/1991 Violation lead agency: State

Enforcement action:
Enforcement action date:
Enf. disposition status:
Enf. disp. status date:
Enforcement lead agency:
Proposed penalty amount:
Not reported
Not reported
Not reported
Not reported
Not reported
Not reported

Map ID MAP FINDINGS
Direction

Distance Elevation

on Site Database(s) EPA ID Number

NOVEON HILTON DAVIS INC (Continued)

Regulation violated:

1000416745

EDR ID Number

Paid penalty amount: Not reported

SR - 3745-66-95(C)

LDR - General Area of violation: Date violation determined: 03/16/1990 Date achieved compliance: 03/26/1991 Violation lead agency: State Enforcement action: Not reported Enforcement action date: Not reported Enf. disposition status: Not reported Enf. disp. status date: Not reported Enforcement lead agency: Not reported Proposed penalty amount: Not reported Final penalty amount: Not reported Paid penalty amount: Not reported

Regulation violated: SR - 3745-52-11 & 52-20

Area of violation: TSD - General Date violation determined: 03/16/1990 Date achieved compliance: 03/26/1991 Violation lead agency: State

Enforcement action: Not reported Enforcement action date: Not reported Enf. disposition status: Not reported Enf. disp. status date: Not reported Enforcement lead agency: Not reported Proposed penalty amount: Not reported Final penalty amount: Not reported Paid penalty amount: Not reported

Regulation violated: SR - 3745-52-11 & 52-20

Area of violation: TSD - General Date violation determined: 03/16/1990 Date achieved compliance: 03/26/1991 Violation lead agency: State

Enforcement action: WRITTEN INFORMAL

Enforcement action date: 04/25/1990
Enf. disposition status: Not reported
Enf. disp. status date: Not reported
Enforcement lead agency: State
Proposed penalty amount: Not reported
Final penalty amount: Not reported
Paid penalty amount: Not reported

Regulation violated: Not reported
Area of violation: TSD - General
Date violation determined: 10/06/1989
Date achieved compliance: 03/26/1991
Violation lead agency: State

Enforcement action: REFERRAL TO ATTORNEY GENERAL

Enforcement action date: 03/19/1990
Enf. disposition status: Not reported
Enf. disp. status date: Not reported
Enforcement lead agency: State
Proposed penalty amount: Not reported
Final penalty amount: Not reported
Paid penalty amount: Not reported

MAP FINDINGS Map ID

Direction Distance

EDR ID Number Elevation Site Database(s) **EPA ID Number**

NOVEON HILTON DAVIS INC (Continued)

1000416745

Regulation violated: Not reported TSD - General Area of violation: 10/06/1989 Date violation determined: 03/26/1991 Date achieved compliance: Violation lead agency: State

INITIAL CIVIL JUDICIAL ACTION FOR COMPLIANCE AND/OR MONETARY PENALTY Enforcement action:

Enforcement action date: 12/07/1990 Enf. disposition status: Not reported Not reported Enf. disp. status date: Enforcement lead agency: State 25000 Proposed penalty amount: 25000 Final penalty amount: Paid penalty amount: Not reported

Regulation violated: Not reported Area of violation: TSD - General 10/06/1989 Date violation determined: Date achieved compliance: 03/26/1991

Violation lead agency: State

WRITTEN INFORMAL Enforcement action:

Enforcement action date: 11/28/1989 Enf. disposition status: Not reported Enf. disp. status date: Not reported Enforcement lead agency: State Proposed penalty amount: Not reported Not reported Final penalty amount: Paid penalty amount: Not reported

Regulation violated: Not reported

TSD - Financial Requirements Area of violation:

08/11/1989 Date violation determined: Date achieved compliance: 11/16/1989 Violation lead agency: State

Enforcement action: WRITTEN INFORMAL

Enforcement action date: 08/15/1989 Enf. disposition status: Not reported Enf. disp. status date: Not reported Enforcement lead agency: State Proposed penalty amount: Not reported Final penalty amount: Not reported Not reported Paid penalty amount:

Regulation violated: Not reported LDR - General Area of violation: Date violation determined: 06/09/1989 Date achieved compliance: 03/26/1991 State Violation lead agency:

Enforcement action: Not reported Enforcement action date: Not reported Enf. disposition status: Not reported Enf. disp. status date: Not reported Enforcement lead agency: Not reported Proposed penalty amount: Not reported Final penalty amount: Not reported Paid penalty amount: Not reported

Regulation violated: Not reported

Direction Distance

Elevation Site Database(s) EPA ID Number

NOVEON HILTON DAVIS INC (Continued)

1000416745

EDR ID Number

Area of violation: TSD - General Date violation determined: 06/09/1989
Date achieved compliance: 03/26/1991
Violation lead agency: State

Enforcement action: INITIAL CIVIL JUDICIAL ACTION FOR COMPLIANCE AND/OR MONETARY PENALTY

Enforcement action date: 12/07/1990
Enf. disposition status: Not reported
Enf. disp. status date: Not reported
Enforcement lead agency: State
Proposed penalty amount: 25000
Final penalty amount: Not reported

Regulation violated: Not reported
Area of violation: TSD - General
Date violation determined: 06/09/1989
Date achieved compliance: 03/26/1991
Violation lead agency: State

Enforcement action: WRITTEN INFORMAL

Enforcement action date: 01/30/1990
Enf. disposition status: Not reported
Enf. disp. status date: Not reported
Enforcement lead agency: State
Proposed penalty amount: Not reported
Final penalty amount: Not reported
Paid penalty amount: Not reported

Regulation violated: Not reported
Area of violation: TSD - General
Date violation determined: 06/09/1989
Date achieved compliance: 03/26/1991
Violation lead agency: State

Enforcement action: WRITTEN INFORMAL

Enforcement action date: 06/20/1989
Enf. disposition status: Not reported
Enf. disp. status date: Not reported
Enforcement lead agency: State
Proposed penalty amount: Not reported
Final penalty amount: Not reported
Paid penalty amount: Not reported

Regulation violated: Not reported
Area of violation: TSD - General
Date violation determined: 06/09/1989
Date achieved compliance: 03/26/1991
Violation lead agency: State

Enforcement action: REFERRAL TO ATTORNEY GENERAL

Enforcement action date: 03/19/1990
Enf. disposition status: Not reported
Enf. disp. status date: Not reported
Enforcement lead agency: Proposed penalty amount: Prinal penalty amount: Not reported
Paid penalty amount: Not reported
Not reported

Regulation violated: Not reported
Area of violation: TSD - General

Direction Distance

EDR ID Number Elevation Site Database(s) **EPA ID Number**

NOVEON HILTON DAVIS INC (Continued)

1000416745

Date violation determined: 06/09/1989 Date achieved compliance: 03/26/1991 Violation lead agency: State

WRITTEN INFORMAL Enforcement action:

Enforcement action date: 01/02/1990 Enf. disposition status: Not reported Enf. disp. status date: Not reported Enforcement lead agency: State Proposed penalty amount: Not reported Final penalty amount: Not reported Paid penalty amount: Not reported

FR - 40 CFR 268 Regulation violated: Area of violation: LDR - General Date violation determined: 06/09/1989 Date achieved compliance: 03/26/1991 Violation lead agency: State Enforcement action: Not reported Enforcement action date: Not reported Enf. disposition status: Not reported Enf. disp. status date: Not reported Enforcement lead agency: Not reported Proposed penalty amount: Not reported Final penalty amount: Not reported Paid penalty amount: Not reported

Regulation violated: Not reported

Area of violation: TSD IS-Ground-Water Monitoring

Date violation determined: 07/28/1988 Date achieved compliance: 05/11/1989 Violation lead agency: State

Enforcement action: WRITTEN INFORMAL

Enforcement action date: 10/21/1988 Enf. disposition status: Not reported Enf. disp. status date: Not reported Enforcement lead agency: State Proposed penalty amount: Not reported Final penalty amount: Not reported Paid penalty amount: Not reported

Regulation violated: Not reported

TSD IS-Ground-Water Monitoring Area of violation:

Date violation determined: 09/04/1986 Date achieved compliance: 05/11/1989 **EPA** Violation lead agency:

FINAL 3008(A) COMPLIANCE ORDER Enforcement action:

04/19/1989 Enforcement action date: Enf. disposition status: Not reported Enf. disp. status date: Not reported Enforcement lead agency: **EPA** Proposed penalty amount: 15575 Final penalty amount: 15575 Paid penalty amount: 15575

Evaluation Action Summary:

Evaluation date: 04/27/2015

FINANCIAL RECORD REVIEW Evaluation:

Direction Distance

Elevation Site Database(s) EPA ID Number

NOVEON HILTON DAVIS INC (Continued)

1000416745

EDR ID Number

Area of violation: Not reported Date achieved compliance: Not reported Evaluation lead agency: State

Evaluation date: 09/30/2014

Evaluation: FINANCIAL RECORD REVIEW
Area of violation: Formal Enforcement Agreement or Order

Date achieved compliance: 04/06/2015 Evaluation lead agency: State

Evaluation date: 06/26/2014

Evaluation: NON-FINANCIAL RECORD REVIEW

Area of violation:

Date achieved compliance:

Evaluation lead agency:

Not reported

Not reported

State

Evaluation date: 09/30/2013

Evaluation: FINANCIAL RECORD REVIEW

Area of violation: Formal Enforcement Agreement or Order

Date achieved compliance: 04/06/2015 Evaluation lead agency: State

Evaluation date: 05/21/2012

Evaluation: CORRECTIVE ACTION COMPLIANCE EVALUATION

Area of violation: Formal Enforcement Agreement or Order

Date achieved compliance: 04/06/2015 Evaluation lead agency: State

Evaluation date: 05/21/2012

Evaluation: CORRECTIVE ACTION COMPLIANCE EVALUATION

Area of violation: Formal Enforcement Agreement or Order

Date achieved compliance: 07/16/2012 Evaluation lead agency: State

Evaluation date: 05/09/2011

Evaluation: COMPLIANCE EVALUATION INSPECTION ON-SITE

Area of violation: Generators - Pre-transport

Date achieved compliance: 07/01/2011 Evaluation lead agency: State

Evaluation date: 05/09/2011

Evaluation: COMPLIANCE EVALUATION INSPECTION ON-SITE

Area of violation: Generators - Pre-transport

Date achieved compliance: 05/09/2011 Evaluation lead agency: State

Evaluation date: 05/09/2011

Evaluation: COMPLIANCE EVALUATION INSPECTION ON-SITE

Area of violation: TSD IS-Container Use and Management

Date achieved compliance: 05/13/2011 Evaluation lead agency: State

Evaluation date: 04/13/2011

Evaluation: FINANCIAL RECORD REVIEW

Area of violation:

Date achieved compliance:

Evaluation lead agency:

Not reported

Not reported

State

Direction Distance

Elevation Site Database(s) EPA ID Number

NOVEON HILTON DAVIS INC (Continued)

1000416745

EDR ID Number

Evaluation date: 05/11/2009

Evaluation: FINANCIAL RECORD REVIEW

Area of violation:

Date achieved compliance:

Evaluation lead agency:

Not reported

Not reported

State

Evaluation date: 04/30/2009

Evaluation: NON-FINANCIAL RECORD REVIEW

Area of violation:
Date achieved compliance:
Evaluation lead agency:

Not reported
Not reported
State

Evaluation date: 11/20/2008

Evaluation: FINANCIAL RECORD REVIEW Area of violation: TSD IS-Financial Requirements

Date achieved compliance: 04/30/2009 Evaluation lead agency: State

Evaluation date: 09/25/2007

Evaluation: FINANCIAL RECORD REVIEW

Area of violation:

Date achieved compliance:

Evaluation lead agency:

Not reported
Not reported
State

Evaluation date: 11/09/2006

Evaluation: FINANCIAL RECORD REVIEW Area of violation: TSD IS-Financial Requirements

Date achieved compliance: 04/30/2009 Evaluation lead agency: State

Evaluation date: 10/30/2006

Evaluation: FINANCIAL RECORD REVIEW

Area of violation:

Date achieved compliance:

Evaluation lead agency:

Not reported

Not reported

State

Evaluation date: 08/24/2006

Evaluation: COMPLIANCE EVALUATION INSPECTION ON-SITE

Area of violation: Not reported
Date achieved compliance: Not reported
Evaluation lead agency: EPA

Evaluation date: 08/24/2006

Evaluation: COMPLIANCE EVALUATION INSPECTION ON-SITE

Area of violation:

Date achieved compliance:

Evaluation lead agency:

Not reported
Not reported
State

Evaluation date: 09/27/2005

Evaluation: FINANCIAL RECORD REVIEW

Area of violation:
Date achieved compliance:
Evaluation lead agency:

Not reported
Not reported
State

Evaluation date: 09/15/2005

Evaluation: COMPLIANCE EVALUATION INSPECTION ON-SITE

Area of violation: Not reported

Direction Distance

Elevation Site Database(s) EPA ID Number

NOVEON HILTON DAVIS INC (Continued)

1000416745

EDR ID Number

Date achieved compliance: Not reported Evaluation lead agency: State

Evaluation date: 10/21/2004

Evaluation: FOLLOW-UP INSPECTION

Area of violation:

Date achieved compliance:

Evaluation lead agency:

Not reported

Not reported

State

Evaluation date: 09/08/2004

Evaluation: COMPLIANCE EVALUATION INSPECTION ON-SITE

Area of violation: Generators - Pre-transport

Date achieved compliance: 10/21/2004 Evaluation lead agency: State

Evaluation date: 07/28/2004

Evaluation: FINANCIAL RECORD REVIEW

Area of violation:
Date achieved compliance:
Evaluation lead agency:

Not reported
Not reported
State

Evaluation date: 08/13/2003

Evaluation: COMPLIANCE EVALUATION INSPECTION ON-SITE

Area of violation:

Date achieved compliance:

Evaluation lead agency:

Not reported
Not reported
State

Evaluation date: 07/01/2003

Evaluation: FINANCIAL RECORD REVIEW

Area of violation:

Date achieved compliance:

Evaluation lead agency:

Not reported

Not reported

State

Evaluation date: 12/03/2002

Evaluation: COMPLIANCE EVALUATION INSPECTION ON-SITE

Area of violation:

Date achieved compliance:

Evaluation lead agency:

Not reported

Not reported

State

Evaluation date: 09/25/2001

Evaluation: COMPLIANCE EVALUATION INSPECTION ON-SITE

Area of violation:
Date achieved compliance:
Evaluation lead agency:

Not reported
Not reported
State

Evaluation date: 06/12/2001

Evaluation: FINANCIAL RECORD REVIEW

Area of violation:
Date achieved compliance:
Evaluation lead agency:
Not reported
Not reported
State

Evaluation date: 06/11/2001

Evaluation: FOCUSED COMPLIANCE INSPECTION

Area of violation:

Date achieved compliance:

Evaluation lead agency:

Not reported

Not reported

State

Direction Distance

Elevation Site Database(s) EPA ID Number

NOVEON HILTON DAVIS INC (Continued)

1000416745

EDR ID Number

Evaluation date: 01/09/2001

Evaluation: COMPLIANCE EVALUATION INSPECTION ON-SITE

Area of violation:
Date achieved compliance:
Evaluation lead agency:
Not reported
State

Evaluation date: 07/11/2000

Evaluation: FOCUSED COMPLIANCE INSPECTION

Area of violation:
Date achieved compliance:
Evaluation lead agency:

Not reported
Not reported
State

Evaluation date: 06/26/2000

Evaluation: FINANCIAL RECORD REVIEW

Area of violation:

Date achieved compliance:

Evaluation lead agency:

Not reported

Not reported

State

Evaluation date: 06/29/1999

Evaluation: FINANCIAL RECORD REVIEW

Area of violation:

Date achieved compliance:

Evaluation lead agency:

Not reported
Not reported
State

Evaluation date: 03/25/1999

Evaluation: OPERATION AND MAINTENANCE INSPECTION

Area of violation: TSD - Manifest/Records/Reporting

Date achieved compliance: 08/26/1999 Evaluation lead agency: State

Evaluation date: 07/14/1997

Evaluation: FINANCIAL RECORD REVIEW

Area of violation:

Date achieved compliance:

Evaluation lead agency:

Not reported

Not reported

State

Evaluation date: 03/28/1997

Evaluation: NOT A SIGNIFICANT NON-COMPLIER

Area of violation:

Date achieved compliance:

Evaluation lead agency:

Not reported

Not reported

EPA

Evaluation date: 09/18/1996

Evaluation: FINANCIAL RECORD REVIEW

Area of violation:
Date achieved compliance:
Evaluation lead agency:

Not reported
Not reported
State

Evaluation date: 03/13/1996

Evaluation: GROUNDWATER MONITORING EVALUATION

Area of violation: TSD IS-Ground-Water Monitoring

Date achieved compliance: 10/01/1996 Evaluation lead agency: State

Evaluation date: 06/19/1995

Evaluation: FINANCIAL RECORD REVIEW Area of violation: TSD - Financial Requirements

Direction Distance

Elevation Site Database(s) EPA ID Number

NOVEON HILTON DAVIS INC (Continued)

1000416745

EDR ID Number

Date achieved compliance: 09/20/1996 Evaluation lead agency: State

Evaluation date: 05/17/1995

Evaluation: COMPLIANCE EVALUATION INSPECTION ON-SITE

Area of violation:

Date achieved compliance:

Evaluation lead agency:

Not reported
Not reported
State

Evaluation date: 10/05/1994

Evaluation: FOLLOW-UP INSPECTION

Area of violation:
Date achieved compliance:
Evaluation lead agency:

Not reported
Not reported
State

Evaluation date: 06/28/1994

Evaluation: FINANCIAL RECORD REVIEW
Area of violation: TSD - Financial Requirements

Date achieved compliance: 07/14/1994 Evaluation lead agency: State

Evaluation date: 01/28/1994

Evaluation: COMPLIANCE EVALUATION INSPECTION ON-SITE

Area of violation: Generators - Pre-transport

Date achieved compliance: 10/21/1994 Evaluation lead agency: State

Evaluation date: 03/24/1993

Evaluation: COMPLIANCE EVALUATION INSPECTION ON-SITE

Area of violation: Specific - Boilers and Industrial Furnaces

Date achieved compliance: 03/28/1997 Evaluation lead agency: EPA

Evaluation date: 03/24/1993

Evaluation: SIGNIFICANT NON-COMPLIER

Area of violation:

Date achieved compliance:

Evaluation lead agency:

Not reported

Not reported

EPA

Evaluation date: 03/19/1993

Evaluation: FINANCIAL RECORD REVIEW
Area of violation: TSD - Financial Requirements

Date achieved compliance: 09/17/1993 Evaluation lead agency: State

Evaluation date: 03/19/1993

Evaluation: FINANCIAL RECORD REVIEW
Area of violation: TSD - Financial Requirements

Date achieved compliance: 06/28/1995 Evaluation lead agency: State

Evaluation date: 02/26/1993

Evaluation: COMPLIANCE EVALUATION INSPECTION ON-SITE

Area of violation:

Date achieved compliance:

Evaluation lead agency:

Not reported

Not reported

State

Direction Distance

Elevation Site Database(s) EPA ID Number

NOVEON HILTON DAVIS INC (Continued)

1000416745

EDR ID Number

Evaluation date: 04/15/1992

Evaluation: FINANCIAL RECORD REVIEW Area of violation: TSD - Financial Requirements

Date achieved compliance: 03/24/1993 Evaluation lead agency: State

Evaluation date: 12/18/1991

Evaluation: COMPLIANCE EVALUATION INSPECTION ON-SITE

Area of violation: Generators - Pre-transport

Date achieved compliance: 02/26/1993 Evaluation lead agency: State

Evaluation date: 03/21/1991

Evaluation: COMPLIANCE EVALUATION INSPECTION ON-SITE

Area of violation:
Date achieved compliance:
Evaluation lead agency:

Not reported
Not reported
State

Evaluation date: 03/21/1991

Evaluation: FOCUSED COMPLIANCE INSPECTION

Area of violation:

Date achieved compliance:

Evaluation lead agency:

Not reported
Not reported
State

Evaluation date: 02/08/1991

Evaluation: FINANCIAL RECORD REVIEW Area of violation: TSD - Financial Requirements

Date achieved compliance: 04/22/1991 Evaluation lead agency: State

Evaluation date: 12/18/1990

Evaluation: GROUNDWATER MONITORING EVALUATION

Area of violation: TSD IS-Ground-Water Monitoring

Date achieved compliance: 03/26/1991 Evaluation lead agency: State

Evaluation date: 03/16/1990

Evaluation: FOCUSED COMPLIANCE INSPECTION

Area of violation: LDR - General Date achieved compliance: 03/26/1991 Evaluation lead agency: State

Evaluation date: 03/16/1990

Evaluation: COMPLIANCE EVALUATION INSPECTION ON-SITE

Area of violation: TSD - General Date achieved compliance: 03/26/1991 State

Evaluation date: 11/10/1989

Evaluation: FINANCIAL RECORD REVIEW

Area of violation:
Date achieved compliance:
Evaluation lead agency:

Not reported
Not reported
State

Evaluation date: 10/06/1989

Evaluation: FOCUSED COMPLIANCE INSPECTION

Area of violation: TSD - General

Direction Distance

Elevation Site Database(s) EPA ID Number

NOVEON HILTON DAVIS INC (Continued)

1000416745

EDR ID Number

Date achieved compliance: 03/26/1991 Evaluation lead agency: State

Evaluation date: 09/18/1989

Evaluation: COMPLIANCE SCHEDULE EVALUATION

Area of violation: Not reported Date achieved compliance: Not reported Evaluation lead agency: State

Evaluation date: 08/11/1989

Evaluation: FINANCIAL RECORD REVIEW
Area of violation: TSD - Financial Requirements

Date achieved compliance: 11/16/1989 Evaluation lead agency: State

Evaluation date: 06/09/1989

Evaluation: FOCUSED COMPLIANCE INSPECTION

Area of violation: LDR - General Date achieved compliance: 03/26/1991 Evaluation lead agency: State

Evaluation date: 06/09/1989

Evaluation: COMPLIANCE EVALUATION INSPECTION ON-SITE

Area of violation: TSD - General Date achieved compliance: 03/26/1991 Evaluation lead agency: State

Evaluation date: 07/28/1988

Evaluation: GROUNDWATER MONITORING EVALUATION

Area of violation: TSD IS-Ground-Water Monitoring

Date achieved compliance: 05/11/1989 Evaluation lead agency: State

Evaluation date: 04/27/1988

Evaluation: COMPLIANCE EVALUATION INSPECTION ON-SITE

Area of violation:

Date achieved compliance:

Evaluation lead agency:

Not reported

Not reported

State

Evaluation date: 11/13/1987

Evaluation: FINANCIAL RECORD REVIEW

Area of violation:

Date achieved compliance:

Evaluation lead agency:

Not reported

Not reported

State

Evaluation date: 09/04/1986

Evaluation: GROUNDWATER MONITORING EVALUATION

Area of violation: TSD IS-Ground-Water Monitoring

Date achieved compliance: 05/11/1989 Evaluation lead agency: EPA

US INST CONTROL:

EPA ID: OHD004240313
Site ID: Not reported

Name: EMERALD MATERIALS HILTON DAVIS

Action Name: Not reported

Address: 2235 LANGDON FARM RD

CINCINNATI, OH 452374712

Direction Distance

Elevation Site Database(s) EPA ID Number

NOVEON HILTON DAVIS INC (Continued)

1000416745

EDR ID Number

EPA Region: 05

HAMILTON County: Event Code: CA772PR Inst. Control: Not reported Actual Date: 06/25/2013 Complet. Date: 01/01/1900 Operable Unit: Not reported Contaminated Media : Not reported Contact Name: CARL DANOWSKI Contact Phone and Ext: 5138414073

Latitude: 39 Longitude: -84

US FIN ASSUR:

EPA ID: OHD004240313

Provider: BANK OF AMERICA, N.A.

EPA region: 5

County: HAMILTON

Mechanism type: LETTER OF CREDIT

 Mechanism ID:
 68099758

 Cost estimate:
 996428

 Face value:
 4034387

 Effective date:
 4/6/2015

EPA ID: OHD004240313

Provider: BANK OF AMERICA, N.A.

EPA region: 5

County: HAMILTON

Mechanism type: LETTER OF CREDIT

 Mechanism ID:
 68099758

 Cost estimate:
 1050447

 Face value:
 1600000

 Effective date:
 11/21/2013

EPA ID: OHD004240313

Provider: BANK OF AMERICA, N.A.

EPA region:

County: HAMILTON

Mechanism type: LETTER OF CREDIT

 Mechanism ID:
 68099758

 Cost estimate:
 3037959

 Face value:
 4034387

 Effective date:
 4/6/2015

EPA ID: OHD004240313
Provider: CITIBANK, N.A.

EPA region: 5

County: HAMILTON

Mechanism type: LETTER OF CREDIT Mechanism ID: NY-02805-30035285

Cost estimate: 1412136 Face value: 1600000 Effective date: 5/7/2009

EPA ID: OHD004240313

Provider: THE BANK OF NEW YORK

EPA region: 5

Direction Distance

Elevation Site Database(s) EPA ID Number

NOVEON HILTON DAVIS INC (Continued)

1000416745

EDR ID Number

County: HAMILTON
Mechanism type: STANDBY TRUST
Mechanism ID: STANDBY TRUST

Cost estimate: 996428
Face value: 0
Effective date: 12/20/2007

EPA ID: OHD004240313

Provider: THE BANK OF NEW YORK

EPA region: 5

County: HAMILTON
Mechanism type: STANDBY TRUST
Mechanism ID: STANDBY TRUST

Cost estimate: 1050447 Face value: 0

Effective date: 12/20/2007

EPA ID: OHD004240313

Provider: THE BANK OF NEW YORK

EPA region: 5

County: HAMILTON

Mechanism type: STANDBY TRUST
Mechanism ID: STANDBY TRUST

Cost estimate: 1412136 Face value: 0 Effective date: 12/20/2007

EPA ID: OHD004240313

Provider: THE BANK OF NEW YORK

EPA region: 5

County: HAMILTON
Mechanism type: STANDBY TRUST
Mechanism ID: STANDBY TRUST

Cost estimate: 3037959 Face value: 0

Effective date: 12/20/2007

2020 COR ACTION:

EPA ID: OHD004240313

Region: 5

Action: Not reported

TRIS:

<u>Click this hyperlink</u> while viewing on your computer to access 4 additional US_TRIS: record(s) in the EDR Site Report.

OH Financial Assurance:

US EPAID: OHD004240313

Liability Type: N/A FA Instrument: LOC

Liability Instrument: Not Required
Status: Post-Closure & C. A.
LIAB_TYPE: Not reported

Direction Distance

Distance Elevation Site EDR ID Number

EDR ID Number

EPA ID Number

J39 HILTON DAVIS CO. OH LUST U004206492 ENE 2235 LANGDON FARM RD OH UST N/A

1/8-1/4 CINCINNATI, OH 45237 0.151 mi.

796 ft. Site 3 of 5 in cluster J

Relative: LUST:

Higher Release Number: 31001037-N00002

Release Date: 08/25/1991
Actual: Facility Status: Inactive

631 ft. LTF Status: 6 Closure of regulated UST FR Status: NFA: No Further Action

Priority: 3

Review Date: 06/13/2003

Class: Viable Responsible Party has been identified

Release Number: 31001037-N00003 Release Date: 10/05/1989 Facility Status: Inactive

LTF Status: 6 Closure of regulated UST FR Status: NFA: No Further Action

Priority: 3

Review Date: 12/27/2000

Class: Viable Responsible Party has been identified

UST:

Facility Id: 31001037
Facility Type: Commercial
Owner Name: Not reported
Owner Address: Not reported
Owner City/State/Zip: Not reported

Tank Number: T00001

Status: REM - Removed

UST Capacity: 2000
Tank Content: Gasoline
Installation Date: 09/01/1982

Construction: FRP-Fiberglass Reinforced Plastic

Date Last Used: 09/01/1991
Date TCL Closed: Not reported
Date Removed: 09/06/1991
CAS Number: 8006-61-9
Abandoned Approved: Not reported
Regulated: YES
Sensitive Area: NO

Date Of Sensitivity: Not reported UST Configurations: Not reported

Construction Comments: Fiberglass Reinforced Plastic;STEEL FRP Composit

Corrosion Protections: Not reported Corrosion Protection Comments: Not reported

Primary Release Detection: AMO - Alternative Method (Other, explain)

Secondary Release Detection:
Release Detection Comments:
Piping Configuration:
Piping Configuration Comments:
Piping Styles:
Piping Constructions:
Not reported
Not reported
Not reported
Not Applicable
BM - Bare Metal
Piping Construction Comments:
Cathodically Protecte

Piping Construction Comments: Cathodically Protected Piping Corrosion Protections: OTH - Other (explain)

MAP FINDINGS Map ID

Direction Distance

EDR ID Number Elevation Site Database(s) **EPA ID Number**

HILTON DAVIS CO. (Continued)

U004206492

Piping Corrosion Protection Comments: Not reported OTH - Other(explain) Piping Release Detections: Piping Release Detection Comments: Not reported Spill Prevention Manholes: NP - None Present

Spill Prevention Manhole Comments: No

OverFill Prevention: Not reported OverFill Prevention Comment: OverFill Spill: No Comments: Not reported

J40 HILTON-DAVIS CHEMICAL CO OH HIST LF 1005929196 **ENE** 2235 LANGDON FARM RD **TSCA** N/A CINCINNATI, OH 45237

1/8-1/4 0.151 mi.

796 ft. Site 4 of 5 in cluster J

Relative:

LF HIST:

Higher

Year closed: 1985 Publicly owned:

Actual: 631 ft.

0.4 MILE EAST OF SEYMOUR AVENUE. (SUBJECT OF MAJOR CLEAN-UP PER Location:

OHIO EPA).

39 10 04 84 26 05 Lat/Long: Waste Type: **CHEMICAL** Capacity: 4 ACRES SWF ID: 310003

Owner Name: STERLING DRUG COPANY

90 PARK AVENUE Owner Address: Owner City, St, Zip: NEW YORK, NY 10016

Ohio ID: 531-0773 5 District:

Click this hyperlink while viewing on your computer to access

additional TSCA detail in the EDR Site Report.

EMERALD MATERIALS HILTON DAVIS, CINCINNATI J41

2235 LANGDON FARM RD **ENE** 1/8-1/4 CINCINNATI, OH 45237

0.151 mi.

796 ft. Site 5 of 5 in cluster J

DERR: Relative:

DERR ID: 531000773 Higher **SWDO** District:

Actual: Lat/Long: 39.1791 -84.4455 631 ft. Program: Site Assessment

Decode for ActivitySite Assessment

DERR ID: 531002973 District: **SWDO** Lat/Long: Not reported Program: Not reported Decode for ActivityNot reported

SPILLS:

Spill No .: 9208-31-3479 Spill Number: 3479 Spill Month/Year: 8/1992

S106961220

N/A

OH DERR

OH AIRS

OH SPILLS

Direction Distance

Distance Elevation Site EDR ID Number

Database(s) EPA ID Number

EMERALD MATERIALS HILTON DAVIS, CINCINNATI (Continued)

S106961220

Date Spill Reported: 08/07/1992
Reporter Name: COMPANY
Confidential: No
District Code: SW
Employee Number: Not reported

Employee Number: Not reported District C Decode: South West

Product Spilled Name: NITRIC ACID FUMES

Lat/Long: Not reported

AIRS:

Facility Id: 1431070039

Permit Classification: A

Emission Units Meeting Def of Trivial Outlined in EngGuide62: 0

Insignificant Emission Units:253Significant Emission Units:38Contact First Name:CarlContact Last Name:Danowski

Mailing Address 1: 2235 Langdon Farm Rd.

Mailing Address 2: Not reported

Mailing City/State/Zip: Cincinnati, OH 45237

Contact Phone: 5138414073

Contact EMail: CARL.DANOWSKI@EMERALDMATERIALS.COM

 Lat Deg:
 39

 Lat Min:
 10

 Lat Sec:
 45

 Lon Deg:
 -84

 Lon Min:
 26

 Lon Sec:
 50

FUSITE STAMPED PRODUCTS GOLF MANOR WIEHE RD

NNE 6265 WIEHE RD

1/4-1/2 GOLF MANOR, OH 45237 0.260 mi.

0.260 mi 1372 ft.

42

Relative: DERR:

Higher DERR ID: 531002799
District: SWDO

Actual: Lat/Long: Not reported

617 ft. Program: Voluntary Action Program
Decode for ActivityVoluntary Action Program

OH VCP:

OH EPA District: SWDO
Alias Name: Not reported
Latitude: Not reported
Longitude: Not reported
Old Program Id: Not reported

Project Type: VAP Technical Assistance

DERR ID: 531002799

OH EPA District: SWDO
Alias Name: Not reported
Latitude: Not reported
Longitude: Not reported
Old Program Id: Not reported
Project Type: VAP PAYGO

OH DERR

OH VCP

S110638377

N/A

MAP FINDINGS Map ID

Direction Distance

EDR ID Number Elevation Site Database(s) **EPA ID Number**

FUSITE STAMPED PRODUCTS GOLF MANOR WIEHE RD (Continued)

S110638377

DERR ID: 531002799

US BROWNFIELDS 43 **JORDAN CROSSING** 1016447331 WNW 7030 SEYMOUR ROAD **FINDS** N/A

1/4-1/2 CINCINNATI, OH 45237 0.278 mi. 1468 ft.

US BROWNFIELDS: Relative:

Recipient name: Port of Greater Cincinnati Development Authority Lower

> Grant type: Assessment

Actual: Property name: JORDAN CROSSING

554 ft. Property #: Not reported

> Parcel size: 25 Former retail shopping mall with out-parcel mixed use. Former gas Property Description:

station located on an out parcel.

39.183926 Latitude: Longitude: -84.462785

HCM label: Address Matching-House Number

Map scale: Not reported

Point of reference: Entrance Point of a Facility or Station Datum: North American Datum of 1983

ACRES property ID: 163823 Start date: Not reported Not reported Completed date: Acres cleaned up: Not reported Cleanup funding: Not reported Cleanup funding source: Not reported Assessment funding: 24407

Assessment funding source: US EPA - Brownfields Assessment Cooperative Agreement

Redevelopment funding: Not reported Redev. funding source: Not reported Not reported Redev. funding entity name: Redevelopment start date: Not reported EPA Assessment funding entity: Cleanup funding entity: Not reported

Grant type:

Accomplishment type: Phase I Environmental Assessment

Nο

Accomplishment count:

00E00392 Cooperative agreement #: Ownership entity: Private

Current owner: Allen Temple Church

Did owner change: Cleanup required: Yes Video available: No Photo available: No Institutional controls required: Ν

Not reported IC Category proprietary controls: IC cat. info. devices: Not reported IC cat. gov. controls: Not reported IC cat. enforcement permit tools: Not reported Not reported IC in place date:

IC in place: State/tribal program date: Not reported State/tribal program ID:

Not reported State/tribal NFA date: Not reported Not reported Air contaminated: Air cleaned: Not reported

Elevation Site

Distance

e Database(s) EPA ID Number

Not reported

Not reported

JORDAN CROSSING (Continued)

Controled substance found:

Asbestos found:

Asbestos cleaned:

1016447331

EDR ID Number

Not reported Controled substance cleaned: Drinking water affected: Not reported Drinking water cleaned: Not reported Groundwater affected: Not reported Not reported Groundwater cleaned: Lead contaminant found: Not reported Lead cleaned up: Not reported No media affected: Not reported Not reported Unknown media affected: Other cleaned up: Not reported Other metals found: Not reported Other metals cleaned: Not reported Other contaminants found: Not reported Not reported Other contams found description: PAHs found: Not reported PAHs cleaned up: Not reported PCBs found: Not reported PCBs cleaned up: Not reported Petro products found: Not reported Petro products cleaned: Not reported Sediments found: Not reported Sediments cleaned: Not reported Soil affected: Not reported Soil cleaned up: Not reported Surface water cleaned: Not reported VOCs found: Not reported VOCs cleaned: Not reported Cleanup other description: Not reported Num. of cleanup and re-dev. jobs: Not reported Past use greenspace acreage: Not reported Past use residential acreage: Not reported Past use commercial acreage: 25 Not reported Past use industrial acreage: Future use greenspace acreage: Not reported Future use residential acreage: Not reported Future use commercial acreage: 25 Future use industrial acreage: Not reported Not reported Greenspace acreage and type: Superfund Fed. landowner flag: Ν Arsenic cleaned up: Not reported Not reported Cadmium cleaned up: Not reported Chromium cleaned up: Copper cleaned up: Not reported Iron cleaned up: Not reported mercury cleaned up: Not reported nickel cleaned up: Not reported Not reported No clean up: Pesticides cleaned up: Not reported Selenium cleaned up: Not reported SVOCs cleaned up: Not reported Not reported Unknown clean up: Arsenic contaminant found: Not reported Cadmium contaminant found: Not reported Chromium contaminant found: Not reported

MAP FINDINGS Map ID

Direction Distance

EDR ID Number Elevation Site Database(s) **EPA ID Number**

JORDAN CROSSING (Continued)

1016447331

Copper contaminant found: Not reported Not reported Iron contaminant found: Not reported Mercury contaminant found: Nickel contaminant found: Not reported No contaminant found: Not reported Not reported Pesticides contaminant found: Not reported Selenium contaminant found: Not reported SVOCs contaminant found: Unknown contaminant found: Not reported Future Use: Multistory Not reported

Media affected Bluiding Material:

Media affected indoor air: Not reported Building material media cleaned up: Not reported Indoor air media cleaned up: Not reported Unknown media cleaned up: Not reported Past Use: Multistory Not reported

FINDS:

Registry ID: 110056253325

Environmental Interest/Information System

US EPA Assessment, Cleanup and Redevelopment Exchange System (ACRES)

is an federal online database for Brownfields Grantees to

electronically submit data directly to EPA.

ROSE EXTERMINATOR CO WAREHOUSE, NORWOOD

OH DERR \$109048985

CERCLIS

PRP

N/A

1012042991

OHN000510327

South **5421 CARTHAGE AVE** 1/4-1/2 NORWOOD, OH 45212

0.290 mi.

K44

1532 ft. Site 1 of 3 in cluster K

DERR: Relative:

DERR ID: 531002597 Higher

District: **SWDO**

Actual: Lat/Long: 39.1747 -84.4557 642 ft. Program: Site Assessment Decode for ActivitySite Assessment

K45 **ROSE EXTERMINATOR SITE**

South **5421 CARTHAGE AVENUE** 1/4-1/2 NORWOOD, OH 45212 0.290 mi.

1532 ft. Site 2 of 3 in cluster K

CERCLIS: Relative:

Actual:

Site ID: 0510327 Higher

EPA ID: OHN000510327 Facility County: **HAMILTON**

642 ft. Short Name: **ROSE EXTERMINATOR SITE**

> Congressional District: 01 IFMS ID: B5QY SMSA Number: Not reported USGC Hydro Unit: Not reported

Federal Facility: Not a Federal Facility

MAP FINDINGS Map ID

Direction Distance

EDR ID Number Elevation Site Database(s) **EPA ID Number**

ROSE EXTERMINATOR SITE (Continued)

1012042991

DMNSN Number: 0.00000 Site Orphan Flag: Not reported RCRA ID: Not reported USGS Quadrangle: Not reported

Site Init By Prog:

NFRAP Flag: Not reported Parent ID: Not reported RST Code: Not reported

EPA Region: 05

Classification: Not reported Site Settings Code: Not reported Not on the NPL NPL Status: Not reported DMNSN Unit Code: RBRAC Code: Not reported RResp Fed Agency Code: Not reported

Non NPL Status: Removal Only Site (No Site Assessment Work Needed)

Non NPL Status Date: 12/30/08 Site Fips Code: 39061 CC Concurrence Date:

Not reported CC Concurrence FY: Alias EPA ID: Not reported Site FUDS Flag: Not reported

CERCLIS Site Contact Name(s):

Contact ID: 5270195.00000

Contact Name: STEVEN L. RENNINGER

Contact Tel: (513) 260-7849

Contact Title: On-Scene Coordinator (OSC)

Contact Email: Not reported

Alias Comments: Not reported

Site Description: OEPA required USEPA assistance in December 2008. EPA site investigation

completed on December 30, 2008. Site includes a 30' x 40' concrete building that is structurally impaired. Building was the location of a pesticide manufacturer in the 1960s-70s. Elevated levels of arsenic and lead were

documented by EPA in and around the site building. Residential areas are immediately adjacent to the site with evidence of trespassing.

CERCLIS Assessment History:

Action Code: 001

DISCOVERY Action: Date Started:

12/30/08 Date Completed: Priority Level: Not reported Operable Unit: SITEWIDE

Primary Responsibility: **EPA Fund-Financed**

Planning Status: Not reported Urgency Indicator: Not reported Action Anomaly: Not reported

For detailed financial records, contact EDR for a Site Report.:

Action Code: 001

Action: Notice Letters Issued

Date Started: Date Completed: 02/05/09

Direction Distance

Elevation Site Database(s) EPA ID Number

ROSE EXTERMINATOR SITE (Continued)

1012042991

EDR ID Number

Priority Level: Not reported Operable Unit: SITEWIDE

Primary Responsibility: Federal Enforcement
Planning Status: Not reported
Urgency Indicator: Not reported

For detailed financial records, contact EDR for a Site Report.:

Action Code: 001

Action Anomaly:

Action: ISSUE REQUEST LETTERS (104E)

Not reported

Date Started: / /

Date Completed: 02/05/09
Priority Level: Not reported
Operable Unit: SITEWIDE

Primary Responsibility: Federal Enforcement

Planning Status: Not reported Urgency Indicator: Not reported Action Anomaly: Not reported

For detailed financial records, contact EDR for a Site Report.:

Action Code: 002

Action: ISSUE REQUEST LETTERS (104E)

Date Started: / /

Date Completed: 02/05/09
Priority Level: Not reported
Operable Unit: SITEWIDE

Primary Responsibility: Federal Enforcement

Planning Status: Not reported Urgency Indicator: Not reported Action Anomaly: Not reported

For detailed financial records, contact EDR for a Site Report.:

Action Code: 003

Action: ISSUE REQUEST LETTERS (104E)

Date Started: / /
Date Completed: 02/05/09
Priority Level: Not reported
Operable Unit: SITEWIDE

Primary Responsibility: Federal Enforcement

Planning Status: Not reported Urgency Indicator: Not reported Action Anomaly: Not reported

For detailed financial records, contact EDR for a Site Report.:

Action Code: 004

Action: ISSUE REQUEST LETTERS (104E)

Date Started: //
Date Completed: 02/05/09
Priority Level: Not reported
Operable Unit: SITEWIDE

Primary Responsibility: Federal Enforcement

Direction Distance

Elevation Site Database(s) EPA ID Number

ROSE EXTERMINATOR SITE (Continued)

1012042991

EDR ID Number

Planning Status: Not reported Urgency Indicator: Not reported Action Anomaly: Not reported

For detailed financial records, contact EDR for a Site Report.:

Action Code: 002

Action: Notice Letters Issued

Date Started: / /

Date Completed: 02/05/09
Priority Level: Not reported
Operable Unit: SITEWIDE

Primary Responsibility: Federal Enforcement

Planning Status: Not reported Urgency Indicator: Not reported Action Anomaly: Not reported

For detailed financial records, contact EDR for a Site Report.:

Action Code: 006

Action: ISSUE REQUEST LETTERS (104E)

Date Started: / /

Date Completed: 05/26/09
Priority Level: Not reported
Operable Unit: SITEWIDE

Primary Responsibility: Federal Enforcement

Planning Status: Not reported Urgency Indicator: Not reported Action Anomaly: Not reported

For detailed financial records, contact EDR for a Site Report.:

Action Code: 005

Action: ISSUE REQUEST LETTERS (104E)

Date Started: / /

Date Completed: 05/26/09
Priority Level: Not reported
Operable Unit: SITEWIDE

Primary Responsibility: Federal Enforcement

Planning Status: Not reported Urgency Indicator: Not reported Action Anomaly: Not reported

For detailed financial records, contact EDR for a Site Report.:

Action Code: 001
Action: REMOVAL
Date Started: 04/29/09
Date Completed: 06/08/09
Priority Level: Cleaned up
Operable Unit: SITEWIDE

Primary Responsibility: EPA Fund-Financed

Planning Status: Primary
Urgency Indicator: Time Critical
Action Anomaly: Not reported

MAP FINDINGS Map ID

Direction Distance

EDR ID Number Elevation Site Database(s) **EPA ID Number**

ROSE EXTERMINATOR SITE (Continued)

1012042991

For detailed financial records, contact EDR for a Site Report.:

Action Code: 001

Action: NON-NATIONAL PRIORITIES LIST POTENTIALLY RESPONSIBLE PARTY SEARCH

Date Started:

05/17/12 Date Completed: Priority Level: Not reported SITEWIDE Operable Unit:

Primary Responsibility: Federal Enforcement

Planning Status: Not reported Urgency Indicator: Not reported Action Anomaly: Not reported

For detailed financial records, contact EDR for a Site Report.:

Click this hyperlink while viewing on your computer to access

119 additional US CERCLIS Financial: record(s) in the EDR Site Report.

PRP:

ROBERT J. DOLD, JR. PRP name:

ROBERT J. DULD, SR.

ROSE EXTERMINATOR COMPANY WAREHOUSE K46

US BROWNFIELDS 1012127857

N/A

South **5421 CARTHAGE AVENUE** 1/4-1/2 NORWOOD, OH 45212

0.290 mi.

1532 ft. Site 3 of 3 in cluster K

Relative: Higher

US BROWNFIELDS:

Recipient name: Ohio Environmental Protection Agency

Grant type: Section 128(a) State/Tribal

Actual: Property name: ROSE EXTERMINATOR COMPANY WAREHOUSE 642 ft. Hamilton County ID 651-0002-0242-00 Property #:

Parcel size:

Property Description: The Property is currently vacant and includes a partially demolished

> limestone block building (the walls are still intact but the roof has been removed.) The Property is located in a mixed land use area that includes commercial and residential properties, and is bounded by the following: a former automobile repair garage and restaurant/bar to the north; Carthage Avenue to the east; a residence to the south; and a residence to the west. Approximately 65 years ago the founder of a local exterminating company used the building to produce and package rodenticide containing arsenic. The company ceased operations in 1974 and the building has since remained unoccupied. Based on documents from the Hamilton County Recorders Office, it is unclear when or if the Rose Exterminator Company, or associated parties, actually owned

the Property. The Property is currently owned by the trust of Mr.

John Rogers, who passed away in October 2007.

39.1747110 Latitude: Longitude: -84.4557998 Not reported HCM label: Map scale: Not reported Point of reference: Not reported

North American Datum of 1927 Datum:

ACRES property ID: 91945 Start date: Not reported Completed date: Not reported Map ID MAP FINDINGS
Direction

Distance Elevation

Site Database(s) EPA ID Number

ROSE EXTERMINATOR COMPANY WAREHOUSE (Continued)

1012127857

EDR ID Number

Acres cleaned up: Not reported Cleanup funding: Not reported Cleanup funding source: Not reported Assessment funding: 8510.82

Assessment funding source: US EPA - State & Tribal Section 128(a) Funding

Redevelopment funding:
Redev. funding source:
Redev. funding entity name:
Redevelopment start date:
Assessment funding entity:
Cleanup funding entity:

Not reported
Not reported
Not reported
Pea

Grant type: N/A

Accomplishment type: Phase I Environmental Assessment

Accomplishment count: 1

Cooperative agreement #: 96523503 Ownership entity: Private

Current owner: J. Rogers Properties, LLC

Did owner change:

Cleanup required:

Video available:

No

Photo available:

Yes

Institutional controls required: Not reported Not reported IC Category proprietary controls: IC cat. info. devices: Not reported IC cat. gov. controls: Not reported Not reported IC cat. enforcement permit tools: IC in place date: Not reported IC in place: Not reported State/tribal program date: Not reported State/tribal program ID: Not reported State/tribal NFA date: Not reported Air contaminated: Not reported Air cleaned: Not reported Asbestos found: Not reported Not reported Asbestos cleaned: Controled substance found: Not reported Not reported Controled substance cleaned: Drinking water affected: Not reported Drinking water cleaned: Not reported Groundwater affected: Not reported Not reported Groundwater cleaned: Not reported Lead contaminant found: Lead cleaned up: Not reported

Unknown media affected: Y

No media affected:

Other cleaned up: Not reported

Not reported

Other metals found:

Other metals cleaned: Not reported Other contaminants found: Not reported Not reported Other contams found description: PAHs found: Not reported PAHs cleaned up: Not reported Not reported PCBs found: PCBs cleaned up: Not reported Petro products found: Not reported Petro products cleaned: Not reported Sediments found: Not reported

Sediments cleaned:

Distance EDR ID Number
Elevation Site EDR ID Number
Database(s) EPA ID Number

Not reported

ROSE EXTERMINATOR COMPANY WAREHOUSE (Continued)

1012127857

Not reported Soil affected: Soil cleaned up: Not reported Surface water cleaned: Not reported VOCs found: Not reported Not reported VOCs cleaned: Not reported Cleanup other description: Num. of cleanup and re-dev. jobs: Not reported Past use greenspace acreage: Not reported Past use residential acreage: Not reported Not reported Past use commercial acreage: Past use industrial acreage: .06 Future use greenspace acreage: Not reported Future use residential acreage: Not reported Future use commercial acreage: Not reported Future use industrial acreage: Not reported Not reported Greenspace acreage and type: Superfund Fed. landowner flag: Not reported Arsenic cleaned up: Not reported Cadmium cleaned up: Not reported Chromium cleaned up: Not reported Copper cleaned up: Not reported Iron cleaned up: Not reported mercury cleaned up: Not reported nickel cleaned up: Not reported Not reported No clean up: Pesticides cleaned up: Not reported Selenium cleaned up: Not reported SVOCs cleaned up: Not reported Not reported Unknown clean up: Arsenic contaminant found: Not reported Cadmium contaminant found: Not reported Chromium contaminant found: Not reported Copper contaminant found: Not reported Not reported Iron contaminant found: Not reported Mercury contaminant found: Nickel contaminant found: Not reported No contaminant found: Not reported Pesticides contaminant found: Not reported Selenium contaminant found: Not reported Not reported SVOCs contaminant found: Not reported Unknown contaminant found: Future Use: Multistory Not reported Not reported Media affected Bluiding Material: Media affected indoor air: Not reported Building material media cleaned up: Not reported Indoor air media cleaned up: Not reported Unknown media cleaned up: Not reported Past Use: Multistory Not reported

Direction Distance

Elevation Site Database(s) EPA ID Number

L47 IMPERIAL ADHESIVES, INC. OH LUST U004206500
NNE 6315 WIEHE RD OH UST N/A

NNE 6315 WIEHE RD 1/4-1/2 CINCINNATI, OH 45237

0.326 mi.

1723 ft. Site 1 of 2 in cluster L

Relative: LUST:

Higher Release Number: 31001078-N00001

Release Date: 04/11/2002 Facility Status: Inactive

Actual: Facility Status: Inactive
634 ft. LTF Status: 6 Closure

LTF Status: 6 Closure of regulated UST FR Status: NFA: No Further Action

Priority: 3

Review Date: 10/08/2002

Class: Viable Responsible Party has been identified

UST:

Facility Id: 31001078
Facility Type: Industrial
Owner Name: Not reported
Owner Address: Not reported
Owner City/State/Zip: Not reported

Tank Number: T00001

Status: REM - Removed

UST Capacity: 10000 Tank Content: Unknown Installation Date: 07/01/1972 BM - Bare Metal Construction: Date Last Used: 06/21/1995 Date TCL Closed: Not reported 06/21/1995 Date Removed: CAS Number: ACETONE Abandoned Approved: Not reported Regulated: YES Sensitive Area: NO Date Of Sensitivity:

Date Of Sensitivity:

UST Configurations:

Construction Comments:

Corrosion Protections:

Corrosion Protection Comments:

Not reported

Not reported

Not reported

Primary Release Detection: AMSIR - Alternative Method (SIR)

Secondary Release Detection: Not reported

Release Detection Comments: RDTank: Manual Tank Gauging; Tnk Tightness Testing; Statistical

Inventory Reconciliation / RDLine:

Piping Configuration:
Piping Configuration Comments:
Piping Styles:
Piping Constructions:
Not reported
S - Suction
BM - Bare Metal

Piping Construction Comments: Bare Steel; Cathodically Protecte

Piping Corrosion Protections: OTH - Other (explain)

Piping Corrosion Protection Comments: Not reported

Piping Release Detections: OTH - Other(explain)

Piping Release Detection Comments: Not reported Spill Prevention Manholes: NP - None Present

Spill Prevention Manhole Comments: No

OverFill Prevention: Not reported
OverFill Prevention Comment: OverFill Spill: No
Comments: Not reported

EDR ID Number

Direction Distance

Elevation Site Database(s) EPA ID Number

IMPERIAL ADHESIVES, INC. (Continued)

U004206500

EDR ID Number

Tank Number: T00002

Status: REM - Removed

UST Capacity: 6000 Tank Content: Unknown Installation Date: 07/01/1960 Construction: BM - Bare Metal Date Last Used: 06/21/1995 Date TCL Closed: Not reported 06/21/1995 Date Removed: CAS Number: **TOLUENE** Abandoned Approved: Not reported Regulated: YES Sensitive Area: NO

Date Of Sensitivity:

UST Configurations:

Construction Comments:

Corrosion Protections:

Corrosion Protection Comments:

Not reported

Not reported

Not reported

Not reported

Primary Release Detection: AMSIR - Alternative Method (SIR)

Secondary Release Detection: Not reported

Release Detection Comments: RDTank: Manual Tank Gauging; Tnk Tightness Testing; Statistical

Inventory Reconciliation / RDLine:

Piping Configuration:

Piping Configuration Comments:

Piping Styles:

Piping Constructions:

Not reported

Not reported

S - Suction

BM - Bare Metal

Piping Construction Comments: Bare Steel; Cathodically Protecte

Piping Corrosion Protections: OTH - Other (explain)

Piping Corrosion Protection Comments: Not reported

Piping Release Detections: OTH - Other(explain)
Piping Release Detection Comments: Not reported
Spill Prevention Manholes: NP - None Present

Spill Prevention Manhole Comments: No

OverFill Prevention: Not reported
OverFill Prevention Comment: OverFill Spill: No
Comments: Not reported

Tank Number: T00003 Status: REM - Removed

UST Capacity: 6000 Not reported Tank Content: Installation Date: 07/01/1960 BM - Bare Metal Construction: Date Last Used: 06/21/1995 Date TCL Closed: Not reported Date Removed: 06/21/1995 CAS Number: **TEXTILE SPIRITS** Abandoned Approved: Not reported Regulated: YES

Sensitive Area:

Date Of Sensitivity:

UST Configurations:

Construction Comments:

NO

Not reported

Steel

Corrosion Protections: Not reported Corrosion Protection Comments: Not reported

Primary Release Detection: AMO - Alternative Method (Other, explain)

Direction Distance

Elevation Site Database(s) EPA ID Number

IMPERIAL ADHESIVES, INC. (Continued)

U004206500

EDR ID Number

Secondary Release Detection:
Release Detection Comments:
Piping Configuration:
Piping Configuration Comments:
Piping Styles:
Piping Constructions:
Not reported
Not reported
S - Suction
BM - Bare Metal

Piping Construction Comments: Bare Steel; Cathodically Protecte

Piping Corrosion Protections: OTH - Other (explain)
Piping Corrosion Protection Comments: Not reported
Piping Release Detections: OTH - Other(explain)

Piping Release Detection Comments: Not reported Spill Prevention Manholes: NP - None Present

Spill Prevention Manhole Comments: No

OverFill Prevention:

OverFill Prevention Comment:

Comments:

Not reported

OverFill Spill: No

Not reported

Tank Number: T00004

Status: REM - Removed

UST Capacity: 5000
Tank Content: Unknown
Installation Date: 07/01/1960
Construction: BM - Bare Metal
Date Last Used: 06/21/1995
Date TCL Closed: Not reported
Date Removed: 06/21/1995

CAS Number: METHYL ETHYL KETONE

Abandoned Approved:

Regulated:

Sensitive Area:

Date Of Sensitivity:

Not reported

No
Not reported

UST Configurations:
Construction Comments:
Corrosion Protections:
Not reported
Steel
Not reported
Not reported
Not reported
Not reported
Not reported

Primary Release Detection: AMSIR - Alternative Method (SIR)

Secondary Release Detection: Not reported

Release Detection Comments: RDTank: Manual Tank Gauging;Tnk Tightness Testing;Statistical

Inventory Reconciliation / RDLine:

Piping Configuration:
Piping Configuration Comments:
Piping Styles:
Piping Constructions:

Not reported
Not reported
S - Suction
BM - Bare Metal

Piping Construction Comments: Bare Steel; Cathodically Protecte

Piping Corrosion Protections: OTH - Other (explain)

Piping Corrosion Protection Comments: Not reported

Piping Release Detections: OTH - Other(explain)
Piping Release Detection Comments: Not reported
Spill Prevention Manholes: NP - None Present

Spill Prevention Manhole Comments: No

OverFill Prevention:
OverFill Prevention Comment:
OverFill Spill: No
Comments:
Not reported

Tank Number: T00005

Direction Distance

Elevation Site Database(s) **EPA ID Number**

IMPERIAL ADHESIVES, INC. (Continued)

Sensitive Area:

U004206500

EDR ID Number

Status: REM - Removed

UST Capacity: 5000 Tank Content: Not reported Installation Date: 07/01/1960 Construction: BM - Bare Metal Date Last Used: 06/21/1995 Date TCL Closed: Not reported Date Removed: 06/21/1995 **LACOLENE** CAS Number: Abandoned Approved: Not reported Regulated:

Date Of Sensitivity: Not reported **UST Configurations:** Not reported Construction Comments: Steel Corrosion Protections: Not reported Corrosion Protection Comments: Not reported

AMSIR - Alternative Method (SIR) Primary Release Detection:

YES

NO

Secondary Release Detection: Not reported

RDTank: Manual Tank Gauging; Tnk Tightness Testing; Statistical Release Detection Comments:

Inventory Reconciliation / RDLine:

Piping Configuration: Not reported **Piping Configuration Comments:** Not reported Piping Styles: S - Suction Piping Constructions: BM - Bare Metal

Piping Construction Comments: Bare Steel; Cathodically Protecte

OTH - Other (explain) Piping Corrosion Protections:

Piping Corrosion Protection Comments: Not reported

Piping Release Detections: OTH - Other(explain) Piping Release Detection Comments: 108883", NP - None Present"

Spill Prevention Manholes: No

Spill Prevention Manhole Comments: Not reported OverFill Prevention: OverFill Spill: No OverFill Prevention Comment: Not reported 64742898" Comments:

Tank Number: T00006

REM - Removed Status:

UST Capacity: 5000 Tank Content: Unknown 07/01/1960 Installation Date: Construction: BM - Bare Metal Date Last Used: 06/21/1995 Date TCL Closed: Not reported Date Removed: 06/21/1995 CAS Number: Not reported Abandoned Approved: Not reported Regulated: YES NO Sensitive Area:

Date Of Sensitivity: Not reported **UST Configurations:** Not reported **Construction Comments:** Steel Corrosion Protections: Not reported Corrosion Protection Comments: Not reported

AMSIR - Alternative Method (SIR) Primary Release Detection:

Secondary Release Detection: Not reported

MAP FINDINGS Map ID Direction

Distance

EDR ID Number Elevation Site Database(s) **EPA ID Number**

IMPERIAL ADHESIVES, INC. (Continued)

U004206500

Release Detection Comments: RDTank: Manual Tank Gauging; Tnk Tightness Testing; Statistical

Inventory Reconciliation / RDLine:

Not reported Piping Configuration: Piping Configuration Comments: Not reported Piping Styles: S - Suction BM - Bare Metal Piping Constructions:

Piping Construction Comments: Bare Steel; Cathodically Protecte

Piping Corrosion Protections: OTH - Other (explain)

Piping Corrosion Protection Comments: Not reported

Piping Release Detections: OTH - Other(explain)

Piping Release Detection Comments: Not reported Spill Prevention Manholes: NP - None Present

Spill Prevention Manhole Comments: No

OverFill Prevention: Not reported OverFill Prevention Comment: OverFill Spill: No Comments: Not reported

Tank Number: T00007

REM - Removed Status:

UST Capacity: 2000 Tank Content: Unknown 07/01/1960 Installation Date: Construction: BM - Bare Metal Date Last Used: 11/01/1979 Date TCL Closed: Not reported Date Removed: 06/21/1995 CAS Number: **ACETONE** Abandoned Approved: Not reported Regulated: YES Sensitive Area: NO

Date Of Sensitivity: Not reported **UST Configurations:** Not reported Construction Comments: Steel Corrosion Protections: Not reported Not reported **Corrosion Protection Comments:**

AMO - Alternative Method (Other, explain) Primary Release Detection:

Secondary Release Detection: Not reported Release Detection Comments: RDTank: / RDLine: Piping Configuration: Not reported **Piping Configuration Comments:** Not reported S - Suction Piping Styles: Piping Constructions: BM - Bare Metal

Piping Construction Comments: Bare Steel; Cathodically Protecte

OTH - Other (explain) Piping Corrosion Protections: Piping Corrosion Protection Comments: Not reported

Piping Release Detections: OTH - Other(explain) Piping Release Detection Comments: Not reported Spill Prevention Manholes: NP - None Present

Spill Prevention Manhole Comments: No

OverFill Prevention: Not reported OverFill Prevention Comment: OverFill Spill: No Not reported Comments:

Tank Number: T00008

Status: REM - Removed

Distance Elevation Site

ion Site Database(s) EPA ID Number

IMPERIAL ADHESIVES, INC. (Continued)

U004206500

EDR ID Number

UST Capacity: 2000 Tank Content: Not reported 07/01/1960 Installation Date: BM - Bare Metal Construction: Date Last Used: 11/01/1979 Date TCL Closed: Not reported Date Removed: 06/21/1995 CAS Number: Not reported Not reported Abandoned Approved: Regulated: YES Sensitive Area: NO

Date Of Sensitivity:
UST Configurations:
Construction Comments:
Corrosion Protections:
Corrosion Protection Comments:
Not reported
Not reported
Not reported

Primary Release Detection: AMO - Alternative Method (Other, explain)

Secondary Release Detection:
Release Detection Comments:
Piping Configuration:
Piping Configuration Comments:
Piping Styles:
Piping Styles:
Not reported
Not reported
S - Suction
Piping Constructions:
BM - Bare Metal

Piping Construction Comments: Bare Steel; Cathodically Protecte

Piping Corrosion Protections: OTH - Other (explain)

Piping Corrosion Protection Comments: Not reported

Piping Release Detections: OTH - Other(explain)
Piping Release Detection Comments: Not reported
Spill Prevention Manholes: NP - None Present

Spill Prevention Manhole Comments: No

OverFill Prevention: Not reported
OverFill Prevention Comment: OverFill Spill: No
Comments: Not reported

Tank Number: T00009
Status: REM - Removed

 UST Capacity:
 8000

 Tank Content:
 Unknown

 Installation Date:
 07/01/1974

 Construction:
 BM - Bare Metal

 Date Last Used:
 05/01/1985

 Date TCL Closed:
 Not reported

 Date Removed:
 09/20/1993

CAS Number: TRICHLOROETHANE

Abandoned Approved:

Regulated:

Sensitive Area:

NO

Not reported
YES

NO

Date Of Sensitivity:

UST Configurations:

Construction Comments:

Corrosion Protections:

Corrosion Protection Comments:

Not reported
Not reported
Not reported
Not reported

Primary Release Detection: AMO - Alternative Method (Other, explain)

Secondary Release Detection:
Release Detection Comments:
Piping Configuration:

Not reported
RDTank: / RDLine:
Not reported

Direction

Elevation Site Database(s) EPA ID Number

IMPERIAL ADHESIVES, INC. (Continued)

U004206500

EDR ID Number

Piping Configuration Comments: Not reported Piping Styles: S - Suction Piping Constructions: BM - Bare Metal

Piping Construction Comments: Bare Steel; Cathodically Protecte

Piping Corrosion Protections: OTH - Other (explain)

Piping Corrosion Protection Comments: Not reported

Piping Release Detections: OTH - Other(explain)
Piping Release Detection Comments: Not reported
Spill Prevention Manholes: NP - None Present

Spill Prevention Manhole Comments: No

OverFill Prevention: Not reported
OverFill Prevention Comment: OverFill Spill: No
Comments: Not reported

Tank Number: T00010

Status: REM - Removed

 UST Capacity:
 10000

 Tank Content:
 Unknown

 Installation Date:
 07/01/1974

 Construction:
 BM - Bare Metal

 Date Last Used:
 06/21/1995

 Date TCL Closed:
 Not reported

 Date Removed:
 06/21/1995

CAS Number: TRICHLOROETHANE

Abandoned Approved: Not reported Regulated: YES Sensitive Area: NO

Date Of Sensitivity:

UST Configurations:

Construction Comments:

Corrosion Protections:

Corrosion Protection Comments:

Not reported

Not reported

Not reported

Not reported

Primary Release Detection: AMSIR - Alternative Method (SIR)

Secondary Release Detection: Not reported

Release Detection Comments: RDTank: Manual Tank Gauging; Tnk Tightness Testing; Statistical

Inventory Reconciliation / RDLine:

Piping Configuration:

Piping Configuration Comments:

Piping Styles:

Piping Constructions:

Not reported

Not reported

Not reported

BM - Bare Metal

Piping Construction Comments: Bare Steel; Cathodically Protecte

Piping Corrosion Protections: OTH - Other (explain)

Piping Corrosion Protection Comments: Not reported

Piping Release Detections: OTH - Other(explain)
Piping Release Detection Comments: Not reported
Spill Prevention Manholes: NP - None Present

Spill Prevention Manhole Comments: No

OverFill Prevention: Not reported
OverFill Prevention Comment: OverFill Spill: No
Comments: Not reported

Tank Number: T00011

Status: REM - Removed

UST Capacity: 2000

Tank Content: Hazardous Substance

MAP FINDINGS Map ID

Direction Distance Elevation

Site Database(s) **EPA ID Number**

IMPERIAL ADHESIVES, INC. (Continued)

U004206500

EDR ID Number

Installation Date: 01/01/1960 BM - Bare Metal Construction: Date Last Used: 01/01/1993 Date TCL Closed: Not reported Date Removed: 09/29/2001 CAS Number: 64742-42-89-8 Abandoned Approved: Not reported Regulated: YES Sensitive Area: NO

Date Of Sensitivity: Not reported **UST Configurations:** Not reported

Construction Comments: Epoxy/Asphalt Coated Steel

Corrosion Protections: Not reported **Corrosion Protection Comments:** Not reported

Primary Release Detection: AMO - Alternative Method (Other, explain)

Secondary Release Detection: Not reported Release Detection Comments: RDTank: / RDLine: Piping Configuration: Not reported Piping Configuration Comments: Not reported Piping Styles: P - Pressure Piping Constructions: BM - Bare Metal Piping Construction Comments: Bare Steel

Piping Corrosion Protections:

OTH - Other (explain) Piping Corrosion Protection Comments: Not reported

Piping Release Detections:

OTH - Other(explain) Piping Release Detection Comments: Not reported Spill Prevention Manholes: OTH - Other (Explain)

Spill Prevention Manhole Comments: Not reported OverFill Prevention: Not reported OverFill Prevention Comment: Not reported Comments: Not reported

Tank Number: T00012

REM - Removed Status:

UST Capacity: 2000

Tank Content: Hazardous Substance

Installation Date: 01/01/1960 Construction: BM - Bare Metal Date Last Used: 01/01/1993 Not reported Date TCL Closed: 09/29/2001 Date Removed: CAS Number: 108-88-3 Abandoned Approved: Not reported Regulated: YES Sensitive Area: NO

Date Of Sensitivity: Not reported **UST Configurations:** Not reported **Construction Comments:** Bare Steel Not reported Corrosion Protections: Corrosion Protection Comments: Not reported

Primary Release Detection: AMO - Alternative Method (Other, explain)

Secondary Release Detection: Not reported Release Detection Comments: RDTank: / RDLine: Piping Configuration: Not reported **Piping Configuration Comments:** Not reported Piping Styles: P - Pressure

Direction Distance Elevation

vation Site Database(s) EPA ID Number

IMPERIAL ADHESIVES, INC. (Continued)

U004206500

EDR ID Number

Piping Constructions: BM - Bare Metal Piping Construction Comments: Bare Steel

Piping Corrosion Protections: OTH - Other (explain)

Piping Corrosion Protection Comments: Not reported

Piping Release Detections: OTH - Other(explain)

Piping Release Detection Comments: Not reported

Spill Prevention Manholes: OTH - Other (Explain)

Spill Prevention Manhole Comments:

OverFill Prevention:

OverFill Prevention Comment:

OverFill Prevention Comment:

Comments:

Not reported

Not reported

Not reported

Tank Number: T00013

Status: REM - Removed

UST Capacity: 2000

Tank Content: Hazardous Substance

Installation Date: 01/01/1960 Construction: BM - Bare Metal Date Last Used: 01/01/1993 Date TCL Closed: Not reported Date Removed: 09/29/2001 108-88-3 CAS Number: Abandoned Approved: Not reported Regulated: YES Sensitive Area: NO

Date Of Sensitivity:
UST Configurations:
Construction Comments:
Corrosion Protections:
Corrosion Protection Comments:
Not reported
Not reported
Not reported

Primary Release Detection: AMO - Alternative Method (Other, explain)

Secondary Release Detection:
Release Detection Comments:
Piping Configuration:
Piping Configuration Comments:
Piping Styles:
Piping Constructions:
Piping Construction Comments:
Piping Construction Comments:
Piping Construction Comments:

Not reported
Not reported
P - Pressure
P - Pressure
BM - Bare Metal
Bare Steel

Piping Corrosion Protections: OTH - Other (explain)

Piping Corrosion Protection Comments: Not reported

Piping Release Detections: OTH - Other(explain)

Piping Release Detection Comments: Not reported

Spill Prevention Manholes: OTH - Other (Explain)

Spill Prevention Manhole Comments:

OverFill Prevention:

OverFill Prevention Comment:

Not reported
Not reported
Not reported
Not reported

MAP FINDINGS Map ID

Direction Distance

EDR ID Number Elevation Site Database(s) **EPA ID Number**

L48 HENKEL CORPORATION (FKA IMPERIAL ADHESIV OH DERR 1000215156 NNE **6315 WIEHE RD** OH SPILLS OHD004251427

1/4-1/2 CINCINNATI, OH 45237 **RCRA NonGen / NLR**

0.326 mi. **FTTS HIST FTTS** 1723 ft. Site 2 of 2 in cluster L

Relative:

Higher

DERR:

Actual: DERR ID: 531001518 634 ft. District: **SWDO**

Lat/Long: 39.1891 -84.4527 Site Assessment Program: Decode for ActivitySite Assessment

SPILLS:

Spill No .: 9412-31-5400 Spill Number: 5400 Spill Month/Year: 12/1994 Date Spill Reported: 12/28/1994 Reporter Name: SALLY BUCK

Confidential: No District Code: SW

Employee Number: Not reported District C Decode: South West Product Spilled Name: MEK

1,1 TRICLORE Product Spilled Name: Product Spilled Name: **ACETONE** Product Spilled Name: LACOLENE Product Spilled Name: HEPTANE Lat/Long: Not reported

RCRA NonGen / NLR:

Date form received by agency: 08/29/2007

Facility name: HENKEL CORPORATION (FKA IMPERIAL ADHESIV

Facility address: 6315 WIEHE RD

CINCINNATI, OH 45237

EPA ID: OHD004251427

Mailing address: 32100 STEPHENSON HWY

MADISON HEIGHTS, MI 48071

Contact: KENNETH MILLS Contact address: 6315 WIEHE RD

CINCINNATI, OH 45237

Contact country: US

(513) 631-0333 Contact telephone: Contact email: Not reported EPA Region: 05 Land type: Private

Classification: Non-Generator

Description: Handler: Non-Generators do not presently generate hazardous waste

Owner/Operator Summary:

Owner/operator name: HENKEL CORPORATION

Owner/operator address: 2200 RENAISSANCE BLVD THE TRIAD - STE 200

GULPH MILLS, PA 19406

Owner/operator country: US

Owner/operator telephone: (610) 270-8100

Legal status: Private **OH CRO**

NY MANIFEST

Direction Distance Elevation

on Site Database(s) EPA ID Number

HENKEL CORPORATION (FKA IMPERIAL ADHESIV (Continued)

1000215156

EDR ID Number

Owner/Operator Type: Owner
Owner/Op start date: 02/01/2005
Owner/Op end date: Not reported

Owner/operator name: HENKEL CORPORATION

Owner/operator address: 2200 RENAISSANCE BLVD THE TRIAD - STE 200

GULPH MILLS, PA 19406

Owner/operator country: US

Owner/operator telephone: (610) 270-8100
Legal status: Private
Owner/Operator Type: Operator
Owner/Op start date: 02/01/2005
Owner/Op end date: Not reported

Handler Activities Summary:

U.S. importer of hazardous waste: No Mixed waste (haz. and radioactive): No Recycler of hazardous waste: No Transporter of hazardous waste: No Treater, storer or disposer of HW: No Underground injection activity: Nο On-site burner exemption: No Furnace exemption: No Used oil fuel burner: No Used oil processor: No User oil refiner: No Used oil fuel marketer to burner: No Used oil Specification marketer: No Used oil transfer facility: No Used oil transporter: No

Historical Generators:

Date form received by agency: 03/09/2006

Site name: HENKEL CORPORATION (FKA IMPERIAL ADHESIV

Classification: Small Quantity Generator

Waste code: D001

. Waste name: IGNITABLE WASTE

. Waste code: D002

Waste name: CORROSIVE WASTE

Waste code: D003

Waste name: REACTIVE WASTE

. Waste code: D005 . Waste name: BARIUM

Waste code: D022

Waste name: CHLOROFORM

Waste code: D035

. Waste name: METHYL ETHYL KETONE

Waste code: F003

. Waste name: THE FOLLOWING SPENT NONHALOGENATED SOLVENTS: XYLENE, ACETONE, ETHYL

Direction Distance Elevation

Site Database(s) EPA ID Number

HENKEL CORPORATION (FKA IMPERIAL ADHESIV (Continued)

1000215156

EDR ID Number

ACETATE, ETHYL BENZENE, ETHYL ETHER, METHYL ISOBUTYL KETONE, N-BUTYL ALCOHOL, CYCLOHEXANONE, AND METHANOL; ALL SPENT SOLVENT MIXTURES/BLENDS CONTAINING, BEFORE USE, ONLY THE ABOVE SPENT NONHALOGENATED SOLVENTS; AND ALL SPENT SOLVENT MIXTURES/BLENDS CONTAINING, BEFORE USE, ONE OR MORE OF THE ABOVE NONHALOGENATED SOLVENTS, AND A TOTAL OF TEN PERCENT OR MORE (BY VOLUME) OF ONE OR MORE OF THOSE SOLVENTS LISTED IN F001, F002, F004, AND F005; AND STILL BOTTOMS FROM THE RECOVERY OF THESE SPENT SOLVENTS AND SPENT SOLVENT MIXTURES.

. Waste code: F005

Waste name: THE FOLLOWING SPENT NONHALOGENATED SOLVENTS: TOLUENE, METHYL ETHYL

KETONE, CARBON DISULFIDE, ISOBUTANOL, PYRIDINE, BENZENE,

2-ETHOXYETHANOL, AND 2-NITROPROPANE; ALL SPENT SOLVENT MIXTURES/BLENDS CONTAINING, BEFORE USE, A TOTAL OF TEN PERCENT OR MORE (BY VOLUME) OF ONE OR MORE OF THE ABOVE NONHALOGENATED SOLVENTS OR THOSE SOLVENTS LISTED IN F001, F002, OR F004; AND STILL BOTTOMS FROM THE RECOVERY OF

THESE SPENT SOLVENTS AND SPENT SOLVENT MIXTURES.

Date form received by agency: 02/28/2005

Site name: IMPERIAL ADHESIVES
Classification: Large Quantity Generator

Date form received by agency: 02/23/2004

Site name: IMPERIAL ADHESIVES INC Classification: Large Quantity Generator

. Waste code: D001

. Waste name: IGNITABLE WASTE

. Waste code: D003

Waste name: REACTIVE WASTE

. Waste code: D008 . Waste name: LEAD

Waste code: D035

. Waste name: METHYL ETHYL KETONE

Waste code: D040

. Waste name: TRICHLORETHYLENE

Waste code: F002

Waste name: THE FOLLOWING SPENT HALOGENATED SOLVENTS: TETRACHLOROETHYLENE,

METHYLENE CHLORIDE, TRICHLOROETHYLENE, 1,1,1-TRICHLOROETHANE,

CHLOROBENZENE, 1,1,2-TRICHLORO-1,2,2-TRIFLUOROETHANE,

ORTHO-DICHLOROBENZENE, TRICHLOROFLUOROMETHANE, AND 1,1,2,

TRICHLOROETHANE; ALL SPENT SOLVENT MIXTURES/BLENDS CONTAINING, BEFORE USE, A TOTAL OF TEN PERCENT OR MORE (BY VOLUME) OF ONE OR MORE OF THE ABOVE HALOGENATED SOLVENTS OR THOSE SOLVENTS LISTED IN F001, F004, AND F005; AND STILL BOTTOMS FROM THE RECOVERY OF THESE SPENT SOLVENTS AND

SPENT SOLVENT MIXTURES.

. Waste code: F003

. Waste name: THE FOLLOWING SPENT NONHALOGENATED SOLVENTS: XYLENE, ACETONE, ETHYL

ACETATE, ETHYL BENZENE, ETHYL ETHER, METHYL ISOBUTYL KETONE, N-BUTYL

ALCOHOL, CYCLOHEXANONE, AND METHANOL; ALL SPENT SOLVENT

Direction Distance Elevation

Site Database(s) EPA ID Number

HENKEL CORPORATION (FKA IMPERIAL ADHESIV (Continued)

1000215156

EDR ID Number

MIXTURES/BLENDS CONTAINING, BEFORE USE, ONLY THE ABOVE SPENT NONHALOGENATED SOLVENTS; AND ALL SPENT SOLVENT MIXTURES/BLENDS CONTAINING, BEFORE USE, ONE OR MORE OF THE ABOVE NONHALOGENATED SOLVENTS, AND A TOTAL OF TEN PERCENT OR MORE (BY VOLUME) OF ONE OR MORE OF THOSE SOLVENTS LISTED IN F001, F002, F004, AND F005; AND STILL BOTTOMS FROM THE RECOVERY OF THESE SPENT SOLVENTS AND SPENT SOLVENT MIXTURES.

. Waste code: F005

. Waste name: THE FOLLOWING SPENT NONHALOGENATED SOLVENTS: TOLUENE, METHYL ETHYL

KETONE, CARBON DISULFIDE, ISOBUTANOL, PYRIDINE, BENZENE,

2-ETHOXYETHANOL, AND 2-NITROPROPANE; ALL SPENT SOLVENT MIXTURES/BLENDS CONTAINING, BEFORE USE, A TOTAL OF TEN PERCENT OR MORE (BY VOLUME) OF ONE OR MORE OF THE ABOVE NONHALOGENATED SOLVENTS OR THOSE SOLVENTS LISTED IN F001, F002, OR F004; AND STILL BOTTOMS FROM THE RECOVERY OF

THESE SPENT SOLVENTS AND SPENT SOLVENT MIXTURES.

Waste code: P081

. Waste name: 1,2,3-PROPANETRIOL, TRINITRATE (R) (OR) NITROGLYCERINE (R)

Waste code: P205

Waste name: ZINC, BIS(DIMETHYLCARBAMODITHIOATO-S,S')-, (OR) ZIRAM

Waste code: U092

. Waste name: DIMETHYLAMINE (I) (OR) METHANAMINE, N-METHYL- (I)

. Waste code: U122

. Waste name: FORMALDEHYDE

Date form received by agency: 02/13/2003

Site name: IMPERIAL ADHESIVES, INC. Classification: Large Quantity Generator

Waste code: D001

. Waste name: IGNITABLE WASTE

Waste code: D002

Waste name: CORROSIVE WASTE

Waste code: D003

Waste name: REACTIVE WASTE

Waste code: D008
Waste name: LEAD

Waste code: D035

Waste name: METHYL ETHYL KETONE

Waste code: D040

Waste name: TRICHLORETHYLENE

Waste code: F002

. Waste name: THE FOLLOWING SPENT HALOGENATED SOLVENTS: TETRACHLOROETHYLENE,

METHYLENE CHLORIDE, TRICHLOROETHYLENE, 1,1,1-TRICHLOROETHANE,

CHLOROBENZENE, 1,1,2-TRICHLORO-1,2,2-TRIFLUOROETHANE,

ORTHO-DICHLOROBENZENE, TRICHLOROFLUOROMETHANE, AND 1,1,2,

TRICHLOROETHANE; ALL SPENT SOLVENT MIXTURES/BLENDS CONTAINING, BEFORE

Map ID MAP FINDINGS
Direction

Distance Elevation Site

Site Database(s) EPA ID Number

HENKEL CORPORATION (FKA IMPERIAL ADHESIV (Continued)

1000215156

EDR ID Number

USE, A TOTAL OF TEN PERCENT OR MORE (BY VOLUME) OF ONE OR MORE OF THE ABOVE HALOGENATED SOLVENTS OR THOSE SOLVENTS LISTED IN F001, F004, AND F005; AND STILL BOTTOMS FROM THE RECOVERY OF THESE SPENT SOLVENTS AND SPENT SOLVENT MIXTURES.

. Waste code: F003

. Waste name: THE FOLLOWING SPENT NONHALOGENATED SOLVENTS: XYLENE, ACETONE, ETHYL

ACETATE, ETHYL BENZENE, ETHYL ETHER, METHYL ISOBUTYL KETONE, N-BUTYL

ALCOHOL, CYCLOHEXANONE, AND METHANOL; ALL SPENT SOLVENT MIXTURES/BLENDS CONTAINING, BEFORE USE, ONLY THE ABOVE SPENT NONHALOGENATED SOLVENTS; AND ALL SPENT SOLVENT MIXTURES/BLENDS CONTAINING, BEFORE USE, ONE OR MORE OF THE ABOVE NONHALOGENATED SOLVENTS, AND A TOTAL OF TEN PERCENT OR MORE (BY VOLUME) OF ONE OR MORE OF THOSE SOLVENTS LISTED IN F001, F002, F004, AND F005; AND STILL BOTTOMS FROM THE RECOVERY OF THESE SPENT SOLVENTS AND SPENT SOLVENT

MIXTURES.

Waste code: F005

Waste name: THE FOLLOWING SPENT NONHALOGENATED SOLVENTS: TOLUENE, METHYL ETHYL

KETONE, CARBON DISULFIDE, ISOBUTANOL, PYRIDINE, BENZENE,

2-ETHOXYETHANOL, AND 2-NITROPROPANE; ALL SPENT SOLVENT MIXTURES/BLENDS CONTAINING, BEFORE USE, A TOTAL OF TEN PERCENT OR MORE (BY VOLUME) OF ONE OR MORE OF THE ABOVE NONHALOGENATED SOLVENTS OR THOSE SOLVENTS

LISTED IN F001, F002, OR F004; AND STILL BOTTOMS FROM THE RECOVERY OF

THESE SPENT SOLVENTS AND SPENT SOLVENT MIXTURES.

Waste code: P081

. Waste name: 1,2,3-PROPANETRIOL, TRINITRATE (R) (OR) NITROGLYCERINE (R)

Waste code: P205

. Waste name: ZINC, BIS(DIMETHYLCARBAMODITHIOATO-S,S')-, (OR) ZIRAM

Waste code: U092

Waste name: DIMETHYLAMINE (I) (OR) METHANAMINE, N-METHYL- (I)

Waste code: U122

Waste name: FORMALDEHYDE

Date form received by agency: 11/07/2002

Site name: IMPERIAL ADHESIVES INC Classification: Large Quantity Generator

. Waste code: D001

Waste name: IGNITABLE WASTE

Waste code: D008 Waste name: LEAD

Waste code: D035

Waste name: METHYL ETHYL KETONE

. Waste code: D040

. Waste name: TRICHLORETHYLENE

. Waste code: F002

. Waste name: THE FOLLOWING SPENT HALOGENATED SOLVENTS: TETRACHLOROETHYLENE,

METHYLENE CHLORIDE, TRICHLOROETHYLENE, 1,1,1-TRICHLOROETHANE,

Map ID MAP FINDINGS
Direction

Distance Elevation

evation Site Database(s) EPA ID Number

HENKEL CORPORATION (FKA IMPERIAL ADHESIV (Continued)

1000215156

EDR ID Number

CHLOROBENZENE, 1,1,2-TRICHLORO-1,2,2-TRIFLUOROETHANE, ORTHO-DICHLOROBENZENE, TRICHLOROFLUOROMETHANE, AND 1,1,2, TRICHLOROETHANE; ALL SPENT SOLVENT MIXTURES/BLENDS CONTAINING, BEFORE USE, A TOTAL OF TEN PERCENT OR MORE (BY VOLUME) OF ONE OR MORE OF THE ABOVE HALOGENATED SOLVENTS OR THOSE SOLVENTS LISTED IN F001, F004, AND F005; AND STILL BOTTOMS FROM THE RECOVERY OF THESE SPENT SOLVENTS AND SPENT SOLVENT MIXTURES.

. Waste code: F003

Waste name: THE FOLLOWING SPENT NONHALOGENATED SOLVENTS: XYLENE, ACETONE, ETHYL

ACETATE, ETHYL BENZENE, ETHYL ETHER, METHYL ISOBUTYL KETONE, N-BUTYL

ALCOHOL, CYCLOHEXANONE, AND METHANOL; ALL SPENT SOLVENT MIXTURES/BLENDS CONTAINING, BEFORE USE, ONLY THE ABOVE SPENT NONHALOGENATED SOLVENTS; AND ALL SPENT SOLVENT MIXTURES/BLENDS CONTAINING, BEFORE USE, ONE OR MORE OF THE ABOVE NONHALOGENATED SOLVENTS, AND A TOTAL OF TEN PERCENT OR MORE (BY VOLUME) OF ONE OR MORE OF THOSE SOLVENTS LISTED IN F001, F002, F004, AND F005; AND STILL BOTTOMS FROM THE RECOVERY OF THESE SPENT SOLVENTS AND SPENT SOLVENT

Waste code: F005

MIXTURES.

Waste name: THE FOLLOWING SPENT NONHALOGENATED SOLVENTS: TOLUENE, METHYL ETHYL

KETONE, CARBON DISULFIDE, ISOBUTANOL, PYRIDINE, BENZENE,

2-ETHOXYETHANOL, AND 2-NITROPROPANE; ALL SPENT SOLVENT MIXTURES/BLENDS CONTAINING, BEFORE USE, A TOTAL OF TEN PERCENT OR MORE (BY VOLUME) OF ONE OR MORE OF THE ABOVE NONHALOGENATED SOLVENTS OR THOSE SOLVENTS LISTED IN F001. F002. OR F004: AND STILL BOTTOMS FROM THE RECOVERY OF

THESE SPENT SOLVENTS AND SPENT SOLVENT MIXTURES.

. Waste code: U092

. Waste name: DIMETHYLAMINE (I) (OR) METHANAMINE, N-METHYL- (I)

Date form received by agency: 01/19/2000

Site name: IMPERIAL ADHESIVES INC. Classification: Large Quantity Generator

Date form received by agency: 02/26/1998

Site name: IMPERIAL ADHESIVES INC. Classification: Large Quantity Generator

Date form received by agency: 02/28/1996

Site name: IMPERIAL ADHESIVES INC. Classification: Large Quantity Generator

Date form received by agency: 02/28/1994

Site name: IMPERIAL ADHESIVES, INC. Classification: Large Quantity Generator

Date form received by agency: 01/25/1993

Site name: IMPERIAL ADHESIVES INC Classification: Large Quantity Generator

. Waste code: D000
. Waste name: Not Defined

Waste code: D001

. Waste name: IGNITABLE WASTE

Direction Distance

Elevation Site Database(s) EPA ID Number

HENKEL CORPORATION (FKA IMPERIAL ADHESIV (Continued)

1000215156

EDR ID Number

. Waste code: D035

Waste name: METHYL ETHYL KETONE

. Waste code: F002

. Waste name: THE FOLLOWING SPENT HALOGENATED SOLVENTS: TETRACHLOROETHYLENE,

METHYLENE CHLORIDE, TRICHLOROETHYLENE, 1,1,1-TRICHLOROETHANE,

CHLOROBENZENE, 1,1,2-TRICHLORO-1,2,2-TRIFLUOROETHANE,

ORTHO-DICHLOROBENZENE, TRICHLOROFLUOROMETHANE, AND 1,1,2,

TRICHLOROETHANE; ALL SPENT SOLVENT MIXTURES/BLENDS CONTAINING, BEFORE USE, A TOTAL OF TEN PERCENT OR MORE (BY VOLUME) OF ONE OR MORE OF THE ABOVE HALOGENATED SOLVENTS OR THOSE SOLVENTS LISTED IN F001, F004, AND F005; AND STILL BOTTOMS FROM THE RECOVERY OF THESE SPENT SOLVENTS AND

SPENT SOLVENT MIXTURES.

Waste code: F003

. Waste name: THE FOLLOWING SPENT NONHALOGENATED SOLVENTS: XYLENE, ACETONE, ETHYL

ACETATE, ETHYL BENZENE, ETHYL ETHER, METHYL ISOBUTYL KETONE, N-BUTYL

ALCOHOL, CYCLOHEXANONE, AND METHANOL; ALL SPENT SOLVENT MIXTURES/BLENDS CONTAINING, BEFORE USE, ONLY THE ABOVE SPENT NONHALOGENATED SOLVENTS; AND ALL SPENT SOLVENT MIXTURES/BLENDS CONTAINING, BEFORE USE, ONE OR MORE OF THE ABOVE NONHALOGENATED SOLVENTS, AND A TOTAL OF TEN PERCENT OR MORE (BY VOLUME) OF ONE OR MORE OF THOSE SOLVENTS LISTED IN F001, F002, F004, AND F005; AND STILL BOTTOMS FROM THE RECOVERY OF THESE SPENT SOLVENTS AND SPENT SOLVENT

MIXTURES.

. Waste code: F005

. Waste name: THE FOLLOWING SPENT NONHALOGENATED SOLVENTS: TOLUENE, METHYL ETHYL

KETONE, CARBON DISULFIDE, ISOBUTANOL, PYRIDINE, BENZENE,

2-ETHOXYETHANOL, AND 2-NITROPROPANE; ALL SPENT SOLVENT MIXTURES/BLENDS CONTAINING, BEFORE USE, A TOTAL OF TEN PERCENT OR MORE (BY VOLUME) OF ONE OR MORE OF THE ABOVE NONHALOGENATED SOLVENTS OR THOSE SOLVENTS LISTED IN F001, F002, OR F004; AND STILL BOTTOMS FROM THE RECOVERY OF

THESE SPENT SOLVENTS AND SPENT SOLVENT MIXTURES.

. Waste code: U112

. Waste name: ACETIC ACID, ETHYL ESTER (I) (OR) ETHYL ACETATE (I)

Date form received by agency: 01/28/1992

Site name: IMPERIAL ADHESIVES INC.
Classification: Large Quantity Generator

Date form received by agency: 01/23/1990

Site name: IMPERIAL ADHESIVES INC Classification: Large Quantity Generator

Facility Has Received Notices of Violations:

Regulation violated: SR - 3745-65-33(B)
Area of violation: Generators - Pre-transport

Date violation determined: 07/05/2001
Date achieved compliance: 10/03/2001
Violation lead agency: State

Enforcement action: WRITTEN INFORMAL

Enforcement action date: 07/16/2001
Enf. disposition status: Not reported
Enf. disp. status date: Not reported
Enforcement lead agency: State

Direction Distance

Elevation Site Database(s) EPA ID Number

HENKEL CORPORATION (FKA IMPERIAL ADHESIV (Continued)

1000215156

EDR ID Number

Proposed penalty amount: Not reported Final penalty amount: Not reported Paid penalty amount: Not reported

Regulation violated: SR - 3745-52-34

Area of violation: Generators - Pre-transport

Date violation determined: 07/25/1991
Date achieved compliance: 09/11/1991
Violation lead agency: State

Enforcement action: WRITTEN INFORMAL

Enforcement action date: 08/01/1991
Enf. disposition status: Not reported
Enf. disp. status date: Not reported
Enforcement lead agency: State
Proposed penalty amount: Not reported
Final penalty amount: Not reported
Paid penalty amount: Not reported

Evaluation Action Summary:

Evaluation date: 11/19/2007

Evaluation: FOCUSED COMPLIANCE INSPECTION

Area of violation: Not reported Date achieved compliance: Not reported Evaluation lead agency: State

Evaluation date: 07/20/2007

Evaluation: FOCUSED COMPLIANCE INSPECTION

Area of violation:

Date achieved compliance:

Evaluation lead agency:

Not reported

Not reported

State

Evaluation date: 07/05/2001

Evaluation: COMPLIANCE EVALUATION INSPECTION ON-SITE

Area of violation: Generators - Pre-transport

Date achieved compliance: 10/03/2001 Evaluation lead agency: State

Evaluation date: 12/19/1996

Evaluation: COMPLIANCE EVALUATION INSPECTION ON-SITE

Area of violation:
Date achieved compliance:
Evaluation lead agency:
Not reported
State

Evaluation date: 07/25/1991

Evaluation: COMPLIANCE EVALUATION INSPECTION ON-SITE

Area of violation: Generators - Pre-transport

Date achieved compliance: 09/11/1991 Evaluation lead agency: State

FTTS INSP:

Inspection Number: 1998071518021 4

Region: 05
Inspection Date: 07/15/98
Inspector: BONACE
Violation occurred: No

Investigation Type: Section 13 Importer Inspection Investigation Reason: Neutral Scheme, State

MAP FINDINGS Map ID

Direction Distance

Elevation Site Database(s) **EPA ID Number**

HENKEL CORPORATION (FKA IMPERIAL ADHESIV (Continued)

1000215156

EDR ID Number

Legislation Code: **TSCA** Facility Function: Manufacturer

Inspection Number: 1998071518021 3

Region: 05 Inspection Date: 07/15/98 **BONACE** Inspector: Violation occurred: Yes

Investigation Type: Section 12 Export Investigation Reason: Neutral Scheme, Region

Legislation Code: **TSCA** Facility Function: Manufacturer

Inspection Number: 1998071518021 2

Region: Inspection Date: 07/15/98 Inspector: **BONACE**

Violation occurred: No

Investigation Type: Section 8 Confidential Inspections Investigation Reason: Neutral Scheme, Region

Legislation Code: **TSCA**

Facility Function: Manufacturer

1998071518021 1 Inspection Number:

Region: 05

Inspection Date: 07/15/98 **BONACE** Inspector:

Violation occurred: No

Section 5 Premanufacture Notice Investigation Type:

Neutral Scheme, Region Investigation Reason:

Legislation Code: **TSCA** Facility Function: Manufacturer

HIST FTTS INSP:

1998071518021 2 Inspection Number:

Region:

Inspection Date: Not reported **BONACE** Inspector:

Violation occurred: No

Investigation Type: Section 8 Confidential Inspections

Investigation Reason: Neutral Scheme, Region

Legislation Code: **TSCA** Facility Function: Manufacturer

1998071518021 4 Inspection Number:

Region: 05

Inspection Date: Not reported **BONACE** Inspector: No Violation occurred:

Investigation Type: Section 13 Importer Inspection Investigation Reason: Neutral Scheme, State

Legislation Code: TSCA Manufacturer Facility Function:

Inspection Number: 1998071518021 3

Region: 05

Direction Distance

Elevation Site Database(s) EPA ID Number

HENKEL CORPORATION (FKA IMPERIAL ADHESIV (Continued)

1000215156

EDR ID Number

Inspection Date: Not reported Inspector: BONACE Violation occurred: Yes

Investigation Type: Section 12 Export
Investigation Reason: Neutral Scheme, Region

Legislation Code: TSCA Facility Function: Manufacturer

Inspection Number: 1998071518021 1

Region: 05

Inspection Date: Not reported BONACE Violation occurred: No

Investigation Type: Section 5 Premanufacture Notice

Investigation Reason: Neutral Scheme, Region

Legislation Code: TSCA Facility Function: Manufacturer

CRO:

Facility Id: 2143 SIC Code: 32551 03/12/2007 30/45 Date: 90 Day Date: 06/14/2007 Holder Of 1st Mortgage/Fiduciary Date: Not reported Most Recent Inspection Date: Not reported Date Finished CRO: Not reported RCRA EPA ID: OHD004251

NY MANIFEST:

EPA ID: OHD004251427

Country: USA

Location Address 1: 6315 WIEHE ROAD
Location Address 2: Not reported
Location City: CINCINNATI
Location State: OH
Location Zip Code: 45237
Location Zip Code 4: Not reported

Mailing Info:

Name: IMPERIAL ADHESIVES

Contact: DAN NOE

Address: 6315 WIEHE ROAD
City/State/Zip: CINCINNATI, OH 45237

Country: USA

Phone: 513-351-1300

Manifest:

Document ID: NYB9465381

Manifest Status: Not reported
Trans1 State ID: Not reported
Trans2 State ID: Not reported
Generator Ship Date: 06/05/2002
Trans1 Recv Date: 06/05/2002
Trans2 Recv Date: 06/10/2002

Direction Distance

Elevation Site Database(s) EPA ID Number

HENKEL CORPORATION (FKA IMPERIAL ADHESIV (Continued)

1000215156

EDR ID Number

 TSD Site Recv Date:
 06/17/2002

 Part A Recv Date:
 Not reported

 Part B Recv Date:
 Not reported

 Generator EPA ID:
 OHD004251427

 Trans1 EPA ID:
 OHD074700311

 Trans2 EPA ID:
 OHD000000539

 TSDF ID:
 NYD049836679

Waste Code: B002 - PETROLEUM OIL WITH 50 BUT < 500 PPM PCB

Quantity: 01700

Units: K - Kilograms (2.2 pounds)

Number of Containers: 007

Container Type: DM - Metal drums, barrels

Handling Method: B Incineration, heat recovery, burning.

Specific Gravity: 01.00 Year: 2002

Document ID: NYB9465291 Manifest Status: Not reported Trans1 State ID: Not reported Trans2 State ID: 3170A1 Generator Ship Date: 11/09/2001 Trans1 Recy Date: 11/09/2001 Trans2 Recv Date: 11/19/2001 TSD Site Recv Date: 11/20/2001 Part A Recv Date: Not reported Part B Recv Date: Not reported Generator EPA ID: OHD004251427 Trans1 EPA ID: OHD074700311 Trans2 EPA ID: NYD046765574 TSDF ID: NYD049836679

Waste Code: B002 - PETROLEUM OIL WITH 50 BUT < 500 PPM PCB

Quantity: 00998

Units: K - Kilograms (2.2 pounds)

Number of Containers: 004

Container Type: DM - Metal drums, barrels

Handling Method: B Incineration, heat recovery, burning.

Specific Gravity: 01.00 Year: 2001

Document ID: NYG1162566 Manifest Status: Not reported Trans1 State ID: Not reported Trans2 State ID: AD76865NY 07/22/2002 Generator Ship Date: Trans1 Recv Date: 07/22/2002 Trans2 Recv Date: 07/31/2002 TSD Site Recv Date: 08/02/2002 Part A Recv Date: Not reported Part B Recv Date: Not reported Generator EPA ID: OHD004251427 Trans1 EPA ID: OHD074700311 Trans2 EPA ID: NYD982792814 TSDF ID: NYD049836679

Waste Code: B002 - PETROLEUM OIL WITH 50 BUT < 500 PPM PCB

Quantity: 00660

MAP FINDINGS Map ID

Direction Distance

Elevation Site Database(s) **EPA ID Number**

HENKEL CORPORATION (FKA IMPERIAL ADHESIV (Continued)

1000215156

EDR ID Number

Units: K - Kilograms (2.2 pounds)

003 Number of Containers:

Container Type: DM - Metal drums, barrels

Handling Method: B Incineration, heat recovery, burning.

Specific Gravity: 01.00 2002 Year:

49 **SEYMOUR / JORDAN CROSSING (LEMONADE)** NW

US BROWNFIELDS 1016447352

> **FINDS** N/A

1931 SEYMOUR RAOD CINCINNATI, OH 45237

1/4-1/2 0.355 mi. 1875 ft.

US BROWNFIELDS: Relative:

Lower Recipient name: Port of Greater Cincinnati Development Authority

Grant type: Assessment

Actual: Property name: SEYMOUR / JORDAN CROSSING (LEMONADE) 579 ft.

Property #: Not reported

Parcel size: .5

Property Description: Not reported Latitude: 39.1863 Longitude: -84.46025

Address Matching-House Number HCM label:

Map scale: Not reported

Point of reference: Entrance Point of a Facility or Station North American Datum of 1983 Datum:

ACRES property ID: 164441 Start date: Not reported Not reported Completed date: Acres cleaned up: Not reported Cleanup funding: Not reported Cleanup funding source: Not reported Assessment funding: 35675

US EPA - Brownfields Assessment Cooperative Agreement Assessment funding source:

Redevelopment funding: Not reported Redev. funding source: Not reported Redev. funding entity name: Not reported Redevelopment start date: Not reported Assessment funding entity: **EPA**

Cleanup funding entity: Not reported

Grant type:

Accomplishment type: Phase II Environmental Assessment

Accomplishment count:

Cooperative agreement #: 00E00392 Ownership entity: Private Current owner: Not reported

Did owner change: Cleanup required: Yes Video available: No Photo available: No Institutional controls required:

IC Category proprietary controls: Not reported IC cat. info. devices: Not reported IC cat. gov. controls: Not reported IC cat. enforcement permit tools: Not reported IC in place date: Not reported

IC in place: No

State/tribal program date: Not reported Map ID MAP FINDINGS Direction

Distance Elevation Site

Database(s)

SEYMOUR / JORDAN CROSSING (LEMONADE) (Continued)

1016447352

EDR ID Number

EPA ID Number

State/tribal program ID: Not reported State/tribal NFA date: Not reported Not reported Air contaminated: Not reported Air cleaned: Asbestos found: Not reported Asbestos cleaned: Not reported Controled substance found: Not reported Not reported Controled substance cleaned: Drinking water affected: Not reported Drinking water cleaned: Not reported

Groundwater affected:

Groundwater cleaned: Not reported Lead contaminant found: Not reported Lead cleaned up: Not reported No media affected: Not reported Unknown media affected: Not reported Other cleaned up: Not reported Other metals found: Not reported Other metals cleaned: Not reported Other contaminants found: Not reported Other contams found description: Not reported PAHs found: Not reported PAHs cleaned up: Not reported PCBs found: Not reported PCBs cleaned up: Not reported Petro products found:

Petro products cleaned: Not reported Sediments found: Not reported Sediments cleaned: Not reported

Soil affected:

Soil cleaned up: Not reported Surface water cleaned: Not reported VOCs found: Not reported VOCs cleaned: Not reported Not reported Cleanup other description: Num. of cleanup and re-dev. jobs: Not reported Past use greenspace acreage: Not reported Past use residential acreage: Not reported Past use commercial acreage: Not reported Past use industrial acreage: Not reported Not reported Future use greenspace acreage: Not reported Future use residential acreage: Future use commercial acreage: Not reported Not reported Future use industrial acreage: Not reported Greenspace acreage and type:

Superfund Fed. landowner flag:

Arsenic cleaned up: Not reported Cadmium cleaned up: Not reported Chromium cleaned up: Not reported Not reported Copper cleaned up: Iron cleaned up: Not reported mercury cleaned up: Not reported nickel cleaned up: Not reported Not reported No clean up: Pesticides cleaned up: Not reported Selenium cleaned up: Not reported SVOCs cleaned up: Not reported

Direction Distance

EDR ID Number Elevation Site Database(s) **EPA ID Number**

SEYMOUR / JORDAN CROSSING (LEMONADE) (Continued)

1016447352

Unknown clean up: Not reported Not reported Arsenic contaminant found: Not reported Cadmium contaminant found: Chromium contaminant found: Not reported Copper contaminant found: Not reported Not reported Iron contaminant found: Not reported Mercury contaminant found: Not reported Nickel contaminant found: Not reported No contaminant found: Pesticides contaminant found: Not reported Not reported Selenium contaminant found: Not reported SVOCs contaminant found: Unknown contaminant found: Not reported Future Use: Multistory Not reported Media affected Bluiding Material: Not reported Media affected indoor air: Not reported Building material media cleaned up: Not reported Indoor air media cleaned up: Not reported Unknown media cleaned up: Not reported Past Use: Multistory Not reported

FINDS:

Registry ID: 110056253584

Environmental Interest/Information System

US EPA Assessment, Cleanup and Redevelopment Exchange System (ACRES)

is an federal online database for Brownfields Grantees to

electronically submit data directly to EPA.

SEYMOUR SHELL U000892402 M50 OH LUST NW 1900 SEYMOUR **OH UST** N/A **OH ARCHIVE UST** 1/4-1/2 CINCINNATI, OH 45237

0.409 mi.

2160 ft. Site 1 of 2 in cluster M

LUST: Relative:

Release Number: 31001170-N00001 Lower

09/28/1990 Release Date: Facility Status: Inactive

Actual: 584 ft.

LTF Status: 6 Closure of regulated UST FR Status: NFA: No Further Action

Priority:

Review Date: 04/23/1997

Class: Viable Responsible Party has been identified

Release Number: 31001170-N00002 Release Date: 11/10/2004 Facility Status: Inactive

LTF Status: 6 Closure of regulated UST FR Status: **NFA: No Further Action**

Priority:

Review Date: 04/28/2005

Class: Viable Responsible Party has been identified

Release Number: 31001170-N00003

Direction Distance

Elevation Site Database(s) EPA ID Number

SEYMOUR SHELL (Continued)

Release Date: 11/09/2005 Facility Status: Inactive

LTF Status: 1 SUS/CON from regulated UST FR Status: NFA: No Further Action

Priority: 2

Review Date: 05/06/2015

Class: Viable Responsible Party has been identified

UST:

Facility Id: 31001170
Facility Type: Gas Station

Owner Name: SPRING GROVE ENTERPRISES, LLC

Owner Address: 1900 SEYMOUR AVE

Owner City/State/Zip: 45237

Tank Number: T00001

Status: CIU - Currently In Use

UST Capacity: 8000
Tank Content: Gasoline
Installation Date: 12/01/1971

Construction: FRP-Fiberglass Reinforced Plastic

Date Last Used:

Date TCL Closed:

Not reported

Date Removed:

CAS Number:

Abandoned Approved:

Regulated:

Sensitive Area:

Date Cof Sensitivity:

Not reported

Not reported

Not reported

Not reported

Not reported

Not reported

Date Of Sensitivity:
UST Configurations:
Construction Comments:
Not reported
Not reported

Corrosion Protections: NR - None Required by Rule

Corrosion Protection Comments: Not reported

Primary Release Detection: ATG - Automatic Tank Gauging

Secondary Release Detection: Not reported Release Detection Comments: Not reported

Piping Configuration: SC - Secondarily Contained

Piping Configuration Comments: Not reported Piping Styles: P - Pressure

Piping Constructions: FRP - Fiberglass Reinforced Plastic

Piping Construction Comments: Not reported

Piping Corrosion Protections: NR - None required by rule

Piping Corrosion Protection Comments: Not reported

Piping Release Detections: ELLD - Electronic Line Leak Detector

Piping Release Detection Comments: Not reported

Spill Prevention Manholes: SB - Spill Containment Manhole (bucket)

Spill Prevention Manhole Comments: Not reported

OverFill Prevention: FILL - Fill Pipe (drop tube flapper)

OverFill Prevention Comment: Not reported Comments: Not reported

Tank Number: T00002

Status: CIU - Currently In Use

UST Capacity: 10000
Tank Content: Gasoline
Installation Date: 01/01/1973

EDR ID Number

U000892402

Direction Distance Elevation

vation Site Database(s) EPA ID Number

SEYMOUR SHELL (Continued)

U000892402

EDR ID Number

Construction: FRP-Fiberglass Reinforced Plastic

Date Last Used:

Date TCL Closed:

Not reported

Date Removed:

CAS Number:

Abandoned Approved:

Regulated:

Sensitive Area:

Not reported

Not reported

Not reported

YES

NO

Date Of Sensitivity: Not reported UST Configurations: Not reported Construction Comments: Not reported

Corrosion Protections: NR - None Required by Rule

Corrosion Protection Comments: Not reported

Primary Release Detection: ATG - Automatic Tank Gauging

Secondary Release Detection: Not reported Release Detection Comments: Not reported

Piping Configuration: SC - Secondarily Contained

Piping Configuration Comments: Not reported Piping Styles: P - Pressure

Piping Constructions: FRP - Fiberglass Reinforced Plastic

Piping Construction Comments: Not reported

Piping Corrosion Protections: NR - None required by rule

Piping Corrosion Protection Comments: Not reported

Piping Release Detections: ELLD - Electronic Line Leak Detector

Piping Release Detection Comments: Not reported

Spill Prevention Manholes: SB - Spill Containment Manhole (bucket)

Spill Prevention Manhole Comments: Not reported

OverFill Prevention: FILL - Fill Pipe (drop tube flapper)

OverFill Prevention Comment: Not reported Comments: Not reported

Tank Number: T00003

Status: CIU - Currently In Use

UST Capacity: 10000
Tank Content: Gasoline
Installation Date: 01/01/1973

Construction: FRP-Fiberglass Reinforced Plastic

Date Last Used:

Date TCL Closed:

Not reported

Regulated:

YES

Sensitive Area:

NO

Date Of Sensitivity:

UST Configurations:

Construction Comments:

Not reported

Not reported

Corrosion Protections: NR - None Required by Rule

Corrosion Protection Comments: Not reported

Primary Release Detection: ATG - Automatic Tank Gauging

Secondary Release Detection: Not reported Release Detection Comments: Not reported

Piping Configuration: SC - Secondarily Contained

Piping Configuration Comments: Not reported
Piping Styles: P - Pressure

Piping Constructions: FRP - Fiberglass Reinforced Plastic

Direction Distance

Elevation Site Database(s) EPA ID Number

SEYMOUR SHELL (Continued)

U000892402

EDR ID Number

Piping Construction Comments: Not reported

Piping Corrosion Protections: NR - None required by rule

Piping Corrosion Protection Comments: Not reported

Piping Release Detections: ELLD - Electronic Line Leak Detector

Piping Release Detection Comments: Not reported

Spill Prevention Manholes: SB - Spill Containment Manhole (bucket)

Spill Prevention Manhole Comments: Not reported

OverFill Prevention: FILL - Fill Pipe (drop tube flapper)

OverFill Prevention Comment: Not reported Comments: Not reported

Tank Number: T00004

Status: REM - Removed

UST Capacity: 1000
Tank Content: Used Oil
Installation Date: 08/01/1986

Construction: FRP-Fiberglass Reinforced Plastic

Date Last Used: 06/01/1997
Date TCL Closed: Not reported
Date Removed: 06/01/1997
CAS Number: Not reported
Abandoned Approved: Not reported
Regulated: YES
Sensitive Area: NO

Date Of Sensitivity: Not reported UST Configurations: Not reported

Construction Comments: Fiberglass Reinforced Plastic

Corrosion Protections: Not reported Corrosion Protection Comments: Not reported

Primary Release Detection: AMO - Alternative Method (Other, explain)

Secondary Release Detection:
Release Detection Comments:
Piping Configuration:
Piping Configuration Comments:
Piping Styles:
Piping Constructions:
Not reported
Not reported
Pressure
Portion Comments:
Pressure
OTH - Other (expla

Piping Constructions: OTH - Other (explain)
Piping Construction Comments: Double Walled
Piping Corrosion Protections: OTH - Other (explain)

Piping Corrosion Protection Comments: Not reported

Piping Release Detections: OTH - Other(explain)
Piping Release Detection Comments: Not reported

Piping Release Detection Comments: Not reported
Spill Prevention Manholes: NP - None Present

Spill Prevention Manhole Comments: No

OverFill Prevention:

OverFill Prevention Comment:

Comments:

Not reported

OverFill Spill: No

Not reported

ARCHIVE UST:

Facility Number: 31001170

Owner Name: SPRING GROVE ENTERPRISES, LLC

Owner Address: 1900 SEYMOUR AVE Owner City,St,Zip: CINCINNATI, OH 45237

Permit:

Facility Id: 31001170 Permit Id: P00001

Direction Distance Elevation

vation Site Database(s) EPA ID Number

SEYMOUR SHELL (Continued)

Permit Status: Closed Issued Date: 10/22/2002 LFD Permit Id: 05407

Facility Id: 31001170
Permit Id: P00002
Permit Status: Closed
Issued Date: 11/18/2004
LFD Permit Id: 13136

Inspection:

Facility Id: 31001170
Permit Number: P00002
Code: 202
Inspection Type: Final

Facility Id: 31001170
Permit Number: P00002
Code: 503
Inspection Type: Final

Facility Id: 31001170
Permit Number: P00002
Code: 502
Inspection Type: Final

Tank ID: T00001

Tank Type: Fiberglass Reinforced Plastic

Tank Status:Currently In UseInstall Date:12/1/1971Content:GasolineCapacity:8000Corrosion Protection Tank:None Required

CAS #: 8006-61-9
Regulated: Yes
Overfill Device Installed: Yes
Spill Device Installed: Yes

Release Detection On Tank: Automatic Tank Gauging

Date Removed: Not reported
Date Last Use: Not reported
Date Abandoned/Closed: Not reported
AST/UST: UST

Corrosion Protection Piping: None Required Piping Material: Double Walled Piping Type: Pressure

Release Detection On Piping: Electronic Line Leak Detector

Tank ID: T00002

Tank Type: Fiberglass Reinforced Plastic

Tank Status: Currently In Use Install Date: 1/1/1973

Content: Gasoline Capacity: 10000

Corrosion Protection Tank: None Required CAS #: 8006-61-9

EDR ID Number

U000892402

Direction Distance Elevation

vation Site Database(s) EPA ID Number

SEYMOUR SHELL (Continued)

U000892402

EDR ID Number

Regulated: Yes
Overfill Device Installed: Yes
Spill Device Installed: Yes

Release Detection On Tank: Automatic Tank Gauging

Date Removed:

Date Last Use:

Date Abandoned/Closed:

AST/UST:

Correction Protection Project

Not reported

Corrosion Protection Piping: None Required Piping Material: Double Walled Piping Type: Pressure

Release Detection On Piping: Electronic Line Leak Detector

Tank ID: T00003

Tank Type: Fiberglass Reinforced Plastic

Tank Status: Currently In Use

Install Date: 1/1/1973
Content: Gasoline
Capacity: 10000
Corrosion Protection Tank: None Required

CAS #: 8006-61-9
Regulated: Yes
Overfill Device Installed: Yes
Spill Device Installed: Yes

Release Detection On Tank: Automatic Tank Gauging

Date Removed: Not reported
Date Last Use: Not reported
Date Abandoned/Closed: Not reported
AST/UST: UST

Corrosion Protection Piping: None Required Piping Material: Double Walled Piping Type: Pressure

Release Detection On Piping: Electronic Line Leak Detector

Tank ID: T00004

Tank Type: Fiberglass Reinforced Plastic

Tank Status:RemovedInstall Date:8/1/1986Content:Used OilCapacity:1000Corrosion Protection Tank:Not reportedCAS #:Not reported

Regulated: Yes
Overfill Device Installed: No
Spill Device Installed: No

Release Detection On Tank: Not reported Date Removed: 6/1/1997 Date Last Use: 6/1/1997 Date Abandoned/Closed: Not reported AST/UST: UST Corrosion Protection Piping: Not reported Piping Material: Double Walled Piping Type: Pressure Release Detection On Piping: Not reported

Direction Distance

Elevation Site Database(s) EPA ID Number

M51 HILLCREST SQUARE SHOPPING CTR OH LUST U004206802
NW 1880 SEYMOUR AVE OH UST N/A

NW 1880 SEYMOUR AVE 1/4-1/2 CINCINNATI, OH 45237

0.445 mi.

2347 ft. Site 2 of 2 in cluster M

Relative: LUST:

Lower Release Number: 31002356-N00001

Release Date: Not reported

Actual: Facility Status: Inactive 581 ft. I TE Status 6 Closur

LTF Status: 6 Closure of regulated UST FR Status: NFA: No Further Action

Priority: 3

Review Date: 06/20/2000

Class: Viable Responsible Party has been identified

UST:

Facility Id: 31002356
Facility Type: Commercial
Owner Name: Not reported
Owner Address: Not reported
Owner City/State/Zip: Not reported

Tank Number: T00001

Status: REM - Removed

UST Capacity: 1000 Tank Content: Diesel Installation Date: Not reported BM - Bare Metal Construction: Date Last Used: 01/01/1990 Date TCL Closed: Not reported 01/24/1995 Date Removed: 68334-30-5 CAS Number: Abandoned Approved: Not reported Regulated: YES NO Sensitive Area:

Date Of Sensitivity:

UST Configurations:

Construction Comments:

Corrosion Protections:

Not reported

Steel

Not reported

Corrosion Protection Comments: Not reported

Not reported

Primary Release Detection: AMO - Alternative Method (Other, explain)

Secondary Release Detection:
Release Detection Comments:
Piping Configuration:
Piping Configuration Comments:
Piping Styles:
Not reported

Piping Construction Comments: Unknown

Piping Corrosion Protections: OTH - Other (explain)

Piping Corrosion Protection Comments: Not reported

Piping Release Detections: OTH - Other(explain)
Piping Release Detection Comments: Not reported
Spill Prevention Manholes: NP - None Present

Spill Prevention Manhole Comments: No

OverFill Prevention:

OverFill Prevention Comment:

OverFill Spill: No Comments:

Not reported

EDR ID Number

MAP FINDINGS Map ID

Direction Distance

EDR ID Number Elevation Site Database(s) **EPA ID Number**

52 **DEBARTOLO MALL OH UNREG LTANKS** S105904620 WNW 7030 READING RD **OH SPILLS** N/A

1/4-1/2 0.457 mi. 2413 ft.

UNREG LTANKS: Relative:

CINCINNATI, OH 45237

Facility Status: A possible incident is reported Lower

Facility Id: 311796 Facility County #: 061 Actual: Facility Track: Facility Phone: Not reported 569 ft.

Report Number: 319912 Incident Number: 31991200 RP Status: Not reported RP Search Date: Not reported Inspector: Not reported Coordinator: COCA Revised Date: 10/07/97 9000 Fiscal Tracking: Class: D Priority: 2 Vacant:

Not reported Lust Trust Fund: 2 Emrgncy Resp: ER By: Not reported Authorized By: ORD Authorized Date: 09/24/97 Not reported Entry By: **UNGER** Added Date: Owner Name: Not reported

Owner Address: Not reported Owner City,St,Zip: Not reported Owner Phone: Not reported Operator Name: Not reported Operator Address: Not reported Operator C,S,Z: Not reported Operator Phone: Not reported

Remarks: 0

Summary: Not reported

SPILLS:

Spill No .: 8911-31-4237 Spill Number: 4237 Spill Month/Year: 11/1989 Date Spill Reported: 11/02/1989 Reporter Name: SFM Confidential: No SW District Code: Employee Number: 1766 District C Decode: South West Product Spilled Name: **FUEL OIL** Lat/Long: Not reported

FORMER NORWOOD AUTO SPECAILTIES U000692665 OH LUST

53 SSW **5300 SECTION AVE OH UST** N/A 1/4-1/2 NORWOOD, OH 45212 **OH ARCHIVE UST**

0.472 mi. 2493 ft.

LUST: Relative:

Release Number: 31004157-N00001 Higher Release Date: 09/20/2005

Actual: **Facility Status:** Active 632 ft. LTF Status: 1 SUS/CON from regulated UST

FR Status: T1S: Tier 1 Source Investigation

Priority:

Review Date:

Class: Viable Responsible Party has been identified

Direction Distance Elevation

Site Database(s) EPA ID Number

FORMER NORWOOD AUTO SPECAILTIES (Continued)

U000692665

EDR ID Number

UST:

Facility Id: 31004157
Facility Type: Gas Station

Owner Name: BEVERLY FRANZEN
Owner Address: 2288 WAGONER RD

Owner City/State/Zip: 41007

Tank Number: T00001

Status: REM - Removed

UST Capacity: 1000 Tank Content: Gasoline Installation Date: Not reported BM - Bare Metal Construction: Date Last Used: Not reported Date TCL Closed: Not reported Date Removed: 03/25/2015 CAS Number: 8006-61-9 Abandoned Approved: Not reported Regulated: YES Sensitive Area: NO

Date Of Sensitivity: Not reported UST Configurations: Not reported Construction Comments: Bare Steel

Corrosion Protections:

Corrosion Protection Comments:

Primary Release Detection:

Secondary Release Detection:

NP - None Present
Not reported
Not reported

Release Detection Comments: RDTank: None Present / RDLine:

Piping Configuration:
Piping Configuration Comments:
Piping Styles:
Piping Constructions:
Piping Construction Comments:
Piping Configuration:
Piping Configuration:
Piping Configuration:
Piping Configuration:
Piping Configuration:
Piping Configuration:
Piping Configuration Comments:
Piping Configuration Comments:
Piping Configuration Comments:
Piping Configuration Comments:
Piping Constructions:
Piping Construction Comments:
Piping Construction Comments

Piping Corrosion Protections: NP - None Present
Piping Corrosion Protection Comments: Not reported
Piping Release Detections: NP - None Present
Piping Release Detection Comments: None Present
Spill Prevention Manholes: NP - None Present

Spill Prevention Manhole Comments: No

OverFill Prevention:

OverFill Prevention Comment:

OverFill Spill: No
Comments:

Not reported

Not reported

Tank Number: T00002

Status: REM - Removed

UST Capacity: 1000 Gasoline Tank Content: Installation Date: Not reported BM - Bare Metal Construction: 01/01/1993 Date Last Used: Date TCL Closed: Not reported 03/25/2015 Date Removed: CAS Number: 8006-61-9 Abandoned Approved: Not reported Regulated: YES Sensitive Area: NO

Elevation Site

Distance

Site Database(s) EPA ID Number

FORMER NORWOOD AUTO SPECAILTIES (Continued)

U000692665

EDR ID Number

Date Of Sensitivity:

UST Configurations:

Construction Comments:

Corrosion Protections:

Corrosion Protection Comments:

Primary Release Detection:

Secondary Release Detection:

Not reported

NP - None Present

Not reported

Release Detection Comments: RDTank: None Present / RDLine:

Piping Configuration:
Piping Configuration Comments:
Piping Styles:
Piping Constructions:
Piping Construction Comments:
Piping Construction Comments:
Piping Corrosion Protections:
NP - None Present

Piping Corrosion Protection Comments: Not reported
Piping Release Detections: NP - None Present
Piping Release Detection Comments: None Present
Spill Prevention Manholes: NP - None Present

Spill Prevention Manhole Comments: No

OverFill Prevention: Not reported
OverFill Prevention Comment: OverFill Spill: No
Comments: Not reported

Tank Number: T00003

Status: REM - Removed

UST Capacity: 1000 Tank Content: Gasoline Installation Date: Not reported BM - Bare Metal Construction: 01/01/1993 Date Last Used: Date TCL Closed: Not reported 03/25/2015 Date Removed: CAS Number: 8006-61-9 Abandoned Approved: Not reported Regulated: YES Sensitive Area: NO

Date Of Sensitivity:

UST Configurations:

Construction Comments:

Corrosion Protections:

Corrosion Protection Comments:

Primary Release Detection:

Secondary Release Detection:

Not reported

NP - None Present

NP - None Present

NP - None Present

NP - None Present

Not reported

Release Detection Comments: RDTank: None Present / RDLine:

Piping Configuration: Not reported **Piping Configuration Comments:** Not reported Piping Styles: S - Suction Piping Constructions: BM - Bare Metal **Piping Construction Comments:** Bare Steel Piping Corrosion Protections: NP - None Present Piping Corrosion Protection Comments: Not reported Piping Release Detections: NP - None Present Piping Release Detection Comments: None Present Spill Prevention Manholes: NP - None Present

Spill Prevention Manhole Comments: No

OverFill Prevention: Not reported

Distance Elevation Site

Site Database(s) EPA ID Number

FORMER NORWOOD AUTO SPECAILTIES (Continued)

U000692665

EDR ID Number

OverFill Prevention Comment: OverFill Spill: No Comments: Not reported

Tank Number: T00004

Status: REM - Removed

UST Capacity: 1000 Tank Content: Gasoline Installation Date: 01/01/1900 Construction: BM - Bare Metal Date Last Used: Not reported Not reported Date TCL Closed: 03/25/2015 Date Removed: CAS Number: 8006-61-9 Abandoned Approved: Not reported Regulated: YES NO Sensitive Area:

Date Of Sensitivity:

UST Configurations:

Construction Comments:

Not reported
Bare Steel

Corrosion Protections: NP - None Present
Corrosion Protection Comments: Not reported
Primary Release Detection: NP - None Present
NP - None Present

Secondary Release Detection: Not reported

Release Detection Comments: RDTank: None Present / RDLine:

Piping Configuration: Not reported Piping Configuration Comments: Not reported Piping Styles: S - Suction Piping Constructions: BM - Bare Metal Piping Construction Comments: Bare Steel NP - None Present Piping Corrosion Protections: Piping Corrosion Protection Comments: Not reported Piping Release Detections: NP - None Present Piping Release Detection Comments: None Present

Spill Prevention Manholes: OTH - Other (Explain)

Spill Prevention Manhole Comments:

OverFill Prevention:

OverFill Prevention Comment:

Not reported
Not reported
Not reported
Not reported
Not reported

Tank Number: T00005

Status: REM - Removed

UST Capacity: 550 Tank Content: Used Oil 01/01/1900 Installation Date: Construction: BM - Bare Metal Date Last Used: Not reported Date TCL Closed: Not reported 03/25/2015 Date Removed: CAS Number: Not reported Abandoned Approved: Not reported Regulated: YES Sensitive Area: NO

Date Of Sensitivity:

UST Configurations:

Construction Comments:

Not reported

Not reported

Bare Steel

Direction Distance

Elevation Site Database(s) EPA ID Number

FORMER NORWOOD AUTO SPECAILTIES (Continued)

U000692665

EDR ID Number

Corrosion Protections:

Corrosion Protection Comments:

Primary Release Detection:

Secondary Release Detection:

NP - None Present
NP - None Present
NP - None Present
Not reported

Release Detection Comments: RDTank: None Present / RDLine:

Piping Configuration: Not reported Piping Configuration Comments: Not reported Piping Styles: NA - Not Applicable Piping Constructions: BM - Bare Metal Piping Construction Comments: Bare Steel Piping Corrosion Protections: NP - None Present Piping Corrosion Protection Comments: Not reported Piping Release Detections: NP - None Present Piping Release Detection Comments: None Present Spill Prevention Manholes: OTH - Other (Explain)

Spill Prevention Manhole Comments: Not reported OverFill Prevention: Not reported OverFill Prevention Comment: Not reported Comments: Not reported Not reported

ARCHIVE UST:

Facility Number: 31004157

Owner Name: BEVERLY FRANZEN
Owner Address: 2288 WAGONER RD
Owner City,St,Zip: CALIFORNIA, KY 41007

Tank ID: T00001
Tank Type: Bare Steel

Tank Status: Out of Service 12+ months Viable Owner Install Date: Not reported

Content: Gasoline
Capacity: 1000
Corrosion Protection Tank: None Present
CAS #: 8006-61-9
Regulated: Yes
Overfill Device Installed: No

Overfill Device Installed: No
Spill Device Installed: No
Release Detection On Tank: None Present
Date Removed: 1/1/1993
Date Last Use: Not reported

Date Abandoned/Closed: Not r AST/UST: UST

Corrosion Protection Piping: None Present Piping Material: Bare Steel

Piping Type: Suction: valve at tank

Release Detection On Piping: None Present

Tank ID: T00002
Tank Type: Bare Steel

Tank Status: Out of Service 12+ months Viable Owner

Not reported

Install Date: Not reported Content: Gasoline Capacity: 1000 Corrosion Protection Tank: None Present

Corrosion Protection Tank: None Present 8006-61-9 Yes

Direction Distance

Elevation Site Database(s) EPA ID Number

FORMER NORWOOD AUTO SPECAILTIES (Continued)

U000692665

EDR ID Number

Overfill Device Installed: No Spill Device Installed: No

Release Detection On Tank: None Present
Date Removed: 1/1/1993
Date Last Use: 1/1/1993
Date Abandoned/Closed: Not reported
AST/UST: UST

Corrosion Protection Piping: None Present
Piping Material: Bare Steel

Piping Type: Suction: valve at tank

Release Detection On Piping: None Present

Tank ID: T00003
Tank Type: Bare Steel

Tank Status: Out of Service 12+ months Viable Owner

Install Date: Not reported Content: Gasoline Capacity: 1000 Corrosion Protection Tank: None Present

CAS #: 8006-61-9
Regulated: Yes
Overfill Device Installed: No
Spill Device Installed: No

Release Detection On Tank: None Present
Date Removed: 1/1/1993
Date Last Use: 1/1/1993
Date Abandoned/Closed: Not reported
AST/UST: UST

Corrosion Protection Piping: None Present Piping Material: Bare Steel

Piping Type: Suction: valve at tank

Release Detection On Piping: None Present

Tank ID: T00004
Tank Type: Bare Steel

Tank Status: Out of Service 12+ months Viable Owner

Install Date: 1/1/1900
Content: Gasoline
Capacity: 1000
Corrosion Protection Tank: None Present
CAS #: 8006-61-9
Regulated: Yes

Overfill Device Installed: Not reported Spill Device Installed: Not reported Release Detection On Tank: None Present Date Removed: Not reported Date Last Use: Not reported Date Abandoned/Closed: Not reported AST/UST: UST Corrosion Protection Piping: None Present Piping Material: Bare Steel

Piping Type: Suction: valve at dispenser

Release Detection On Piping: None Present

Direction Distance

Elevation Site Database(s) EPA ID Number

FORMER NORWOOD AUTO SPECAILTIES (Continued)

U000692665

U004096002

N/A

OH DERR

OH ARCHIVE UST

EDR ID Number

Tank ID: T00005
Tank Type: Bare Steel

Tank Status: Out of Service 12+ months Viable Owner

Install Date: 1/1/1900
Content: Used Oil
Capacity: 550
Corrosion Protection Tank: None Present

CAS #: Not reported Regulated: Yes Overfill Device Installed: Not reported Spill Device Installed: Not reported None Present Release Detection On Tank: Date Removed: Not reported Date Last Use: Not reported Date Abandoned/Closed: Not reported AST/UST: UST

Corrosion Protection Piping: None Present Piping Material: Bare Steel Piping Type: Gravity Feed Release Detection On Piping: None Present

N54 ASHLAND CHEMICAL CO, CINCINNATI

North 1953 LOSANTIVILLE RD 1/4-1/2 CINCINNATI, OH 45237

0.494 mi.

2607 ft. Site 1 of 4 in cluster N

Relative: DERR:

Lower DERR ID: 531002967

Actual: District: SWDO
Lat/Long: Not reported
Program: Not reported
Decode for ActivityNot reported

DERR ID: 531003133
District: SWDO
Lat/Long: Not reported
Program: Not reported
Decode for ActivityNot reported

ARCHIVE UST:

Facility Number: 31000620

Owner Name: MECHANICAL SUPPLIES CO
Owner Address: 1953 LOSANTIVILLE AVE
Owner City, St, Zip: CINCINNATI, OH 45222

Tank ID: T00001 Tank Type: Other **Tank Status:** Removed Install Date: Not reported Content: Unknown Not reported Capacity: Corrosion Protection Tank: Not reported Not reported CAS #: Regulated: Yes Overfill Device Installed: No Spill Device Installed: No

Direction
Distance
Elevation

stance EDR ID Number evation Site Database(s) EPA ID Number

ASHLAND CHEMICAL CO, CINCINNATI (Continued)

U004096002

Release Detection On Tank: Not reported 7/25/1991 Date Last Use: 7/25/1991 Date Abandoned/Closed: Not reported AST/UST: UST

Tank ID:

Piping Type:

Corrosion Protection Piping: Not reported
Piping Material: Not Marked on Form
Piping Type: Not reported
Release Detection On Piping: Not reported

T00001

Not reported

Tank Type: Other **Tank Status:** Removed Install Date: Not reported Content: Unknown 8000 Capacity: Corrosion Protection Tank: Not reported CAS #: Not reported Regulated: Yes Overfill Device Installed: No Spill Device Installed: No Release Detection On Tank: Not reported Date Removed: 4/22/1996 Date Last Use: 1/1/1974 Date Abandoned/Closed: Not reported AST/UST: UST Corrosion Protection Piping: Not reported Piping Material: Unknown

Tank ID: T00001 Tank Type: Other Tank Status: Removed Install Date: Not reported Content: Unknown Capacity: Not reported Corrosion Protection Tank: Not reported CAS #: Not reported Regulated: Yes Overfill Device Installed: No Spill Device Installed: No

Release Detection On Piping: Not reported

Release Detection On Tank: Not reported 7/25/1991 Date Removed: Date Last Use: 7/25/1991 Date Abandoned/Closed: Not reported AST/UST: UST Corrosion Protection Piping: Not reported Piping Material: Not Marked on Form Piping Type: Not reported Release Detection On Piping: Not reported

Tank ID: T00001
Tank Type: Other

Direction Distance Elevation

Site Database(s) EPA ID Number

ASHLAND CHEMICAL CO, CINCINNATI (Continued)

U004096002

EDR ID Number

Tank Status:RemovedInstall Date:Not reportedContent:UnknownCapacity:8000Corrosion Protection Tank:Not reportedCAS #:Not reportedRegulated:Yes

Overfill Device Installed: No Spill Device Installed: No

Release Detection On Tank: Not reported Date Removed: 4/22/1996 1/1/1974 Date Last Use: Date Abandoned/Closed: Not reported AST/UST: UST Corrosion Protection Piping: Not reported Piping Material: Unknown Not reported Piping Type:

Release Detection On Piping: Not reported

Tank ID: T00002 Tank Type: Other **Tank Status:** Removed Install Date: Not reported Content: Unknown Capacity: 8000 Not reported Corrosion Protection Tank: CAS #: Not reported

Regulated: Yes
Overfill Device Installed: No
Spill Device Installed: No

Release Detection On Tank: Not reported AST/UST: Not reported 4/22/1996 1/1/1974 Not reported AST/UST: Not reported UST

Corrosion Protection Piping: Not reported Piping Material: Unknown Piping Type: Not reported Release Detection On Piping: Not reported

Tank ID: T00002 Tank Type: Other Tank Status: Removed Install Date: Not reported Content: Unknown Capacity: 8000 Corrosion Protection Tank: Not reported CAS #: Not reported

Regulated: Yes
Overfill Device Installed: No
Spill Device Installed: No

Release Detection On Tank: Not reported 4/22/1996
Date Last Use: 1/1/1974
Date Abandoned/Closed: Not reported

Direction Distance

EDR ID Number Elevation Site Database(s) **EPA ID Number**

ASHLAND CHEMICAL CO, CINCINNATI (Continued)

U004096002

AST/UST: UST Corrosion Protection Piping: Not reported Piping Material: Unknown

Piping Type: Not reported Release Detection On Piping: Not reported

N55 **RECREATION COMMISSION** OH LUST U004206345 North 1953 LOSANTIVILLE AVE **OH UST** N/A

1/4-1/2 CINCINNATI, OH 45237 0.494 mi.

2607 ft. Site 2 of 4 in cluster N

LUST: Relative:

Release Number: 31000620-N00001 Lower Not reported Release Date:

Actual: Facility Status: Inactive 600 ft.

LTF Status: 6 Closure of regulated UST FR Status: **NFA: No Further Action**

Priority:

Review Date: 06/20/2000

Viable Responsible Party has been identified Class:

UST:

Facility Id: 31000620 Facility Type: Government

Owner Name: CITY OF CINCINNATI/FLEET SVC DIV

Owner Address: 1106 BATES AVE

Owner City/State/Zip: 45225

Tank Number: T00001

REM - Removed Status: **UST Capacity:** Not reported Tank Content: Unknown Installation Date: Not reported Construction: Other Date Last Used: 07/25/1991 Date TCL Closed: Not reported Date Removed: 07/25/1991 CAS Number: Not reported Not reported Abandoned Approved: Regulated: YES NO Sensitive Area: Date Of Sensitivity:

Not reported Not reported **UST Configurations:** Construction Comments: Other Corrosion Protections: Not reported Corrosion Protection Comments: Not reported

AMO - Alternative Method (Other, explain) Primary Release Detection:

Not reported Secondary Release Detection: Release Detection Comments: RDTank: / RDLine: Piping Configuration: Not reported **Piping Configuration Comments:** Not reported Piping Styles: NA - Not Applicable Piping Constructions: OTH - Other (explain) Piping Construction Comments: Not Marked on Form Piping Corrosion Protections: OTH - Other (explain)

Piping Corrosion Protection Comments: Not reported

MAP FINDINGS Map ID

Direction Distance

Elevation Site Database(s) **EPA ID Number**

RECREATION COMMISSION (Continued)

U004206345

EDR ID Number

Piping Release Detections: OTH - Other(explain) Not reported Piping Release Detection Comments: Spill Prevention Manholes: NP - None Present

Spill Prevention Manhole Comments: No

OverFill Prevention: Not reported OverFill Prevention Comment: OverFill Spill: No Not reported Comments:

N56 **MECHANICAL SUPPLIES CO** OH LUST U004206848 **OH UST** North 1953 LOSANTIVILLE AVE N/A CINCINNATI, OH 45222

1/4-1/2 0.494 mi.

2607 ft. Site 3 of 4 in cluster N

LUST: Relative:

Release Number: 31002651-N00001 Lower

Release Date: Not reported

Actual: Facility Status: Inactive

600 ft. 6 Closure of regulated UST LTF Status:

FR Status: NFA: No Further Action

Priority:

Review Date: 06/20/2000

Class: Viable Responsible Party has been identified

UST:

Facility Id: 31002651 Facility Type: Gas Station Owner Name: Not reported Owner Address: Not reported Owner City/State/Zip: Not reported

Tank Number: T00001

REM - Removed Status:

UST Capacity: 8000 Tank Content: Unknown Installation Date: Not reported Construction: Other Date Last Used: 01/01/1974 Date TCL Closed: Not reported Date Removed: 04/22/1996 CAS Number: Not reported Abandoned Approved: Not reported Regulated: YES Sensitive Area: NO

Date Of Sensitivity: Not reported **UST Configurations:** Not reported **Construction Comments:** Other Corrosion Protections: Not reported Corrosion Protection Comments: Not reported

Primary Release Detection: AMO - Alternative Method (Other, explain)

Secondary Release Detection: Not reported Release Detection Comments: RDTank: / RDLine: Piping Configuration: Not reported **Piping Configuration Comments:** Not reported Piping Styles: NA - Not Applicable

OTH - Other (explain) Piping Constructions:

Piping Construction Comments: Unknown

MAP FINDINGS Map ID Direction

Distance

EDR ID Number Elevation Site Database(s) **EPA ID Number**

MECHANICAL SUPPLIES CO (Continued)

U004206848

Piping Corrosion Protections: OTH - Other (explain)

Piping Corrosion Protection Comments: Not reported

Piping Release Detections: OTH - Other(explain) Piping Release Detection Comments: Not reported Spill Prevention Manholes: NP - None Present

Spill Prevention Manhole Comments: No

OverFill Prevention: Not reported OverFill Prevention Comment: OverFill Spill: No Comments: Not reported

T00002 Tank Number: Status: REM - Removed

UST Capacity: 8000 Tank Content: Unknown Installation Date: Not reported Construction: Other Date Last Used: 01/01/1974 Date TCL Closed: Not reported Date Removed: 04/22/1996 CAS Number: Not reported Abandoned Approved: Not reported YES Regulated: Sensitive Area: NO

Date Of Sensitivity: Not reported Not reported **UST Configurations:** Construction Comments: Other Corrosion Protections: Not reported Corrosion Protection Comments: Not reported

AMO - Alternative Method (Other, explain) Primary Release Detection:

Not reported Secondary Release Detection: Release Detection Comments: RDTank: / RDLine: Piping Configuration: Not reported Piping Configuration Comments: Not reported Piping Styles: NA - Not Applicable OTH - Other (explain) Piping Constructions:

Piping Construction Comments: Unknown

Piping Corrosion Protections: OTH - Other (explain)

Piping Corrosion Protection Comments: Not reported

OTH - Other(explain) Piping Release Detections: Piping Release Detection Comments: Not reported

Spill Prevention Manholes: NP - None Present

Spill Prevention Manhole Comments: No

OverFill Prevention: Not reported OverFill Prevention Comment: OverFill Spill: No Comments: Not reported

N57 ASHLAND CHEMICAL CO * RCRA-TSDF 1000882086 1953 LOSANTIVILLE RD North RCRA NonGen / NLR OHD000816728

1/4-1/2 CINCINNATI, OH 45237 **US FIN ASSUR** 0.494 mi. **FINDS** 2607 ft. Site 4 of 4 in cluster N **OH Financial Assurance**

RCRA-TSDF: Relative:

Date form received by agency: 02/10/1994 Lower

Facility name: ASHLAND CHEMICAL CO Actual: Facility address: 1953 LOSANTIVILLE RD 600 ft. CINCINNATI, OH 45237

Direction Distance

Elevation Site Database(s) EPA ID Number

ASHLAND CHEMICAL CO * (Continued)

1000882086

EDR ID Number

EPA ID: OHD000816728
Contact: JACK P SPICUZZA
Contact address: PO BOX 2219

COLUMBUS, OH 43216

Contact country: US

Contact telephone: (614) 889-3633 Contact email: Not reported

EPA Region: 05

Land type: Facility is not located on Indian land. Additional information is not known.

Classification: TSDF

Description: Handler is engaged in the treatment, storage or disposal of hazardous

waste

Classification: Non-Generator

Description: Handler: Non-Generators do not presently generate hazardous waste

Owner/Operator Summary:

Owner/operator name: NAME NOT REPORTED
Owner/operator address: ADDRESS NOT REPORTED

CITY NOT REPORTED, AK 99998

Owner/operator country:

Owner/operator telephone:

Legal status:

Owner/Operator Type:

Owner/Op start date:

Owner/Op end date:

Not reported

Not reported

Not reported

Owner/operator name: ASHLAND OIL INC

Owner/operator address: ADDRESS NOT REPORTED

CITY NOT REPORTED, AK 99998

Owner/operator country: Not reported
Owner/operator telephone: (312) 555-1212
Legal status: Private
Owner/Operator Type: Owner

Owner/Op start date: Not reported Owner/Op end date: Not reported

Handler Activities Summary:

U.S. importer of hazardous waste: No Mixed waste (haz. and radioactive): No Recycler of hazardous waste: Nο Transporter of hazardous waste: No Treater, storer or disposer of HW: No Underground injection activity: No On-site burner exemption: No Furnace exemption: No Used oil fuel burner: No Used oil processor: No User oil refiner: No Used oil fuel marketer to burner: No Used oil Specification marketer: No Used oil transfer facility: No Used oil transporter: No

. Waste code: D000
. Waste name: Not Defined

Map ID MAP FINDINGS
Direction

Distance Elevation

EDR ID Number on Site Database(s) EPA ID Number

ASHLAND CHEMICAL CO * (Continued)

1000882086

. Waste code: D001

. Waste name: IGNITABLE WASTE

. Waste code: D002

. Waste name: CORROSIVE WASTE

Waste code: D003

Waste name: REACTIVE WASTE

. Waste code: F002

Waste name: THE FOLLOWING SPENT HALOGENATED SOLVENTS: TETRACHLOROETHYLENE,

METHYLENE CHLORIDE, TRICHLOROETHYLENE, 1,1,1-TRICHLOROETHANE,

CHLOROBENZENE, 1,1,2-TRICHLORO-1,2,2-TRIFLUOROETHANE,

ORTHO-DICHLOROBENZENE, TRICHLOROFLUOROMETHANE, AND 1,1,2,

TRICHLOROETHANE; ALL SPENT SOLVENT MIXTURES/BLENDS CONTAINING, BEFORE USE, A TOTAL OF TEN PERCENT OR MORE (BY VOLUME) OF ONE OR MORE OF THE ABOVE HALOGENATED SOLVENTS OR THOSE SOLVENTS LISTED IN F001, F004, AND F005; AND STILL BOTTOMS FROM THE RECOVERY OF THESE SPENT SOLVENTS AND

SPENT SOLVENT MIXTURES.

Waste code: F003

Waste name: THE FOLLOWING SPENT NONHALOGENATED SOLVENTS: XYLENE, ACETONE, ETHYL

ACETATE, ETHYL BENZENE, ETHYL ETHER, METHYL ISOBUTYL KETONE, N-BUTYL

ALCOHOL, CYCLOHEXANONE, AND METHANOL; ALL SPENT SOLVENT
MIXTURES/BLENDS CONTAINING, BEFORE USE, ONLY THE ABOVE SPENT
NONHALOGENATED SOLVENTS; AND ALL SPENT SOLVENT MIXTURES/BLENDS
CONTAINING, BEFORE USE, ONE OR MORE OF THE ABOVE NONHALOGENATED
SOLVENTS, AND A TOTAL OF TEN PERCENT OR MORE (BY VOLUME) OF ONE OR
MORE OF THOSE SOLVENTS LISTED IN F001, F002, F004, AND F005; AND STILL
BOTTOMS FROM THE RECOVERY OF THESE SPENT SOLVENTS AND SPENT SOLVENT

MIXTURES.

. Waste code: F005

Waste name: THE FOLLOWING SPENT NONHALOGENATED SOLVENTS: TOLUENE, METHYL ETHYL

KETONE, CARBON DISULFIDE, ISOBUTANOL, PYRIDINE, BENZENE,

2-ETHOXYETHANOL, AND 2-NITROPROPANE; ALL SPENT SOLVENT MIXTURES/BLENDS CONTAINING, BEFORE USE, A TOTAL OF TEN PERCENT OR MORE (BY VOLUME) OF ONE OR MORE OF THE ABOVE NONHALOGENATED SOLVENTS OR THOSE SOLVENTS LISTED IN F001, F002, OR F004; AND STILL BOTTOMS FROM THE RECOVERY OF

THESE SPENT SOLVENTS AND SPENT SOLVENT MIXTURES.

. Waste code: P022

. Waste name: CARBON DISULFIDE

Waste code: P029

Waste name: COPPER CYANIDE (OR) COPPER CYANIDE CU(CN)

Waste code: U00

. Waste name: ACETALDEHYDE (I) (OR) ETHANAL (I)

Waste code: U002

Waste name: 2-PROPANONE (I) (OR) ACETONE (I)

. Waste code: U004

. Waste name: ACETOPHENONE (OR) ETHANONE, 1-PHENYL-

Waste code: U012

Direction Distance Elevation

Site EDR ID Number

Database(s) EPA ID Number

ASHLAND CHEMICAL CO * (Continued)

1000882086

. Waste name: ANILINE (I,T) (OR) BENZENAMINE (I,T)

. Waste code: U019

. Waste name: BENZENE (I,T)

Waste code: U028

Waste name: 1,2-BENZENEDICARBOXYLIC ACID, BIS(2-ETHYLHEXYL) ESTER (OR)

DIETHYLHEXYL PHTHALATE

. Waste code: U031

. Waste name: 1-BUTANOL (I) (OR) N-BUTYL ALCOHOL (I)

Waste code: U037

. Waste name: BENZENE, CHLORO- (OR) CHLOROBENZENE

. Waste code: U044

. Waste name: CHLOROFORM (OR) METHANE, TRICHLORO-

Waste code: U055

. Waste name: BENZENE, (1-METHYLETHYL)- (I) (OR) CUMENE (I)

Waste code: U056

. Waste name: BENZENE, HEXAHYDRO- (I) (OR) CYCLOHEXANE (I)

. Waste code: U057

. Waste name: CYCLOHEXANONE (I)

. Waste code: U069

. Waste name: 1,2-BENZENEDICARBOXYLIC ACID, DIBUTYL ESTER (OR) DIBUTYL PHTHALATE

. Waste code: U070

. Waste name: BENZENE, 1,2-DICHLORO- (OR) O-DICHLOROBENZENE

. Waste code: U071

Waste name: BENZENE, 1,3-DICHLORO- (OR) M-DICHLOROBENZENE

. Waste code: U072

. Waste name: BENZENE, 1,4-DICHLORO- (OR) P-DICHLOROBENZENE

. Waste code: U088

. Waste name: 1,2-BENZENEDICARBOXYLIC ACID, DIETHYL ESTER (OR) DIETHYL PHTHALATE

. Waste code: U092

. Waste name: DIMETHYLAMINE (I) (OR) METHANAMINE, N-METHYL- (I)

. Waste code: U102

. Waste name: 1,2-BENZENEDICARBOXYLIC ACID, DIMETHYL ESTER (OR) DIMETHYL PHTHALATE

Waste code: U103

Waste name: DIMETHYL SULFATE (OR) SULFURIC ACID, DIMETHYL ESTER

. Waste code: U107

. Waste name: 1,2-BENZENEDICARBOXYLIC ACID, DIOCTYL ESTER (OR) DI-N-OCTYL PHTHALATE

Waste code: U108

. Waste name: 1,4-DIETHYLENEOXIDE (OR) 1,4-DIOXANE

Map ID MAP FINDINGS
Direction

Distance Elevation

Site EDR ID Number

EDR ID Number

EPA ID Number

ASHLAND CHEMICAL CO * (Continued)

1000882086

. Waste code: U110

. Waste name: 1-PROPANIMINE, N-PROPYL-(I) (OR) DIPROPYLAMINE (I)

. Waste code: U112

. Waste name: ACETIC ACID, ETHYL ESTER (I) (OR) ETHYL ACETATE (I)

. Waste code: U117

Waste name: ETHANE, 1,1'-OXYBIS-(I) (OR) ETHYL ETHER (I)

. Waste code: U122

Waste name: FORMALDEHYDE

Waste code: U123

. Waste name: FORMIC ACID (C,T)

. Waste code: U125

. Waste name: 2-FURANCARBOXALDEHYDE (I) (OR) FURFURAL (I)

Waste code: U134

Waste name: HYDROFLUORIC ACID (C,T) (OR) HYDROGEN FLUORIDE (C,T)

Waste code: U140

Waste name: 1-PROPANOL, 2-METHYL- (I,T) (OR) ISOBUTYL ALCOHOL (I,T)

. Waste code: U147

. Waste name: 2,5-FURANDIONE (OR) MALEIC ANHYDRIDE

. Waste code: U154

. Waste name: METHANOL (I) (OR) METHYL ALCOHOL (I)

. Waste code: U159

. Waste name: 2-BUTANONE (I,T) (OR) METHYL ETHYL KETONE (MEK) (I,T)

Waste code: U160

Waste name: 2-BUTANONE, PEROXIDE (R,T) (OR) METHYL ETHYL KETONE PEROXIDE (R,T)

Waste code: U165

. Waste name: NAPHTHALENE

. Waste code: U171

. Waste name: 2-NITROPROPANE (I,T) (OR) PROPANE, 2-NITRO- (I,T)

. Waste code: U189

. Waste name: PHOSPHORUS SULFIDE (R) (OR) SULFUR PHOSPHIDE (R)

Waste code: U190

. Waste name: 1,3-ISOBENZOFURANDIONE (OR) PHTHALIC ANHYDRIDE

Waste code: U194

. Waste name: 1-PROPANAMINE (I,T) (OR) N-PROPYLAMINE (I,T)

. Waste code: U210

. Waste name: ETHENE, TETRACHLORO- (OR) TETRACHLOROETHYLENE

Waste code: U211

. Waste name: CARBON TETRACHLORIDE (OR) METHANE, TETRACHLORO-

MAP FINDINGS Map ID Direction

Distance Elevation

EDR ID Number Site Database(s) **EPA ID Number**

ASHLAND CHEMICAL CO * (Continued)

1000882086

Waste code: U213

FURAN, TETRAHYDRO-(I) (OR) TETRAHYDROFURAN (I) Waste name:

Waste code: Waste name: **THIOUREA**

Waste code: U220

Waste name: BENZENE, METHYL- (OR) TOLUENE

Waste code:

BENZENE, 1,3-DIISOCYANATOMETHYL- (R,T) (OR) TOLUENE DIISOCYANATE (R,T) Waste name:

Waste code:

Waste name: ETHANE, 1,1,1-TRICHLORO- (OR) METHYL CHLOROFORM

Waste code: U228

ETHENE, TRICHLORO- (OR) TRICHLOROETHYLENE Waste name:

Waste code:

BENZENE, DIMETHYL- (I,T) (OR) XYLENE (I) Waste name:

Historical Generators:

Date form received by agency: 11/21/1980

ASHLAND CHEMICAL CO Site name: Classification: Not a generator, verified

Facility Has Received Notices of Violations:

Regulation violated: SR - 3745-65-93(D)(4)(a)&(b) Area of violation: TSD IS-Ground-Water Monitoring

Date violation determined: 03/31/1999 Date achieved compliance: 07/29/1999 Violation lead agency: State

Enforcement action: WRITTEN INFORMAL

03/31/1999 Enforcement action date: Enf. disposition status: Not reported Not reported Enf. disp. status date: Enforcement lead agency: State Proposed penalty amount: Not reported Final penalty amount: Not reported Paid penalty amount: Not reported

Regulation violated: SR - 3745-65-93(D)(3)(e)(iii) Area of violation: TSD IS-Ground-Water Monitoring

Date violation determined: 03/31/1999 07/29/1999 Date achieved compliance: Violation lead agency: State

WRITTEN INFORMAL Enforcement action:

Enforcement action date: 03/31/1999 Not reported Enf. disposition status: Enf. disp. status date: Not reported Enforcement lead agency: State Proposed penalty amount: Not reported Final penalty amount: Not reported Paid penalty amount: Not reported

Regulation violated: SR - 3745-66-42(E)

MAP FINDINGS Map ID

Direction Distance

EDR ID Number Elevation Site Database(s) **EPA ID Number**

ASHLAND CHEMICAL CO * (Continued)

1000882086

Area of violation: TSD - Financial Requirements

01/10/1996 Date violation determined: 01/17/1997 Date achieved compliance: Violation lead agency: State

WRITTEN INFORMAL Enforcement action:

Enforcement action date: 01/10/1996 Enf. disposition status: Not reported Enf. disp. status date: Not reported Enforcement lead agency: State Proposed penalty amount: Not reported Final penalty amount: Not reported Not reported Paid penalty amount:

Regulation violated: SR - 3745-66-44(E)

Area of violation: TSD - Financial Requirements

Date violation determined: 01/10/1996 01/17/1997 Date achieved compliance: Violation lead agency: State

Enforcement action: WRITTEN INFORMAL

Enforcement action date: 01/10/1996 Enf. disposition status: Not reported Enf. disp. status date: Not reported Enforcement lead agency: State Proposed penalty amount: Not reported

Final penalty amount: Not reported Paid penalty amount: Not reported

Regulation violated: SR - 3745-66-42, -43, -47 Area of violation: TSD - Financial Requirements

Date violation determined: 01/23/1995 01/14/1997 Date achieved compliance: Violation lead agency: State

Enforcement action: WRITTEN INFORMAL

Enforcement action date: 01/31/1995 Enf. disposition status: Not reported Enf. disp. status date: Not reported Enforcement lead agency: State Proposed penalty amount: Not reported Final penalty amount: Not reported Paid penalty amount: Not reported

Evaluation Action Summary:

Evaluation date: 09/22/2014

Evaluation: FINANCIAL RECORD REVIEW

Area of violation: Not reported Date achieved compliance: Not reported Evaluation lead agency: State

Evaluation date: 08/26/2014

NON-FINANCIAL RECORD REVIEW Evaluation:

Not reported Area of violation: Date achieved compliance: Not reported Evaluation lead agency: State

Evaluation date: 07/16/2013

Evaluation: FINANCIAL RECORD REVIEW

Area of violation: Not reported Map ID MAP FINDINGS
Direction

Distance

Elevation Site Database(s) EPA ID Number

ASHLAND CHEMICAL CO * (Continued)

1000882086

EDR ID Number

Date achieved compliance: Not reported Evaluation lead agency: State

Evaluation date: 03/08/2012

Evaluation: FINANCIAL RECORD REVIEW

Area of violation:

Date achieved compliance:

Evaluation lead agency:

Not reported
Not reported
State

Evaluation date: 03/29/2011

Evaluation: FINANCIAL RECORD REVIEW

Area of violation:

Date achieved compliance:

Evaluation lead agency:

Not reported
Not reported
State

Evaluation date: 07/26/2010

Evaluation: FINANCIAL RECORD REVIEW

Area of violation:

Date achieved compliance:

Evaluation lead agency:

Not reported
Not reported
State

Evaluation date: 01/13/2009

Evaluation: FINANCIAL RECORD REVIEW

Area of violation:

Date achieved compliance:

Evaluation lead agency:

Not reported

Not reported

State

Evaluation date: 01/25/2008

Evaluation: FINANCIAL RECORD REVIEW

Area of violation: Not reported Date achieved compliance: Not reported Evaluation lead agency: State

Evaluation date: 01/19/2007

Evaluation: FINANCIAL RECORD REVIEW

Area of violation:

Date achieved compliance:

Evaluation lead agency:

Not reported

Not reported

State

Evaluation date: 01/20/2006

Evaluation: FINANCIAL RECORD REVIEW

Area of violation:

Date achieved compliance:

Evaluation lead agency:

Not reported

Not reported

State

Evaluation date: 12/13/2005

Evaluation: FINANCIAL RECORD REVIEW

Area of violation:

Date achieved compliance:

Evaluation lead agency:

Not reported
Not reported
State

Evaluation date: 09/21/2005

Evaluation: FINANCIAL RECORD REVIEW

Area of violation:
Date achieved compliance:
Evaluation lead agency:
Not reported
Not reported
State

Direction Distance

Elevation Site Database(s) EPA ID Number

ASHLAND CHEMICAL CO * (Continued)

1000882086

EDR ID Number

Evaluation date: 09/01/2004

Evaluation: FINANCIAL RECORD REVIEW

Area of violation:

Date achieved compliance:

Evaluation lead agency:

Not reported

Not reported

State

Evaluation date: 05/21/2003

Evaluation: FINANCIAL RECORD REVIEW

Area of violation: Not reported Date achieved compliance: Not reported Evaluation lead agency: State

Evaluation date: 03/29/2002

Evaluation: FINANCIAL RECORD REVIEW

Area of violation:

Date achieved compliance:

Evaluation lead agency:

Not reported

Not reported

State

Evaluation date: 02/28/2001

Evaluation: FINANCIAL RECORD REVIEW

Area of violation:

Date achieved compliance:

Evaluation lead agency:

Not reported
Not reported
State

Evaluation date: 06/28/2000

Evaluation: FINANCIAL RECORD REVIEW

Area of violation:
Date achieved compliance:
Evaluation lead agency:
Not reported
State

Evaluation date: 03/31/1999

Evaluation: OPERATION AND MAINTENANCE INSPECTION

Area of violation: TSD IS-Ground-Water Monitoring

Date achieved compliance: 07/29/1999 Evaluation lead agency: State

Evaluation date: 03/22/1999

Evaluation: FINANCIAL RECORD REVIEW

Area of violation:

Date achieved compliance:

Evaluation lead agency:

Not reported
Not reported
State

Evaluation date: 03/03/1998

Evaluation: FINANCIAL RECORD REVIEW

Area of violation:

Date achieved compliance:

Evaluation lead agency:

Not reported
Not reported
State

Evaluation date: 01/14/1997

Evaluation: FINANCIAL RECORD REVIEW

Area of violation:

Date achieved compliance:

Evaluation lead agency:

Not reported

Not reported

State

Evaluation date: 01/10/1996

Evaluation: FINANCIAL RECORD REVIEW Area of violation: TSD - Financial Requirements

MAP FINDINGS Map ID

Direction Distance

EDR ID Number Elevation Site Database(s) **EPA ID Number**

ASHLAND CHEMICAL CO * (Continued)

1000882086

Date achieved compliance: 01/17/1997 Evaluation lead agency: State

Evaluation date: 01/23/1995

Evaluation: FINANCIAL RECORD REVIEW Area of violation: TSD - Financial Requirements

Date achieved compliance: 01/14/1997 Evaluation lead agency: State

US FIN ASSUR:

EPA ID: OHD000816728

ARGONAUT INSURANCE COMPANY Provider:

5

EPA region:

County: **HAMILTON**

SURETY BOND GUARANTEEING PAYMENTS TO A TRUST FUND Mechanism type:

Mechanism ID: SUR0017667 Cost estimate: 2681913 Face value: 2777966 Effective date: 1/31/2014

EPA ID: OHD000816728 ASHLAND, INC. Provider:

EPA region:

County: **HAMILTON** FINANCIAL TEST Mechanism type: FINANCIAL TEST Mechanism ID:

Cost estimate: 2619056 Face value: 72158345 Effective date: 2/23/2011

EPA ID: OHD000816728 Provider: ASHLAND, INC.

EPA region: 5

County: **HAMILTON**

Mechanism type: FINANCIAL TEST Mechanism ID: FINANCIAL TEST

Cost estimate: 6000000 Face value: 72158345 Effective date: 2/23/2011

EPA ID: OHD000816728

INDIAN HARBOR INSURANCE COMPANY Provider:

EPA region:

County: **HAMILTON INSURANCE** Mechanism type: Mechanism ID: PEC002826701 6000000 Cost estimate: Face value: 6000000 4/1/2010 Effective date:

EPA ID: OHD000816728

Provider: INDIAN HARBOR INSURANCE COMPANY

EPA region: 5

HAMILTON County: Mechanism type: **INSURANCE** PEC002826703 Mechanism ID: Cost estimate: 6000000 Face value: 6000000

Direction Distance Elevation

nce EDR ID Number tion Site Database(s) EPA ID Number

ASHLAND CHEMICAL CO * (Continued)

1000882086

Effective date: 4/1/2012

EPA ID: OHD000816728

Provider: INDIAN HARBOR INSURANCE COMPANY

EPA region: 5

County: HAMILTON
Mechanism type: INSURANCE
Mechanism ID: PEC002835501
Cost estimate: 1871227
Face value: 2588000
Effective date: 4/10/2010

EPA ID: OHD000816728

Provider: PNC BANK, NATIONAL ASSOCIATION

EPA region: 5

County: HAMILTON
Mechanism type: STANDBY TRUST
Mechanism ID: 20-70-002-3619484

Cost estimate: 2681913

Face value: 0

Effective date: 1/23/2012

FINDS:

Registry ID: 110000616806

Environmental Interest/Information System

RCRAInfo is a national information system that supports the Resource Conservation and Recovery Act (RCRA) program through the tracking of events and activities related to facilities that generate, transport, and treat, store, or dispose of hazardous waste. RCRAInfo allows RCRA program staff to track the notification, permit, compliance, and corrective action activities required under RCRA.

The OH-CORE (Ohio - Core) database contains information commonly shared among the Ohio EPA environmental programs. The information is facility-based, general in nature, and used to support specific programmatic systems while simultaneously maintaining an inventory of common facility-related data. Specific programmatic details are maintained in programmatic databases.

OH Financial Assurance:

US EPAID: OHD000816728
Liability Type: Indian Harbor Ins
FA Instrument: Surety Bond
Liability Instrument: Insurance
Status: Post-Closure
LIAB_TYPE: Not reported

Direction Distance

Distance Elevation Site EDR ID Number

EDR ID Number

EPA ID Number

58 EMERSON ELECTRIC CO FUSITE DIV FERNVIEW AVE, CINCINNATI OH DERR ESE 6000 FERNVIEW AVE OH ARCHIVE UST

6000 FERNVIEW AVE OH ARCHIVE UST N/A
CINCINNATI, OH 45212 OH AIRS

1/2-1 CINO 0.630 mi. 3326 ft.

Relative: DERR:

Higher DERR ID: 531001435 District: SWDO

Actual: Lat/Long: 39.1776 -84.4435 666 ft. Program: Remedial Response

666 ft. Program: Remedial Response
Decode for ActivityRemedial Response

ARCHIVE UST:

Facility Number: 31009862

Owner Name: EMERSON ELECTRIC CO
Owner Address: 6000 FERNVIEW

Owner City,St,Zip: CINCINNATI, OH 45212

Inspection:

Facility Id: 31009862
Permit Number: P00001
Code: 103
Inspection Type: Final

T00001 Tank ID: Tank Type: Other Tank Status: Removed Install Date: Not reported Content: Unknown Not reported Capacity: Corrosion Protection Tank: Not reported CAS #: Not reported Regulated: Yes Overfill Device Installed: No

Spill Device Installed: No
Release Detection On Tank: Not reported
Date Removed: 9/18/1992
Date Last Use: 9/18/1992
Date Abandoned/Closed: Not reported

AST/UST: UST
Corrosion Protection Piping: Not reported
Piping Material: Unknown
Piping Type: Not reported
Release Detection On Piping: Not reported

AIRS:

Facility Id: 1431370790

Permit Classification: A

Emission Units Meeting Def of Trivial Outlined in EngGuide62: 0

Insignificant Emission Units: 17
Significant Emission Units: 1
Contact First Name: Step

Contact First Name: Stephanie Contact Last Name: Chapman

Mailing Address 1: 6000 FERNVIEW AV.

Mailing Address 2: Not reported

Mailing City/State/Zip: Cincinnati, OH 45212

Contact Phone: 5133662280

U004089844

MAP FINDINGS Map ID

Direction Distance

EDR ID Number Elevation Site Database(s) **EPA ID Number**

EMERSON ELECTRIC CO FUSITE DIV FERNVIEW AVE, CINCINNATI (Continued)

U004089844

N/A

S106408677

Contact EMail: Stephanie.chapman@emerson.com

Lat Deg: 39 Lat Min: 10 Lat Sec: 41 Lon Deg: -84 27 Lon Min: Lon Sec: 45

GULF OIL GAS STATION FORMER, CINCINNATI OH DERR \$118254842 59

NNE 2290 LOSANTIVILLE AVE CINCINNATI, OH 45237

1/2-1 0.655 mi.

3460 ft.

DERR: Relative:

DERR ID: 531003182 Lower

District: **SWDO** Actual:

Lat/Long: Not reported 606 ft. Program: Site Assessment

Decode for ActivitySite Assessment

AMERICAN LAUNDRY MACHINE INC, CINCINNATI **O60** OH DERR

SSW **5050 SECTION AVE OH INST CONTROL** N/A OH VCP

1/2-1 CINCINNATI, OH 45212

0.766 mi.

4044 ft. Site 1 of 2 in cluster O

DERR: Relative:

DERR ID: 531002281 Higher District: **SWDO**

Actual: Lat/Long: 39.1669 -84.4615

618 ft. Program: **Clean Ohio Fund Voluntary Action Program**

Decode for ActivityClean Ohio Fund, Voluntary Action Program

INST CONTROL:

NFA Number: Not reported Land Use: Not reported 531002281 Site Id: Project Id: 531002281004 District: **SWDO**

Lat/Long: 39.16693 / -84.46159

Program Area: VAP Project Type: NFA 90 Day

IC Type: Commercial Use Restriction

IC Mechanism: **Environmental Covennant IAW UECA**

Prog Area Decode: Voluntary Action Program

NFA Number: Not reported Land Use: Not reported 531002281 Site Id: Project Id: 531002281004

SWDO District:

Lat/Long: 39.16693 / -84.46159

Program Area: VAP Project Type: NFA 90 Day

IC Type: Industrial Use Restriction

Direction Distance

Elevation Site Database(s) EPA ID Number

AMERICAN LAUNDRY MACHINE INC, CINCINNATI (Continued)

S106408677

EDR ID Number

IC Mechanism: Environmental Covennant IAW UECA

Prog Area Decode: Voluntary Action Program

NFA Number: Not reported
Land Use: Not reported
Site Id: 531002281
Project Id: 531002281004
District: SWDO

Lat/Long: 39.16693 / -84.46159

Program Area: VAP
Project Type: NFA 90 Day

IC Type: Potable & Non-potable GW Extraction/Use Restriction

IC Mechanism: Environmental Covennant IAW UECA

Prog Area Decode: Voluntary Action Program

 NFA Number:
 07NFA273

 Land Use:
 Commercial

 Site Id:
 531002281

 Project Id:
 531002281004

District: SWDO

Lat/Long: 39.16693 / -84.46159

Program Area: VAP
Project Type: NFA 90 Day
IC Type: Not reported
IC Mechanism: Not reported

Prog Area Decode: Voluntary Action Program

NFA Number: Not reported
Land Use: Not reported
Site Id: 531002281
Project Id: 531002281010
District: SWDO
Lat/Long: Not reported
Program Area: VAP

Project Type: NFA 90 Day

IC Type: Commercial Use Restriction

IC Mechanism: Environmental Covennant IAW UECA

Prog Area Decode: Voluntary Action Program

NFA Number: Not reported
Land Use: Not reported
Site Id: 531002281
Project Id: 531002281010
District: SWDO
Lat/Long: Not reported
Program Area: VAP

Project Type: NFA 90 Day

IC Type: Industrial Use Restriction

IC Mechanism: Environmental Covennant IAW UECA

Prog Area Decode: Voluntary Action Program

NFA Number: Not reported
Land Use: Not reported
Site Id: 531002281
Project Id: 531002281010
District: SWDO
Lat/Long: Not reported

MAP FINDINGS Map ID

Direction Distance

EDR ID Number Elevation Site Database(s) **EPA ID Number**

AMERICAN LAUNDRY MACHINE INC, CINCINNATI (Continued)

S106408677

Program Area: VAP

Project Type: NFA 90 Day

IC Type: Potable & Non-potable GW Extraction/Use Restriction

IC Mechanism: Environmental Covennant IAW UECA

Prog Area Decode: Voluntary Action Program

NFA Number: 14NFA594

Land Use: Commercial/Industrial

Site Id: 531002281 Project Id: 531002281010 **SWDO** District: Lat/Long: Not reported

VAP Program Area:

Project Type: NFA 90 Day IC Type: Not reported IC Mechanism: Not reported

Voluntary Action Program Prog Area Decode:

OH VCP:

OH EPA District: SWDO Alias Name: Not reported 39.16693 Latitude: Longitude: -84.46159 Old Program Id: 04TA028

Project Type: VAP Technical Assistance

DERR ID: 531002281

OH EPA District: SWDO Alias Name: Not reported 39.16693 Latitude: Longitude: -84.46159 Old Program Id: 07NFA273 Project Type: NFA 90 Day DERR ID: 531002281

OH EPA District: SWDO Alias Name: Not reported Latitude: 39.16693 -84.46159 Longitude: Old Program Id: 14NFA594 Project Type: NFA 90 Day DERR ID: 531002281

OH EPA District: SWDO Alias Name: Not reported 39.16693 Latitude: Longitude: -84.46159 Old Program Id: Not reported

Project Type: VAP Institutional Control Inspection

DERR ID: 531002281

OH EPA District: SWDO Alias Name: Not reported 39.16693 Latitude: Longitude: -84.46159 Old Program Id: Not reported

Project Type: VAP Technical Assistance

Direction Distance

Distance Elevation Site EDR ID Number

Database(s) EPA ID Number

AMERICAN LAUNDRY MACHINE INC, CINCINNATI (Continued)

S106408677

OH VCP

OH SPILLS

OH NPDES

OH BROWNFIELDS

DERR ID: 531002281

OH EPA District: SWDO
Alias Name: Not reported
Latitude: 39.16693
Longitude: -84.46159
Old Program Id: 02TA055

Project Type: VAP Technical Assistance

DERR ID: 531002281

OH EPA District: SWDO
Alias Name: Not reported
Latitude: 39.16693
Longitude: -84.46159
Old Program Id: 07PAY029
Project Type: VAP PAYGO
DERR ID: 531002281

NORCO, NORWOOD OH DERR S101999045
4953 SECTION AVE OH INST CONTROL N/A

SSW 4953 SECTION AVE 1/2-1 NORWOOD, OH 45212 0.771 mi.

4073 ft. Site 2 of 2 in cluster O

Relative:

O61

Higher DERR:

DERR ID: 531002790

Actual: District: SWDO
616 ft. Lat/Long: 39.1676 -84.4611

Program: Clean Ohio Fund Voluntary Action Program
Decode for ActivityClean Ohio Fund, Voluntary Action Program

INST CONTROL:

NFA Number: Not reported Land Use: Not reported Site Id: 531002790 Project Id: 531002790003 District: **SWDO** Lat/Long: Not reported Program Area: VAP Project Type: NFA 90 Day

IC Type: NFA 90 Day
Commercial Use Restriction

IC Mechanism: Environmental Covennant IAW UECA

Prog Area Decode: Voluntary Action Program

Project Type: NFA 90 Day

IC Type: Industrial Use Restriction

IC Mechanism: Environmental Covennant IAW UECA

Prog Area Decode: Voluntary Action Program

Direction Distance

Elevation Site Database(s) EPA ID Number

NORCO, NORWOOD (Continued)

Project Type:

S101999045

EDR ID Number

NFA Number: Not reported
Land Use: Not reported
Site Id: 531002790
Project Id: 531002790003
District: SWDO
Lat/Long: Not reported
Program Area: VAP

IC Type: Potable & Non-potable GW Extraction/Use Restriction

IC Mechanism: Environmental Covennant IAW UECA

NFA 90 Day

Prog Area Decode: Voluntary Action Program

NFA Number: 14NFA560

Land Use: Commercial/Industrial

 Site Id:
 531002790

 Project Id:
 531002790003

 District:
 SWDO

 Lat/Long:
 Not reported

 Program Area:
 VAP

Project Type: NFA 90 Day
IC Type: Not reported
IC Mechanism: Not reported

Prog Area Decode: Voluntary Action Program

OH VCP:

OH EPA District: SWDO
Alias Name: Not reported
Latitude: 39.16763
Longitude: -84.46119
Old Program Id: Not reported

Project Type: VAP Technical Assistance

DERR ID: 531002790

OH EPA District: SWDO
Alias Name: Not reported
Latitude: 39.16763
Longitude: -84.46119
Old Program Id: 14NFA560
Project Type: NFA 90 Day
DERR ID: 531002790

BROWNFIELDS:

App Id: 911
District: SWDO

Community Name: City of Norwood

Community Website: www.norwood-ohio.com

Contact Name: Stoker, Gerry

Contact Title: Building Commissioner
Contact Address: 4645 Montgomery Road
Contact County: Hamilton

Contact County: Hamilton
Contact City/State/Zip: Norwood, OH
Contact Phone: (513) 458-4510
Contact Email: Gerry@stoker.org

Current Land Use: Other;
Current Land Use (Other): VAcant;
Past Land Use: Industrial;

Direction Distance

Elevation Site Database(s) EPA ID Number

NORCO, NORWOOD (Continued)

S101999045

EDR ID Number

Past Land Use (Other):

Current Zoning:

Vacancy:

Vacant

Site Size (Acres):

Usable Buildings:

Building Space (Sq. Ft.):

Not reported

M2-PUD

Vacant

3.28

Usable Buildings:

0

61,262

Utilities Available: Electrical; Water; Sewer; Natural Gas Service;

Parcel Numbers: 651-0044-0002-00

Environmental Assessment: Asbestos Inspection Report; Phase I; Phase II;

General Comments: Not reported

Property History: Norco (Norwood Sash and Door Company), Norco, Millwork facility, wood

products manufacturing for homes and garages.,; Norwood Sash and Door Company, Sears, Roebuck, and Company, Millwork facility, wood products manufacturing for homes and garages., 01-JAN-45; Standard Millwork Company, Unavailable, Millwork facility, wood products

manufacturing for homes and garages., 01-JAN-12;

Proximity: * This property is one-half mile from both the Norwood Lateral (State

Route 562) and Reading Road (U.S. Highway 42); one mile from I-71;

and two miles from I-75.* The property is 21 miles from the

Cincinnati-Northern Kentucky International Airport.* The property is less than one-fourth mile from a Baltimore and Ohio Railroad.* The property is three miles from the Ohio River.* The property is accessible to pedestrians and public transportation is available

(Southwest Ohio RTA).

COF Project: CORF
Date Entered: 07/12/2010
Owner Permission Rec: Yes
Associated Sites: 531002790

SPILLS:

Spill No.: 1012-31-3418 Spill Number: 3418 Spill Month/Year: 12/2010 Date Spill Reported: 12/28/2010 Reporter Name: TRACE LAWLESS Confidential: Not reported District Code: SW Employee Number: 1767 South West District C Decode: **ASBESTOS** Product Spilled Name:

OH NPDES:

Lat/Long:

Issue Date: 12/30/2014
Township: Not reported
Facility Npdes Permit: 1GC05249*AG
Applicant Name: ROBINS & MORTON

Applicant Address: 400 SHADES CREEK PKWY BIRMINGHAM, AL 35209

Issue Date: 03/16/2011
Township: Not reported
Facility Npdes Permit: 1GC03899*AG

Applicant Name: SECTION ROAD REDEVELOPMENT

Not reported

Applicant Address: 2135 DANA AVE STE 200 CINCINNATI, OH 45207

Issue Date: 05/11/2012

Direction Distance

Distance Elevation Site EDR ID Number

Database(s) EPA ID Number

NORCO, NORWOOD (Continued) S101999045

Township: Not reported Facility Npdes Permit: 1GC04266*AG

Applicant Name: SECTION ROAD REDEVELOPMENT LLC

Applicant Address: 2135 DANA AVE STE 200 CINCINNATI, OH 45207

62 INNOVATIVE WOODWORKING, NORWOOD OH DERR S114565200

1901 ROSS AVE N/A

1/2-1 NORWOOD, OH 45212

0.829 mi. 4379 ft.

ssw

Relative: DERR:

 Lower
 DERR ID:
 531003079

 District:
 SWDO

 Actual:
 Lat/Long:
 Not reported

 590 ft.
 Program:
 Site Assessment

Decode for ActivitySite Assessment

63 SMITH & NIXON MFG FORMER, NORWOOD OH DERR S111323392 SSW 4817 SECTION AVE OH BROWNFIELDS N/A

1/2-1 NORWOOD, OH 45212

0.946 mi. 4995 ft.

Relative: DERR:

 Higher
 DERR ID:
 531002877

 District:
 SWDO

 Actual:
 Lat/Long:
 Not reported

 617 ft.
 Program:
 Clean Ohio Fund

Decode for ActivityClean Ohio Fund

BROWNFIELDS:

App Id: 1893 District: SWDO

Community Name: City of Norwood
Community Website: www.norwood-ohio.com

Contact Name: Stoker, Gerry

Contact Title: Building Commissioner
Contact Address: 4645 Montgomery Road

Contact County: Hamilton Contact City/State/Zip: Norwood, OH Contact Phone: (513) 458-4510 Gerry@stoker.org Contact Email: **Current Land Use:** Not reported Current Land Use (Other): Not reported Past Land Use: Industrial; Past Land Use (Other): Not reported Current Zoning: M2 Vacancy: Vacant

Site Size (Acres): 4.16
Usable Buildings: 0
Building Space (Sq. Ft.): 0

Utilities Available: Electrical; Water; Sewer; Natural Gas Service; Parcel Numbers: 651-0044-0006-00 & 651-0044-0011-00

Environmental Assessment: Phase I; General Comments: Not reported

Distance Elevation Site

Site Database(s) EPA ID Number

SMITH & NIXON MFG FORMER, NORWOOD (Continued)

S111323392

EDR ID Number

Property History: Corcoran Manufacturing Company, Corcoran Manufacturing Company, Auto

parts manufacturing, 01-JAN-60; Trumbull Electric Manufacturing Company, Trumbull Electric Manufacturing Company and Distribution Division of GE, Manufacture of electric equipment, panels, etc. and Engine assembly, 01-JAN-90; Smith and Nixon Piano Manufacturing Company, Smith and Nixon Piano Manufacturing Company, Piano

Manufacturing and Associated Woodworking, 01-JAN-30;

Proximity: This property is one-half mile from the Norwood Lateral (State Route

562), Reading Road (U.S. Highway 42) and I-71; and two miles from I-75. The property is 22 miles from the Cincinnati-Northern Kentucky International Airport. The property is less than one-fourth mile from a Baltimore and Ohio Railroad. The property is three miles from the Ohio River. The property is accessible to pedestrians and public

transportation is available (Southwest Ohio RTA).

COF Project: Not reported
Date Entered: 09/26/2011
Owner Permission Rec: Yes

Associated Sites: Not reported

Count: 3 records. ORPHAN SUMMARY

City	EDR ID	Site Name	Site Address	Zip	Database(s)
CINCINNATI	S105905107	BALL FURNITURE	77-98 READING RD	45237	OH UNREG LTANKS
CINCINNATI	U004206692	FRENCH PARK	SECTION RD	45237	OH LUST, OH UST
NORWOOD	S104517719	GLOBE LOT NORWOOD	CARTHAGE & OLD W NORWOOD AVE	45212	OH DERR, OH ENG CONTROLS, OH INST CONTROL, OH VCP

To maintain currency of the following federal and state databases, EDR contacts the appropriate governmental agency on a monthly or quarterly basis, as required.

Number of Days to Update: Provides confirmation that EDR is reporting records that have been updated within 90 days from the date the government agency made the information available to the public.

STANDARD ENVIRONMENTAL RECORDS

Federal NPL site list

NPL: National Priority List

National Priorities List (Superfund). The NPL is a subset of CERCLIS and identifies over 1,200 sites for priority cleanup under the Superfund Program. NPL sites may encompass relatively large areas. As such, EDR provides polygon coverage for over 1,000 NPL site boundaries produced by EPA's Environmental Photographic Interpretation Center (EPIC) and regional EPA offices.

Date of Government Version: 10/30/2015 Source: EPA
Date Data Arrived at EDR: 11/07/2015 Telephone: N/A

Date Made Active in Reports: 01/04/2016 Last EDR Contact: 01/26/2016

Number of Days to Update: 58 Next Scheduled EDR Contact: 04/18/2016
Data Release Frequency: Quarterly

NPL Site Boundaries

Sources

EPA's Environmental Photographic Interpretation Center (EPIC)

Telephone: 202-564-7333

EPA Region 1 EPA Region 6

Telephone 617-918-1143 Telephone: 214-655-6659

EPA Region 3 EPA Region 7

Telephone 215-814-5418 Telephone: 913-551-7247

EPA Region 4 EPA Region 8

Telephone 404-562-8033 Telephone: 303-312-6774

EPA Region 5 EPA Region 9

Telephone 312-886-6686 Telephone: 415-947-4246

EPA Region 10

Telephone 206-553-8665

Proposed NPL: Proposed National Priority List Sites

A site that has been proposed for listing on the National Priorities List through the issuance of a proposed rule in the Federal Register. EPA then accepts public comments on the site, responds to the comments, and places on the NPL those sites that continue to meet the requirements for listing.

Date of Government Version: 10/30/2015 Source: EPA
Date Data Arrived at EDR: 11/07/2015 Telephone: N/A

Number of Days to Update: 58 Next Scheduled EDR Contact: 04/18/2016
Data Release Frequency: Quarterly

NPL LIENS: Federal Superfund Liens

Federal Superfund Liens. Under the authority granted the USEPA by CERCLA of 1980, the USEPA has the authority to file liens against real property in order to recover remedial action expenditures or when the property owner received notification of potential liability. USEPA compiles a listing of filed notices of Superfund Liens.

Date of Government Version: 10/15/1991 Date Data Arrived at EDR: 02/02/1994 Date Made Active in Reports: 03/30/1994

Number of Days to Update: 56

Source: EPA Telephone: 202-564-4267

Last EDR Contact: 08/15/2011

Next Scheduled EDR Contact: 11/28/2011 Data Release Frequency: No Update Planned

Federal Delisted NPL site list

Delisted NPL: National Priority List Deletions

The National Oil and Hazardous Substances Pollution Contingency Plan (NCP) establishes the criteria that the EPA uses to delete sites from the NPL. In accordance with 40 CFR 300.425.(e), sites may be deleted from the NPL where no further response is appropriate.

Date of Government Version: 10/30/2015 Date Data Arrived at EDR: 11/07/2015 Date Made Active in Reports: 01/04/2016

Number of Days to Update: 58

Source: EPA Telephone: N/A

Last EDR Contact: 01/26/2016

Next Scheduled EDR Contact: 04/18/2016 Data Release Frequency: Quarterly

Federal CERCLIS list

FEDERAL FACILITY: Federal Facility Site Information listing

A listing of National Priority List (NPL) and Base Realignment and Closure (BRAC) sites found in the Comprehensive Environmental Response, Compensation and Liability Information System (CERCLIS) Database where EPA Federal Facilities Restoration and Reuse Office is involved in cleanup activities.

Date of Government Version: 03/26/2015 Date Data Arrived at EDR: 04/08/2015 Date Made Active in Reports: 06/11/2015

Number of Days to Update: 64

Source: Environmental Protection Agency

Telephone: 703-603-8704 Last EDR Contact: 01/06/2016

Next Scheduled EDR Contact: 04/18/2016 Data Release Frequency: Varies

CERCLIS: Comprehensive Environmental Response, Compensation, and Liability Information System

CERCLIS contains data on potentially hazardous waste sites that have been reported to the USEPA by states, municipalities, private companies and private persons, pursuant to Section 103 of the Comprehensive Environmental Response, Compensation, and Liability Act (CERCLA). CERCLIS contains sites which are either proposed to or on the National Priorities List (NPL) and sites which are in the screening and assessment phase for possible inclusion on the NPL.

Date of Government Version: 10/25/2013 Date Data Arrived at EDR: 11/11/2013 Date Made Active in Reports: 02/13/2014

Number of Days to Update: 94

Source: EPA Telephone: 703-412-9810 Last EDR Contact: 11/23/2015

Next Scheduled EDR Contact: 03/07/2016 Data Release Frequency: Quarterly

Federal CERCLIS NFRAP site List

CERCLIS-NFRAP: CERCLIS No Further Remedial Action Planned

Archived sites are sites that have been removed and archived from the inventory of CERCLIS sites. Archived status indicates that, to the best of EPA's knowledge, assessment at a site has been completed and that EPA has determined no further steps will be taken to list this site on the National Priorities List (NPL), unless information indicates this decision was not appropriate or other considerations require a recommendation for listing at a later time. This decision does not necessarily mean that there is no hazard associated with a given site; it only means that, based upon available information, the location is not judged to be a potential NPL site.

Date of Government Version: 10/25/2013 Date Data Arrived at EDR: 11/11/2013 Date Made Active in Reports: 02/13/2014

Number of Days to Update: 94

Source: EPA Telephone: 703-412-9810 Last EDR Contact: 11/23/2015

Next Scheduled EDR Contact: 03/07/2016
Data Release Frequency: Quarterly

Federal RCRA CORRACTS facilities list

CORRACTS: Corrective Action Report

CORRACTS identifies hazardous waste handlers with RCRA corrective action activity.

Date of Government Version: 06/09/2015 Date Data Arrived at EDR: 06/26/2015 Date Made Active in Reports: 09/16/2015

Number of Days to Update: 82

Source: EPA

Telephone: 800-424-9346 Last EDR Contact: 12/18/2015

Next Scheduled EDR Contact: 04/11/2016 Data Release Frequency: Quarterly

Federal RCRA non-CORRACTS TSD facilities list

RCRA-TSDF: RCRA - Treatment, Storage and Disposal

RCRAInfo is EPA's comprehensive information system, providing access to data supporting the Resource Conservation and Recovery Act (RCRA) of 1976 and the Hazardous and Solid Waste Amendments (HSWA) of 1984. The database includes selective information on sites which generate, transport, store, treat and/or dispose of hazardous waste as defined by the Resource Conservation and Recovery Act (RCRA). Transporters are individuals or entities that move hazardous waste from the generator offsite to a facility that can recycle, treat, store, or dispose of the waste. TSDFs treat, store, or dispose of the waste.

Date of Government Version: 06/09/2015 Date Data Arrived at EDR: 06/26/2015 Date Made Active in Reports: 09/16/2015

Number of Days to Update: 82

Source: Environmental Protection Agency

Telephone: 312-886-6186 Last EDR Contact: 12/18/2015

Next Scheduled EDR Contact: 04/11/2016 Data Release Frequency: Quarterly

Federal RCRA generators list

RCRA-LQG: RCRA - Large Quantity Generators

RCRAInfo is EPA's comprehensive information system, providing access to data supporting the Resource Conservation and Recovery Act (RCRA) of 1976 and the Hazardous and Solid Waste Amendments (HSWA) of 1984. The database includes selective information on sites which generate, transport, store, treat and/or dispose of hazardous waste as defined by the Resource Conservation and Recovery Act (RCRA). Large quantity generators (LQGs) generate over 1,000 kilograms (kg) of hazardous waste, or over 1 kg of acutely hazardous waste per month.

Date of Government Version: 06/09/2015 Date Data Arrived at EDR: 06/26/2015 Date Made Active in Reports: 09/16/2015

Number of Days to Update: 82

Source: Environmental Protection Agency

Telephone: 312-886-6186 Last EDR Contact: 12/18/2015

Next Scheduled EDR Contact: 04/11/2016 Data Release Frequency: Quarterly

RCRA-SQG: RCRA - Small Quantity Generators

RCRAInfo is EPA's comprehensive information system, providing access to data supporting the Resource Conservation and Recovery Act (RCRA) of 1976 and the Hazardous and Solid Waste Amendments (HSWA) of 1984. The database includes selective information on sites which generate, transport, store, treat and/or dispose of hazardous waste as defined by the Resource Conservation and Recovery Act (RCRA). Small quantity generators (SQGs) generate between 100 kg and 1,000 kg of hazardous waste per month.

Date of Government Version: 06/09/2015 Date Data Arrived at EDR: 06/26/2015 Date Made Active in Reports: 09/16/2015

Number of Days to Update: 82

Source: Environmental Protection Agency

Telephone: 312-886-6186 Last EDR Contact: 12/18/2015

Next Scheduled EDR Contact: 04/11/2016 Data Release Frequency: Quarterly

RCRA-CESQG: RCRA - Conditionally Exempt Small Quantity Generators

RCRAInfo is EPA's comprehensive information system, providing access to data supporting the Resource Conservation and Recovery Act (RCRA) of 1976 and the Hazardous and Solid Waste Amendments (HSWA) of 1984. The database includes selective information on sites which generate, transport, store, treat and/or dispose of hazardous waste as defined by the Resource Conservation and Recovery Act (RCRA). Conditionally exempt small quantity generators (CESQGs) generate less than 100 kg of hazardous waste, or less than 1 kg of acutely hazardous waste per month.

Date of Government Version: 06/09/2015 Date Data Arrived at EDR: 06/26/2015 Date Made Active in Reports: 09/16/2015

Number of Days to Update: 82

Source: Environmental Protection Agency

Telephone: 312-886-6186 Last EDR Contact: 12/18/2015

Next Scheduled EDR Contact: 04/11/2016 Data Release Frequency: Varies

Federal institutional controls / engineering controls registries

LUCIS: Land Use Control Information System

LUCIS contains records of land use control information pertaining to the former Navy Base Realignment and Closure properties.

Date of Government Version: 05/28/2015 Date Data Arrived at EDR: 05/29/2015 Date Made Active in Reports: 06/11/2015

Number of Days to Update: 13

Source: Department of the Navy Telephone: 843-820-7326 Last EDR Contact: 11/13/2015

Next Scheduled EDR Contact: 02/29/2016 Data Release Frequency: Varies

US ENG CONTROLS: Engineering Controls Sites List

A listing of sites with engineering controls in place. Engineering controls include various forms of caps, building foundations, liners, and treatment methods to create pathway elimination for regulated substances to enter environmental media or effect human health.

Date of Government Version: 09/10/2015 Date Data Arrived at EDR: 09/11/2015 Date Made Active in Reports: 11/03/2015

Number of Days to Update: 53

Source: Environmental Protection Agency

Telephone: 703-603-0695 Last EDR Contact: 11/24/2015

Next Scheduled EDR Contact: 03/14/2016 Data Release Frequency: Varies

US INST CONTROL: Sites with Institutional Controls

A listing of sites with institutional controls in place. Institutional controls include administrative measures, such as groundwater use restrictions, construction restrictions, property use restrictions, and post remediation care requirements intended to prevent exposure to contaminants remaining on site. Deed restrictions are generally required as part of the institutional controls.

Date of Government Version: 09/10/2015 Date Data Arrived at EDR: 09/11/2015 Date Made Active in Reports: 11/03/2015

Number of Days to Update: 53

Source: Environmental Protection Agency

Telephone: 703-603-0695 Last EDR Contact: 11/24/2015

Next Scheduled EDR Contact: 03/14/2016

Data Release Frequency: Varies

Federal ERNS list

ERNS: Emergency Response Notification System

Emergency Response Notification System. ERNS records and stores information on reported releases of oil and hazardous substances.

Date of Government Version: 06/22/2015 Date Data Arrived at EDR: 06/26/2015 Date Made Active in Reports: 09/16/2015

Number of Days to Update: 82

Source: National Response Center, United States Coast Guard

Telephone: 202-267-2180 Last EDR Contact: 12/29/2015

Next Scheduled EDR Contact: 04/11/2016 Data Release Frequency: Annually

State- and tribal - equivalent CERCLIS

SHWS: This state does not maintain a SHWS list. See the Federal CERCLIS list and Federal NPL list.

State Hazardous Waste Sites. State hazardous waste site records are the states' equivalent to CERCLIS. These sites may or may not already be listed on the federal CERCLIS list. Priority sites planned for cleanup using state funds (state equivalent of Superfund) are identified along with sites where cleanup will be paid for by potentially responsible parties. Available information varies by state.

Date of Government Version: N/A Date Data Arrived at EDR: N/A Date Made Active in Reports: N/A Number of Days to Update: N/A Source: Ohio EPA Telephone: 614-644-2924 Last EDR Contact: 02/08/2016

Next Scheduled EDR Contact: 05/23/2016

Data Release Frequency: N/A

DERR: Division of Emergency & Remedial Response's Database

The DERR listings contains sites from all of Ohio that are in the Division of Environmental Response and Revitalization (DERR) database, which is an index of sites for which our district offices maintain files. The database is NOT a record of contaminated sites or sites suspected of contamination. Not all sites in the database are contaminated, and a site's absence from the database does not imply that it is uncontaminated.

Date of Government Version: 10/09/2015 Date Data Arrived at EDR: 10/09/2015 Date Made Active in Reports: 12/04/2015

Number of Days to Update: 56

Source: Ohio EPA Telephone: 614-644-3538 Last EDR Contact: 11/09/2015

Next Scheduled EDR Contact: 02/22/2016 Data Release Frequency: Semi-Annually

State and tribal landfill and/or solid waste disposal site lists

SWF/LF: Licensed Solid Waste Facilities

Solid Waste Facilities/Landfill Sites. SWF/LF type records typically contain an inventory of solid waste disposal facilities or landfills in a particular state. Depending on the state, these may be active or inactive facilities or open dumps that failed to meet RCRA Subtitle D Section 4004 criteria for solid waste landfills or disposal sites.

Date of Government Version: 07/24/2015 Date Data Arrived at EDR: 10/20/2015 Date Made Active in Reports: 12/04/2015

Number of Days to Update: 45

Source: Ohio Environmental Protection Agency

Telephone: 614-644-2621 Last EDR Contact: 01/12/2016

Next Scheduled EDR Contact: 04/25/2016 Data Release Frequency: Annually

State and tribal leaking storage tank lists

LUST: Leaking Underground Storage Tank File

Leaking Underground Storage Tank Incident Reports. LUST records contain an inventory of reported leaking underground storage tank incidents. Not all states maintain these records, and the information stored varies by state.

Date of Government Version: 11/15/2015 Date Data Arrived at EDR: 11/19/2015 Date Made Active in Reports: 01/06/2016

Number of Days to Update: 48

Source: Department of Commerce Telephone: 614-752-8200 Last EDR Contact: 11/19/2015

Next Scheduled EDR Contact: 02/29/2016 Data Release Frequency: Quarterly

INDIAN LUST R5: Leaking Underground Storage Tanks on Indian Land

Leaking underground storage tanks located on Indian Land in Michigan, Minnesota and Wisconsin.

Date of Government Version: 11/04/2015 Date Data Arrived at EDR: 11/13/2015 Date Made Active in Reports: 01/04/2016

Number of Days to Update: 52

Source: EPA, Region 5 Telephone: 312-886-7439 Last EDR Contact: 01/25/2016

Next Scheduled EDR Contact: 05/09/2016 Data Release Frequency: Varies

INDIAN LUST R1: Leaking Underground Storage Tanks on Indian Land
A listing of leaking underground storage tank locations on Indian Land.

Date of Government Version: 10/27/2015 Date Data Arrived at EDR: 10/29/2015 Date Made Active in Reports: 01/04/2016

Number of Days to Update: 67

Source: EPA Region 1 Telephone: 617-918-1313 Last EDR Contact: 02/08/2016

Next Scheduled EDR Contact: 05/09/2016 Data Release Frequency: Varies

INDIAN LUST R10: Leaking Underground Storage Tanks on Indian Land LUSTs on Indian land in Alaska, Idaho, Oregon and Washington.

Date of Government Version: 07/21/2015 Date Data Arrived at EDR: 07/29/2015 Date Made Active in Reports: 10/13/2015

Number of Days to Update: 76

Source: EPA Region 10 Telephone: 206-553-2857 Last EDR Contact: 01/25/2016

Next Scheduled EDR Contact: 05/09/2016 Data Release Frequency: Quarterly

INDIAN LUST R9: Leaking Underground Storage Tanks on Indian Land LUSTs on Indian land in Arizona, California, New Mexico and Nevada

Date of Government Version: 01/08/2015 Date Data Arrived at EDR: 01/08/2015 Date Made Active in Reports: 02/09/2015

Number of Days to Update: 32

Source: Environmental Protection Agency

Telephone: 415-972-3372 Last EDR Contact: 01/27/2016

Next Scheduled EDR Contact: 05/09/2016 Data Release Frequency: Quarterly

INDIAN LUST R8: Leaking Underground Storage Tanks on Indian Land

LUSTs on Indian land in Colorado, Montana, North Dakota, South Dakota, Utah and Wyoming.

Date of Government Version: 04/30/2015 Date Data Arrived at EDR: 05/05/2015 Date Made Active in Reports: 06/22/2015

Number of Days to Update: 48

Source: EPA Region 8 Telephone: 303-312-6271 Last EDR Contact: 01/25/2016

Next Scheduled EDR Contact: 05/09/2016 Data Release Frequency: Quarterly

INDIAN LUST R7: Leaking Underground Storage Tanks on Indian Land LUSTs on Indian land in Iowa, Kansas, and Nebraska

Date of Government Version: 03/30/2015 Date Data Arrived at EDR: 04/28/2015 Date Made Active in Reports: 06/22/2015

Number of Days to Update: 55

Source: EPA Region 7 Telephone: 913-551-7003 Last EDR Contact: 01/25/2016

Next Scheduled EDR Contact: 05/09/2016 Data Release Frequency: Varies

INDIAN LUST R6: Leaking Underground Storage Tanks on Indian Land LUSTs on Indian land in New Mexico and Oklahoma.

Date of Government Version: 05/13/2015 Date Data Arrived at EDR: 08/03/2015 Date Made Active in Reports: 10/13/2015

Number of Days to Update: 71

Source: EPA Region 6 Telephone: 214-665-6597 Last EDR Contact: 01/25/2016

Next Scheduled EDR Contact: 05/09/2016 Data Release Frequency: Varies

INDIAN LUST R4: Leaking Underground Storage Tanks on Indian Land LUSTs on Indian land in Florida, Mississippi and North Carolina.

Date of Government Version: 11/24/2015 Date Data Arrived at EDR: 12/01/2015 Date Made Active in Reports: 01/04/2016

Number of Days to Update: 34

Source: EPA Region 4 Telephone: 404-562-8677 Last EDR Contact: 01/25/2016

Next Scheduled EDR Contact: 05/09/2016 Data Release Frequency: Semi-Annually

UNREG LTANKS: Ohio Leaking UST File

A suspected or confirmed release of petroleum from a non-regulated UST.

Date of Government Version: 08/25/1999 Date Data Arrived at EDR: 08/19/2003 Date Made Active in Reports: 08/26/2003

Number of Days to Update: 7

Source: Department of Commerce Telephone: 614-752-7938 Last EDR Contact: 08/01/2003 Next Scheduled EDR Contact: N/A

Data Release Frequency: No Update Planned

State and tribal registered storage tank lists

FEMA UST: Underground Storage Tank Listing

A listing of all FEMA owned underground storage tanks.

Date of Government Version: 01/01/2010 Date Data Arrived at EDR: 02/16/2010 Date Made Active in Reports: 04/12/2010

Number of Days to Update: 55

Source: FEMA

Telephone: 202-646-5797 Last EDR Contact: 01/08/2016

Next Scheduled EDR Contact: 04/25/2016 Data Release Frequency: Varies

UST: Underground Storage Tank Tank File

Registered Underground Storage Tanks. UST's are regulated under Subtitle I of the Resource Conservation and Recovery Act (RCRA) and must be registered with the state department responsible for administering the UST program. Available information varies by state program.

Date of Government Version: 11/15/2015 Date Data Arrived at EDR: 11/19/2015 Date Made Active in Reports: 01/06/2016

Number of Days to Update: 48

Source: Department of Commerce Telephone: 614-752-8200 Last EDR Contact: 11/19/2015

Next Scheduled EDR Contact: 02/29/2016 Data Release Frequency: Quarterly

AST: Above Ground Storage Tanks

A listing of aboveground storage tank site locations in the state.

Date of Government Version: 12/07/2015 Date Data Arrived at EDR: 12/08/2015 Date Made Active in Reports: 01/06/2016

Number of Days to Update: 29

Source: Department of Commerce Telephone: 614-752-7037 Last EDR Contact: 02/08/2016

Next Scheduled EDR Contact: 05/23/2016

Data Release Frequency: Varies

INDIAN UST R10: Underground Storage Tanks on Indian Land

The Indian Underground Storage Tank (UST) database provides information about underground storage tanks on Indian land in EPA Region 10 (Alaska, Idaho, Oregon, Washington, and Tribal Nations).

Date of Government Version: 07/21/2015 Date Data Arrived at EDR: 07/29/2015 Date Made Active in Reports: 10/13/2015

Number of Days to Update: 76

Source: EPA Region 10 Telephone: 206-553-2857 Last EDR Contact: 01/25/2016

Next Scheduled EDR Contact: 05/09/2016 Data Release Frequency: Quarterly

INDIAN UST R9: Underground Storage Tanks on Indian Land

The Indian Underground Storage Tank (UST) database provides information about underground storage tanks on Indian land in EPA Region 9 (Arizona, California, Hawaii, Nevada, the Pacific Islands, and Tribal Nations).

Date of Government Version: 12/14/2014 Date Data Arrived at EDR: 02/13/2015 Date Made Active in Reports: 03/13/2015

Number of Days to Update: 28

Source: EPA Region 9 Telephone: 415-972-3368 Last EDR Contact: 01/27/2016

Next Scheduled EDR Contact: 05/09/2016 Data Release Frequency: Quarterly

INDIAN UST R8: Underground Storage Tanks on Indian Land

The Indian Underground Storage Tank (UST) database provides information about underground storage tanks on Indian land in EPA Region 8 (Colorado, Montana, North Dakota, South Dakota, Utah, Wyoming and 27 Tribal Nations).

Date of Government Version: 07/28/2015 Date Data Arrived at EDR: 08/14/2015 Date Made Active in Reports: 10/13/2015

Number of Days to Update: 60

Source: EPA Region 8 Telephone: 303-312-6137 Last EDR Contact: 01/25/2016

Next Scheduled EDR Contact: 05/09/2016 Data Release Frequency: Quarterly

INDIAN UST R7: Underground Storage Tanks on Indian Land

The Indian Underground Storage Tank (UST) database provides information about underground storage tanks on Indian land in EPA Region 7 (Iowa, Kansas, Missouri, Nebraska, and 9 Tribal Nations).

Date of Government Version: 09/23/2014 Date Data Arrived at EDR: 11/25/2014 Date Made Active in Reports: 01/29/2015

Number of Days to Update: 65

Source: EPA Region 7 Telephone: 913-551-7003 Last EDR Contact: 01/25/2016

Next Scheduled EDR Contact: 05/09/2016 Data Release Frequency: Varies

INDIAN UST R6: Underground Storage Tanks on Indian Land

The Indian Underground Storage Tank (UST) database provides information about underground storage tanks on Indian land in EPA Region 6 (Louisiana, Arkansas, Oklahoma, New Mexico, Texas and 65 Tribes).

Date of Government Version: 05/13/2015 Date Data Arrived at EDR: 08/03/2015 Date Made Active in Reports: 10/13/2015

Number of Days to Update: 71

Source: EPA Region 6 Telephone: 214-665-7591 Last EDR Contact: 01/25/2016

Next Scheduled EDR Contact: 05/09/2016 Data Release Frequency: Semi-Annually

INDIAN UST R1: Underground Storage Tanks on Indian Land

The Indian Underground Storage Tank (UST) database provides information about underground storage tanks on Indian land in EPA Region 1 (Connecticut, Maine, Massachusetts, New Hampshire, Rhode Island, Vermont and ten Tribal Nations).

Date of Government Version: 10/20/2015 Date Data Arrived at EDR: 10/29/2015 Date Made Active in Reports: 01/04/2016

Number of Days to Update: 67

Source: EPA, Region 1 Telephone: 617-918-1313 Last EDR Contact: 02/08/2016

Next Scheduled EDR Contact: 05/09/2016 Data Release Frequency: Varies

INDIAN UST R4: Underground Storage Tanks on Indian Land

The Indian Underground Storage Tank (UST) database provides information about underground storage tanks on Indian land in EPA Region 4 (Alabama, Florida, Georgia, Kentucky, Mississippi, North Carolina, South Carolina, Tennessee and Tribal Nations)

Date of Government Version: 11/24/2015 Date Data Arrived at EDR: 12/01/2015 Date Made Active in Reports: 01/04/2016

Number of Days to Update: 34

Source: EPA Region 4 Telephone: 404-562-9424 Last EDR Contact: 01/25/2016

Next Scheduled EDR Contact: 05/09/2016 Data Release Frequency: Semi-Annually

INDIAN UST R5: Underground Storage Tanks on Indian Land

The Indian Underground Storage Tank (UST) database provides information about underground storage tanks on Indian land in EPA Region 5 (Michigan, Minnesota and Wisconsin and Tribal Nations).

Date of Government Version: 11/05/2015 Date Data Arrived at EDR: 11/13/2015 Date Made Active in Reports: 01/04/2016

Number of Days to Update: 52

Source: EPA Region 5 Telephone: 312-886-6136 Last EDR Contact: 01/25/2016

Next Scheduled EDR Contact: 05/09/2016 Data Release Frequency: Varies

State and tribal institutional control / engineering control registries

HIST INST CONTROLS: Institutional Controls Database

"Institutional control" is a restriction that is recorded in the same manner as a deed which limits access to or use of the property such that exposure to hazardous substances or petroleum are effectively and reliably eliminated or mitigated. Examples of institutional controls include land and water use restrictions. This database is no longer updated or maintained by the state agency.

Date of Government Version: 05/10/2005 Date Data Arrived at EDR: 04/06/2006 Date Made Active in Reports: 05/04/2006

Number of Days to Update: 28

Source: Ohio EPA Telephone: 614-644-2306 Last EDR Contact: 06/02/2008

Next Scheduled EDR Contact: 09/01/2008 Data Release Frequency: No Update Planned

HIST ENG CONTROLS: Operation & Maintenance Agreements Database

Volunteers that complete a voluntary action that relies on the ongoing operation and maintenance (O&M) of an engineered control to make the site protective (e.g" cap systems and ground water treatment systems) must enter into a legally binding agreement with the Ohio EPA before the director issues a covenant not to sue. This O&M Agreement must describe how the remedy is constructed and how itwill be monitored, maintained and repaired. It also lays out inspection opportunities for the agency. Companies must document that they have the financial capability to operate any remedy relied on, before the agency will agree to enter into the O&M Agreement. The statute requires that the agency be notified of any change in ownership. This database is no longer updated or maintained by the state agency.

Date of Government Version: 05/10/2005 Date Data Arrived at EDR: 04/04/2006 Date Made Active in Reports: 05/04/2006

Number of Days to Update: 30

Source: Ohio EPA Telephone: 614-644-2306 Last EDR Contact: 06/02/2008

Next Scheduled EDR Contact: 09/01/2008 Data Release Frequency: No Update Planned

ENG CONTROLS: Sites with Engineering Controls

A database that tracks properties with engineering controls.

Date of Government Version: 10/09/2015 Date Data Arrived at EDR: 10/09/2015 Date Made Active in Reports: 12/04/2015

Number of Days to Update: 56

Source: Ohio EPA Telephone: 614-644-2306 Last EDR Contact: 02/08/2016

Next Scheduled EDR Contact: 05/23/2016 Data Release Frequency: Semi-Annually

INST CONTROL: Sites with Institutional Engineering Controls A database that tracks properties with institutional controls.

Date of Government Version: 10/09/2015 Date Data Arrived at EDR: 10/09/2015 Date Made Active in Reports: 12/04/2015

Number of Days to Update: 56

Source: Ohio Environmental Protection Agency

Telephone: 614-644-2306 Last EDR Contact: 02/08/2016

Next Scheduled EDR Contact: 05/23/2016 Data Release Frequency: Semi-Annually

State and tribal voluntary cleanup sites

INDIAN VCP R7: Voluntary Cleanup Priority Lisitng

A listing of voluntary cleanup priority sites located on Indian Land located in Region 7.

Date of Government Version: 03/20/2008 Date Data Arrived at EDR: 04/22/2008 Date Made Active in Reports: 05/19/2008

Number of Days to Update: 27

Source: EPA, Region 7 Telephone: 913-551-7365 Last EDR Contact: 04/20/2009

Next Scheduled EDR Contact: 07/20/2009 Data Release Frequency: Varies

INDIAN VCP R1: Voluntary Cleanup Priority Listing

A listing of voluntary cleanup priority sites located on Indian Land located in Region 1.

Date of Government Version: 09/29/2014 Date Data Arrived at EDR: 10/01/2014 Date Made Active in Reports: 11/06/2014

Number of Days to Update: 36

Source: EPA, Region 1 Telephone: 617-918-1102 Last EDR Contact: 12/28/2015

Next Scheduled EDR Contact: 04/11/2016 Data Release Frequency: Varies

VCP: Voluntary Action Program Sites

Site involved in the Voluntary Action Program.

Date of Government Version: 10/09/2015 Date Data Arrived at EDR: 10/09/2015 Date Made Active in Reports: 12/04/2015

Number of Days to Update: 56

Source: Ohio EPA, Voluntary Action Program

Telephone: 614-728-1298 Last EDR Contact: 02/08/2016

Next Scheduled EDR Contact: 05/23/2016 Data Release Frequency: Semi-Annually

State and tribal Brownfields sites

BROWNFIELDS: Ohio Brownfield Inventory

A statewide brownfields inventory. A brownfield is an abandoned, idled or under-used industrial or commercial property where expansion or redevelopment is complicated by known or potential releases of hazardous substances and/or petroleum.

Date of Government Version: 09/14/2015 Date Data Arrived at EDR: 09/16/2015 Date Made Active in Reports: 12/04/2015

Number of Days to Update: 79

Source: Ohio EPA Telephone: 614-644-3748 Last EDR Contact: 12/18/2015

Next Scheduled EDR Contact: 03/28/2016

Data Release Frequency: Varies

ADDITIONAL ENVIRONMENTAL RECORDS

Local Brownfield lists

US BROWNFIELDS: A Listing of Brownfields Sites

Brownfields are real property, the expansion, redevelopment, or reuse of which may be complicated by the presence or potential presence of a hazardous substance, pollutant, or contaminant. Cleaning up and reinvesting in these properties takes development pressures off of undeveloped, open land, and both improves and protects the environment. Assessment, Cleanup and Redevelopment Exchange System (ACRES) stores information reported by EPA Brownfields grant recipients on brownfields properties assessed or cleaned up with grant funding as well as information on Targeted Brownfields Assessments performed by EPA Regions. A listing of ACRES Brownfield sites is obtained from Cleanups in My Community. Cleanups in My Community provides information on Brownfields properties for which information is reported back to EPA, as well as areas served by Brownfields grant programs.

Date of Government Version: 09/21/2015 Date Data Arrived at EDR: 09/23/2015 Date Made Active in Reports: 01/04/2016

Number of Days to Update: 103

Source: Environmental Protection Agency

Telephone: 202-566-2777 Last EDR Contact: 12/21/2015

Next Scheduled EDR Contact: 04/04/2016 Data Release Frequency: Semi-Annually

Local Lists of Landfill / Solid Waste Disposal Sites

SWRCY: Recycling Facility Listing
A listing of recycling facility locations.

Date of Government Version: 10/09/2014 Date Data Arrived at EDR: 10/10/2014 Date Made Active in Reports: 11/04/2014

Number of Days to Update: 25

Source: Ohio EPA Telephone: 614-728-5357 Last EDR Contact: 01/15/2016

Next Scheduled EDR Contact: 04/25/2016 Data Release Frequency: Varies

HIST LF: Old Solid Waste Landfill

A list of about 1200 old abandoned dumps or landfills. This database was developed from Ohio EPA staff notebooks and other information dating from the mid-1970s

Date of Government Version: 01/01/1980 Date Data Arrived at EDR: 07/01/2003 Date Made Active in Reports: 07/17/2003

Number of Days to Update: 16

Source: Ohio EPA Telephone: 614-644-3749 Last EDR Contact: 06/26/2003 Next Scheduled EDR Contact: N/A

Data Release Frequency: No Update Planned

INDIAN ODI: Report on the Status of Open Dumps on Indian Lands

Location of open dumps on Indian land.

Date of Government Version: 12/31/1998 Date Data Arrived at EDR: 12/03/2007 Date Made Active in Reports: 01/24/2008

Number of Days to Update: 52

Source: Environmental Protection Agency

Telephone: 703-308-8245 Last EDR Contact: 02/01/2016

Next Scheduled EDR Contact: 05/16/2016 Data Release Frequency: Varies

DEBRIS REGION 9: Torres Martinez Reservation Illegal Dump Site Locations

A listing of illegal dump sites location on the Torres Martinez Indian Reservation located in eastern Riverside

County and northern Imperial County, California.

Date of Government Version: 01/12/2009 Date Data Arrived at EDR: 05/07/2009 Date Made Active in Reports: 09/21/2009

Number of Days to Update: 137

Source: EPA, Region 9 Telephone: 415-947-4219 Last EDR Contact: 01/25/2016

Next Scheduled EDR Contact: 05/09/2016

Data Release Frequency: No Update Planned

ODI: Open Dump Inventory

An open dump is defined as a disposal facility that does not comply with one or more of the Part 257 or Part 258

Subtitle D Criteria.

Date of Government Version: 06/30/1985 Date Data Arrived at EDR: 08/09/2004 Date Made Active in Reports: 09/17/2004

Number of Days to Update: 39

Source: Environmental Protection Agency

Telephone: 800-424-9346 Last EDR Contact: 06/09/2004 Next Scheduled EDR Contact: N/A

Data Release Frequency: No Update Planned

Local Lists of Hazardous waste / Contaminated Sites

US HIST CDL: National Clandestine Laboratory Register

A listing of clandestine drug lab locations. The U.S. Department of Justice ("the Department") provides this web site as a public service. It contains addresses of some locations where law enforcement agencies reported they found chemicals or other items that indicated the presence of either clandestine drug laboratories or dumpsites. In most cases, the source of the entries is not the Department, and the Department has not verified the entry and does not guarantee its accuracy. Members of the public must verify the accuracy of all entries by, for example, contacting local law enforcement and local health departments.

Date of Government Version: 08/12/2015 Date Data Arrived at EDR: 09/04/2015 Date Made Active in Reports: 11/03/2015

Number of Days to Update: 60

Source: Drug Enforcement Administration

Telephone: 202-307-1000 Last EDR Contact: 08/31/2015

Next Scheduled EDR Contact: 12/14/2015 Data Release Frequency: No Update Planned

CDL: Clandestine Drug Lab Locations

A list of clandestine drug lab sites with environmental impact. This list is extracted from the SPILLS database based on the "product" type.

Date of Government Version: 11/25/2015

Date Data Arrived at EDR: 11/30/2015 Date Made Active in Reports: 01/06/2016

Number of Days to Update: 37

Source: Ohio EPA Telephone: 614-644-2080 Last EDR Contact: 02/08/2016

Next Scheduled EDR Contact: 05/23/2016 Data Release Frequency: Varies

US CDL: Clandestine Drug Labs

A listing of clandestine drug lab locations. The U.S. Department of Justice ("the Department") provides this web site as a public service. It contains addresses of some locations where law enforcement agencies reported they found chemicals or other items that indicated the presence of either clandestine drug laboratories or dumpsites. In most cases, the source of the entries is not the Department, and the Department has not verified the entry and does not guarantee its accuracy. Members of the public must verify the accuracy of all entries by, for example, contacting local law enforcement and local health departments.

Date of Government Version: 08/12/2015 Date Data Arrived at EDR: 09/04/2015 Date Made Active in Reports: 11/03/2015

Number of Days to Update: 60

Source: Drug Enforcement Administration

Telephone: 202-307-1000 Last EDR Contact: 11/25/2015

Next Scheduled EDR Contact: 03/14/2016 Data Release Frequency: Quarterly

Local Lists of Registered Storage Tanks

ARCHIVE UST: Archived Underground Storage Tank Sites

Underground storage tank records that have been removed from the Underground Storage Tank database.

Date of Government Version: 11/15/2015 Date Data Arrived at EDR: 11/19/2015 Date Made Active in Reports: 01/06/2016

Number of Days to Update: 48

Source: Department of Commerce, Division of State Fire Marshal

Telephone: 614-752-7938 Last EDR Contact: 11/19/2015

Next Scheduled EDR Contact: 02/29/2016 Data Release Frequency: Quarterly

Local Land Records

LIENS 2: CERCLA Lien Information

A Federal CERCLA ('Superfund') lien can exist by operation of law at any site or property at which EPA has spent Superfund monies. These monies are spent to investigate and address releases and threatened releases of contamination. CERCLIS provides information as to the identity of these sites and properties.

Date of Government Version: 02/18/2014 Date Data Arrived at EDR: 03/18/2014 Date Made Active in Reports: 04/24/2014

Number of Days to Update: 37

Source: Environmental Protection Agency

Telephone: 202-564-6023 Last EDR Contact: 01/25/2016

Next Scheduled EDR Contact: 05/09/2016 Data Release Frequency: Varies

Records of Emergency Release Reports

HMIRS: Hazardous Materials Information Reporting System

Hazardous Materials Incident Report System. HMIRS contains hazardous material spill incidents reported to DOT.

Date of Government Version: 06/24/2015 Date Data Arrived at EDR: 06/26/2015 Date Made Active in Reports: 09/02/2015

Number of Days to Update: 68

Source: U.S. Department of Transportation

Telephone: 202-366-4555 Last EDR Contact: 12/30/2015

Next Scheduled EDR Contact: 04/11/2016 Data Release Frequency: Annually

SPILLS: Emergency Response Database

Incidents reported to the Emergency Response Unit. The focus of the ER program is to minimize the impact on the environment from accidental releases, spills, and unauthorized discharges from any fixed or mobile sources. Incidents involving petroleum products, hazardous materials, hazardous waste, abandoned drums, or other materials which may pose as a pollution threat to the state?s water, land, or air should be reported immediately. Not all incidents included in the database are actual SPILLS, they can simply be reported incidents.

Date of Government Version: 11/25/2015 Date Data Arrived at EDR: 11/30/2015 Date Made Active in Reports: 01/06/2016

Number of Days to Update: 37

Source: Ohio EPA Telephone: 614-644-2084 Last EDR Contact: 02/08/2016

Next Scheduled EDR Contact: 05/23/2016 Data Release Frequency: Varies

SPILLS 90: SPILLS90 data from FirstSearch

Spills 90 includes those spill and release records available exclusively from FirstSearch databases. Typically, they may include chemical, oil and/or hazardous substance spills recorded after 1990. Duplicate records that are already included in EDR incident and release records are not included in Spills 90.

Date of Government Version: 09/13/2012 Date Data Arrived at EDR: 01/03/2013 Date Made Active in Reports: 02/27/2013

Number of Days to Update: 55

Source: FirstSearch Telephone: N/A

Last EDR Contact: 01/03/2013 Next Scheduled EDR Contact: N/A

Data Release Frequency: No Update Planned

SPILLS 80: SPILLS80 data from FirstSearch

Spills 80 includes those spill and release records available from FirstSearch databases prior to 1990. Typically, they may include chemical, oil and/or hazardous substance spills recorded before 1990. Duplicate records that are already included in EDR incident and release records are not included in Spills 80.

Date of Government Version: 04/24/2004 Date Data Arrived at EDR: 01/03/2013 Date Made Active in Reports: 03/01/2013

Number of Days to Update: 57

Source: FirstSearch Telephone: N/A

Last EDR Contact: 01/03/2013 Next Scheduled EDR Contact: N/A

Data Release Frequency: No Update Planned

Other Ascertainable Records

RCRA NonGen / NLR: RCRA - Non Generators / No Longer Regulated

RCRAInfo is EPA's comprehensive information system, providing access to data supporting the Resource Conservation and Recovery Act (RCRA) of 1976 and the Hazardous and Solid Waste Amendments (HSWA) of 1984. The database includes selective information on sites which generate, transport, store, treat and/or dispose of hazardous waste as defined by the Resource Conservation and Recovery Act (RCRA). Non-Generators do not presently generate hazardous waste.

Date of Government Version: 06/09/2015 Date Data Arrived at EDR: 06/26/2015 Date Made Active in Reports: 09/16/2015

Number of Days to Update: 82

Source: Environmental Protection Agency

Telephone: 312-886-6186 Last EDR Contact: 12/18/2015

Next Scheduled EDR Contact: 04/11/2016
Data Release Frequency: Varies

FUDS: Formerly Used Defense Sites

The listing includes locations of Formerly Used Defense Sites properties where the US Army Corps of Engineers is actively working or will take necessary cleanup actions.

Date of Government Version: 01/31/2015 Date Data Arrived at EDR: 07/08/2015 Date Made Active in Reports: 10/13/2015

Number of Days to Update: 97

Source: U.S. Army Corps of Engineers

Telephone: 202-528-4285 Last EDR Contact: 12/11/2015

Next Scheduled EDR Contact: 03/21/2016 Data Release Frequency: Varies

DOD: Department of Defense Sites

This data set consists of federally owned or administered lands, administered by the Department of Defense, that have any area equal to or greater than 640 acres of the United States, Puerto Rico, and the U.S. Virgin Islands.

Date of Government Version: 12/31/2005 Date Data Arrived at EDR: 11/10/2006 Date Made Active in Reports: 01/11/2007

Number of Days to Update: 62

Source: USGS

Telephone: 888-275-8747 Last EDR Contact: 01/15/2016

Next Scheduled EDR Contact: 04/25/2016 Data Release Frequency: Semi-Annually

FEDLAND: Federal and Indian Lands

Federally and Indian administrated lands of the United States. Lands included are administrated by: Army Corps of Engineers, Bureau of Reclamation, National Wild and Scenic River, National Wildlife Refuge, Public Domain Land, Wilderness, Wilderness Study Area, Wildlife Management Area, Bureau of Indian Affairs, Bureau of Land Management, Department of Justice, Forest Service, Fish and Wildlife Service, National Park Service.

Date of Government Version: 12/31/2005 Date Data Arrived at EDR: 02/06/2006 Date Made Active in Reports: 01/11/2007

Number of Days to Update: 339

Source: U.S. Geological Survey Telephone: 888-275-8747 Last EDR Contact: 01/15/2016

Next Scheduled EDR Contact: 04/25/2016

Data Release Frequency: N/A

SCRD DRYCLEANERS: State Coalition for Remediation of Drycleaners Listing

The State Coalition for Remediation of Drycleaners was established in 1998, with support from the U.S. EPA Office of Superfund Remediation and Technology Innovation. It is comprised of representatives of states with established drycleaner remediation programs. Currently the member states are Alabama, Connecticut, Florida, Illinois, Kansas, Minnesota, Missouri, North Carolina, Oregon, South Carolina, Tennessee, Texas, and Wisconsin.

Date of Government Version: 03/07/2011 Date Data Arrived at EDR: 03/09/2011 Date Made Active in Reports: 05/02/2011

Number of Days to Update: 54

Source: Environmental Protection Agency

Telephone: 615-532-8599 Last EDR Contact: 11/19/2015

Next Scheduled EDR Contact: 02/29/2016 Data Release Frequency: Varies

US FIN ASSUR: Financial Assurance Information

All owners and operators of facilities that treat, store, or dispose of hazardous waste are required to provide proof that they will have sufficient funds to pay for the clean up, closure, and post-closure care of their facilities.

Date of Government Version: 09/01/2015 Date Data Arrived at EDR: 09/03/2015 Date Made Active in Reports: 11/03/2015

Number of Days to Update: 61

Source: Environmental Protection Agency

Telephone: 202-566-1917 Last EDR Contact: 11/13/2015

Next Scheduled EDR Contact: 02/29/2016 Data Release Frequency: Quarterly

EPA WATCH LIST: EPA WATCH LIST

EPA maintains a "Watch List" to facilitate dialogue between EPA, state and local environmental agencies on enforcement matters relating to facilities with alleged violations identified as either significant or high priority. Being on the Watch List does not mean that the facility has actually violated the law only that an investigation by EPA or a state or local environmental agency has led those organizations to allege that an unproven violation has in fact occurred. Being on the Watch List does not represent a higher level of concern regarding the alleged violations that were detected, but instead indicates cases requiring additional dialogue between EPA, state and local agencies - primarily because of the length of time the alleged violation has gone unaddressed or unresolved.

Date of Government Version: 08/30/2013 Date Data Arrived at EDR: 03/21/2014 Date Made Active in Reports: 06/17/2014

Number of Days to Update: 88

Source: Environmental Protection Agency

Telephone: 617-520-3000 Last EDR Contact: 11/10/2015

Next Scheduled EDR Contact: 02/22/2016 Data Release Frequency: Quarterly

2020 COR ACTION: 2020 Corrective Action Program List

The EPA has set ambitious goals for the RCRA Corrective Action program by creating the 2020 Corrective Action Universe. This RCRA cleanup baseline includes facilities expected to need corrective action. The 2020 universe contains a wide variety of sites. Some properties are heavily contaminated while others were contaminated but have since been cleaned up. Still others have not been fully investigated yet, and may require little or no remediation. Inclusion in the 2020 Universe does not necessarily imply failure on the part of a facility to meet its RCRA obligations.

Date of Government Version: 04/22/2013 Date Data Arrived at EDR: 03/03/2015 Date Made Active in Reports: 03/09/2015

Number of Days to Update: 6

Source: Environmental Protection Agency

Telephone: 703-308-4044 Last EDR Contact: 11/13/2015

Next Scheduled EDR Contact: 02/22/2016 Data Release Frequency: Varies

TSCA: Toxic Substances Control Act

Toxic Substances Control Act. TSCA identifies manufacturers and importers of chemical substances included on the TSCA Chemical Substance Inventory list. It includes data on the production volume of these substances by plant site.

Date of Government Version: 12/31/2012 Date Data Arrived at EDR: 01/15/2015 Date Made Active in Reports: 01/29/2015

Number of Days to Update: 14

Source: EPA

Telephone: 202-260-5521 Last EDR Contact: 12/23/2015

Next Scheduled EDR Contact: 04/04/2016 Data Release Frequency: Every 4 Years

TRIS: Toxic Chemical Release Inventory System

Toxic Release Inventory System. TRIS identifies facilities which release toxic chemicals to the air, water and land in reportable quantities under SARA Title III Section 313.

Date of Government Version: 12/31/2013 Date Data Arrived at EDR: 02/12/2015 Date Made Active in Reports: 06/02/2015

Number of Days to Update: 110

Source: EPA

Telephone: 202-566-0250 Last EDR Contact: 11/24/2015

Next Scheduled EDR Contact: 03/07/2016 Data Release Frequency: Annually

SSTS: Section 7 Tracking Systems

Section 7 of the Federal Insecticide, Fungicide and Rodenticide Act, as amended (92 Stat. 829) requires all registered pesticide-producing establishments to submit a report to the Environmental Protection Agency by March 1st each year. Each establishment must report the types and amounts of pesticides, active ingredients and devices being produced, and those having been produced and sold or distributed in the past year.

Date of Government Version: 12/31/2009 Date Data Arrived at EDR: 12/10/2010 Date Made Active in Reports: 02/25/2011

Number of Days to Update: 77

Source: EPA

Telephone: 202-564-4203 Last EDR Contact: 01/25/2016

Next Scheduled EDR Contact: 05/09/2016 Data Release Frequency: Annually

ROD: Records Of Decision

Record of Decision. ROD documents mandate a permanent remedy at an NPL (Superfund) site containing technical and health information to aid in the cleanup.

Date of Government Version: 11/25/2013 Date Data Arrived at EDR: 12/12/2013 Date Made Active in Reports: 02/24/2014

Number of Days to Update: 74

Source: EPA

Telephone: 703-416-0223 Last EDR Contact: 12/11/2015

Next Scheduled EDR Contact: 03/21/2016 Data Release Frequency: Annually

RMP: Risk Management Plans

When Congress passed the Clean Air Act Amendments of 1990, it required EPA to publish regulations and guidance for chemical accident prevention at facilities using extremely hazardous substances. The Risk Management Program Rule (RMP Rule) was written to implement Section 112(r) of these amendments. The rule, which built upon existing industry codes and standards, requires companies of all sizes that use certain flammable and toxic substances to develop a Risk Management Program, which includes a(n): Hazard assessment that details the potential effects of an accidental release, an accident history of the last five years, and an evaluation of worst-case and alternative accidental releases; Prevention program that includes safety precautions and maintenance, monitoring, and employee training measures; and Emergency response program that spells out emergency health care, employee training measures and procedures for informing the public and response agencies (e.g the fire department) should an accident occur.

Date of Government Version: 08/01/2015 Date Data Arrived at EDR: 08/26/2015 Date Made Active in Reports: 11/03/2015

Number of Days to Update: 69

Source: Environmental Protection Agency

Telephone: 202-564-8600 Last EDR Contact: 01/25/2016

Next Scheduled EDR Contact: 05/09/2016 Data Release Frequency: Varies

RAATS: RCRA Administrative Action Tracking System

RCRA Administration Action Tracking System. RAATS contains records based on enforcement actions issued under RCRA pertaining to major violators and includes administrative and civil actions brought by the EPA. For administration actions after September 30, 1995, data entry in the RAATS database was discontinued. EPA will retain a copy of the database for historical records. It was necessary to terminate RAATS because a decrease in agency resources made it impossible to continue to update the information contained in the database.

Date of Government Version: 04/17/1995 Date Data Arrived at EDR: 07/03/1995 Date Made Active in Reports: 08/07/1995

Number of Days to Update: 35

Source: EPA

Telephone: 202-564-4104 Last EDR Contact: 06/02/2008

Next Scheduled EDR Contact: 09/01/2008 Data Release Frequency: No Update Planned

PRP: Potentially Responsible Parties

A listing of verified Potentially Responsible Parties

Date of Government Version: 10/25/2013 Date Data Arrived at EDR: 10/17/2014 Date Made Active in Reports: 10/20/2014

Number of Days to Update: 3

Source: EPA

Telephone: 202-564-6023 Last EDR Contact: 11/13/2015

Next Scheduled EDR Contact: 02/22/2016 Data Release Frequency: Quarterly

PADS: PCB Activity Database System

PCB Activity Database. PADS Identifies generators, transporters, commercial storers and/or brokers and disposers of PCB's who are required to notify the EPA of such activities.

Source: EPA

Date of Government Version: 07/01/2014 Date Data Arrived at EDR: 10/15/2014 Date Made Active in Reports: 11/17/2014

Number of Days to Update: 33

Telephone: 202-566-0500 Last EDR Contact: 01/12/2016

Next Scheduled EDR Contact: 04/25/2016 Data Release Frequency: Annually

ICIS: Integrated Compliance Information System

The Integrated Compliance Information System (ICIS) supports the information needs of the national enforcement and compliance program as well as the unique needs of the National Pollutant Discharge Elimination System (NPDES) program.

Date of Government Version: 01/23/2015 Date Data Arrived at EDR: 02/06/2015 Date Made Active in Reports: 03/09/2015

Number of Days to Update: 31

Source: Environmental Protection Agency

Telephone: 202-564-5088 Last EDR Contact: 01/08/2016

Next Scheduled EDR Contact: 04/25/2016 Data Release Frequency: Quarterly

FTTS: FIFRA/ TSCA Tracking System - FIFRA (Federal Insecticide, Fungicide, & Rodenticide Act)/TSCA (Toxic Substances Control Act)

FTTS tracks administrative cases and pesticide enforcement actions and compliance activities related to FIFRA, TSCA and EPCRA (Emergency Planning and Community Right-to-Know Act). To maintain currency, EDR contacts the Agency on a quarterly basis.

Date of Government Version: 04/09/2009 Date Data Arrived at EDR: 04/16/2009 Date Made Active in Reports: 05/11/2009

Number of Days to Update: 25

Source: EPA/Office of Prevention, Pesticides and Toxic Substances

Telephone: 202-566-1667 Last EDR Contact: 11/18/2015

Next Scheduled EDR Contact: 03/07/2016 Data Release Frequency: Quarterly

FTTS INSP: FIFRA/ TSCA Tracking System - FIFRA (Federal Insecticide, Fungicide, & Rodenticide Act)/TSCA (Toxic Substances Control Act) A listing of FIFRA/TSCA Tracking System (FTTS) inspections and enforcements.

Date of Government Version: 04/09/2009 Date Data Arrived at EDR: 04/16/2009 Date Made Active in Reports: 05/11/2009

Number of Days to Update: 25

Source: EPA

Telephone: 202-566-1667 Last EDR Contact: 11/18/2015

Next Scheduled EDR Contact: 03/07/2016 Data Release Frequency: Quarterly

MLTS: Material Licensing Tracking System

MLTS is maintained by the Nuclear Regulatory Commission and contains a list of approximately 8,100 sites which possess or use radioactive materials and which are subject to NRC licensing requirements. To maintain currency, EDR contacts the Agency on a quarterly basis.

Date of Government Version: 06/26/2015 Date Data Arrived at EDR: 07/10/2015 Date Made Active in Reports: 10/13/2015

Number of Days to Update: 95

Source: Nuclear Regulatory Commission Telephone: 301-415-7169

Last EDR Contact: 02/08/2016

Next Scheduled EDR Contact: 05/23/2016 Data Release Frequency: Quarterly

COAL ASH DOE: Steam-Electric Plant Operation Data
A listing of power plants that store ash in surface ponds.

Date of Government Version: 12/31/2005 Date Data Arrived at EDR: 08/07/2009 Date Made Active in Reports: 10/22/2009

Number of Days to Update: 76

Source: Department of Energy Telephone: 202-586-8719 Last EDR Contact: 01/13/2016

Next Scheduled EDR Contact: 04/25/2016 Data Release Frequency: Varies

COAL ASH EPA: Coal Combustion Residues Surface Impoundments List

A listing of coal combustion residues surface impoundments with high hazard potential ratings.

Date of Government Version: 07/01/2014 Date Data Arrived at EDR: 09/10/2014 Date Made Active in Reports: 10/20/2014

Number of Days to Update: 40

Source: Environmental Protection Agency

Telephone: N/A

Last EDR Contact: 12/11/2015

Next Scheduled EDR Contact: 03/21/2016 Data Release Frequency: Varies

PCB TRANSFORMER: PCB Transformer Registration Database

The database of PCB transformer registrations that includes all PCB registration submittals.

Date of Government Version: 02/01/2011 Date Data Arrived at EDR: 10/19/2011 Date Made Active in Reports: 01/10/2012

Number of Days to Update: 83

Source: Environmental Protection Agency

Telephone: 202-566-0517 Last EDR Contact: 01/29/2016

Next Scheduled EDR Contact: 05/09/2016

Data Release Frequency: Varies

RADINFO: Radiation Information Database

The Radiation Information Database (RADINFO) contains information about facilities that are regulated by U.S. Environmental Protection Agency (EPA) regulations for radiation and radioactivity.

Date of Government Version: 07/07/2015 Date Data Arrived at EDR: 07/09/2015 Date Made Active in Reports: 09/16/2015

Number of Days to Update: 69

Source: Environmental Protection Agency

Telephone: 202-343-9775 Last EDR Contact: 01/07/2016

Next Scheduled EDR Contact: 04/18/2016 Data Release Frequency: Quarterly

HIST FTTS: FIFRA/TSCA Tracking System Administrative Case Listing

A complete administrative case listing from the FIFRA/TSCA Tracking System (FTTS) for all ten EPA regions. The information was obtained from the National Compliance Database (NCDB). NCDB supports the implementation of FIFRA (Federal Insecticide, Fungicide, and Rodenticide Act) and TSCA (Toxic Substances Control Act). Some EPA regions are now closing out records. Because of that, and the fact that some EPA regions are not providing EPA Headquarters with updated records, it was decided to create a HIST FTTS database. It included records that may not be included in the newer FTTS database updates. This database is no longer updated.

Date of Government Version: 10/19/2006 Date Data Arrived at EDR: 03/01/2007 Date Made Active in Reports: 04/10/2007

Number of Days to Update: 40

Source: Environmental Protection Agency

Telephone: 202-564-2501 Last EDR Contact: 12/17/2007

Next Scheduled EDR Contact: 03/17/2008

Data Release Frequency: No Update Planned

HIST FTTS INSP: FIFRA/TSCA Tracking System Inspection & Enforcement Case Listing

A complete inspection and enforcement case listing from the FIFRA/TSCA Tracking System (FTTS) for all ten EPA regions. The information was obtained from the National Compliance Database (NCDB). NCDB supports the implementation of FIFRA (Federal Insecticide, Fungicide, and Rodenticide Act) and TSCA (Toxic Substances Control Act). Some EPA regions are now closing out records. Because of that, and the fact that some EPA regions are not providing EPA Headquarters with updated records, it was decided to create a HIST FTTS database. It included records that may not be included in the newer FTTS database updates. This database is no longer updated.

Date of Government Version: 10/19/2006 Date Data Arrived at EDR: 03/01/2007 Date Made Active in Reports: 04/10/2007

Number of Days to Update: 40

Source: Environmental Protection Agency

Telephone: 202-564-2501 Last EDR Contact: 12/17/2008

Next Scheduled EDR Contact: 03/17/2008 Data Release Frequency: No Update Planned

DOT OPS: Incident and Accident Data

Department of Transporation, Office of Pipeline Safety Incident and Accident data.

Date of Government Version: 07/31/2012 Date Data Arrived at EDR: 08/07/2012 Date Made Active in Reports: 09/18/2012

Number of Days to Update: 42

Source: Department of Transporation, Office of Pipeline Safety

Telephone: 202-366-4595 Last EDR Contact: 02/03/2016

Next Scheduled EDR Contact: 05/16/2016 Data Release Frequency: Varies

CONSENT: Superfund (CERCLA) Consent Decrees

Major legal settlements that establish responsibility and standards for cleanup at NPL (Superfund) sites. Released periodically by United States District Courts after settlement by parties to litigation matters.

Date of Government Version: 12/31/2014 Date Data Arrived at EDR: 04/17/2015 Date Made Active in Reports: 06/02/2015

Number of Days to Update: 46

Source: Department of Justice, Consent Decree Library

Telephone: Varies

Last EDR Contact: 12/23/2015

Next Scheduled EDR Contact: 04/11/2016

Data Release Frequency: Varies

BRS: Biennial Reporting System

The Biennial Reporting System is a national system administered by the EPA that collects data on the generation and management of hazardous waste. BRS captures detailed data from two groups: Large Quantity Generators (LQG) and Treatment, Storage, and Disposal Facilities.

Date of Government Version: 12/31/2013 Date Data Arrived at EDR: 02/24/2015 Date Made Active in Reports: 09/30/2015

Number of Days to Update: 218

Source: EPA/NTIS Telephone: 800-424-9346 Last EDR Contact: 11/24/2015

Next Scheduled EDR Contact: 03/07/2016 Data Release Frequency: Biennially

INDIAN RESERV: Indian Reservations

This map layer portrays Indian administered lands of the United States that have any area equal to or greater than 640 acres.

Date of Government Version: 12/31/2005 Date Data Arrived at EDR: 12/08/2006 Date Made Active in Reports: 01/11/2007

Number of Days to Update: 34

Source: USGS

Telephone: 202-208-3710 Last EDR Contact: 01/15/2016

Next Scheduled EDR Contact: 04/25/2016 Data Release Frequency: Semi-Annually

UMTRA: Uranium Mill Tailings Sites

Uranium ore was mined by private companies for federal government use in national defense programs. When the mills shut down, large piles of the sand-like material (mill tailings) remain after uranium has been extracted from the ore. Levels of human exposure to radioactive materials from the piles are low; however, in some cases tailings were used as construction materials before the potential health hazards of the tailings were recognized.

Date of Government Version: 09/14/2010 Date Data Arrived at EDR: 10/07/2011 Date Made Active in Reports: 03/01/2012

Number of Days to Update: 146

Source: Department of Energy Telephone: 505-845-0011 Last EDR Contact: 11/19/2015

Next Scheduled EDR Contact: 03/07/2016

Data Release Frequency: Varies

LEAD SMELTER 1: Lead Smelter Sites

A listing of former lead smelter site locations.

Date of Government Version: 11/25/2014 Date Data Arrived at EDR: 11/26/2014 Date Made Active in Reports: 01/29/2015

Number of Days to Update: 64

Source: Environmental Protection Agency

Telephone: 703-603-8787 Last EDR Contact: 01/26/2016

Next Scheduled EDR Contact: 04/18/2016 Data Release Frequency: Varies

LEAD SMELTER 2: Lead Smelter Sites

A list of several hundred sites in the U.S. where secondary lead smelting was done from 1931and 1964. These sites may pose a threat to public health through ingestion or inhalation of contaminated soil or dust

Date of Government Version: 04/05/2001 Date Data Arrived at EDR: 10/27/2010 Date Made Active in Reports: 12/02/2010

Number of Days to Update: 36

Source: American Journal of Public Health

Telephone: 703-305-6451 Last EDR Contact: 12/02/2009 Next Scheduled EDR Contact: N/A

Data Release Frequency: No Update Planned

US AIRS (AFS): Aerometric Information Retrieval System Facility Subsystem (AFS)

The database is a sub-system of Aerometric Information Retrieval System (AIRS). AFS contains compliance data on air pollution point sources regulated by the U.S. EPA and/or state and local air regulatory agencies. This information comes from source reports by various stationary sources of air pollution, such as electric power plants, steel mills, factories, and universities, and provides information about the air pollutants they produce. Action, air program, air program pollutant, and general level plant data. It is used to track emissions and compliance data from industrial plants.

Date of Government Version: 10/20/2015 Date Data Arrived at EDR: 10/27/2015 Date Made Active in Reports: 01/04/2016

Number of Days to Update: 69

Source: EPA

Telephone: 202-564-2496 Last EDR Contact: 12/22/2015

Next Scheduled EDR Contact: 04/11/2016 Data Release Frequency: Annually

US AIRS MINOR: Air Facility System Data A listing of minor source facilities.

Date of Government Version: 10/20/2015 Date Data Arrived at EDR: 10/27/2015 Date Made Active in Reports: 01/04/2016

Number of Days to Update: 69

Source: EPA

Telephone: 202-564-2496 Last EDR Contact: 12/22/2015

Next Scheduled EDR Contact: 04/11/2016 Data Release Frequency: Annually

US MINES: Mines Master Index File

Contains all mine identification numbers issued for mines active or opened since 1971. The data also includes violation information.

Date of Government Version: 08/18/2015 Date Data Arrived at EDR: 09/01/2015 Date Made Active in Reports: 01/04/2016

Number of Days to Update: 125

Source: Department of Labor, Mine Safety and Health Administration

Telephone: 303-231-5959 Last EDR Contact: 12/03/2015

Next Scheduled EDR Contact: 03/14/2016 Data Release Frequency: Semi-Annually

US MINES 2: Ferrous and Nonferrous Metal Mines Database Listing

This map layer includes ferrous (ferrous metal mines are facilities that extract ferrous metals, such as iron ore or molybdenum) and nonferrous (Nonferrous metal mines are facilities that extract nonferrous metals, such as gold, silver, copper, zinc, and lead) metal mines in the United States.

Date of Government Version: 12/05/2005 Date Data Arrived at EDR: 02/29/2008 Date Made Active in Reports: 04/18/2008

Number of Days to Update: 49

Source: USGS Telephone: 703-648-7709

Last EDR Contact: 12/04/2015

Next Scheduled EDR Contact: 03/14/2016 Data Release Frequency: Varies

US MINES 3: Active Mines & Mineral Plants Database Listing

Active Mines and Mineral Processing Plant operations for commodities monitored by the Minerals Information Team of the USGS.

Date of Government Version: 04/14/2011 Date Data Arrived at EDR: 06/08/2011 Date Made Active in Reports: 09/13/2011

Number of Days to Update: 97

Source: USGS

Telephone: 703-648-7709 Last EDR Contact: 12/04/2015

Next Scheduled EDR Contact: 03/14/2016 Data Release Frequency: Varies

FINDS: Facility Index System/Facility Registry System

Facility Index System. FINDS contains both facility information and 'pointers' to other sources that contain more detail. EDR includes the following FINDS databases in this report: PCS (Permit Compliance System), AIRS (Aerometric Information Retrieval System), DOCKET (Enforcement Docket used to manage and track information on civil judicial enforcement cases for all environmental statutes), FURS (Federal Underground Injection Control), C-DOCKET (Criminal Docket System used to track criminal enforcement actions for all environmental statutes), FFIS (Federal Facilities Information System), STATE (State Environmental Laws and Statutes), and PADS (PCB Activity Data System).

Date of Government Version: 07/20/2015 Date Data Arrived at EDR: 09/09/2015 Date Made Active in Reports: 11/03/2015

Number of Days to Update: 55

Source: EPA

Telephone: (312) 353-2000 Last EDR Contact: 12/10/2015

Next Scheduled EDR Contact: 03/21/2016 Data Release Frequency: Quarterly

AIRS: Title V Permits Listing

A listing of Title V Permits issued by the Division of Air Pollution Control. It is a federal operating permit program adopted and implemented by the state. The basic program elements typically specify that major sources will submit an operating application to the specified state environmental regulatory agency according to a schedule.

Date of Government Version: 09/23/2015 Date Data Arrived at EDR: 09/25/2015 Date Made Active in Reports: 12/04/2015

Number of Days to Update: 70

Source: Ohio EPA Telephone: 614-644-2270 Last EDR Contact: 12/18/2015

Next Scheduled EDR Contact: 04/04/2016 Data Release Frequency: Varies

COAL ASH: Coal Ash Disposal Site Listing
A listing of coal ash disposal site locations.

Date of Government Version: 04/13/2015 Date Data Arrived at EDR: 04/16/2015 Date Made Active in Reports: 05/29/2015

Number of Days to Update: 43

Source: Ohio EPA Telephone: 614-644-2134 Last EDR Contact: 01/11/2016

Next Scheduled EDR Contact: 04/25/2016 Data Release Frequency: Varies

CRO: Cessation of Regulated Operations Facility Listing

"Cessation of Regulated Operations" means the discontinuation or termination of regulated operations or the finalizing of any transaction or proceeding through which those operations are discontinued. "Regulated Operations" means the production, use, storage or handling of regulated substances.

Date of Government Version: 09/24/2015 Date Data Arrived at EDR: 11/20/2015 Date Made Active in Reports: 01/06/2016

Number of Days to Update: 47

Source: Ohio EPA Telephone: 614-644-3065 Last EDR Contact: 11/10/2015

Next Scheduled EDR Contact: 02/22/2016 Data Release Frequency: Varies

DRYCLEANERS: Drycleaner Facility Listing A listing of drycleaner facility locations.

Date of Government Version: 10/01/2015 Date Data Arrived at EDR: 10/01/2015 Date Made Active in Reports: 12/04/2015

Number of Days to Update: 64

Source: Ohio EPA Telephone: 614-644-3469 Last EDR Contact: 12/22/2015

Next Scheduled EDR Contact: 04/11/2016 Data Release Frequency: Varies

Financial Assurance: Financial Assurance Information Listing

Financial assurance information.

Date of Government Version: 10/13/2015 Date Data Arrived at EDR: 10/15/2015 Date Made Active in Reports: 12/04/2015

Number of Days to Update: 50

Source: Ohio EPA Telephone: 614-644-2955 Last EDR Contact: 01/11/2016

Next Scheduled EDR Contact: 04/25/2016 Data Release Frequency: Varies

HIST USD: Urban Setting Designations Database

A USD may be requested for properties participating in the VAP when there is no current or future use of the ground water by local residents for drinking, showering, bathing or cooking. In these areas, an approved USD would lower the cost of cleanup and promote economic redevelopment while still protecting public health and safety. If these USDs were to be approved, the ground water cleanup or response requirements for the areas could be lessened. The Ohio EPA director may approve a USD request based on a demonstration that the USD requirements are met and an evaluation of existing and future uses of ground water in the area. The Ohio EPA director's decision on approval or denial of the request is needed before cleanup requirements for the site can be determined. This database is no longer updated or maintained by the state agency.

Date of Government Version: 05/10/2005 Date Data Arrived at EDR: 04/25/2006 Date Made Active in Reports: 05/11/2006

Number of Days to Update: 16

Source: Ohio EPA Telephone: 614-644-3749 Last EDR Contact: 06/02/2008

Next Scheduled EDR Contact: 09/01/2008 Data Release Frequency: No Update Planned

LEAD: Lead Inspections Listing

Department of Health lead inspections included in the Environmental Licensing System.

Date of Government Version: 09/22/2015 Date Data Arrived at EDR: 09/23/2015 Date Made Active in Reports: 12/08/2015

Number of Days to Update: 76

Source: Department of Health Telephone: 614-644-8649 Last EDR Contact: 12/22/2015

Next Scheduled EDR Contact: 04/04/2016 Data Release Frequency: Quarterly

NPDES: NPDES General Permit List

General information regarding NPDES (National Pollutant Discharge Elimination System) permits.

Date of Government Version: 10/26/2015 Date Data Arrived at EDR: 11/12/2015 Date Made Active in Reports: 01/06/2016

Number of Days to Update: 55

Source: Ohio EPA Telephone: 614-644-2031 Last EDR Contact: 11/12/2015

Next Scheduled EDR Contact: 02/22/2016 Data Release Frequency: Semi-Annually

TOWNGAS: DERR Towngas Database

The database includes 82 very old sites (circa 1895) which produced gas from coal for street lighting. Most visual evidence of these sites has disappeared, however the potential for buried coal tar remains. The database is no longer in active use.

Date of Government Version: 07/28/1992 Date Data Arrived at EDR: 02/21/2003 Date Made Active in Reports: 03/05/2003

Number of Days to Update: 12

Source: Ohio EPA Telephone: 614-644-3749 Last EDR Contact: 02/12/2003 Next Scheduled EDR Contact: N/A

Data Release Frequency: No Update Planned

UIC: Underground Injection Wells Listing

A listing of underground injection well locations.

Date of Government Version: 10/28/2015 Date Data Arrived at EDR: 11/12/2015 Date Made Active in Reports: 01/06/2016

Number of Days to Update: 55

Source: Ohio EPA Telephone: 614-644-2752 Last EDR Contact: 11/12/2015

Next Scheduled EDR Contact: 02/22/2016 Data Release Frequency: Varies

USD: Urban Setting Designation Sites

A USD may be requested for properties participating in the VAP when there is no current or future use of the ground water by local residents for drinking, showering, bathing or cooking. In these areas, an approved USD would lower the cost of cleanup and promote economic redevelopment while still protecting public health and safety. If these USDs were to be approved, the ground water cleanup or response requirements for the areas could be lessened. The Ohio EPA director may approve a USD request based on a demonstration that the USD requirements are met and an evaluation of existing and future uses of ground water in the area. The Ohio EPA director's decision on approval or denial of the request is needed before cleanup requirements for the site can be determined.

Date of Government Version: 10/16/2015 Date Data Arrived at EDR: 10/20/2015 Date Made Active in Reports: 12/04/2015

Number of Days to Update: 45

Source: Ohio EPA Telephone: 614-644-3749 Last EDR Contact: 02/08/2016

Next Scheduled EDR Contact: 05/23/2016 Data Release Frequency: Varies

EDR HIGH RISK HISTORICAL RECORDS

EDR Exclusive Records

EDR MGP: EDR Proprietary Manufactured Gas Plants

The EDR Proprietary Manufactured Gas Plant Database includes records of coal gas plants (manufactured gas plants) compiled by EDR's researchers. Manufactured gas sites were used in the United States from the 1800's to 1950's to produce a gas that could be distributed and used as fuel. These plants used whale oil, rosin, coal, or a mixture of coal, oil, and water that also produced a significant amount of waste. Many of the byproducts of the gas production, such as coal tar (oily waste containing volatile and non-volatile chemicals), sludges, oils and other compounds are potentially hazardous to human health and the environment. The byproduct from this process was frequently disposed of directly at the plant site and can remain or spread slowly, serving as a continuous source of soil and groundwater contamination.

Date of Government Version: N/A Date Data Arrived at EDR: N/A Date Made Active in Reports: N/A Number of Days to Update: N/A Source: EDR, Inc. Telephone: N/A Last EDR Contact: N/A

Next Scheduled EDR Contact: N/A

Data Release Frequency: No Update Planned

EDR Hist Auto: EDR Exclusive Historic Gas Stations

EDR has searched selected national collections of business directories and has collected listings of potential gas station/filling station/service station sites that were available to EDR researchers. EDR's review was limited to those categories of sources that might, in EDR's opinion, include gas station/filling station/service station establishments. The categories reviewed included, but were not limited to gas, gas station, gasoline station, filling station, auto, automobile repair, auto service station, service station, etc. This database falls within a category of information EDR classifies as "High Risk Historical Records", or HRHR. EDR's HRHR effort presents unique and sometimes proprietary data about past sites and operations that typically create environmental concerns, but may not show up in current government records searches.

Date of Government Version: N/A Date Data Arrived at EDR: N/A Date Made Active in Reports: N/A

Number of Days to Update: N/A

Source: EDR, Inc. Telephone: N/A Last EDR Contact: N/A

Next Scheduled EDR Contact: N/A Data Release Frequency: Varies

EDR Hist Cleaner: EDR Exclusive Historic Dry Cleaners

EDR has searched selected national collections of business directories and has collected listings of potential dry cleaner sites that were available to EDR researchers. EDR's review was limited to those categories of sources that might, in EDR's opinion, include dry cleaning establishments. The categories reviewed included, but were not limited to dry cleaners, cleaners, laundry, laundromat, cleaning/laundry, wash & dry etc. This database falls within a category of information EDR classifies as "High Risk Historical Records", or HRHR. EDR's HRHR effort presents unique and sometimes proprietary data about past sites and operations that typically create environmental concerns, but may not show up in current government records searches.

Date of Government Version: N/A Date Data Arrived at EDR: N/A Date Made Active in Reports: N/A Number of Days to Update: N/A

Source: EDR, Inc. Telephone: N/A Last EDR Contact: N/A

Next Scheduled EDR Contact: N/A Data Release Frequency: Varies

EDR RECOVERED GOVERNMENT ARCHIVES

Exclusive Recovered Govt. Archives

RGA LF: Recovered Government Archive Solid Waste Facilities List

The EDR Recovered Government Archive Landfill database provides a list of landfills derived from historical databases and includes many records that no longer appear in current government lists. Compiled from Records formerly available from the Ohio Environmental Procetion Agency in Ohio.

Date of Government Version: N/A Date Data Arrived at EDR: 07/01/2013 Date Made Active in Reports: 01/13/2014 Number of Days to Update: 196

Source: Ohio Environmental Protection Agency Telephone: N/A Last EDR Contact: 06/01/2012

Next Scheduled EDR Contact: N/A Data Release Frequency: Varies

RGA LUST: Recovered Government Archive Leaking Underground Storage Tank

The EDR Recovered Government Archive Leaking Underground Storage Tank database provides a list of LUST incidents derived from historical databases and includes many records that no longer appear in current government lists. Compiled from Records formerly available from the Department of Commerce in Ohio.

Date of Government Version: N/A Date Data Arrived at EDR: 07/01/2013

Source: Department of Commerce Telephone: N/A

Date Made Active in Reports: 12/20/2013 Number of Days to Update: 172

Last EDR Contact: 06/01/2012 Next Scheduled EDR Contact: N/A Data Release Frequency: Varies

OTHER DATABASE(S)

Depending on the geographic area covered by this report, the data provided in these specialty databases may or may not be complete. For example, the existence of wetlands information data in a specific report does not mean that all wetlands in the area covered by the report are included. Moreover, the absence of any reported wetlands information does not necessarily mean that wetlands do not exist in the area covered by the report.

CT MANIFEST: Hazardous Waste Manifest Data

Facility and manifest data. Manifest is a document that lists and tracks hazardous waste from the generator through transporters to a tsd facility.

Date of Government Version: 07/30/2013 Date Made Active in Reports: 10/03/2013

Telephone: 860-424-3375

Date Data Arrived at EDR: 08/19/2013

Last EDR Contact: 11/16/2015 Next Scheduled EDR Contact: 02/29/2016

Number of Days to Update: 45

Data Release Frequency: No Update Planned

Source: Department of Environmental Protection

Source: Department of Energy & Environmental Protection

NJ MANIFEST: Manifest Information

Hazardous waste manifest information.

Date of Government Version: 12/31/2013 Date Data Arrived at EDR: 07/17/2015 Date Made Active in Reports: 08/12/2015

Telephone: N/A Last EDR Contact: 01/15/2016

Number of Days to Update: 26

Next Scheduled EDR Contact: 04/25/2016

Data Release Frequency: Annually

NY MANIFEST: Facility and Manifest Data

Manifest is a document that lists and tracks hazardous waste from the generator through transporters to a TSD

acility.

Date of Government Version: 11/02/2015 Date Data Arrived at EDR: 11/08/2015 Date Made Active in Reports: 12/09/2015

Number of Days to Update: 31

Source: Department of Environmental Conservation

Telephone: 518-402-8651 Last EDR Contact: 02/03/2016

Next Scheduled EDR Contact: 05/16/2016 Data Release Frequency: Annually

PA MANIFEST: Manifest Information
Hazardous waste manifest information.

Date of Government Version: 12/31/2014 Date Data Arrived at EDR: 07/24/2015 Date Made Active in Reports: 08/18/2015

Number of Days to Update: 25

Source: Department of Environmental Protection

Telephone: 717-783-8990 Last EDR Contact: 01/19/2016

Next Scheduled EDR Contact: 05/02/2016 Data Release Frequency: Annually

RI MANIFEST: Manifest information Hazardous waste manifest information

> Date of Government Version: 12/31/2013 Date Data Arrived at EDR: 06/19/2015 Date Made Active in Reports: 07/15/2015

Number of Days to Update: 26

Source: Department of Environmental Management

Telephone: 401-222-2797 Last EDR Contact: 11/19/2015

Next Scheduled EDR Contact: 03/07/2016 Data Release Frequency: Annually

VT MANIFEST: Hazardous Waste Manifest Data Hazardous waste manifest information.

Date of Government Version: 11/16/2015 Date Data Arrived at EDR: 11/23/2015 Date Made Active in Reports: 01/07/2016

Number of Days to Update: 45

Source: Department of Environmental Conservation

Telephone: 802-241-3443 Last EDR Contact: 01/19/2016

Next Scheduled EDR Contact: 05/02/2016 Data Release Frequency: Annually

WI MANIFEST: Manifest Information
Hazardous waste manifest information.

Date of Government Version: 12/31/2014 Date Data Arrived at EDR: 03/19/2015 Date Made Active in Reports: 04/07/2015

Number of Days to Update: 19

Source: Department of Natural Resources

Telephone: N/A

Last EDR Contact: 12/09/2015

Next Scheduled EDR Contact: 03/28/2016 Data Release Frequency: Annually

Oil/Gas Pipelines

Source: PennWell Corporation

Petroleum Bundle (Crude Oil, Refined Products, Petrochemicals, Gas Liquids (LPG/NGL), and Specialty Gases (Miscellaneous)) N = Natural Gas Bundle (Natural Gas, Gas Liquids (LPG/NGL), and Specialty Gases (Miscellaneous)). This map includes information copyrighted by PennWell Corporation. This information is provided on a best effort basis and PennWell Corporation does not guarantee its accuracy nor warrant its fitness for any particular purpose. Such information has been reprinted with the permission of PennWell.

Electric Power Transmission Line Data

Source: PennWell Corporation

This map includes information copyrighted by PennWell Corporation. This information is provided on a best effort basis and PennWell Corporation does not guarantee its accuracy nor warrant its fitness for any particular purpose. Such information has been reprinted with the permission of PennWell.

Sensitive Receptors: There are individuals deemed sensitive receptors due to their fragile immune systems and special sensitivity to environmental discharges. These sensitive receptors typically include the elderly, the sick, and children. While the location of all sensitive receptors cannot be determined, EDR indicates those buildings and facilities - schools, daycares, hospitals, medical centers, and nursing homes - where individuals who are sensitive receptors are likely to be located.

AHA Hospitals:

Source: American Hospital Association, Inc.

Telephone: 312-280-5991

The database includes a listing of hospitals based on the American Hospital Association's annual survey of hospitals.

Medical Centers: Provider of Services Listing

Source: Centers for Medicare & Medicaid Services

Telephone: 410-786-3000

A listing of hospitals with Medicare provider number, produced by Centers of Medicare & Medicaid Services,

a federal agency within the U.S. Department of Health and Human Services.

Nursing Homes

Source: National Institutes of Health

Telephone: 301-594-6248

Information on Medicare and Medicaid certified nursing homes in the United States.

Public Schools

Source: National Center for Education Statistics

Telephone: 202-502-7300

The National Center for Education Statistics' primary database on elementary

and secondary public education in the United States. It is a comprehensive, annual, national statistical database of all public elementary and secondary schools and school districts, which contains data that are comparable across all states.

Private Schools

Source: National Center for Education Statistics

Telephone: 202-502-7300

The National Center for Education Statistics' primary database on private school locations in the United States.

Daycare Centers: Licensed Child Day Care Facilities Source: Department of Job & Family Services

Telephone: 614-466-6282

Flood Zone Data: This data, available in select counties across the country, was obtained by EDR in 2003 & 2011 from the Federal Emergency Management Agency (FEMA). Data depicts 100-year and 500-year flood zones as defined by FEMA.

NWI: National Wetlands Inventory. This data, available in select counties across the country, was obtained by EDR in 2002, 2005 and 2010 from the U.S. Fish and Wildlife Service.

Current USGS 7.5 Minute Topographic Map Source: U.S. Geological Survey

STREET AND ADDRESS INFORMATION

© 2015 TomTom North America, Inc. All rights reserved. This material is proprietary and the subject of copyright protection and other intellectual property rights owned by or licensed to Tele Atlas North America, Inc. The use of this material is subject to the terms of a license agreement. You will be held liable for any unauthorized copying or disclosure of this material.

GEOCHECK®-PHYSICAL SETTING SOURCE ADDENDUM

TARGET PROPERTY ADDRESS

CONFIDENTIAL 20-ACRE PROPERTY 2250 SEYMOUR AVENUE CINCINNATI, OH 45212

TARGET PROPERTY COORDINATES

Latitude (North): 39.181317 - 39° 10′ 52.74″ Longitude (West): 84.45522 - 84° 27′ 18.79″

Universal Tranverse Mercator: Zone 16 UTM X (Meters): 719813.9 UTM Y (Meters): 4339774.5

Elevation: 614 ft. above sea level

USGS TOPOGRAPHIC MAP

Target Property Map: 5964771 CINCINNATI EAST, OH

Version Date: 2013

EDR's GeoCheck Physical Setting Source Addendum is provided to assist the environmental professional in forming an opinion about the impact of potential contaminant migration.

Assessment of the impact of contaminant migration generally has two principal investigative components:

- 1. Groundwater flow direction, and
- 2. Groundwater flow velocity.

Groundwater flow direction may be impacted by surface topography, hydrology, hydrogeology, characteristics of the soil, and nearby wells. Groundwater flow velocity is generally impacted by the nature of the geologic strata.

GROUNDWATER FLOW DIRECTION INFORMATION

Groundwater flow direction for a particular site is best determined by a qualified environmental professional using site-specific well data. If such data is not reasonably ascertainable, it may be necessary to rely on other sources of information, such as surface topographic information, hydrologic information, hydrogeologic data collected on nearby properties, and regional groundwater flow information (from deep aquifers).

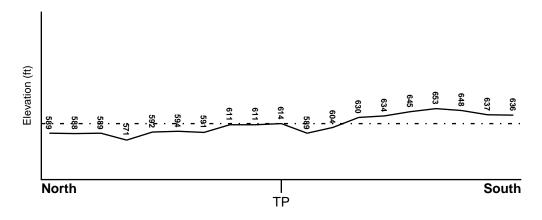
TOPOGRAPHIC INFORMATION

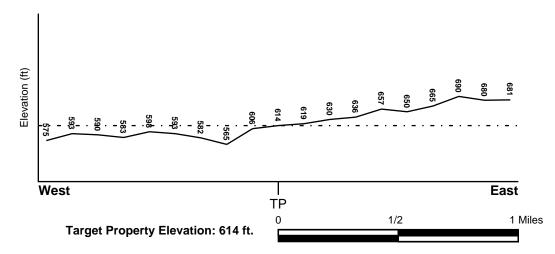
Surface topography may be indicative of the direction of surficial groundwater flow. This information can be used to assist the environmental professional in forming an opinion about the impact of nearby contaminated properties or, should contamination exist on the target property, what downgradient sites might be impacted.

TARGET PROPERTY TOPOGRAPHY

General Topographic Gradient: General WNW

SURROUNDING TOPOGRAPHY: ELEVATION PROFILES





Source: Topography has been determined from the USGS 7.5' Digital Elevation Model and should be evaluated on a relative (not an absolute) basis. Relative elevation information between sites of close proximity should be field verified.

HYDROLOGIC INFORMATION

Surface water can act as a hydrologic barrier to groundwater flow. Such hydrologic information can be used to assist the environmental professional in forming an opinion about the impact of nearby contaminated properties or, should contamination exist on the target property, what downgradient sites might be impacted.

Refer to the Physical Setting Source Map following this summary for hydrologic information (major waterways and bodies of water).

FEMA FLOOD ZONE

FEMA Flood Electronic Data

Target Property County HAMILTON, OH

YES - refer to the Overview Map and Detail Map

Flood Plain Panel at Target Property:

39061C - FEMA DFIRM Flood data

Additional Panels in search area:

Not Reported

NATIONAL WETLAND INVENTORY

NWI Electronic

NWI Quad at Target Property

Data Coverage

CINCINNATI EAST

YES - refer to the Overview Map and Detail Map

HYDROGEOLOGIC INFORMATION

Hydrogeologic information obtained by installation of wells on a specific site can often be an indicator of groundwater flow direction in the immediate area. Such hydrogeologic information can be used to assist the environmental professional in forming an opinion about the impact of nearby contaminated properties or, should contamination exist on the target property, what downgradient sites might be impacted.

AQUIFLOW®

Search Radius: 1.000 Mile.

EDR has developed the AQUIFLOW Information System to provide data on the general direction of groundwater flow at specific points. EDR has reviewed reports submitted by environmental professionals to regulatory authorities at select sites and has extracted the date of the report, groundwater flow direction as determined hydrogeologically, and the depth to water table.

	LOCATION	GENERAL DIRECTION
MAP ID	FROM TP	GROUNDWATER FLOW

For additional site information, refer to Physical Setting Source Map Findings.

GROUNDWATER FLOW VELOCITY INFORMATION

Groundwater flow velocity information for a particular site is best determined by a qualified environmental professional using site specific geologic and soil strata data. If such data are not reasonably ascertainable, it may be necessary to rely on other sources of information, including geologic age identification, rock stratigraphic unit and soil characteristics data collected on nearby properties and regional soil information. In general, contaminant plumes move more quickly through sandy-gravelly types of soils than silty-clayey types of soils.

GEOLOGIC INFORMATION IN GENERAL AREA OF TARGET PROPERTY

Geologic information can be used by the environmental professional in forming an opinion about the relative speed at which contaminant migration may be occurring.

ROCK STRATIGRAPHIC UNIT

GEOLOGIC AGE IDENTIFICATION

Era: Paleozoic Category: Stratified Sequence

System: Ordovician

Series: Upper Ordovician (Cincinnatian)

Code: O3 (decoded above as Era, System & Series)

Geologic Age and Rock Stratigraphic Unit Source: P.G. Schruben, R.E. Arndt and W.J. Bawiec, Geology of the Conterminous U.S. at 1:2,500,000 Scale - a digital representation of the 1974 P.B. King and H.M. Beikman Map, USGS Digital Data Series DDS - 11 (1994).

DOMINANT SOIL COMPOSITION IN GENERAL AREA OF TARGET PROPERTY

The U.S. Department of Agriculture's (USDA) Soil Conservation Service (SCS) leads the National Cooperative Soil Survey (NCSS) and is responsible for collecting, storing, maintaining and distributing soil survey information for privately owned lands in the United States. A soil map in a soil survey is a representation of soil patterns in a landscape. Soil maps for STATSGO are compiled by generalizing more detailed (SSURGO) soil survey maps. The following information is based on Soil Conservation Service STATSGO data.

Soil Component Name: ROSSMOYNE

Soil Surface Texture: silt loam

Hydrologic Group: Class C - Slow infiltration rates. Soils with layers impeding downward

movement of water, or soils with moderately fine or fine textures.

Soil Drainage Class: Moderately well drained. Soils have a layer of low hydraulic

conductivity, wet state high in the profile. Depth to water table is 3

to 6 feet.

Hydric Status: Soil does not meet the requirements for a hydric soil.

Corrosion Potential - Uncoated Steel: HIGH

Depth to Bedrock Min: > 60 inches

Depth to Bedrock Max: > 60 inches

Soil Layer Information							
	Boundary			Classification			
Layer	Upper	Lower	Soil Texture Class	AASHTO Group	Unified Soil	Permeability Rate (in/hr)	Soil Reaction (pH)
1	0 inches	12 inches	silt loam	Silt-Clay Materials (more than 35 pct. passing No. 200), Silty Soils.	FINE-GRAINED SOILS, Silts and Clays (liquid limit less than 50%), silt.	Max: 2.00 Min: 0.60	Max: 7.30 Min: 4.50
2	12 inches	23 inches	silty clay loam	Silt-Clay Materials (more than 35 pct. passing No. 200), Clayey Soils.	FINE-GRAINED SOILS, Silts and Clays (liquid limit less than 50%), Lean Clay	Max: 2.00 Min: 0.60	Max: 5.50 Min: 4.50
3	23 inches	56 inches	clay loam	Silt-Clay Materials (more than 35 pct. passing No. 200), Clayey Soils.	FINE-GRAINED SOILS, Silts and Clays (liquid limit less than 50%), Lean Clay	Max: 0.60 Min: 0.06	Max: 5.50 Min: 4.50
4	56 inches	97 inches	clay loam	Silt-Clay Materials (more than 35 pct. passing No. 200), Clayey Soils.	FINE-GRAINED SOILS, Silts and Clays (liquid limit less than 50%), Lean Clay	Max: 0.60 Min: 0.06	Max: 8.40 Min: 5.60

OTHER SOIL TYPES IN AREA

Based on Soil Conservation Service STATSGO data, the following additional subordinant soil types may appear within the general area of target property.

Soil Surface Textures: silty clay loam

loam

Surficial Soil Types: silty clay loam

loam

Shallow Soil Types: clay loam

silt loam

Deeper Soil Types: weathered bedrock

stratified sandy loam sand and gravel

LOCAL / REGIONAL WATER AGENCY RECORDS

EDR Local/Regional Water Agency records provide water well information to assist the environmental professional in assessing sources that may impact ground water flow direction, and in forming an opinion about the impact of contaminant migration on nearby drinking water wells.

WELL SEARCH DISTANCE INFORMATION

DATABASE SEARCH DISTANCE (miles)

Federal USGS 1.000

Federal FRDS PWS Nearest PWS within 1 mile

State Database 1.000

FEDERAL USGS WELL INFORMATION

LOCATION

MAP ID WELL ID FROM TP

D63 USGS40000952410 1/4 - 1/2 Mile NNW

FEDERAL FRDS PUBLIC WATER SUPPLY SYSTEM INFORMATION

LOCATION FROM TP

LOCATION

MAP ID WELL ID

No PWS System Found

Note: PWS System location is not always the same as well location.

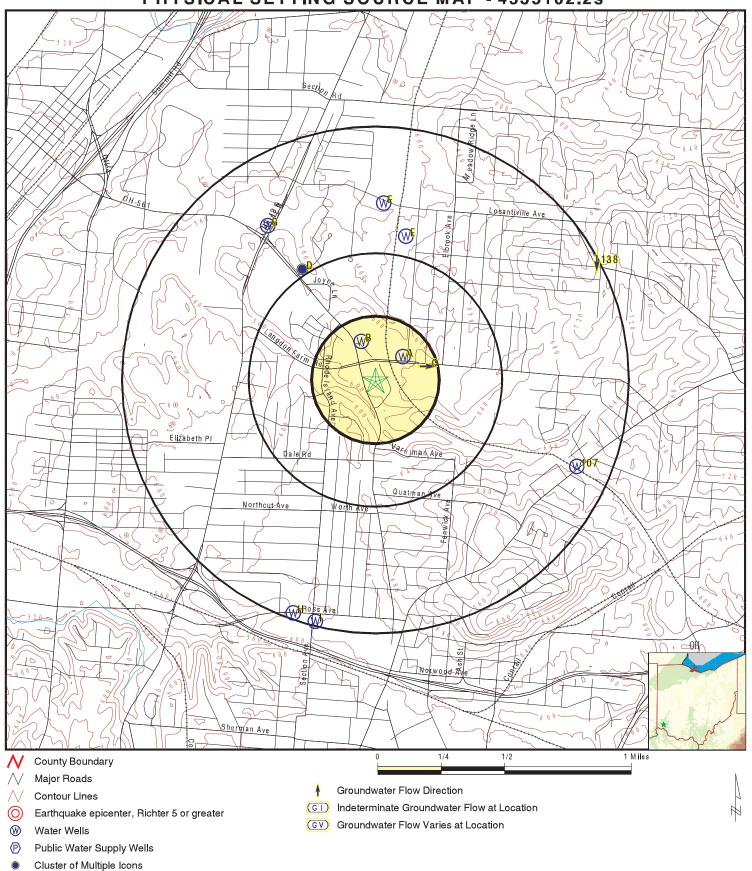
MAP ID	WELL ID	LOCATION FROM TP
	OHDM1000005008	1/8 - 1/4 Mile NE
A2	OHDM1000005007	1/8 - 1/4 Mile NE
A3	OHDM1000005009	1/8 - 1/4 Mile NE
A4	OHDM1000005011	1/8 - 1/4 Mile NE
A5	OHDM1000005010	1/8 - 1/4 Mile NE
A6	OHDM1000005006	1/8 - 1/4 Mile NE
A7	OHDM1000005002	1/8 - 1/4 Mile NE
A8	OHDM1000005001	1/8 - 1/4 Mile NE
A9	OHDM1000005003	1/8 - 1/4 Mile NE
A10	OHDM1000005005	1/8 - 1/4 Mile NE
A11	OHDM1000005004	1/8 - 1/4 Mile NE
A12	OHDM1000005012	1/8 - 1/4 Mile NE
A13	OHD700000417174	1/8 - 1/4 Mile NE
A14	OHDM1000005019	1/8 - 1/4 Mile NE
A15	OHD700000417175	1/8 - 1/4 Mile NE
A16	OHD700000426289	1/8 - 1/4 Mile NE
A17	OHD700000417176	1/8 - 1/4 Mile NE
A18	OHDM1000005018	1/8 - 1/4 Mile NE
A19	OHDM1000005014	1/8 - 1/4 Mile NE
A20	OHDM1000005013	1/8 - 1/4 Mile NE

		LOCATION
MAP ID	WELL ID	FROM TP
		_
A21 A22	OHDM10000005015 OHDM10000005017	1/8 - 1/4 Mile NE 1/8 - 1/4 Mile NE
A22 A23	OHDM10000005017 OHDM10000005016	1/8 - 1/4 Mile NE
B24	OHD700000093050	1/8 - 1/4 Mile NNW
B25	OHD700000093050	1/8 - 1/4 Mile NNW
B26	OHD700000093031	1/8 - 1/4 Mile NNW
B27	OHDM10000005037	1/8 - 1/4 Mile NNW
B28	OHDM10000005037	1/8 - 1/4 Mile NNW
B29	OHDM10000005035	1/8 - 1/4 Mile NNW
B30	OHDM10000005036	1/8 - 1/4 Mile NNW
B31	OHDM10000005039	1/8 - 1/4 Mile NNW
B32	OHDM10000005042	1/8 - 1/4 Mile NNW
B33	OHD700000419809	1/8 - 1/4 Mile NNW
B34	OHDM10000005040	1/8 - 1/4 Mile NNW
B35	OHDM10000005041	1/8 - 1/4 Mile NNW
B36	OHDM10000005030	1/8 - 1/4 Mile NNW
B37	OHDM10000005031	1/8 - 1/4 Mile NNW
B38	OHDM10000005028	1/8 - 1/4 Mile NNW
B39	OHDM10000005029	1/8 - 1/4 Mile NNW
B40	OHDM10000005034	1/8 - 1/4 Mile NNW
B41	OHD700000419811	1/8 - 1/4 Mile NNW
B42	OHDM10000005032	1/8 - 1/4 Mile NNW
B43 B44	OHDM1000005033 OHDM1000005022	1/8 - 1/4 Mile NNW 1/8 - 1/4 Mile NNW
В45	OHDM10000005022 OHDM10000005023	1/8 - 1/4 Mile NNW
B46	OHDM10000005025 OHDM10000005020	1/8 - 1/4 Mile NNW
B47	OHDM10000005020 OHDM10000005021	1/8 - 1/4 Mile NNW
B48	OHDM10000005021	1/8 - 1/4 Mile NNW
B49	OHDM10000005027	1/8 - 1/4 Mile NNW
B50	OHD700000419812	1/8 - 1/4 Mile NNW
B51	OHDM10000005025	1/8 - 1/4 Mile NNW
B52	OHDM10000005026	1/8 - 1/4 Mile NNW
C54	OHDM10000004996	1/8 - 1/4 Mile ENE
C55	OHDM10000004995	1/8 - 1/4 Mile ENE
C56	OHDM10000004994	1/8 - 1/4 Mile ENE
C57	OHDM10000004997	1/8 - 1/4 Mile ENE
C58	OHDM10000005000	1/8 - 1/4 Mile ENE
C59	OHDM10000004999	1/8 - 1/4 Mile ENE
C60	OHDM10000004998	1/8 - 1/4 Mile ENE
C61	OHD700000298490	1/8 - 1/4 Mile ENE
C62	OHD700000321528	1/8 - 1/4 Mile ENE
D64	OHD700000301828	1/2 - 1 Mile NW
D65	OHD700000123653	1/2 - 1 Mile NW
D66	OHDM10000005111	1/2 - 1 Mile NNW
D67	OHDM10000005112	1/2 - 1 Mile NNW 1/2 - 1 Mile NNW
D68 E69	OHD700000339634 OHDM1000005247	1/2 - 1 Mile NNVV 1/2 - 1 Mile North
E70	OHDM10000005247 OHDM10000005248	1/2 - 1 Mile North
E71	OHDM10000005248 OHDM10000005249	1/2 - 1 Mile North
E71 E72	OHDM10000005249 OHDM10000005244	1/2 - 1 Mile North
E73	OHDM10000005244	1/2 - 1 Mile North
E74	OHDM10000005246	1/2 - 1 Mile North
-, ·	55	.,

		LOCATION
MAP ID	WELL ID	FROM TP
E75	OHDM10000005253	1/2 - 1 Mile North
E76	OHDM10000005254	1/2 - 1 Mile North
E77	OHD700000423721	1/2 - 1 Mile North
E78	OHDM10000005250	1/2 - 1 Mile North
E79	OHDM10000005251	1/2 - 1 Mile North
E80	OHDM10000005252	1/2 - 1 Mile North
E81	OHDM10000005241	1/2 - 1 Mile NNE
E82	OHDM10000005240	1/2 - 1 Mile NNE
E83	OHDM10000005239	1/2 - 1 Mile NNE
E84	OHD700000428626	1/2 - 1 Mile NNE
E85	OHDM10000005243	1/2 - 1 Mile NNE
E86	OHDM10000005242	1/2 - 1 Mile NNE
E87	OHDM10000005257	1/2 - 1 Mile NNE
E88	OHDM10000005258	1/2 - 1 Mile NNE
E89	OHDM10000005255	1/2 - 1 Mile NNE
E90	OHDM10000005256	1/2 - 1 Mile NNE
E91	OHDM10000005261	1/2 - 1 Mile NNE
E92	OHD700000428625	1/2 - 1 Mile NNE
E93	OHDM10000005259	1/2 - 1 Mile NNE
E94	OHDM10000005260	1/2 - 1 Mile NNE
F95	OHD700000124630	1/2 - 1 Mile North
F96	OHD700000132910	1/2 - 1 Mile North
F97	OHD700000124628	1/2 - 1 Mile North
F98	OHD700000124629	1/2 - 1 Mile North
F99	OHD700000132911	1/2 - 1 Mile North
F100	OHD700000139662	1/2 - 1 Mile North
F101	OHD700000139664	1/2 - 1 Mile North
F102	OHD700000132912	1/2 - 1 Mile North
F103	OHD700000139485	1/2 - 1 Mile North
G104	OHD700000097634	1/2 - 1 Mile NW
G105	OHD700000097635	1/2 - 1 Mile NW
G106	OHD700000097636	1/2 - 1 Mile NW
107	OHD700000093873	1/2 - 1 Mile ESE
H108	OHD700000293082	1/2 - 1 Mile SSW
H109	OHD700000293083	1/2 - 1 Mile SSW
H110	OHDM10000004401	1/2 - 1 Mile SSW
H111	OHDM10000004400	1/2 - 1 Mile SSW
H112	OHDM10000004403	1/2 - 1 Mile SSW
H113	OHDM10000004402	1/2 - 1 Mile SSW
H114	OHDM10000004405	1/2 - 1 Mile SSW
H115	OHDM10000004404	1/2 - 1 Mile SSW
H116	OHDM10000004407	1/2 - 1 Mile SSW
H117	OHDM10000004406	1/2 - 1 Mile SSW
H118	OHD700000292809	1/2 - 1 Mile SSW
I119	OHD700000329492	1/2 - 1 Mile SSW
H120	OHDM10000004396	1/2 - 1 Mile SSW
H121	OHDM10000004395	1/2 - 1 Mile SSW
H122	OHDM10000004397	1/2 - 1 Mile SSW
H123	OHDM10000004399	1/2 - 1 Mile SSW
H124	OHDM10000004398	1/2 - 1 Mile SSW
l125	OHDM10000004387	1/2 - 1 Mile SSW
I126	OHDM10000004386	1/2 - 1 Mile SSW

MAP ID	WELL ID	LOCATION FROM TP
	OHDM10000004389	1/2 - 1 Mile SSW
l128	OHDM10000004388	1/2 - 1 Mile SSW
H129	OHD700000292808	1/2 - 1 Mile SSW
H130	OHD70000026782	1/2 - 1 Mile SSW
H131	OHDM10000004391	1/2 - 1 Mile SSW
H132	OHDM10000004390	1/2 - 1 Mile SSW
H133	OHDM10000004392	1/2 - 1 Mile SSW
H134	OHDM10000004394	1/2 - 1 Mile SSW
H135	OHDM10000004393	1/2 - 1 Mile SSW
I136	OHD700000103396	1/2 - 1 Mile SSW
I137	OHD700000125942	1/2 - 1 Mile SSW

PHYSICAL SETTING SOURCE MAP - 4535102.2s



SITE NAME: Confidential 20-Acre Property

ADDRESS: 2250 Seymour Avenue

Cincinnati OH 45212 LAT/LONG: 39.181317 / 84.45522 CLIENT: APEX Comp CONTACT: Adam Flege APEX Companies LLC

INQUIRY #: 4535102.2s

DATE: February 10, 2016 1:02 pm

Map ID Direction Distance

Elevation Database EDR ID Number A1 NE **OH WELLS** OHDM10000005008 1/8 - 1/4 Mile Higher Well log n: 2031644 Well type: W U version: Not Reported End user i: 4225 Cnty code: 665 61 Twp code: Orig owner: Not Reported Orig own 1: **TERRACON** Drill type: Test type: В Well use c: M Aquifer ty: SLC Not Reported Loc area: Not Reported Loc map ye: Loc no: 0 Sub name: Not Reported Sub map ye: Not Reported Not Reported Permit no: Not Reported Sub no: Not Reported Not Reported Sec owner: Lot no: Sect no: 0 St dir cod: Not Reported St no: LANGDON FARM RD St name: St type co: Sec add: Not Reported Sec add no: City: CINCINNATI State code: OH 45237 Zip: MW-2 Well loc d: Zone code: Not Reported 1414895.39 Horiz x: 436726.97 Horiz y: Horiz datu: NAD83 0 Horiz acc: Horiz acc1: 0 Horiz ac 1: Not Reported Vert loc: 614 Vert acc: 0 Not Reported Vert acc u: 39.182652 Latitude: Longitude: -84.453194 Source of: **GEOCODE** Flowing we: Ν Test rate: 0 Draw down: 0 0 Draw down: S water le: 0 S water me: Т S water 1: 25-JAN-11 Cas ht: 0 10 Screen len: Total dept: 21.1 Date of co: 25-JAN-11 Located in: Not Reported Ν Assoc rpt: Depth to b: 0 Drill year: Not Reported Comments: Not Reported Well seal: 30-DEC-99 Date added: Added by: Not Reported 30-DEC-99 Changed by: Date chang: Not Reported

Screen slo: .01 Screened i: 10.1 Screened 1: 21.1 Sustained: 0

Attatch st: Not Reported

Screen dia:

Screen typ: MACHINE SLOTTED Screen mat: **PVC**

Pump type: Not Reported

Pump capac:

0 Pump set a:

Pitless ty: Not Reported

Elev sourc: Not Reported Water leve:

Well drill: Not Reported

Subcon odh: Not Reported

OHDM1000005008 Site id:

Pump inst:

Not Reported

OH WELLS

OHDM1000005007

A2 NE 1/8 - 1/4 Mile Higher

> Well log n: 2031644

U version: Well type: W Not Reported

End user i: 4225

Cnty code: 61 Twp code: 665

TERRACON Orig owner: Not Reported Orig own 1:

Drill type: Test type: В Α Well use c: M Aquifer ty: SLC

Not Reported Not Reported Loc map ye: Loc area:

Loc no:

Sub name: Not Reported Sub map ye: Not Reported Not Reported Not Reported Sub no: Permit no: Sec owner: Not Reported Not Reported Lot no:

Sect no: 0

St dir cod: Not Reported

St no: 2150

LANGDON FARM RD St name: St type co:

Sec add: Not Reported

Sec add no:

City: CINCINNATI State code: OH

Zip: 45237 MW-2 Well loc d:

Not Reported Zone code: Horiz x: 1414895.39 Horiz y: 436726.97 Horiz datu: NAD83 Horiz acc: 0 Horiz acc1: 0

Horiz ac 1: Not Reported

Vert loc: 614 Vert acc: 0

Vert acc u: Not Reported 39.182652 Latitude: Longitude: -84.453194

GEOCODE Source of: Flowing we: Ν

Test rate: 0 Draw down: 0 Draw down: 0

0 S water le:

Т S water 1: 25-JAN-11 S water me:

Cas ht: 0

Screen len: 10
Total dept: 21.1
Date of co: 25-IAN-

Date of co: 25-JAN-11 Located in: Not Reported

Assoc rpt: N
Depth to b: 0

Drill year: Not Reported Comments: Not Reported

Well seal: 0

Date added: 30-DEC-99 Added by: Not Reported Date chang: 30-DEC-99 Changed by: Not Reported

 Screen slo:
 .01

 Screened i:
 10.1

 Screened 1:
 21.1

 Sustained :
 0

Attatch st: Not Reported

Screen dia: 2

Screen typ: MACHINE SLOTTED Screen mat: PVC

Pump type: Not Reported

Pump capac: 0
Pump set a: 0

Pitless ty: Not Reported Pump inst: Not Reported

Elev sourc: Not Reported

Water leve: 0

Well drill: Not Reported Subcon odh: Not Reported

Site id: OHDM1000005007

A3 NE OH WELLS OHDM1000005009

NE 1/8 - 1/4 Mile Higher

Well log n: 2031644

Well type: W U version: Not Reported End user i: 4225

Cnty code:61Twp code:665Orig owner:Not ReportedOrig own 1:TERRACONDrill type:ATest type :B

Well use c: M Aquifer ty: SLC Loc map ye: Not Reported Loc area: Not Reported

 Loc no:
 0

 Sub name:
 Not Reported
 Sub map ye:
 Not Reported

 Sub no:
 Not Reported
 Permit no:
 Not Reported

 Sec owner:
 Not Reported
 Lot no:
 Not Reported

Sect no: 0

St dir cod: Not Reported

St no: 2150

St name: LANGDON FARM St type co: RD

Sec add: Not Reported

Sec add no: 0

City: CINCINNATI State code: OH

 Zip:
 45237

 Well loc d:
 MW-2

 Zone code:
 Not Reported

 Horiz x:
 1414895.39

 Horiz y:
 436726.97

 Horiz datu:
 NAD83

 Horiz acc:
 0

Horiz acc1: 0

Horiz ac 1: Not Reported

Vert loc: 614 Vert acc: 0

Vert acc u: Not Reported Latitude: 39.182652 Longitude: -84.453194

Source of : GEOCODE Flowing we: N

Test rate: 0
Draw down: 0
Draw down: 0
S water le: 0
S water me: T

S water me: T S water 1: 25-JAN-11

 Cas ht:
 0

 Screen len:
 10

 Total dept:
 21.1

Date of co: 25-JAN-11 Located in: Not Reported

Assoc rpt: N Depth to b: 0

Drill year: Not Reported Comments: Not Reported

Well seal: 0

Date added: 30-DEC-99 Added by: Not Reported Date chang: 30-DEC-99 Changed by: Not Reported

 Screen slo:
 .01

 Screened i:
 10.1

 Screened 1:
 21.1

 Sustained :
 0

Attatch st: Not Reported

Screen dia: 2

Screen typ: MACHINE SLOTTED Screen mat: PVC

Pump type: Not Reported

Pump capac: 0
Pump set a: 0

Pitless ty: Not Reported Pump inst: Not Reported

Elev sourc: Not Reported

Water leve: 0

Well drill: Not Reported Subcon odh: Not Reported

Site id: OHDM1000005009

A4 NE OH WELLS OHDM10000005011

1/8 - 1/4 Mile Higher

 Well log n:
 2031644

 Well type:
 W
 U version:
 Not Reported

End user i: 4225 Cnty code: 61 Twp code: 665

Orig owner: Not Reported Orig own 1: TERRACON Drill type: A Test type: B

Well use c: M Aquifer ty: SLC

Loc map ye: Not Reported Loc area: Not Reported

Loc no: 0

Sub name:Not ReportedSub map ye:Not ReportedSub no:Not ReportedPermit no:Not ReportedSec owner:Not ReportedLot no:Not Reported

Sect no: 0

St dir cod: Not Reported

St no: 2150

St name: LANGDON FARM St type co: RD

Sec add: Not Reported

Sec add no: 0

City: CINCINNATI State code: OH

Zip: 45237

Well loc d: MW-2
Zone code: Not Reported
Horiz x: 1414895.39
Horiz y: 436726.97
Horiz datu: NAD83
Horiz acc: 0
Horiz acc1: 0

Horiz ac 1: Not Reported

Vert loc: 614 Vert acc: 0

Vert acc u: Not Reported Latitude: 39.182652 Longitude: -84.453194

Source of : GEOCODE Flowing we: N

Test rate: 0
Draw down: 0
Draw down: 0
S water le: 0

S water me: T S water 1: 25-JAN-11

 Cas ht:
 0

 Screen len:
 10

 Total dept:
 21.1

 Date of co:
 25-JAN

Date of co: 25-JAN-11 Located in: Not Reported

Assoc rpt : N Depth to b: 0

Drill year: Not Reported Comments: Not Reported

Well seal: 0

Date added: 30-DEC-99 Added by: Not Reported Date chang: 30-DEC-99 Changed by: Not Reported

 Screen slo:
 .01

 Screened i:
 10.1

 Screened 1:
 21.1

 Sustained :
 0

Attatch st: Not Reported

Screen dia: 2

Screen typ: MACHINE SLOTTED Screen mat: PVC

Pump type: Not Reported

Pump capac: 0

Pump set a: 0

Pitless ty: Not Reported Pump inst: Not Reported

Elev sourc: Not Reported

Water leve: 0

Well drill: Not Reported Subcon odh: Not Reported

Site id: OHDM1000005011

A5 NE OH WELLS OHDM1000005010

1/8 - 1/4 Mile Higher

 Well log n:
 2031644

 Well type:
 W
 U version:
 Not Reported

End user i: 4225 Cnty code: 61 Twp code:

Cnty code:61Twp code:665Orig owner:Not ReportedOrig own 1:TERRACONDrill type:ATest type :B

Well use c: M Aquifer ty: SLC
Loc map ye: Not Reported Loc area: Not Reported

Loc no: 0

Sub name: Not Reported Sub map ye: Not Reported

Sub no: Not Reported Permit no: Not Reported Sec owner: Not Reported Lot no: Not Reported

Sect no: 0

St dir cod: Not Reported

St no: 2150

St name: LANGDON FARM St type co: RD

Sec add: Not Reported

Sec add no: 0

City: CINCINNATI State code: OH

 Zip:
 45237

 Well loc d:
 MW-2

 Zone code:
 Not Reported

 Horiz x:
 1414895.39

 Horiz y:
 436726.97

 Horiz datu:
 NAD83

 Horiz acc :
 0

 Horiz acc1:
 0

Horiz ac 1: Not Reported

Vert loc: 614 Vert acc: 0

Vert acc u: Not Reported Latitude: 39.182652 Longitude: -84.453194

Source of : GEOCODE Flowing we: N

Test rate: 0
Draw down: 0
Draw down: 0
S water le: 0
S water me: T

S water me: T S water 1: 25-JAN-11

 Cas ht:
 0

 Screen len:
 10

 Total dept:
 21.1

Date of co: 25-JAN-11 Located in: Not Reported

Assoc rpt: N
Depth to b: 0

Drill year: Not Reported

Comments: Not Reported

Well seal: 0

Date added: 30-DEC-99 Added by: Not Reported Date chang: 30-DEC-99 Changed by: Not Reported

 Screen slo:
 .01

 Screened i:
 10.1

 Screened 1:
 21.1

 Sustained :
 0

Attatch st: Not Reported

Screen dia: 2

Screen typ: MACHINE SLOTTED Screen mat: PVC

Pump type: Not Reported

Pump capac: 0 Pump set a: 0

Pitless ty: Not Reported Pump inst: Not Reported

Elev sourc: Not Reported

Water leve: 0

Well drill: Not Reported Subcon odh: Not Reported

Site id: OHDM1000005010

Map ID Direction Distance

Elevation Database EDR ID Number A6 NE **OH WELLS** OHDM10000005006 1/8 - 1/4 Mile Higher Well log n: 2031644 Well type: W U version: Not Reported End user i: 4225 Cnty code: 665 61 Twp code: Orig owner: Not Reported Orig own 1: **TERRACON** Drill type: Test type: В Well use c: M Aquifer ty: SLC Not Reported Loc area: Not Reported Loc map ye: Loc no: 0 Sub name: Not Reported Sub map ye: Not Reported Not Reported Permit no: Not Reported Sub no: Not Reported Not Reported Sec owner: Lot no: Sect no: 0 St dir cod: Not Reported St no: LANGDON FARM RD St name: St type co: Sec add: Not Reported Sec add no: City: CINCINNATI State code: OH 45237 Zip: MW-2 Well loc d: Zone code: Not Reported 1414895.39 Horiz x: 436726.97 Horiz y: Horiz datu: NAD83 0 Horiz acc: Horiz acc1: 0 Horiz ac 1: Not Reported Vert loc: 614 Vert acc: 0 Not Reported Vert acc u: 39.182652 Latitude: Longitude: -84.453194 Source of: **GEOCODE** Flowing we: Ν Test rate: 0 Draw down: 0 0 Draw down: S water le: 0 S water me: Т S water 1: 25-JAN-11 Cas ht: 0 10 Screen len: Total dept: 21.1 Date of co: 25-JAN-11 Located in: Not Reported Ν Assoc rpt: Depth to b: 0 Drill year: Not Reported Comments: Not Reported Well seal: 30-DEC-99 Date added: Added by: Not Reported 30-DEC-99 Changed by: Date chang: Not Reported

PVC

Not Reported

Not Reported

 Screen slo:
 .01

 Screened i:
 10.1

 Screened 1:
 21.1

 Sustained :
 0

Attatch st: Not Reported

Screen dia: 2

Screen typ: MACHINE SLOTTED Screen mat:

Pump type: Not Reported

Pump capac: 0

Pump set a: 0

Pitless ty: Not Reported

Elev sourc: Not Reported

Water leve: 0

Well drill: Not Reported Subcon odh:

Site id: OHDM1000005006

A7
NE
OH WELLS
OHDM1000005002
1/8 - 1/4 Mile

Pump inst:

Well log n: 2031643

Higher

Well type : U version: Not Reported

End user i: 4225 Cnty code: 61 Twp code:

Cnty code: 61 Twp code: 665
Orig owner: Not Reported Orig own 1: TERRACON

Drill type: DP Test type: B
Well use c: M Aquifer ty: SND

Loc map ye: Not Reported Loc area: Not Reported

Loc no: 0

Sub name:Not ReportedSub map ye:Not ReportedSub no:Not ReportedPermit no:Not ReportedSec owner:Not ReportedLot no:Not Reported

Sect no: 0

St dir cod: Not Reported

St no: 2150

St name: LANGDON FARM St type co: RD

Sec add: Not Reported

Sec add no: 0

City: CINCINNATI State code: OH

Zip: 45237 Well loc d: MW-1

 Zone code:
 Not Reported

 Horiz x:
 1414895.39

 Horiz y:
 436726.97

 Horiz datu:
 NAD83

 Horiz acc :
 0

 Horiz acc1:
 0

Horiz ac 1: Not Reported

Vert loc: 614 Vert acc: 0

Vert acc u: Not Reported Latitude: 39.182652 Longitude: -84.453194

Source of : GEOCODE Flowing we: N

 Test rate:
 0

 Draw down:
 0

 Draw down:
 0

 S water le:
 0

S water me: T S water 1: 25-JAN-11

Cas ht: 0

Screen len: 10 Total dept: 22

Date of co: 25-JAN-11 Located in: Not Reported

Assoc rpt: Ν Depth to b: 0

Drill year: Not Reported Comments: Not Reported

Well seal:

30-DEC-99 Date added: Added by: Not Reported 30-DEC-99 Changed by: Not Reported Date chang:

Screen slo: .01 Screened i: 12 Screened 1: 22 Sustained: 0

Attatch st: Not Reported

Screen dia: 2

MACHINE SLOTTED Screen typ: Screen mat: PVC

Not Reported Pump type:

Pump capac: Pump set a: 0

Pitless ty: Not Reported Pump inst: Not Reported

Elev sourc: Not Reported

Water leve:

Well drill: Subcon odh: Not Reported Not Reported

Site id: OHDM1000005002

NE 1/8 - 1/4 Mile **OH WELLS** OHDM1000005001

Higher

Well log n: 2031643

Well type: W U version: Not Reported End user i: 4225

Cnty code: 61 Twp code: 665 Orig owner: **TERRACON** Not Reported Orig own 1: Drill type: DP Test type: В

Well use c: Μ Aquifer ty: SND Loc map ye: Not Reported Loc area: Not Reported

Loc no: Sub name: Not Reported Sub map ye: Not Reported Sub no: Not Reported Not Reported Permit no:

Sec owner: Not Reported Lot no: Not Reported Sect no:

St dir cod: Not Reported 2150

St no: LANGDON FARM St name:

RD St type co:

Sec add: Not Reported

Sec add no:

CINCINNATI State code: ОН City: 45237

Zip: Well loc d: MW-1 Zone code: Not Reported Horiz x: 1414895.39 Horiz y: 436726.97 NAD83 Horiz datu:

Horiz acc: 0 Horiz acc1:

Not Reported Horiz ac 1:

Vert loc: 614 Vert acc: 0

Vert acc u: Not Reported Latitude: 39.182652 Longitude: -84.453194 Source of: GEOCODE

Source of : GEOCODE Flowing we: N

 Test rate:
 0

 Draw down:
 0

 Draw down:
 0

 S water le:
 0

 S water me:
 T

S water me: T S water 1: 25-JAN-11

 Cas ht:
 0

 Screen len:
 10

 Total dept:
 22

Date of co: 25-JAN-11 Located in: Not Reported

Assoc rpt: N
Depth to b: 0

Drill year: Not Reported Comments: Not Reported

Well seal: 0

Date added: 30-DEC-99 Added by: Not Reported Date chang: 30-DEC-99 Changed by: Not Reported

 Screen slo:
 .01

 Screened i:
 12

 Screened 1:
 22

 Sustained :
 0

Attatch st: Not Reported

Screen dia: 2

Screen typ: MACHINE SLOTTED Screen mat: PVC

Pump type: Not Reported

Pump capac: 0
Pump set a: 0

Pitless ty: Not Reported Pump inst: Not Reported

Elev sourc: Not Reported

Water leve: 0

Well drill: Not Reported Subcon odh: Not Reported

Site id: OHDM1000005001

A9
NE OH WELLS OHDM1000005003

1/8 - 1/4 Mile Higher

 Well log n:
 2031643

 Well type:
 W
 U version:
 Not Reported

End user i: 4225 Cnty code: 61 Twp code: 665

Orig owner: Not Reported Orig own 1: TERRACON
Drill type: DP Test type: B

Well use c: M Aquifer ty: SND
Loc map ye: Not Reported Loc area: Not Reported

Loc no: 0

Sub name:Not ReportedSub map ye:Not ReportedSub no:Not ReportedPermit no:Not ReportedSec owner:Not ReportedLot no:Not Reported

Sect no: 0

St dir cod: Not Reported

St no: 2150

St name: LANGDON FARM St type co: RD

Sec add: Not Reported

Sec add no: 0

City: CINCINNATI State code: OH

Zip: 45237

Well loc d: MW-1
Zone code: Not Reported
Horiz x: 1414895.39
Horiz y: 436726.97
Horiz datu: NAD83
Horiz acc: 0
Horiz acc1: 0

Horiz ac 1: Not Reported

Vert loc: 614 Vert acc: 0

Vert acc u: Not Reported Latitude: 39.182652 Longitude: -84.453194

Source of : GEOCODE Flowing we: N

 Test rate:
 0

 Draw down:
 0

 Draw down:
 0

 S water le:
 0

S water me: T S water 1: 25-JAN-11

 Cas ht:
 0

 Screen len:
 10

 Total dept:
 22

Date of co: 25-JAN-11 Located in: Not Reported

Assoc rpt : N Depth to b: 0

Drill year: Not Reported Comments: Not Reported

Well seal: 0

Date added: 30-DEC-99 Added by: Not Reported Date chang: 30-DEC-99 Changed by: Not Reported

 Screen slo:
 .01

 Screened i:
 12

 Screened 1:
 22

 Sustained :
 0

Attatch st: Not Reported

Screen dia: 2

Screen typ: MACHINE SLOTTED Screen mat: PVC

Pump type: Not Reported

Pump capac: 0 Pump set a: 0

Ditlese to:

Pitless ty: Not Reported Pump inst: Not Reported

Elev sourc: Not Reported

Water leve: 0

Well drill: Not Reported Subcon odh: Not Reported

Site id: OHDM1000005003

A10
NE
OH WELLS
OHDM10000005005
1/8 - 1/4 Mile

Higher

 Well log n:
 2031643

 Well type:
 W
 U version:
 Not Reported

End user i: 4225

Cnty code: 61 Twp code: 665

Orig owner: Not Reported Orig own 1: TERRACON
Drill type: DP Test type : B
Well use c: M Aquifer ty: SND

Loc map ye: Not Reported Loc area: Not Reported

Loc no: 0

Sub name: Not Reported Sub map ye: Not Reported

Sub no: Not Reported Permit no: Not Reported Sec owner: Not Reported Lot no: Not Reported

Sect no: 0

St dir cod: Not Reported

St no: 2150

St name: LANGDON FARM St type co: RD

Sec add: Not Reported

Sec add no: 0

City: CINCINNATI State code: OH

 Zip:
 45237

 Well loc d:
 MW-1

 Zone code:
 Not Reported

 Horiz x:
 1414895.39

 Horiz y:
 436726.97

 Horiz datu:
 NAD83

 Horiz acc:
 0

Horiz acc1: 0
Horiz ac 1: Not Reported

Vert loc: 614 Vert acc: 0

Vert acc u: Not Reported Latitude: 39.182652 Longitude: -84.453194

Source of : GEOCODE Flowing we: N

 Test rate:
 0

 Draw down:
 0

 Draw down:
 0

 S water le:
 0

 S water me:
 T

S water me: T S water 1: 25-JAN-11

 Cas ht:
 0

 Screen len:
 10

 Total dept:
 22

Date of co: 25-JAN-11 Located in: Not Reported

Assoc rpt: N
Depth to b: 0

Drill year: Not Reported Comments: Not Reported

Well seal:

Date added: 30-DEC-99 Added by: Not Reported Date chang: 30-DEC-99 Changed by: Not Reported

 Screen slo:
 .01

 Screened i:
 12

 Screened 1:
 22

 Sustained :
 0

Attatch st: Not Reported

Screen dia: 2

Screen typ: MACHINE SLOTTED Screen mat: PVC

Pump type: Not Reported

Pump capac: 0 Pump set a: 0

Pitless ty: Not Reported Pump inst: Not Reported

Elev sourc: Not Reported

Water leve: 0

Well drill: Not Reported Subcon odh: Not Reported

Site id: OHDM1000005005

Map ID Direction Distance

Elevation Database EDR ID Number A11 NE **OH WELLS** OHDM10000005004 1/8 - 1/4 Mile Higher Well log n: 2031643 Well type: W U version: Not Reported End user i: 4225 Cnty code: 665 61 Twp code: Orig owner: Not Reported Orig own 1: **TERRACON** Drill type: DΡ Test type: В Well use c: M Aquifer ty: SND Not Reported Loc area: Not Reported Loc map ye: Loc no: 0 Sub name: Not Reported Sub map ye: Not Reported Not Reported Permit no: Not Reported Sub no: Not Reported Not Reported Sec owner: Lot no: Sect no: 0 St dir cod: Not Reported St no: LANGDON FARM RD St name: St type co: Not Reported Sec add: Sec add no: City: CINCINNATI State code: OH 45237 Zip: MW-1 Well loc d: Zone code: Not Reported 1414895.39 Horiz x: 436726.97 Horiz y: Horiz datu: NAD83 0 Horiz acc: Horiz acc1: 0 Horiz ac 1: Not Reported Vert loc: 614 Vert acc: 0 Not Reported Vert acc u: 39.182652 Latitude: Longitude: -84.453194 Source of: **GEOCODE** Flowing we: Ν Test rate: 0 Draw down: 0 0 Draw down: S water le: 0 S water me: Т S water 1: 25-JAN-11 Cas ht: 0 10 Screen len: Total dept: 22 Date of co: 25-JAN-11 Located in: Not Reported Ν Assoc rpt: Depth to b: 0 Drill year: Not Reported Comments: Not Reported Well seal: 30-DEC-99 Date added: Added by: Not Reported 30-DEC-99 Changed by: Date chang: Not Reported

 Screen slo:
 .01

 Screened i:
 12

 Screened 1:
 22

 Sustained :
 0

Attatch st: Not Reported

Screen dia: 2

Screen typ: MACHINE SLOTTED Screen mat:

Pump type: Not Reported

Pump capac: 0 Pump set a: 0

Pitless ty: Not Reported

Elev sourc: Not Reported

Water leve: 0

Well drill: Not Reported

Site id: OHDM1000005004

A12
NE
OH WELLS
OHDM10000005012
1/8 - 1/4 Mile

Pump inst:

Subcon odh:

PVC

Not Reported

Not Reported

Higher

Well log n: 2031645

Well type : U version: Not Reported

End user i: 4225

Cnty code: 61 Twp code: 665

Orig owner: Not Reported Orig own 1: TERRACON

Drill type:ATest type :BWell use c:MAquifer ty:CLS

Loc map ye: Not Reported Loc area: Not Reported

Loc no: 0

Sub name:Not ReportedSub map ye:Not ReportedSub no:Not ReportedPermit no:Not ReportedSec owner:Not ReportedLot no:Not Reported

Sect no: 0

St dir cod: Not Reported

St no: 2150

St name: LANGDON FARM St type co: RD

Sec add: Not Reported

Sec add no: 0

City: CINCINNATI State code: OH

Zip: 45237 Well loc d: MW-3

 Well loc d:
 MW-3

 Zone code:
 Not Reported

 Horiz x:
 1414895.39

 Horiz y:
 436726.97

 Horiz datu:
 NAD83

 Horiz acc :
 0

 Horiz acc1:
 0

Horiz ac 1: Not Reported

Vert loc: Not Rep

Vert acc:

Vert acc u: Not Reported Latitude: 39.182652 Longitude: -84.453194

0

Source of : GEOCODE Flowing we: N

Test rate: 0
Draw down: 0
Draw down: 0
S water le: 0

S water me: T S water 1: 25-JAN-11

Cas ht: 0

Screen len: 10
Total dept: 21.6
Date of co: 25-JAN-

Date of co: 25-JAN-11 Located in: Not Reported

Assoc rpt: N
Depth to b: 0

Drill year: Not Reported Comments: Not Reported

Well seal: 0

Date added: 30-DEC-99 Added by: Not Reported Date chang: 30-DEC-99 Changed by: Not Reported

 Screen slo:
 .01

 Screened i:
 11.6

 Screened 1:
 21.6

 Sustained :
 0

Attatch st: Not Reported

Screen dia: 2

Screen typ: MACHINE SLOTTED Screen mat: PVC

Pump type: Not Reported

Pump capac: 0
Pump set a: 0

Pitless ty: Not Reported Pump inst: Not Reported

Elev sourc: Not Reported

Water leve: 0

Well drill: Not Reported Subcon odh: Not Reported

Site id: OHDM1000005012

A13 NE OH WELLS OHD700000417174

NE 1/8 - 1/4 Mile Higher

Well log n: 2031643
Well type: WATER WELL U version: Not Reported

End user i: WATER WELL U Version: Not Reported

Cnty code: 61 Twp code: 665 Orig owner: **TERRACON** Not Reported Orig own 1: Drill type: DP Test type: В Well use c: **MONITOR** Aquifer ty: SAND

Loc map ye:Not ReportedLoc area:Not ReportedLoc no:0Sub name:Not ReportedSub map ye:Not Reported

Sub name: Not Reported Sub map ye: Not Reported Sub no: Not Reported Permit no: Not Reported Sec owner: Not Reported Lot no: Not Reported Sect no: 0

St dir cod: Not Reported

St no: 2150

St name: LANGDON FARM St type co: RD

Sec add: Not Reported

Sec add no: 0

City: CINCINNATI State code: OH

Zip: 45237 Well Loc: MW-1

Zone code: Not Reported Horiz x: 1414895.39 Horiz y: 436726.97 Horiz datu: NAD83 Horiz acc: 0

Horiz acc1: 0

Horiz ac 1: Not Reported

Vert loc: 614 Vert acc: 0

Vert acc u: Not Reported Latitude: 39.182652 Longitude: -84.453194 Source of: GEOCODE

Source of : GEOCODE Flowing we: N

 Test rate:
 0

 Draw down:
 0

 Draw down:
 0

 S water le:
 0

 S water me:
 T

S water me: T S water 1: 20110125

 Cas ht:
 0

 Screen len:
 10

 Total dept:
 22

 Date of co:
 2011()

Date of co: 20110125 Located in: Not Reported

Assoc rpt: N Depth to b: 0

Drill year: Not Reported

Well seal: 0

Date added: 18991230 Added by: Not Reported Date chang: 18991230 Changed by: Not Reported

 Screen slo:
 .01

 Screened i:
 12

 Screened 1:
 22

 Sustained :
 0

Attatch st: Not Reported

Screen dia: 2

Screen typ: MACHINE SLOTTED Screen mat: PVC

Pump type: Not Reported

Pump capac: 0 Pump set a: 0

Pitless ty: Not Reported Pump inst: Not Reported

Elev sourc: Not Reported

Water leve: 0

Well drill: Not Reported Subcon odh: Not Reported

Site id: OHD700000417174

A14 NE OH WELLS OHDM1000005019

1/8 - 1/4 Mile Higher

 Well log n:
 2031646

 Well type:
 W
 U version:
 Not Reported

End user i: 4225 Cnty code: 61 Twp code: 665

Orig owner: Not Reported Orig own 1: TERRACON

Drill type: A Test type: B
Well use c: M Aquifer ty: SIS

Loc map ye: Not Reported Loc area: Not Reported Loc no:

Sub name:Not ReportedSub map ye:Not ReportedSub no:Not ReportedPermit no:Not ReportedSec owner:Not ReportedLot no:Not Reported

Sect no: 0

St dir cod: Not Reported

St no: 2150

St name: LANGDON FARM St type co: RD

Sec add: Not Reported

Sec add no: 0

City: CINCINNATI State code: OH

Zip: 45237

 Well loc d:
 MW-4

 Zone code:
 Not Reported

 Horiz x:
 1414895.39

 Horiz y:
 436726.97

 Horiz datu:
 NAD83

 Horiz acc :
 0

 Horiz acc1:
 0

Horiz ac 1: Not Reported

Vert loc: 614

Vert acc: 0

Vert acc u: Not Reported Latitude: 39.182652 Longitude: -84.453194

Source of : GEOCODE Flowing we: N

 Test rate:
 0

 Draw down:
 0

 Draw down:
 0

 S water le:
 0

S water me: T S water 1: 26-JAN-11

 Cas ht:
 0

 Screen len:
 10

 Total dept:
 18.1

 Date of co:
 26-JAN

Date of co: 26-JAN-11 Located in: Not Reported

Assoc rpt: N
Depth to b: 0

Drill year: Not Reported Comments: Not Reported

Well seal: 0

Date added: 30-DEC-99 Added by: Not Reported Date chang: 30-DEC-99 Changed by: Not Reported

 Screen slo:
 .01

 Screened i:
 8.1

 Screened 1:
 18.1

 Sustained :
 0

Attatch st: Not Reported

Screen dia: 2

Screen typ: MACHINE SLOTTED Screen mat: PVC

Pump type: Not Reported

Pump capac: 0

Pump set a: 0

Pitless ty: Not Reported Pump inst: Not Reported

Elev sourc: Not Reported

Water leve: 0

Well drill: Not Reported Subcon odh: Not Reported

Site id: OHDM1000005019

A15 NE OH WELLS OHD700000417175

1/8 - 1/4 Mile Higher

Well log n: 2031644
Well type: WATER WELL U version: Not Reported

End user i: 4225

Cnty code: 61 Twp code: 665

Orig owner: Not Reported Orig own 1: TERRACON

Drill type: AUGER Test type: B

Well use c: MONITOR Aquifer ty: SILT and CLAY Loc map ye: Not Reported Loc area: Not Reported

Loc no: 0

Sub name: Not Reported Sub map ye: Not Reported

Sub no: Not Reported Permit no: Not Reported Sec owner: Not Reported Lot no: Not Reported

Sect no: 0

St dir cod: Not Reported

St no: 2150

St name: LANGDON FARM St type co: RD

Sec add: Not Reported

Sec add no: 0

City: CINCINNATI State code: OH

Zip: 45237 Well Loc: MW-2

Zone code: Not Reported Horiz x: 1414895.39 Horiz y: 436726.97 Horiz datu: NAD83 Horiz acc: 0

Horiz ac 1: Not Reported

Vert loc: 614 Vert acc: 0

Horiz acc1:

Vert acc u: Not Reported Latitude: 39.182652 Longitude: -84.453194

Source of : GEOCODE Flowing we: N

 Test rate:
 0

 Draw down:
 0

 Draw down:
 0

 S water le:
 0

 S water me:
 T

S water me: T S water 1: 20110125

 Cas ht:
 0

 Screen len:
 10

 Total dept:
 21.1

Date of co: 20110125 Located in: Not Reported

Assoc rpt: N
Depth to b: 0

Drill year: Not Reported

Well seal: 0

Date added: 18991230 Added by: Not Reported Date chang: 18991230 Changed by: Not Reported

 Screen slo:
 .01

 Screened i:
 10.1

 Screened 1:
 21.1

 Sustained :
 0

Attatch st: Not Reported

Screen dia: 2

Screen typ: MACHINE SLOTTED Screen mat: PVC

Pump type: Not Reported

Pump capac: 0
Pump set a: 0

Pitless ty: Not Reported Pump inst: Not Reported

Elev sourc: Not Reported

Water leve: 0

Well drill: Not Reported Subcon odh: Not Reported

Site id: OHD700000417175

Map ID Direction Distance

Elevation Database EDR ID Number A16 NE **OH WELLS** OHD700000426289 1/8 - 1/4 Mile Higher Well log n: 2031646 WATER WELL Well type: U version: Not Reported End user i: 4225 Cnty code: 665 61 Twp code: Orig owner: Not Reported Orig own 1: **TERRACON** Drill type: **AUGER** Test type: Well use c: **MONITOR** Aquifer ty: SILT and SAND Not Reported Loc area: Not Reported Loc map ye: Loc no: 0 Sub name: Not Reported Sub map ye: Not Reported Not Reported Permit no: Not Reported Sub no: Not Reported Not Reported Sec owner: Lot no: Sect no: 0 St dir cod: Not Reported St no: LANGDON FARM RD St name: St type co: Not Reported Sec add: Sec add no: City: CINCINNATI State code: OH Zip: 45237 Well Loc: MW-4 Zone code: Not Reported 1414895.39 Horiz x: 436726.97 Horiz y: Horiz datu: NAD83 0 Horiz acc: Horiz acc1: 0 Horiz ac 1: Not Reported Vert loc: 614 Vert acc: 0 Not Reported Vert acc u: 39.182652 Latitude: Longitude: -84.453194 Source of: **GEOCODE** Flowing we: Ν Test rate: 0 Draw down: 0 0 Draw down: S water le: 0 S water me: Т S water 1: 20110126 Cas ht: 0 Screen len: 10 Total dept: 18.1 Date of co: 20110126 Located in: Not Reported Assoc rpt: Ν Depth to b: 0 Drill year: Not Reported Well seal: 0 Date added: 18991230 Added by: Not Reported Date chang: 18991230 Changed by: Not Reported

PVC

Not Reported

OH WELLS

OHD700000417176

Screen slo: .01 Screened i: 8.1 Screened 1: 18.1 Sustained: 0

Attatch st: Not Reported

Screen dia:

Screen typ: MACHINE SLOTTED Screen mat:

Pump type: Not Reported

Pump capac:

0 Pump set a:

Pitless ty: Not Reported

Elev sourc: Not Reported

Water leve:

Well drill: Not Reported Subcon odh: Not Reported

OHD700000426289 Site id:

Pump inst:

A17 NE 1/8 - 1/4 Mile Higher

> Well log n: 2031645

Well type: WATER WELL U version: Not Reported

End user i: 4225

Cnty code: 61 Twp code: 665

TERRACON Orig owner: Not Reported Orig own 1:

Drill type: AUGER Test type:

Well use c: **MONITOR** Aquifer ty: **CLAY and SAND**

Not Reported Not Reported Loc map ye: Loc area:

Loc no:

Sub name: Not Reported Sub map ye: Not Reported Not Reported Not Reported Sub no: Permit no: Sec owner: Not Reported Not Reported Lot no:

Sect no: 0

St dir cod: Not Reported

St no: 2150

LANGDON FARM RD St name: St type co:

Sec add: Not Reported

Sec add no:

City: CINCINNATI State code: OH

Zip: 45237 Well Loc: MW-3

Zone code: Not Reported Horiz x: 1414895.39 Horiz y: 436726.97 Horiz datu: NAD83 Horiz acc: 0 Horiz acc1: 0

Horiz ac 1: Not Reported

Vert loc: 614 Vert acc: 0

Vert acc u: Not Reported 39.182652 Latitude: Longitude: -84.453194

GEOCODE Source of: Flowing we: Ν

Test rate: 0 Draw down: 0 Draw down: 0 0 S water le:

Т 20110125 S water me: S water 1:

Cas ht: 0

Screen len: 10 Total dept: 21.6

Date of co: 20110125 Located in: Not Reported

Assoc rpt : N
Depth to b: 0

Drill year: Not Reported

Well seal: 0

Date added: 18991230 Added by: Not Reported Date chang: 18991230 Changed by: Not Reported

 Screen slo:
 .01

 Screened i:
 11.6

 Screened 1:
 21.6

 Sustained :
 0

Attatch st: Not Reported

2

Screen dia:

Screen typ: MACHINE SLOTTED Screen mat: PVC

Pump type: Not Reported

Pump capac: 0 Pump set a: 0

Pitless ty: Not Reported Pump inst: Not Reported

Elev sourc: Not Reported

Water leve:

Well drill: Not Reported Subcon odh: Not Reported

Site id: OHD700000417176

A18
NE OH WELLS OHDM1000005018

NE 1/8 - 1/4 Mile Higher

 Well log n:
 2031646

 Well type:
 W
 U version:
 Not Reported

End user i: 4225

 Cnty code:
 61
 Twp code:
 665

 Orig owner:
 Not Reported
 Orig own 1:
 TERRACON

 Drill type:
 A
 Test type :
 B

Well use c: M Aquifer ty: SIS

Loc map ye: Not Reported Loc area: Not Reported Loc no:

Sub name:Not ReportedSub map ye:Not ReportedSub no:Not ReportedPermit no:Not ReportedSec owner:Not ReportedLot no:Not Reported

Sect no: 0
St dir cod: Not Reported

St no: 2150

St name: LANGDON FARM St type co: RD

Sec add: Not Reported

Sec add no: 0

City: CINCINNATI State code: OH

 Zip:
 45237

 Well loc d:
 MW-4

 Zone code:
 Not Reported

 Horiz x:
 1414895.39

 Horiz y:
 436726.97

 Horiz datu:
 NAD83

 Horiz acc:
 0

Horiz acc1: 0

Horiz ac 1: Not Reported

Vert loc: 614 Vert acc: 0

Vert acc u: Not Reported Latitude: 39.182652 Longitude: -84.453194

Source of : GEOCODE Flowing we: N

Test rate: 0
Draw down: 0
Draw down: 0
S water le: 0
S water me: T

S water me: T S water 1: 26-JAN-11

 Cas ht:
 0

 Screen len:
 10

 Total dept:
 18.1

Date of co: 26-JAN-11 Located in: Not Reported

Assoc rpt: N
Depth to b: 0

Drill year: Not Reported Comments: Not Reported

Well seal: 0

Date added: 30-DEC-99 Added by: Not Reported Date chang: 30-DEC-99 Changed by: Not Reported

 Screen slo:
 .01

 Screened i:
 8.1

 Screened 1:
 18.1

 Sustained :
 0

Attatch st: Not Reported

Screen dia: 2

Screen typ: MACHINE SLOTTED Screen mat: PVC

Pump type: Not Reported

Pump capac: 0
Pump set a: 0

Pitless ty: Not Reported Pump inst: Not Reported

Elev sourc: Not Reported

Water leve: 0

Well drill: Not Reported Subcon odh: Not Reported

Site id: OHDM1000005018

A19 NE OH WELLS OHDM1000005014

1/8 - 1/4 Mile Higher

 Well log n:
 2031645

 Well type:
 W
 U version:
 Not Reported

End user i: 4225 Cnty code: 61 Twp code: 665

Orig owner: Not Reported Orig own 1: TERRACON Drill type: A Test type: B

Well use c: M Aquifer ty: CLS
Loc map ye: Not Reported Loc area: Not Reported

Loc map ye. Not Reported

Loc no: 0

Sub name:Not ReportedSub map ye:Not ReportedSub no:Not ReportedPermit no:Not ReportedSec owner:Not ReportedLot no:Not Reported

Sect no: 0

St dir cod: Not Reported

St no: 2150

St name: LANGDON FARM St type co: RD

Sec add: Not Reported

Sec add no: 0

City: CINCINNATI State code: OH

Zip: 45237

Well loc d: MW-3

Zone code: Not Reported

Horiz x: 1414895.39

Horiz y: 436726.97

Horiz datu: NAD83

Horiz acc: 0

Horiz acc1: 0

Horiz ac 1: Not Reported

Vert loc: 614 Vert acc: 0

Vert acc u: Not Reported Latitude: 39.182652 Longitude: -84.453194

Source of : GEOCODE Flowing we: N

Test rate: 0
Draw down: 0
Draw down: 0
S water le: 0

S water me: T S water 1: 25-JAN-11

 Cas ht:
 0

 Screen len:
 10

 Total dept:
 21.6

 Date of co:
 25-JAN-11

Date of co: 25-JAN-11 Located in: Not Reported
Assoc rpt: N

Assoc rpt: N
Depth to b: 0
Drill year: Net B

Drill year: Not Reported Comments: Not Reported

Well seal: 0

Date added: 30-DEC-99 Added by: Not Reported Date chang: 30-DEC-99 Changed by: Not Reported

 Screen slo:
 .01

 Screened i:
 11.6

 Screened 1:
 21.6

 Sustained :
 0

Attatch st: Not Reported

Screen dia: Not Reported

Screen typ: MACHINE SLOTTED Screen mat:

Pump type: Not Reported

Pump capac: 0

Pump set a: 0

Pitless ty: Not Reported Pump inst: Not Reported

Elev sourc: Not Reported

Water leve: 0

Well drill: Not Reported Subcon odh: Not Reported

Site id: OHDM10000005014

A20
NE
OH WELLS
OHDM10000005013
1/8 - 1/4 Mile

Higher

Well log n: 2031645

Well type: U version: Not Reported

End user i: 4225

Cnty code: 61 Twp code: 665

Orig owner: Not Reported Orig own 1: TERRACON

Drill type: A Test type: B
Well use c: M Aquifer ty: CLS

Loc map ye: Not Reported Loc area: Not Reported

Loc no: 0

Sub name: Not Reported Sub map ye: Not Reported

PVC

Sub no: Not Reported Permit no: Not Reported Sec owner: Not Reported Lot no: Not Reported

Sect no: 0

St dir cod: Not Reported

St no: 2150

St name: LANGDON FARM St type co: RD

Sec add: Not Reported

Sec add no: 0

City: CINCINNATI State code: OH

 Zip:
 45237

 Well loc d:
 MW-3

 Zone code:
 Not Reported

 Horiz x:
 1414895.39

 Horiz y:
 436726.97

 Horiz datu:
 NAD83

 Horiz acc:
 0

 Horiz acc1:
 0

Horiz ac 1: Not Reported

Vert loc: 614 Vert acc: 0

Vert acc u: Not Reported Latitude: 39.182652 Longitude: -84.453194

Source of : GEOCODE Flowing we: N

 Test rate:
 0

 Draw down:
 0

 Draw down:
 0

 S water le:
 0

 S water me:
 T

S water me: T S water 1: 25-JAN-11

 Cas ht:
 0

 Screen len:
 10

 Total dept:
 21.6

Date of co: 25-JAN-11 Located in: Not Reported

Assoc rpt: N
Depth to b: 0

Drill year: Not Reported Comments: Not Reported

Well seal: 0

Date added: 30-DEC-99 Added by: Not Reported Date chang: 30-DEC-99 Changed by: Not Reported

 Screen slo:
 .01

 Screened i:
 11.6

 Screened 1:
 21.6

 Sustained :
 0

Attatch st: Not Reported

Screen dia: 2

Screen typ: MACHINE SLOTTED Screen mat: PVC

Pump type: Not Reported

Pump capac: 0 Pump set a: 0

Pitless ty: Not Reported Pump inst: Not Reported

Elev sourc: Not Reported

Water leve: 0

Well drill: Not Reported Subcon odh: Not Reported

Site id: OHDM1000005013

Map ID Direction Distance

Elevation Database EDR ID Number A21 NE **OH WELLS** OHDM10000005015 1/8 - 1/4 Mile Higher Well log n: 2031645 Well type: W U version: Not Reported End user i: 4225 Cnty code: 665 61 Twp code: Orig owner: Not Reported Orig own 1: **TERRACON** Drill type: Test type: CLS Well use c: M Aquifer ty: Not Reported Loc area: Not Reported Loc map ye: Loc no: 0 Sub name: Not Reported Sub map ye: Not Reported Not Reported Permit no: Not Reported Sub no: Not Reported Not Reported Sec owner: Lot no: Sect no: 0 St dir cod: Not Reported St no: LANGDON FARM RD St name: St type co: Not Reported Sec add: Sec add no: City: CINCINNATI State code: OH 45237 Zip: MW-3 Well loc d: Zone code: Not Reported 1414895.39 Horiz x: 436726.97 Horiz y: Horiz datu: NAD83 0 Horiz acc: Horiz acc1: 0 Horiz ac 1: Not Reported Vert loc: 614 Vert acc: 0 Not Reported Vert acc u: 39.182652 Latitude: Longitude: -84.453194 Source of: **GEOCODE** Flowing we: Ν Test rate: 0 Draw down: 0 0 Draw down: S water le: 0 S water me: Т S water 1: 25-JAN-11 Cas ht: 0 10 Screen len: Total dept: 21.6 Date of co: 25-JAN-11 Located in: Not Reported Ν Assoc rpt: Depth to b: 0 Drill year: Not Reported Comments: Not Reported Well seal: 30-DEC-99 Date added: Added by: Not Reported 30-DEC-99 Changed by: Date chang: Not Reported

 Screen slo:
 .01

 Screened i:
 11.6

 Screened 1:
 21.6

 Sustained :
 0

Attatch st: Not Reported

Screen dia: 2

Screen typ: MACHINE SLOTTED Screen mat:

Pump type: Not Reported

Pump capac: 0

Pump set a: 0

Pitless ty: Not Reported

Elev sourc: Not Reported

Water leve: 0

Well drill: Not Reported Subcon odh:

Site id: OHDM1000005015

...

Pump inst:

PVC

Not Reported

Not Reported

OH WELLS

OHDM1000005017

A22 NE 1/8 - 1/4 Mile Higher

Well log n: 2031646

Well type: W U version: Not Reported

End user i: 4225

Cnty code: 61 Twp code: 665

Orig owner: Not Reported Orig own 1: TERRACON

Drill type:ATest type:BWell use c:MAquifer ty:SIS

Loc map ye: Not Reported Loc area: Not Reported

Loc no: 0

Sub name:Not ReportedSub map ye:Not ReportedSub no:Not ReportedPermit no:Not ReportedSec owner:Not ReportedLot no:Not Reported

Sect no: 0

St dir cod: Not Reported

St no: 2150

St name: LANGDON FARM St type co: RD

Sec add: Not Reported

Sec add no: 0

City: CINCINNATI State code: OH

Zip: 45237 Well loc d: MW-4

 Zone code:
 Not Reported

 Horiz x:
 1414895.39

 Horiz y:
 436726.97

 Horiz datu:
 NAD83

 Horiz acc :
 0

 Horiz acc1:
 0

Horiz ac 1: Not Reported

Vert loc: 614 Vert acc: 0

Vert acc u: Not Reported Latitude: 39.182652 Longitude: -84.453194

Source of : GEOCODE Flowing we: N

Test rate: 0
Draw down: 0
Draw down: 0
S water le: 0

S water me: T S water 1: 26-JAN-11

Cas ht: 0

Screen len: 10
Total dept: 18.1
Date of co: 26-IAN-

Date of co: 26-JAN-11 Located in: Not Reported

Assoc rpt : N
Depth to b: 0

Drill year: Not Reported Comments: Not Reported

Well seal: 0

Date added: 30-DEC-99 Added by: Not Reported Date chang: Changed by: Not Reported

 Screen slo:
 .01

 Screened i:
 8.1

 Screened 1:
 18.1

 Sustained :
 0

Attatch st: Not Reported

Screen dia: 2

Screen typ: MACHINE SLOTTED Screen mat: PVC

Pump type: Not Reported

Pump capac: 0
Pump set a: 0

Pitless ty: Not Reported Pump inst: Not Reported

Elev sourc: Not Reported

Water leve: 0

Well drill: Not Reported Subcon odh: Not Reported

Site id: OHDM10000005017

A23
NE OH WELLS OHDM1000005016

NE 1/8 - 1/4 Mile Higher

 Well log n:
 2031645

 Well type:
 W
 U version:
 Not Reported

End user i: VV O Version: Not Reported

Cnty code:61Twp code:665Orig owner:Not ReportedOrig own 1:TERRACONDrill type:ATest type :B

Well use c: M Aquifer ty: CLS
Loc map ye: Not Reported Loc area: Not Reported

 Loc no:
 0

 Sub name:
 Not Reported
 Sub map ye:
 Not Reported

 Sub no:
 Not Reported
 Permit no:
 Not Reported

 Sec owner:
 Not Reported
 Lot no:
 Not Reported

Sect no: 0

St dir cod: Not Reported

St no: 2150

St name: LANGDON FARM St type co: RD

Sec add: Not Reported

Sec add no: 0

City: CINCINNATI State code: OH

 Zip:
 45237

 Well loc d:
 MW-3

 Zone code:
 Not Reported

 Horiz x:
 1414895.39

 Horiz y:
 436726.97

 Horiz datu:
 NAD83

 Horiz acc:
 0

Horiz acc1: 0

Horiz ac 1: Not Reported

Vert loc: 614 Vert acc: 0

Vert acc u: Not Reported Latitude: 39.182652 Longitude: -84.453194

Source of : GEOCODE Flowing we: N

Test rate: 0
Draw down: 0
Draw down: 0
S water le: 0
S water me: T

S water me: T S water 1: 25-JAN-11

 Cas ht:
 0

 Screen len:
 10

 Total dept:
 21.6

Date of co: 25-JAN-11 Located in: Not Reported

Assoc rpt: N Depth to b: 0

Drill year: Not Reported Comments: Not Reported

Well seal: 0

Date added: 30-DEC-99 Added by: Not Reported Date chang: 30-DEC-99 Changed by: Not Reported

 Screen slo:
 .01

 Screened i:
 11.6

 Screened 1:
 21.6

 Sustained :
 0

Attatch st: Not Reported

Screen dia: 2

Screen typ: MACHINE SLOTTED Screen mat: PVC

Pump type: Not Reported

Pump capac: 0
Pump set a: 0

Pitless ty: Not Reported Pump inst: Not Reported

Elev sourc: Not Reported

Water leve: 0

Well drill: Not Reported Subcon odh: Not Reported

Site id: OHDM1000005016

B24 NNW OH WELLS OHD70000093050

1/8 - 1/4 Mile Lower

Well log n: 881702
Well type: WATER WELL U version: !

End user i: 1407 Cnty code: 61 Twp code: 583

Orig owner: Not Reported Orig own 1: SEYMOUR LAND CORP

Drill type: AUGER Test type: Not Reported Well use c: MONITOR Aquifer ty: Not Reported Loc map ye: Not Reported Loc area: Not Reported

Loc no: 0

Sub name: Not Reported Sub map ye: Not Reported Sub no: Not Reported Permit no: Not Reported Sec owner: Not Reported Lot no: Not Reported

Sect no: 0

St dir cod: Not Reported

St no: 2098

St name: SEYMOUR St type co: AVE

Sec add: Not Reported

Sec add no: 0

City: CINCINNATI State code: OH

Zip: Not Reported

Flowing we:

Not Reported

Not Reported

OH WELLS

OHD700000093051

Zone code: Not Reported Horiz x: 1413956.2 Horiz y: 436954.96 Horiz datu: Not Reported

Horiz acc: 0 Horiz acc1: 0

Horiz ac 1: Not Reported

Vert loc: 613

Vert acc: 0

Vert acc u: Not Reported Latitude: 39.18322 Longitude: -84.45652 Source of: Not Reported

Source of: Not Report Test rate: 0

Draw down: 0
Draw down: 0
S water le: 0

S water me: Not Reported S water 1: 18991230

 Cas ht:
 0

 Screen len:
 5

 Total dept:
 13

Date of co: 19990202 Located in: Not Reported

Assoc rpt : Not Reported

Depth to b: 0

Drill year: Not Reported

Well seal: 0

Date added:19991207Added by:CUTLERDate chang:19991207Changed by:CUTLER

Screen slo: 0
Screened i: 0
Screened 1: 0
Sustained : 0

Attatch st: Not Reported

Screen dia: 0

Screen typ: Not Reported Screen mat: Not Reported

Pump type: Not Reported

Pump capac: 0 Pump set a: 0

Pitless ty: Not Reported

Elev sourc: Not Reported

Water leve: 0

Well drill: Not Reported Subcon odh: Not Reported

Site id: OHD70000093050

B25

Pump inst:

NNW 1/8 - 1/4 Mile Lower

 Well log n:
 881701

 Well type:
 WATER WELL
 U version:
 !

End user i: 1407

Cnty code: 583

Orig owner: Not Reported Orig own 1: SEYMOUR LAND CORP

 Drill type:
 AUGER
 Test type :
 Not Reported

 Well use c:
 MONITOR
 Aquifer ty:
 Not Reported

 Loc map ye:
 Not Reported
 Loc area:
 Not Reported

Loc no: 0

Sub name: Not Reported Sub map ye: Not Reported

St type co:

State code:

S water 1:

Located in:

Pump inst:

AVE

ОН

18991230

Not Reported

Not Reported

Sub no: Not Reported Permit no: Not Reported Sec owner: Not Reported Lot no: Not Reported

Sect no: 0

St dir cod: Not Reported St no: 2098 St name: SEYMOUR

Sec add: Not Reported

Sec add no: 0

City: CINCINNATI

Zip: Not Reported
Zone code: Not Reported
Horiz x: 1413956.2
Horiz y: 436954.96
Horiz datu: Not Reported

Horiz acc: 0

Horiz acc1: 0

Horiz ac 1: Not Reported

Vert loc: 613 Vert acc: 0

Vert acc u: Not Reported Latitude: 39.18322 Longitude: -84.45652

Source of: Not Reported Flowing we: Not Reported

Test rate: 0
Draw down: 0
Draw down: 0
S water le: 0

S water me: Not Reported

Cas ht: 0
Screen len: 5
Total dept: 15

Date of co: 19990202

Assoc rpt: Not Reported

Depth to b: 0

Drill year: Not Reported

Well seal: 0

Date added: 19991207 Added by: CUTLER Date chang: 19991207 Changed by: CUTLER

Screen slo: 0
Screened i: 0
Screened 1: 0
Sustained : 0

Attatch st: Not Reported

Screen dia: 0

Screen typ: Not Reported Screen mat: Not Reported

Pump type: Not Reported

Pump capac: 0 Pump set a: 0

Pitless ty: Not Reported

Elev sourc: Not Reported

Water leve: 0

Well drill: Not Reported Subcon odh: Not Reported

Site id: OHD70000093051

B26 NNW 1/8 - 1/4 Mile Lower

OH WELLS OHD70000093049

Well log n: 881693
Well type: WATER WELL U version: !

End user i: 1407

Cnty code: 61 Twp code: 583
Orig owner: Orig own 1: SEYMOUR LAND CORP

 Drill type:
 AUGER
 Test type :
 Not Reported

 Well use c:
 MONITOR
 Aquifer ty:
 LIMESTONE

 Loc map ye:
 Not Reported
 Loc area:
 Not Reported

Loc no: 0

Sub name:Not ReportedSub map ye:Not ReportedSub no:Not ReportedPermit no:Not ReportedSec owner:Not ReportedLot no:Not Reported

Sect no: 0

St dir cod: Not Reported St no: 2098

St name: SEYMOUR St type co: AVE

Sec add: Not Reported

Sec add no: 0

City: CINCINNATI State code: OH Zip: Not Reported

Zone code: Not Reported Horiz x: 1413956.2 Horiz y: 436954.96 Horiz datu: Not Reported

Horiz acc: 0 Horiz acc1: 0

Horiz ac 1: Not Reported

Vert loc: 613

Vert acc: 0
Vert acc u: Not Reported
Latitude: 39.18322

Longitude: -84.45652

Source of: Not Reported Flowing we: Not Reported

Test rate: 0
Draw down: 0
Draw down: 0
S water le: 0

S water me: Not Reported S water 1: 18991230

Cas ht: 0

Screen len: 10 Total dept: 17 Date of co: 1999

Date of co: 19990202 Located in: Not Reported

Assoc rpt : Not Reported

Depth to b: 0

Drill year: Not Reported

Well seal: 0

Date added: 19991207 Added by: CUTLER Date chang: 19991207 Changed by: CUTLER

Screen slo: 0
Screened i: 0
Screened 1: 0
Sustained : 0

Attatch st: Not Reported

Screen dia: 0

Screen typ: Not Reported Screen mat: Not Reported

Pump type: Not Reported

Pump capac: 0 Pump set a: 0

Pitless ty: Not Reported Pump inst: Not Reported

Elev sourc: Not Reported

Water leve:

Well drill: Not Reported Subcon odh: Not Reported

OHD700000093049 Site id:

OH WELLS OHDM1000005037

U version:

Not Reported

NNW 1/8 - 1/4 Mile Lower

Well log n: 2034648

Well type: W End user i: 4225

Cnty code: 61

Twp code: 665 Orig owner: Not Reported Orig own 1: **TERRACON**

Drill type: В Α Test type: SND Well use c: Μ Aquifer ty:

Loc map ye: Not Reported Loc area: Not Reported

Loc no:

Sub name: Not Reported Sub map ye: Not Reported Sub no: Not Reported Permit no: Not Reported Sec owner: Not Reported Lot no: Not Reported

Sect no: 0

St dir cod: Not Reported

St no: 2510

LANGDON FARM RD St name: St type co:

Sec add: Not Reported

Sec add no:

City: **CINCINNATI** State code: OH

Zip: 45212 MW-5 Well loc d: Zone code: Not Reported Horiz x: 1414115.14 Horiz y: 437093.59 NAD83 Horiz datu: Horiz acc: 0

Horiz acc1: 0 Horiz ac 1: Not Reported

Vert loc: 611

Vert acc: 0

Not Reported Vert acc u: 39.183611 Latitude: Longitude: -84.455972

Source of: **GEOCODE** Flowing we: Ν

Test rate: 0 0 Draw down: Draw down: 0 S water le: 0

Т 08-AUG-11 S water me: S water 1:

Cas ht: 0 Screen len: 10 Total dept: 21

Date of co: 08-AUG-11 Located in: Not Reported

Assoc rpt: Ν Depth to b:

Drill year: Not Reported Comments: Not Reported

Well seal: 0

30-DEC-99 Date added: Added by: Not Reported Date chang: 30-DEC-99 Changed by: Not Reported

 Screen slo:
 .01

 Screened i:
 11

 Screened 1:
 21

 Sustained :
 0

Attatch st: Not Reported

Screen dia: 2

Screen typ: MACHINE SLOTTED Screen mat: PVC

Pump type: Not Reported

Pump capac: 0

Pump set a: 0

Pitless ty: Not Reported Pump inst :

Elev sourc: Not Reported

Water leve: 0

Well drill: Not Reported Subcon odh: Not Reported

Site id: OHDM1000005037

B28
NNW
OH WELLS OHDM1000005038
1/8 - 1/4 Mile

Lower

Well log n: 2034648

Well type : U version: Not Reported

End user i: 4225

Cnty code: 61 Twp code: 665

Orig owner: Not Reported Orig own 1: TERRACON

Drill type: A Test type: B
Well use c: M Aquifer ty: SND

Loc map ye: Not Reported Loc area: Not Reported

Loc no: 0

Sub name:Not ReportedSub map ye:Not ReportedSub no:Not ReportedPermit no:Not ReportedSec owner:Not ReportedLot no:Not Reported

Sect no: 0

St dir cod: Not Reported

St no: 2510

St name: LANGDON FARM St type co: RD

Sec add: Not Reported

Sec add no: 0

City: CINCINNATI State code: OH

Zip: 45212 Well loc d: MW-5

Zone code: Not Reported Horiz x: 1414115.14 Horiz y: 437093.59 Horiz datu: NAD83 Horiz acc: 0 Horiz acc1: 0

Horiz ac 1: Not Reported

Vert loc: 611 Vert acc: 0

Vert acc u: Not Reported Latitude: 39.183611 Longitude: -84.455972

Source of : GEOCODE Flowing we: N

Test rate: 0
Draw down: 0
Draw down: 0
S water le: 0

S water me: T S water 1: 08-AUG-11

Cas ht: 0

Not Reported

Screen len: 10 Total dept: 21

08-AUG-11 Date of co: Located in: Not Reported

Assoc rpt: Ν Depth to b: 0

Drill year: Not Reported Comments: Not Reported

Well seal:

30-DEC-99 Date added: Added by: Not Reported 30-DEC-99 Changed by: Not Reported Date chang:

Screen slo: .01 Screened i: 11 Screened 1: 21 Sustained: 0

Attatch st: Not Reported

Screen dia: 2

MACHINE SLOTTED Screen typ: Screen mat: PVC

Not Reported Pump type:

Pump capac: Pump set a: 0

Pitless ty: Not Reported Pump inst: Not Reported

Elev sourc: Not Reported

Water leve:

Well drill: Subcon odh: Not Reported Not Reported

Site id: OHDM1000005038

B29 NNW **OH WELLS** OHDM1000005035

1/8 - 1/4 Mile Lower

> Well log n: 2034648

> Well type: W U version: Not Reported End user i: 4225

> Cnty code: 61 Twp code: 665 Orig owner: **TERRACON** Not Reported Orig own 1: Drill type: Α Test type: В

Well use c: Aquifer ty: SND М Loc map ye: Not Reported Loc area:

Not Reported Loc no:

Sub name: Not Reported Sub map ye: Not Reported Sub no: Not Reported Not Reported Permit no: Sec owner: Not Reported Lot no: Not Reported

Sect no: St dir cod: Not Reported

St no: 2510

LANGDON FARM St name:

RD St type co: Sec add: Not Reported

Sec add no:

CINCINNATI State code: ОН City: Zip: 45212

Well loc d: MW-5 Zone code: Not Reported Horiz x: 1414115.14 Horiz y: 437093.59 NAD83 Horiz datu: Horiz acc: 0

Horiz acc1:

Not Reported Horiz ac 1:

Vert loc: 611 Vert acc: 0

Not Reported Vert acc u: Latitude: 39.183611 Longitude: -84.455972

GEOCODE Source of: Flowing we: Ν

Test rate: 0 Draw down: 0 Draw down: 0 S water le: 0 Τ S water me:

08-AUG-11 S water 1:

0 Cas ht: Screen len: 10 Total dept: 21

Date of co: 08-AUG-11 Located in: Not Reported

Assoc rpt: Ν 0 Depth to b:

Drill year: Not Reported Comments: Not Reported

Well seal: 0

Date added: 30-DEC-99 Added by: Not Reported 30-DEC-99 Date chang: Changed by: Not Reported

Screen slo: .01 Screened i: 11 Screened 1: 21 Sustained: 0

Attatch st: Not Reported

Screen dia:

MACHINE SLOTTED PVC Screen typ: Screen mat:

Not Reported Pump type:

Pump capac: Pump set a:

Pump inst: Pitless ty: Not Reported Not Reported

Elev sourc: Not Reported

Water leve: 0

Well drill: Subcon odh: Not Reported Not Reported

Site id: OHDM1000005035

B30 NNW **OH WELLS** OHDM10000005036

1/8 - 1/4 Mile Lower

> Well log n: 2034648 Well type: U version: W Not Reported

End user i: 4225 Cnty code: 61 Twp code: 665

Orig owner: **TERRACON** Not Reported Orig own 1: Drill type: Test type: В Α

SND Well use c: Aquifer ty: M Not Reported

Loc map ye: Not Reported Loc area:

Loc no: 0

Not Reported Not Reported Sub name: Sub map ye: Sub no: Not Reported Permit no: Not Reported Not Reported Not Reported Sec owner: Lot no:

Sect no:

St dir cod: Not Reported

St no: 2510

LANGDON FARM St name: RD St type co:

Sec add: Not Reported

Sec add no:

City: CINCINNATI State code: OH

45212 Zip:

 Well loc d:
 MW-5

 Zone code:
 Not Reported

 Horiz x:
 1414115.14

 Horiz y:
 437093.59

 Horiz datu:
 NAD83

 Horiz acc :
 0

 Horiz acc1:
 0

Horiz ac 1: Not Reported

Vert loc: 611 Vert acc: 0

Vert acc u: Not Reported Latitude: 39.183611 Longitude: -84.455972

Source of : GEOCODE Flowing we: N

Test rate: 0
Draw down: 0
Draw down: 0
S water le: 0

S water me: T S water 1: 08-AUG-11

 Cas ht:
 0

 Screen len:
 10

 Total dept:
 21

Date of co: 08-AUG-11 Located in: Not Reported

Assoc rpt: N
Depth to b: 0

Drill year: Not Reported Comments: Not Reported

Well seal: 0

Date added: 30-DEC-99 Added by: Not Reported Date chang: 30-DEC-99 Changed by: Not Reported

 Screen slo:
 .01

 Screened i:
 11

 Screened 1:
 21

 Sustained :
 0

Attatch st: Not Reported

Screen dia: 2

Screen typ: MACHINE SLOTTED Screen mat: PVC

Pump type: Not Reported

Pump capac: 0

Pump set a: 0

Pitless ty: Not Reported Pump inst: Not Reported

Elev sourc: Not Reported

Water leve: 0

Well drill: Not Reported Subcon odh: Not Reported

Site id: OHDM1000005036

B31
NNW
OH WELLS OHDM1000005039
1/8 - 1/4 Mile

Lower

Well log n: 2034648

Well type: U version: Not Reported

End user i: 4225

Cnty code: 61 Twp code: 665

Orig owner: Not Reported Orig own 1: TERRACON
Drill type: A Test type: B
Well use c: M Aquifer ty: SND

Loc map ye: Not Reported Loc area: Not Reported

Loc no: 0

Sub name: Not Reported Sub map ye: Not Reported

Sub no: Not Reported Permit no: Not Reported Sec owner: Not Reported Lot no: Not Reported

Sect no: 0

St dir cod: Not Reported

St no: 2510

St name: LANGDON FARM St type co: RD

Sec add: Not Reported

Sec add no: 0

City: CINCINNATI State code: OH

 Zip:
 45212

 Well loc d:
 MW-5

 Zone code:
 Not Reported

 Horiz x:
 1414115.14

 Horiz y:
 437093.59

 Horiz datu:
 NAD83

 Horiz acc:
 0

Horiz ac 1: Not Reported

Vert loc: 611 Vert acc: 0

Horiz acc1:

Vert acc u: Not Reported Latitude: 39.183611 Longitude: -84.455972

Source of : GEOCODE Flowing we: N

 Test rate:
 0

 Draw down:
 0

 Draw down:
 0

 S water le:
 0

 S water me:
 T

S water me: T S water 1: 08-AUG-11

Cas ht: 0
Screen len: 10
Total dept: 21

Date of co: 08-AUG-11 Located in: Not Reported

Assoc rpt: N
Depth to b: 0

Drill year: Not Reported Comments: Not Reported

Well seal:

Date added: 30-DEC-99 Added by: Not Reported Date chang: 30-DEC-99 Changed by: Not Reported

 Screen slo:
 .01

 Screened i:
 11

 Screened 1:
 21

 Sustained :
 0

Attatch st: Not Reported

Screen dia: 2

Screen typ: MACHINE SLOTTED Screen mat: PVC

Pump type: Not Reported

Pump capac: 0 Pump set a: 0

Pitless ty: Not Reported Pump inst: Not Reported

Elev sourc: Not Reported

Water leve: 0

Well drill: Not Reported Subcon odh: Not Reported

Site id: OHDM1000005039

Map ID Direction Distance

Elevation Database EDR ID Number B32 NNW **OH WELLS** OHDM10000005042 1/8 - 1/4 Mile Lower Well log n: 2034648 Well type: W U version: Not Reported End user i: 4225 Cnty code: 665 61 Twp code: Orig owner: Not Reported Orig own 1: **TERRACON** Drill type: Test type: В Well use c: M Aquifer ty: SND Not Reported Loc area: Not Reported Loc map ye: Loc no: 0 Sub name: Not Reported Sub map ye: Not Reported Not Reported Permit no: Not Reported Sub no: Not Reported Not Reported Sec owner: Lot no: Sect no: 0 St dir cod: Not Reported St no: 2510 LANGDON FARM RD St name: St type co: Sec add: Not Reported Sec add no: City: CINCINNATI State code: OH 45212 Zip: MW-5 Well loc d: Zone code: Not Reported 1414115.14 Horiz x: 437093.59 Horiz y: Horiz datu: NAD83 0 Horiz acc: Horiz acc1: 0 Horiz ac 1: Not Reported Vert loc: 611 Vert acc: 0 Not Reported Vert acc u: 39.183611 Latitude: Longitude: -84.455972 Source of: **GEOCODE** Flowing we: Ν Test rate: 0 Draw down: 0 0 Draw down: S water le: 0 S water me: Т S water 1: 08-AUG-11 Cas ht: 0 Screen len: 10 Total dept: 21 Date of co: 08-AUG-11 Located in: Not Reported Assoc rpt: Ν Depth to b: 0 Drill year: Not Reported Comments: Not Reported Well seal:

Added by:

Changed by:

30-DEC-99

30-DEC-99

Date added:

Date chang:

Not Reported

Not Reported

PVC

Not Reported

OH WELLS

OHD700000419809

 Screen slo:
 .01

 Screened i:
 11

 Screened 1:
 21

 Sustained :
 0

Attatch st: Not Reported

Screen dia: 2

Screen typ: MACHINE SLOTTED Screen mat:

Pump type: Not Reported

Pump capac: 0

Pump set a: 0

Pitless ty: Not Reported

Elev sourc: Not Reported

Water leve: 0

Well drill: Not Reported Subcon odh: Not Reported

Site id: OHDM10000005042

Pump inst:

B33 NNW 1/8 - 1/4 Mile Lower

Well log n: 2034648

Well type : WATER WELL U version: Not Reported

End user i: 4225

Cnty code: Twp code: 665

Orig owner: Not Reported Orig own 1: TERRACON

Drill type:AUGERTest type :BWell use c:MONITORAquifer ty:SANDLoc map ye:Not ReportedLoc area:Not Reported

Loc no: 0

Sub name: Not Reported Sub map ye: Not Reported Sub no: Not Reported Permit no: Not Reported Sec owner: Not Reported Lot no: Not Reported

Sect no: 0

St dir cod: Not Reported

St no: 2510

St name: LANGDON FARM St type co: RD

Sec add: Not Reported

Sec add no: 0

City: CINCINNATI State code: OH

Zip: 45212 Well Loc: MW-5

Zone code: Not Reported
Horiz x: 1414115.14
Horiz y: 437093.59
Horiz datu: NAD83
Horiz acc: 0
Horiz acc1: 0

Horiz ac 1: Not Reported

Vert loc: 611 Vert acc: 0

Vert acc u: Not Reported Latitude: 39.183611 Longitude: -84.455972

0

Source of : GEOCODE Flowing we: N

Test rate: 0
Draw down: 0
Draw down: 0

S water le:

S water me: T S water 1: 20110808

Cas ht: 0

Screen len: 10 Total dept: 21

Date of co: 20110808 Located in: Not Reported

Assoc rpt: N
Depth to b: 0

Drill year: Not Reported

Well seal: 0

Date added: 18991230 Added by: Not Reported Date chang: 18991230 Changed by: Not Reported

 Screen slo:
 .01

 Screened i:
 11

 Screened 1:
 21

 Sustained :
 0

Attatch st: Not Reported

2

Screen dia:

Screen typ: MACHINE SLOTTED Screen mat: PVC

Pump type: Not Reported

Pump capac: 0 Pump set a: 0

Pitless ty: Not Reported Pump inst: Not Reported

Elev sourc: Not Reported

Water leve:

Well drill: Not Reported Subcon odh: Not Reported

Site id: OHD700000419809

1/8 - 1/4 Mile Lower

Well log n: 2034648

Well type: Wy LL version: Not Penorted

Well type: W U version: Not Reported End user i: 4225

 Cnty code:
 61
 Twp code:
 665

 Orig owner:
 Not Reported
 Orig own 1:
 TERRACON

 Drill type:
 A
 Test type :
 B

Well use c: M Aquifer ty: SND
Loc map ye: Not Reported Loc area: Not Reported

 Loc no:
 0

 Sub name:
 Not Reported

 Sub no:
 Not Reported

 Permit no:
 Not Reported

Sec owner: Not Reported Lot no: Not Reported Sect no: 0

St dir cod: Not Reported
St no: 2510

St name: LANGDON FARM St type co: RD

Sec add: Not Reported

Sec add no: 0

 City:
 CINCINNATI
 State code:

 Zip:
 45212

 Well loc d:
 MW-5

 Zone code:
 Not Reported

 Horiz x:
 1414115.14

Horiz x: 1414115.14 Horiz y: 437093.59 Horiz datu: NAD83 Horiz acc : 0

Horiz ac 1: Not Reported

0

Vert loc: 611 Vert acc: 0

Horiz acc1:

OH

Not Reported Vert acc u: Latitude: 39.183611 Longitude: -84.455972 **GEOCODE**

Source of: Flowing we: Ν

Test rate: 0 Draw down: 0 Draw down: 0 S water le: 0 Τ S water me:

08-AUG-11 S water 1:

0 Cas ht: Screen len: 10 Total dept: 21

Date of co: 08-AUG-11 Located in: Not Reported

Assoc rpt: Ν 0 Depth to b:

Drill year: Not Reported Comments: Not Reported

Well seal: 0

Date added: 30-DEC-99 Added by: Not Reported 30-DEC-99 Date chang: Changed by: Not Reported

Screen slo: .01 Screened i: 11 Screened 1: 21 Sustained: 0

Attatch st: Not Reported

Screen dia:

MACHINE SLOTTED PVC Screen typ: Screen mat:

Not Reported Pump type:

Pump capac: Pump set a:

Pump inst: Pitless ty: Not Reported Not Reported

Elev sourc: Not Reported

Water leve: 0

Well drill: Subcon odh: Not Reported Not Reported

Site id: OHDM1000005040

B35 NNW **OH WELLS** OHDM1000005041

1/8 - 1/4 Mile Lower

> Well log n: 2034648 Well type: U version: W Not Reported

End user i: 4225 Cnty code: 61 Twp code: 665

Orig owner: **TERRACON** Not Reported Orig own 1: Drill type: Test type: В Α

SND Well use c: Aquifer ty: M Loc map ye: Not Reported Loc area: Not Reported

Loc no: 0 Not Reported Not Reported Sub name: Sub map ye:

Sub no: Not Reported Permit no: Not Reported Not Reported Not Reported Sec owner: Lot no:

Sect no:

St dir cod: Not Reported

St no: 2510

LANGDON FARM St name: RD St type co:

Sec add: Not Reported

Sec add no:

City: CINCINNATI State code: OH

45212 Zip:

 Well loc d:
 MW-5

 Zone code:
 Not Reported

 Horiz x:
 1414115.14

 Horiz y:
 437093.59

 Horiz datu:
 NAD83

 Horiz acc :
 0

 Horiz acc1:
 0

Horiz ac 1: Not Reported

Vert loc: 611 Vert acc: 0

Vert acc u: Not Reported Latitude: 39.183611 Longitude: -84.455972

Source of : GEOCODE Flowing we: N

Test rate: 0
Draw down: 0
Draw down: 0
S water le: 0

S water me: T S water 1: 08-AUG-11

 Cas ht:
 0

 Screen len:
 10

 Total dept:
 21

Date of co: 08-AUG-11 Located in: Not Reported

Assoc rpt: N
Depth to b: 0

Drill year: Not Reported Comments: Not Reported

Well seal: 0

Date added: 30-DEC-99 Added by: Not Reported Date chang: 30-DEC-99 Changed by: Not Reported

 Screen slo:
 .01

 Screened i:
 11

 Screened 1:
 21

 Sustained :
 0

Attatch st: Not Reported

Screen dia: 2

Screen typ: MACHINE SLOTTED Screen mat: PVC

Pump type: Not Reported

Pump capac: 0

Pump set a: 0

Pitless ty: Not Reported Pump inst: Not Reported

Elev sourc: Not Reported

Water leve: 0

Well drill: Not Reported Subcon odh: Not Reported

Site id: OHDM1000005041

B36
NNW
OH WELLS
OHDM1000005030
1/8 - 1/4 Mile

Well log n: 2034650

Lower

Well type: U version: Not Reported

End user i: 4225

Cnty code: 61 Twp code: 665

 Orig owner:
 Not Reported
 Orig own 1:
 TERRACON

 Drill type:
 A
 Test type :
 B

 Well use c:
 M
 Aquifer ty:
 SND

Loc map ye: Not Reported Loc area: Not Reported

Loc no: 0

Sub name: Not Reported Sub map ye: Not Reported

Sub no: Not Reported Permit no: Not Reported Sec owner: Not Reported Lot no: Not Reported

Sect no: 0

St dir cod: Not Reported

St no: 2510

St name: LANGDON FARM St type co: RD

Sec add: Not Reported

Sec add no: 0

City: CINCINNATI State code: OH

 Zip:
 45212

 Well loc d:
 MW-6

 Zone code:
 Not Reported

 Horiz x:
 1414035.4

 Horiz y:
 437077.1

 Horiz datu:
 NAD83

Horiz acc : 0
Horiz acc1: 0

Horiz ac 1: Not Reported

Vert loc: 612 Vert acc: 0

Vert acc u: Not Reported Latitude: 39.183556 Longitude: -84.45625

Source of : GEOCODE Flowing we: N

Test rate: 0
Draw down: 0
Draw down: 0
S water le: 0

S water me: T S water 1: 08-AUG-11

Cas ht: 0
Screen len: 10
Total dept: 21

Date of co: 08-AUG-11 Located in: Not Reported

Assoc rpt: N
Depth to b: 0

Drill year: Not Reported Comments: Not Reported

Well seal:

Date added: 30-DEC-99 Added by: Not Reported Date chang: 30-DEC-99 Changed by: Not Reported

 Screen slo:
 .01

 Screened i:
 11

 Screened 1:
 21

 Sustained :
 0

Attatch st: Not Reported

Screen dia: 2

Screen typ: MACHINE SLOTTED Screen mat: PVC

Pump type: Not Reported

Pump capac: 0 Pump set a: 0

Pitless ty: Not Reported Pump inst: Not Reported

Elev sourc: Not Reported

Water leve: 0

Well drill: Not Reported Subcon odh: Not Reported

Site id: OHDM1000005030

Map ID Direction Distance

Elevation Database EDR ID Number B37 NNW **OH WELLS** OHDM10000005031 1/8 - 1/4 Mile Lower Well log n: 2034650 Well type: W U version: Not Reported End user i: 4225 Cnty code: 665 61 Twp code: Orig owner: Not Reported Orig own 1: **TERRACON** Drill type: Test type: В Well use c: M Aquifer ty: SND Not Reported Loc area: Not Reported Loc map ye: Loc no: 0 Sub name: Not Reported Sub map ye: Not Reported Not Reported Permit no: Not Reported Sub no: Not Reported Not Reported Sec owner: Lot no: Sect no: 0 St dir cod: Not Reported St no: 2510 LANGDON FARM RD St name: St type co: Sec add: Not Reported Sec add no: City: CINCINNATI State code: OH 45212 Zip: MW-6 Well loc d: Zone code: Not Reported 1414035.4 Horiz x: 437077.1 Horiz y: Horiz datu: NAD83 0 Horiz acc: Horiz acc1: 0 Horiz ac 1: Not Reported Vert loc: 612 Vert acc: 0 Not Reported Vert acc u: 39.183556 Latitude: -84.45625 Longitude: Source of: **GEOCODE** Flowing we: Ν Test rate: 0 Draw down: 0 0 Draw down: S water le: 0 S water me: Т S water 1: 08-AUG-11 Cas ht: 0 Screen len: 10 Total dept: 21 Date of co: 08-AUG-11 Located in: Not Reported Assoc rpt: Ν Depth to b: 0 Drill year: Not Reported Comments: Not Reported Well seal: 30-DEC-99 Date added: Added by: Not Reported 30-DEC-99 Changed by: Date chang: Not Reported

PVC

Not Reported

OH WELLS

OHDM1000005028

 Screen slo:
 .01

 Screened i:
 11

 Screened 1:
 21

 Sustained :
 0

Attatch st: Not Reported

Screen dia: 2

Screen typ: MACHINE SLOTTED Screen mat:

Pump type: Not Reported

Pump capac: 0

Pump set a: 0

Pitless ty: Not Reported Pump inst :

Elev sourc: Not Reported

Water leve: 0

Well drill: Not Reported Subcon odh: Not Reported

Site id: OHDM1000005031

B38 NNW 1/8 - 1/4 Mile Lower

Well log n: 2034650

Well type : U version: Not Reported

End user i: 4225

Cnty code: Twp code: 665

Orig owner: Not Reported Orig own 1: TERRACON

Drill type: A Test type: B
Well use c: M Aquifer ty: SND

Loc map ye: Not Reported Loc area: Not Reported

Loc no: 0

Sub name:Not ReportedSub map ye:Not ReportedSub no:Not ReportedPermit no:Not ReportedSec owner:Not ReportedLot no:Not Reported

Sect no: 0

St dir cod: Not Reported

St no: 2510

St name: LANGDON FARM St type co: RD

Sec add: Not Reported

Sec add no: 0

City: CINCINNATI State code: OH

Zip: 45212 Well loc d: MW-6

Zone code: Not Reported
Horiz x: 1414035.4
Horiz y: 437077.1
Horiz datu: NAD83
Horiz acc: 0
Horiz acc1: 0

Horiz ac 1: Not Reported

Vert loc: 612 Vert acc: 0

Vert acc u: Not Reported Latitude: 39.183556 Longitude: -84.45625

Source of : GEOCODE Flowing we: N

Test rate: 0
Draw down: 0
Draw down: 0
S water le: 0

S water me: T S water 1: 08-AUG-11

Cas ht: 0

Screen len: 10 Total dept: 21

Date of co: 08-AUG-11 Located in: Not Reported

Assoc rpt : N Depth to b: 0

Drill year: Not Reported Comments: Not Reported

Well seal: 0

Date added: 30-DEC-99 Added by: Not Reported Date chang: 30-DEC-99 Changed by: Not Reported

 Screen slo:
 .01

 Screened i:
 11

 Screened 1:
 21

 Sustained :
 0

Attatch st: Not Reported

Screen dia: 2

Screen typ: MACHINE SLOTTED Screen mat: PVC

Pump type: Not Reported

Pump capac: 0
Pump set a: 0

Pitless ty: Not Reported Pump inst: Not Reported

Elev sourc: Not Reported

Water leve: 0

Well drill: Not Reported Subcon odh: Not Reported

Site id: OHDM1000005028

B39
NNW
OH WELLS OHDM1000005029
1/8 - 1/4 Mile

Lower

 Well log n:
 2034650

 Well type:
 W
 U version:
 Not Reported

Well type: W U version: Not Reported End user i: 4225

 Cnty code:
 61
 Twp code:
 665

 Orig owner:
 Not Reported
 Orig own 1:
 TERRACON

 Drill type:
 A
 Test type :
 B

Well use c: M Aquifer ty: SND

Loc map ye:Not ReportedLoc area:Not ReportedLoc no:0Sub map ye:Not ReportedSub name:Not ReportedSub map ye:Not Reported

Sub name: Not Reported Sub map ye: Not Reported Sub no: Not Reported Permit no: Not Reported Sec owner: Not Reported Lot no: Not Reported Sect no: 0

St dir cod: Not Reported

St no: 2510

St name: LANGDON FARM St type co: RD

Sec add: Not Reported

Sec add no: 0

City: CINCINNATI State code: OH

 Zip:
 45212

 Well loc d:
 MW-6

 Zone code:
 Not Reported

 Horiz x:
 1414035.4

 Horiz y:
 437077.1

 Horiz datu:
 NAD83

Horiz acc: 0 Horiz acc1: 0

Horiz ac 1: Not Reported

Vert loc: 612 Vert acc: 0

Vert acc u: Not Reported Latitude: 39.183556 Longitude: -84.45625 Source of: GEOCODE

Source of: GEOCODE Flowing we: N

Test rate: 0
Draw down: 0
Draw down: 0
S water le: 0
S water me: T

S water me: T S water 1: 08-AUG-11

 Cas ht:
 0

 Screen len:
 10

 Total dept:
 21

Date of co: 08-AUG-11 Located in: Not Reported

Assoc rpt: N
Depth to b: 0

Drill year: Not Reported

Comments: Not Reported Well seal: 0

Date added: 30-DEC-99 Added by: Not Reported Date chang: 30-DEC-99 Changed by: Not Reported

 Screen slo:
 .01

 Screened i:
 11

 Screened 1:
 21

 Sustained :
 0

Attatch st: Not Reported

Screen dia: 2

Screen typ: MACHINE SLOTTED Screen mat: PVC

Pump type: Not Reported

Pump capac: 0
Pump set a: 0

Pitless ty: Not Reported Pump inst: Not Reported

Elev sourc: Not Reported

Water leve: 0

Well drill: Not Reported Subcon odh: Not Reported

Site id: OHDM1000005029

B40 NNW OH WELLS OHDM1000005034

1/8 - 1/4 Mile Lower

 Well log n:
 2034650

 Well type:
 W
 U version:
 Not Reported

End user i: 4225 Cnty code: 61 Twp code: 665

Orig owner: Not Reported Orig own 1: TERRACON Drill type: A Test type: B

Well use c: M Aquifer ty: SND
Loc map ye: Not Reported Loc area: Not Reported

Loc no: 0

Sub name:Not ReportedSub map ye:Not ReportedSub no:Not ReportedPermit no:Not ReportedSec owner:Not ReportedLot no:Not Reported

Sect no: 0

St dir cod: Not Reported

St no: 2510

St name: LANGDON FARM St type co: RD

Sec add: Not Reported

Sec add no: 0

City: CINCINNATI State code: OH

Zip: 45212

Well loc d: MW-6 Zone code: Not Reported Horiz x: 1414035.4 437077.1 Horiz y: NAD83 Horiz datu: Horiz acc: 0 Horiz acc1: 0

Horiz ac 1: Not Reported

Vert loc: 612 Vert acc: 0

Not Reported Vert acc u: Latitude: 39.183556 Longitude: -84.45625

GEOCODE Source of: Flowing we: Ν

Test rate: 0 Draw down: 0 Draw down: 0 0 S water le:

S water me: Τ S water 1: 08-AUG-11

Cas ht: 0 Screen len: 10 Total dept: 21

08-AUG-11 Date of co: Located in: Not Reported

Assoc rpt: Ν Depth to b: 0

Drill year: Not Reported Comments: Not Reported

Well seal:

Date added: 30-DEC-99 Added by: Not Reported 30-DEC-99 Changed by: Date chang: Not Reported

Screen slo: .01 Screened i: 11 21 Screened 1: Sustained: 0

Attatch st: Not Reported

Screen dia:

MACHINE SLOTTED **PVC** Screen typ: Screen mat:

Pump type: Not Reported

Pump capac: 0 Pump set a:

Pitless ty: Not Reported Pump inst: Not Reported

Elev sourc: Not Reported

Water leve: 0

Well drill: Not Reported Subcon odh: Not Reported

Site id: OHDM10000005034

OH WELLS OHD700000419811 NNW

1/8 - 1/4 Mile Lower

> Well log n: 2034650 Well type: WATER WELL

U version: Not Reported End user i: 4225

Cnty code: 61 Twp code: 665

Orig owner: Not Reported Orig own 1: **TERRACON** Drill type: **AUGER** Test type: В Well use c: **MONITOR** Aquifer ty: SAND

Loc map ye: Not Reported Loc area: Not Reported

Loc no:

Sub name: Not Reported Sub map ye: Not Reported

Sub no: Not Reported Permit no: Not Reported Sec owner: Not Reported Lot no: Not Reported

Sect no: 0

St dir cod: Not Reported

St no: 2510

St name: LANGDON FARM St type co: RD

Sec add: Not Reported

Sec add no: 0

City: CINCINNATI State code: OH

Zip: 45212 Well Loc: MW-6

 Zone code:
 Not Reported

 Horiz x:
 1414035.4

 Horiz y:
 437077.1

 Horiz datu:
 NAD83

 Horiz acc :
 0

 Horiz acc1:
 0

Horiz ac 1: Not Reported

Vert loc: 612 Vert acc: 0

Vert acc u: Not Reported Latitude: 39.183556 Longitude: -84.45625

Source of : GEOCODE Flowing we: N

Test rate: 0
Draw down: 0
Draw down: 0
S water le: 0
S weeter mo: T

S water me: T S water 1: 20110808

Cas ht: 0
Screen len: 10
Total dept: 21

Date of co: 20110808 Located in: Not Reported

Assoc rpt: N
Depth to b: 0

Drill year: Not Reported

Well seal: 0

Date added: 18991230 Added by: Not Reported Date chang: 18991230 Changed by: Not Reported

 Screen slo:
 .01

 Screened i:
 11

 Screened 1:
 21

 Sustained :
 0

Attatch st: Not Reported

Screen dia: 2

Screen typ: MACHINE SLOTTED Screen mat: PVC

Pump type: Not Reported

Pump capac: 0
Pump set a: 0

Pitless ty: Not Reported Pump inst: Not Reported

Elev sourc: Not Reported

Water leve: 0

Well drill: Not Reported Subcon odh: Not Reported

Site id: OHD700000419811

Map ID Direction Distance

Elevation Database EDR ID Number B42 NNW **OH WELLS** OHDM10000005032 1/8 - 1/4 Mile Lower Well log n: 2034650 Well type: W U version: Not Reported End user i: 4225 Cnty code: 665 61 Twp code: Orig owner: Not Reported Orig own 1: **TERRACON** Drill type: Test type: В Well use c: M Aquifer ty: SND Not Reported Loc area: Not Reported Loc map ye: Loc no: 0 Sub name: Not Reported Sub map ye: Not Reported Not Reported Permit no: Not Reported Sub no: Not Reported Not Reported Sec owner: Lot no: Sect no: 0 St dir cod: Not Reported St no: 2510 LANGDON FARM RD St name: St type co: Sec add: Not Reported Sec add no: City: CINCINNATI State code: OH 45212 Zip: MW-6 Well loc d: Zone code: Not Reported 1414035.4 Horiz x: 437077.1 Horiz y: Horiz datu: NAD83 0 Horiz acc: Horiz acc1: 0 Horiz ac 1: Not Reported Vert loc: 612 Vert acc: 0 Not Reported Vert acc u: 39.183556 Latitude: -84.45625 Longitude: Source of: **GEOCODE** Flowing we: Ν Test rate: 0 Draw down: 0 0 Draw down: S water le: 0 S water me: Т S water 1: 08-AUG-11 Cas ht: 0 Screen len: 10 Total dept: 21 Date of co: 08-AUG-11 Located in: Not Reported Assoc rpt: Ν Depth to b: 0 Drill year: Not Reported Comments: Not Reported Well seal: 30-DEC-99 Date added: Added by: Not Reported 30-DEC-99 Changed by: Date chang: Not Reported

PVC

Not Reported

 Screen slo:
 .01

 Screened i:
 11

 Screened 1:
 21

 Sustained :
 0

Attatch st: Not Reported

Screen dia: 2

Screen typ: MACHINE SLOTTED Screen mat:

Pump type: Not Reported

Pump capac: 0

Pump set a: 0

Pitless ty: Not Reported

Elev sourc: Not Reported

Water leve: 0

Well drill: Not Reported Subcon odh: Not Reported

Site id: OHDM1000005032

B43
NNW
OH WELLS
OHDM10000005033
1/8 - 1/4 Mile

Pump inst:

Lower

Well log n: 2034650

Well type : U version: Not Reported

End user i: 4225

Cnty code: Twp code: 665

Orig owner: Not Reported Orig own 1: TERRACON

Drill type: A Test type: B
Well use c: M Aquifer ty: SND

Loc map ye: Not Reported Loc area: Not Reported

Loc no: 0

Sub name:Not ReportedSub map ye:Not ReportedSub no:Not ReportedPermit no:Not ReportedSec owner:Not ReportedLot no:Not Reported

Sect no: 0

St dir cod: Not Reported

St no: 2510

St name: LANGDON FARM St type co: RD

Sec add: Not Reported

Sec add no: 0

City: CINCINNATI State code: OH

Zip: 45212 Well loc d: MW-6

Zone code: Not Reported
Horiz x: 1414035.4
Horiz y: 437077.1
Horiz datu: NAD83
Horiz acc : 0

Horiz acc1: 0

Horiz ac 1: Not Reported

Vert loc: 612 Vert acc: 0

Vert acc u: Not Reported Latitude: 39.183556 Longitude: -84.45625

Source of : GEOCODE Flowing we: N

Test rate: 0
Draw down: 0
Draw down: 0
S water le: 0

S water me: T S water 1: 08-AUG-11

Cas ht: 0

Screen len: 10 Total dept: 21

Date of co: 08-AUG-11 Located in: Not Reported

Assoc rpt: N
Depth to b: 0

Drill year: Not Reported Comments: Not Reported

Well seal: 0

Date added: 30-DEC-99 Added by: Not Reported Date chang: 30-DEC-99 Changed by: Not Reported

 Screen slo:
 .01

 Screened i:
 11

 Screened 1:
 21

 Sustained :
 0

Attatch st: Not Reported

Screen dia: 2

Screen typ: MACHINE SLOTTED Screen mat: PVC

Pump type: Not Reported

Pump capac: 0 Pump set a: 0

Pitless ty: Not Reported Pump inst: Not Reported

Elev sourc: Not Reported

Water leve: 0

Well drill: Not Reported Subcon odh: Not Reported

Site id: OHDM1000005033

B44
NNW OH WELLS OHDM1000005022

1/8 - 1/4 Mile Lower

Well log n: 2034651

Well type: W U version: Not Reported End user i: 4225

 Cnty code:
 61
 Twp code:
 665

 Orig owner:
 Not Reported
 Orig own 1:
 TERRACON

 Drill type:
 A
 Test type :
 B

Well use c: M Aquifer ty: SND
Loc map ye: Not Reported Loc area: Not Reported

 Loc no:
 0

 Sub name:
 Not Reported
 Sub map ye:
 Not Reported

 Sub no:
 Not Reported
 Permit no:
 Not Reported

 Sec owner:
 Not Reported
 Lot no:
 Not Reported

Sect no: 0

St dir cod: Not Reported

St no: 2150

St name: LANGDON FARM St type co: RD

Sec add: Not Reported

Sec add no: 0

City: CINCINNATI State code: OH

 Zip:
 45212

 Well loc d:
 MW-7

 Zone code:
 Not Reported

 Horiz x:
 1413981.08

 Horiz y:
 437056.42

 Horiz datu:
 NAD83

 Horiz acc:
 0

Horiz acc1: 0

Horiz ac 1: Not Reported

Vert loc: 612 Vert acc: 0

Vert acc u: Not Reported Latitude: 39.1835
Longitude: -84.456444
Source of: GEOCODE

Source of: GEOCODE Flowing we: N

 Test rate:
 0

 Draw down:
 0

 Draw down:
 0

 S water le:
 0

 S water me:
 T

S water me: T S water 1: 08-AUG-11

Cas ht: 0
Screen len: 10
Total dept: 21

Date of co: 08-AUG-11 Located in: Not Reported

Assoc rpt: N
Depth to b: 0

Drill year: Not Reported Comments: Not Reported

Well seal: 0

Date added: 30-DEC-99 Added by: Not Reported Date chang: 30-DEC-99 Changed by: Not Reported

 Screen slo:
 .01

 Screened i:
 11

 Screened 1:
 21

 Sustained :
 0

Attatch st: Not Reported

Screen dia: 2

Screen typ: MACHINE SLOTTED Screen mat: PVC

Pump type: Not Reported

Pump capac: 0
Pump set a: 0

Pitless ty: Not Reported Pump inst: Not Reported

Elev sourc: Not Reported

Water leve: 0

Well drill: Not Reported Subcon odh: Not Reported

Site id: OHDM10000005022

B45
NNW OH WELLS OHDM1000005023

1/8 - 1/4 Mile Lower

 Well log n:
 2034651

 Well type:
 W
 U version:
 Not Reported

End user i: 4225 Cnty code: 61 Twp code: 665

Orig owner: Not Reported Orig own 1: TERRACON Drill type: A Test type: B

Well use c: M Aquifer ty: SND
Loc map ye: Not Reported Loc area: Not Reported

Loc map ye. Not Reported

Loc no: 0

Sub name:Not ReportedSub map ye:Not ReportedSub no:Not ReportedPermit no:Not ReportedSec owner:Not ReportedLot no:Not Reported

Sect no: 0

St dir cod: Not Reported

St no: 2150

St name: LANGDON FARM St type co: RD

Sec add: Not Reported

Sec add no: 0

City: CINCINNATI State code: OH

Zip: 45212

 Well loc d:
 MW-7

 Zone code:
 Not Reported

 Horiz x:
 1413981.08

 Horiz y:
 437056.42

 Horiz datu:
 NAD83

 Horiz acc :
 0

 Horiz acc1:
 0

Horiz ac 1: Not Reported

Vert loc: 612 Vert acc: 0

Vert acc u: Not Reported Latitude: 39.1835
Longitude: -84.456444

Source of : GEOCODE Flowing we: N

Test rate: 0
Draw down: 0
Draw down: 0
S water le: 0

S water me: T S water 1: 08-AUG-11

 Cas ht:
 0

 Screen len:
 10

 Total dept:
 21

Date of co: 08-AUG-11 Located in: Not Reported

Assoc rpt: N
Depth to b: 0

Drill year: Not Reported Comments: Not Reported

Well seal: 0

Date added: 30-DEC-99 Added by: Not Reported Date chang: 30-DEC-99 Changed by: Not Reported

 Screen slo:
 .01

 Screened i:
 11

 Screened 1:
 21

 Sustained :
 0

Attatch st: Not Reported

Attatch st: Not Repor Screen dia: 2

Screen typ: MACHINE SLOTTED Screen mat: PVC

Pump type: Not Reported

Pump capac: 0

Pump set a: 0

Pitless ty: Not Reported Pump inst: Not Reported

Elev sourc: Not Reported

Water leve: 0

Well drill: Not Reported Subcon odh: Not Reported

Site id: OHDM1000005023

B46
NNW
OH WELLS
OHDM1000005020
1/8 - 1/4 Mile

Lower

Well log n: 2034651
Well type: W

Well type: W U version: Not Reported End user i: 4225

Cnty code: Twp code:

Orig owner: Not Reported Orig own 1: TERRACON Drill type: A Test type : B

Well use c: M Aquifer ty: SND
Loc map ye: Not Reported Loc area: Not Reported

Loc no: 0

Sub name: Not Reported Sub map ye: Not Reported

665

Sub no: Not Reported Permit no: Not Reported Sec owner: Not Reported Lot no: Not Reported

Sect no: 0

St dir cod: Not Reported

St no: 2150

St name: LANGDON FARM St type co: RD

Sec add: Not Reported

Sec add no: 0

City: CINCINNATI State code: OH

 Zip:
 45212

 Well loc d:
 MW-7

 Zone code:
 Not Reported

 Horiz x:
 1413981.08

 Horiz y:
 437056.42

 Horiz datu:
 NAD83

 Horiz acc:
 0

Horiz ac 1: Not Reported

Vert loc: 612 Vert acc: 0

Horiz acc1:

Vert acc u: Not Reported Latitude: 39.1835
Longitude: -84.456444

Source of : GEOCODE Flowing we: N

 Test rate:
 0

 Draw down:
 0

 Draw down:
 0

 S water le:
 0

 S water me:
 T

S water me: T S water 1: 08-AUG-11

 Cas ht:
 0

 Screen len:
 10

 Total dept:
 21

Date of co: 08-AUG-11 Located in: Not Reported

Assoc rpt: N
Depth to b: 0

Drill year: Not Reported

Comments: Not Reported

Well seal:

Date added: 30-DEC-99 Added by: Not Reported Date chang: 30-DEC-99 Changed by: Not Reported

 Screen slo:
 .01

 Screened i:
 11

 Screened 1:
 21

 Sustained :
 0

Attatch st: Not Reported

Screen dia: 2

Screen typ: MACHINE SLOTTED Screen mat: PVC

Pump type: Not Reported

Pump capac: 0 Pump set a: 0

Pitless ty: Not Reported Pump inst: Not Reported

Elev sourc: Not Reported

Water leve: 0

Well drill: Not Reported Subcon odh: Not Reported

Site id: OHDM1000005020

Map ID Direction Distance

Date of co:

Assoc rpt:

Depth to b:

Comments:

Well seal:

Date added:

Date chang:

Drill year:

08-AUG-11

Not Reported

Not Reported

30-DEC-99

30-DEC-99

Ν

0

Elevation Database EDR ID Number B47 NNW **OH WELLS** OHDM10000005021 1/8 - 1/4 Mile Lower Well log n: 2034651 Well type: W U version: Not Reported End user i: 4225 Cnty code: 665 61 Twp code: Orig owner: Not Reported Orig own 1: **TERRACON** Drill type: Test type: В Well use c: M Aquifer ty: SND Not Reported Loc area: Not Reported Loc map ye: Loc no: 0 Sub name: Not Reported Sub map ye: Not Reported Not Reported Permit no: Not Reported Sub no: Not Reported Not Reported Sec owner: Lot no: Sect no: 0 St dir cod: Not Reported St no: LANGDON FARM RD St name: St type co: Sec add: Not Reported Sec add no: City: CINCINNATI State code: OH 45212 Zip: MW-7 Well loc d: Zone code: Not Reported 1413981.08 Horiz x: 437056.42 Horiz y: Horiz datu: NAD83 0 Horiz acc: Horiz acc1: 0 Horiz ac 1: Not Reported Vert loc: 612 Vert acc: 0 Not Reported Vert acc u: 39.1835 Latitude: Longitude: -84.456444 Source of: **GEOCODE** Flowing we: Ν Test rate: 0 Draw down: 0 0 Draw down: S water le: 0 S water me: Т S water 1: 08-AUG-11 Cas ht: 0 Screen len: 10 Total dept: 21

Located in:

Added by:

Changed by:

Not Reported

Not Reported

Not Reported

PVC

Not Reported

OH WELLS

OHDM1000005024

 Screen slo:
 .01

 Screened i:
 11

 Screened 1:
 21

 Sustained :
 0

Attatch st: Not Reported

Screen dia: 2

Screen typ: MACHINE SLOTTED Screen mat:

Pump type: Not Reported

Pump capac: 0

Pump set a: 0

Pitless ty: Not Reported

Elev sourc: Not Reported

Water leve: 0

Well drill: Not Reported Subcon odh: Not Reported

Site id: OHDM1000005021

Pump inst:

B48 NNW 1/8 - 1/4 Mile Lower

Well log n: 2034651

Well type : U version: Not Reported

End user i: 4225

Cnty code: Twp code: 665

Orig owner: Not Reported Orig own 1: TERRACON

Drill type: A Test type: B
Well use c: M Aquifer ty: SND

Loc map ye: Not Reported Loc area: Not Reported

Loc no: 0

Sub name:Not ReportedSub map ye:Not ReportedSub no:Not ReportedPermit no:Not ReportedSec owner:Not ReportedLot no:Not Reported

Sect no: 0

St dir cod: Not Reported

St no: 2150

St name: LANGDON FARM St type co: RD

Sec add: Not Reported

Sec add no: 0

City: CINCINNATI State code: OH

Zip: 45212 Well loc d: MW-7

 Zone code:
 Not Reported

 Horiz x:
 1413981.08

 Horiz y:
 437056.42

 Horiz datu:
 NAD83

 Horiz acc :
 0

 Horiz acc1:
 0

Horiz ac 1: Not Reported

Vert loc: 612 Vert acc: 0

Vert acc u: Not Reported Latitude: 39.1835
Longitude: -84.456444

Source of : GEOCODE Flowing we: N

 Test rate:
 0

 Draw down:
 0

 Draw down:
 0

 S water le:
 0

S water me: T S water 1: 08-AUG-11

Cas ht: 0

Screen len: 10 Total dept: 21

08-AUG-11 Date of co: Located in: Not Reported

Assoc rpt: Ν Depth to b: 0

Drill year: Not Reported Comments: Not Reported

Well seal:

30-DEC-99 Date added: Added by: Not Reported 30-DEC-99 Changed by: Not Reported Date chang:

Screen slo: .01 Screened i: 11 Screened 1: 21 Sustained: 0

Attatch st: Not Reported

Screen dia: 2

MACHINE SLOTTED Screen typ: Screen mat: PVC

Not Reported Pump type:

Pump capac: Pump set a: 0

Pitless ty: Not Reported Pump inst: Not Reported

Elev sourc: Not Reported

Water leve:

Well drill: Subcon odh: Not Reported Not Reported

Site id: OHDM10000005024

B49 NNW **OH WELLS** OHDM1000005027

1/8 - 1/4 Mile Lower

> Well log n: 2034651

> Well type: W U version: Not Reported End user i: 4225

> Cnty code: 61 Twp code: 665 Orig owner: **TERRACON** Not Reported Orig own 1: Drill type: Α Test type: В

> Well use c: Aquifer ty: SND М Loc map ye: Not Reported Loc area: Not Reported

> Loc no: Sub name: Not Reported Sub map ye: Not Reported

> Sub no: Not Reported Not Reported Permit no: Sec owner: Not Reported Lot no: Not Reported Sect no:

St dir cod: Not Reported

St no: 2150

LANGDON FARM St name: St type co:

RD Sec add: Not Reported

Sec add no:

CINCINNATI State code: ОН City: Zip: 45212 Well loc d: MW-7

Zone code: Not Reported Horiz x: 1413981.08 Horiz y: 437056.42 NAD83 Horiz datu:

Horiz acc: 0 Horiz acc1:

Not Reported Horiz ac 1:

Vert loc: 612 Vert acc: 0

Vert acc u: Not Reported Latitude: 39.1835
Longitude: -84.456444
Source of: GEOCODE

Source of : GEOCODE Flowing we: N

Test rate: 0
Draw down: 0
Draw down: 0
S water le: 0
S water me: T

S water me: T S water 1: 08-AUG-11

 Cas ht:
 0

 Screen len:
 10

 Total dept:
 21

Date of co: 08-AUG-11 Located in: Not Reported

Assoc rpt: N
Depth to b: 0

Drill year: Not Reported

Comments: Not Reported Well seal: 0

Date added: 30-DEC-99 Added by: Not Reported Date chang: 30-DEC-99 Changed by: Not Reported

 Screen slo:
 .01

 Screened i:
 11

 Screened 1:
 21

 Sustained :
 0

Attatch st: Not Reported

Screen dia: 2

Screen typ: MACHINE SLOTTED Screen mat: PVC

Pump type: Not Reported

Pump capac: 0
Pump set a: 0

Pitless ty: Not Reported Pump inst: Not Reported

Elev sourc: Not Reported

Water leve: 0

Well drill: Not Reported Subcon odh: Not Reported

Site id: OHDM1000005027

B50 NNW OH WELLS OHD700000419812

1/8 - 1/4 Mile Lower

Well log n: 2034651
Well type: WATER WELL U version: Not Reported

End user i: 4225 Cnty code: 61 Twp code: 665

Orig owner: Not Reported Orig own 1: TERRACON Drill type: AUGER Test type : B

Well use c: MONITOR Aquifer ty: SAND
Loc map ye: Not Reported Loc area: Not Reported

Loc no: 0

Sub name:Not ReportedSub map ye:Not ReportedSub no:Not ReportedPermit no:Not ReportedSec owner:Not ReportedLot no:Not Reported

Sect no: 0

St dir cod: Not Reported

St no: 2150

St name: LANGDON FARM St type co: RD

Sec add: Not Reported

Sec add no: 0

City: CINCINNATI State code: OH

Zip: 45212

Well Loc: MW-7

 Zone code:
 Not Reported

 Horiz x:
 1413981.08

 Horiz y:
 437056.42

 Horiz datu:
 NAD83

 Horiz acc :
 0

 Horiz acc1:
 0

Horiz ac 1: Not Reported

Vert loc: 612 Vert acc: 0

Vert acc u: Not Reported Latitude: 39.1835
Longitude: -84.456444

Source of : GEOCODE Flowing we: N

Test rate: 0
Draw down: 0
Draw down: 0
S water le: 0

S water me: T S water 1: 20110808

 Cas ht:
 0

 Screen len:
 10

 Total dept:
 21

Date of co: 20110808 Located in: Not Reported

Assoc rpt: N
Depth to b: 0

Drill year: Not Reported

Well seal: 0

Date added: 18991230 Added by: Not Reported Date chang: 18991230 Changed by: Not Reported

 Screen slo:
 .01

 Screened i:
 11

 Screened 1:
 21

 Sustained :
 0

Attatch st: Not Reported

Screen dia: 2

Screen typ: MACHINE SLOTTED Screen mat: PVC

Pump type: Not Reported

Pump capac: 0 Pump set a: 0

Pitless ty: Not Reported Pump inst:

Elev sourc: Not Reported

Water leve: 0

Well drill: Not Reported Subcon odh: Not Reported

Site id: OHD700000419812

1/8 - 1/4 Mile Lower

 Well log n:
 2034651

 Well type:
 W
 U version:
 Not Reported

End user i: 4225 Cnty code: 61 Twp code: 665

Orig owner: Not Reported Orig own 1: TERRACON
Drill type: A Test type: B

 Drill type:
 A
 Test type :
 B

 Well use c:
 M
 Aquifer ty:
 SND

Loc map ye: Not Reported Loc area: Not Reported

Loc no: 0

Sub name: Not Reported Sub map ye: Not Reported

Not Reported

Sub no: Not Reported Permit no: Not Reported Sec owner: Not Reported Lot no: Not Reported

Sect no: 0

St dir cod: Not Reported

St no: 2150

St name: LANGDON FARM St type co: RD

Sec add: Not Reported

Sec add no: 0

City: CINCINNATI State code: OH

 Zip:
 45212

 Well loc d:
 MW-7

 Zone code:
 Not Reported

 Horiz x:
 1413981.08

 Horiz y:
 437056.42

 Horiz datu:
 NAD83

 Horiz acc:
 0

 Horiz acc1:
 0

Horiz ac 1: Not Reported

Vert loc: 612 Vert acc: 0

Vert acc u: Not Reported Latitude: 39.1835
Longitude: -84.456444

Source of : GEOCODE Flowing we: N

 Test rate:
 0

 Draw down:
 0

 Draw down:
 0

 S water le:
 0

 S water me:
 T

S water me: T S water 1: 08-AUG-11

Cas ht: 0
Screen len: 10
Total dept: 21

Date of co: 08-AUG-11 Located in: Not Reported

Assoc rpt: N
Depth to b: 0

Drill year: Not Reported Comments: Not Reported

Well seal: 0

Date added: 30-DEC-99 Added by: Not Reported Date chang: 30-DEC-99 Changed by: Not Reported

 Screen slo:
 .01

 Screened i:
 11

 Screened 1:
 21

 Sustained :
 0

Attatch st: Not Reported

Screen dia: 2

Screen typ: MACHINE SLOTTED Screen mat: PVC

Pump type: Not Reported

Pump capac: 0 Pump set a: 0

Pitless ty: Not Reported Pump inst: Not Reported

Elev sourc: Not Reported

Water leve: 0

Well drill: Not Reported Subcon odh: Not Reported

Site id: OHDM10000005025

Map ID Direction Distance

Elevation Database EDR ID Number B52 NNW **OH WELLS** OHDM10000005026 1/8 - 1/4 Mile Lower Well log n: 2034651 Well type: W U version: Not Reported End user i: 4225 Cnty code: 665 61 Twp code: Orig owner: Not Reported Orig own 1: **TERRACON** Drill type: Test type: В Well use c: M Aquifer ty: SND Not Reported Loc area: Not Reported Loc map ye: Loc no: 0 Sub name: Not Reported Sub map ye: Not Reported Not Reported Permit no: Not Reported Sub no: Not Reported Not Reported Sec owner: Lot no: Sect no: 0 St dir cod: Not Reported St no: LANGDON FARM RD St name: St type co: Sec add: Not Reported Sec add no: City: CINCINNATI State code: OH 45212 Zip: MW-7 Well loc d: Zone code: Not Reported 1413981.08 Horiz x: 437056.42 Horiz y: Horiz datu: NAD83 0 Horiz acc: Horiz acc1: 0 Horiz ac 1: Not Reported Vert loc: 612 Vert acc: 0 Not Reported Vert acc u: 39.1835 Latitude: Longitude: -84.456444 Source of: **GEOCODE** Flowing we: Ν

Located in:

S water le: 0 S water me: Т S water 1: 08-AUG-11 0

Cas ht: Screen len: 10 Total dept: 21 Date of co:

Test rate:

Draw down:

Draw down:

08-AUG-11

0

0 0

Assoc rpt: Ν Depth to b: 0

Drill year: Not Reported Comments: Not Reported

Well seal:

30-DEC-99 Date added: Added by: Not Reported 30-DEC-99 Changed by: Date chang: Not Reported

Not Reported

Screen mat:

Pump inst:

Subcon odh:

PVC

Not Reported

Not Reported

AQUIFLOW

20084

 Screen slo:
 .01

 Screened i:
 11

 Screened 1:
 21

 Sustained :
 0

Attatch st: Not Reported

Screen dia: 2

Screen typ: MACHINE SLOTTED

Pump type: Not Reported

Pump capac: 0

Pump set a: 0

Pitless ty: Not Reported

Elev sourc: Not Reported

Water leve:

Well drill: Not Reported

Site id: OHDM1000005026

 C53
 Site ID:
 3101414-00

 ENE
 Groundwater Flow:
 E

1/8 - 1/4 Mile
Higher

Shallow Water Depth: 2.2
Deep Water Depth: 33.0

Average Water Depth: Not Reported Date: 9/1990

C54
ENE OH WELLS OHDM1000004996

1/8 - 1/4 Mile Higher

Well log n: 919355

Well type: W U version: Not Reported End user i: 1413

Cnty code: 61 Twp code: 665
Orig owner: Not Reported Orig own 1: BF GOODRICH

Drill type: A Test type: Not Reported
Well use c: M Aquifer ty: SND

Loc map ye: Not Reported Loc area: Not Reported

Loc no: 0
Sub name: Not Reported Sub map ye: Not Reported

Sub no: Not Reported Permit no: Not Reported Sec owner: Not Reported Lot no: Not Reported Sect no: 30

St dir cod: Not Reported
St no: 2235

St name: LANGDON FARM St type co: RD Sec add: Not Reported

Sec add no: 0

City: CINCINNATI State code: OH
Zip: 45237
Well loc d: Not Reported
Zone code: Not Reported

 Zone code:
 Not Reported

 Horiz x:
 1415415.03

 Horiz y:
 436500.8

 Horiz datu:
 NAD27

 Horiz acc :
 0

 Horiz acc1:
 0

Horiz ac 1: Not Reported

Vert loc: 631 Vert acc: 0

Vert acc u: Not Reported Latitude: 39.18206 Longitude: -84.45134

Source of : GEOCODE Flowing we: Not Reported

Test rate: 0
Draw down: 0
Draw down: 0
S water le: 0

S water me: Not Reported S water 1: 30-DEC-99

 Cas ht:
 0

 Screen len:
 5

 Total dept:
 21

Date of co: 08-JAN-00 Located in: Not Reported

Assoc rpt: Not Reported Depth to b: 0

Drill year: Not Reported Comments: Not Reported

Well seal: 0

Date added: 07-JAN-02 Added by: DENNIS CRIST Date chang: 30-DEC-99 Changed by: Not Reported

 Screen slo:
 .01

 Screened i:
 16

 Screened 1:
 21

 Sustained :
 0

Attatch st: Not Reported

Screen dia: 0

Screen typ: Not Reported Screen mat: Not Reported

Pump type: Not Reported

Pump capac: 0
Pump set a: 0

Pitless ty: Not Reported Pump inst: Not Reported

Elev sourc: Not Reported

Water leve: 0

Well drill: Not Reported Subcon odh: Not Reported

Site id: OHDM10000004996

C55
ENE OH WELLS OHDM10000004995

ENE 1/8 - 1/4 Mile Higher

Well log n: 919355
Well type: W U version: Not Reported

End user i: 1413 Cnty code: 61 Twp code: 665

Orig owner: Not Reported Orig own 1: BF GOODRICH
Drill type: A Test type: Not Reported
Well use c: M Aquifer ty: SND

Loc map ye: Not Reported Loc area: Not Reported

Loc no: 0

Sub name:Not ReportedSub map ye:Not ReportedSub no:Not ReportedPermit no:Not ReportedSec owner:Not ReportedLot no:Not Reported

Sect no: 30

St dir cod: Not Reported

St no: 2235

St name: LANGDON FARM St type co: RD

Sec add: Not Reported

Sec add no: Not Reporte

City: CINCINNATI State code: OH

Zip: 45237

Flowing we:

Not Reported

Not Reported

Not Reported

Well loc d: Not Reported Zone code: Not Reported Horiz x: 1415415.03 436500.8 Horiz y: NAD27 Horiz datu: Horiz acc: 0 Horiz acc1: 0

Horiz ac 1: Not Reported

Vert loc: 631 Vert acc: 0

Not Reported Vert acc u: 39.18206 Latitude: Longitude: -84.45134

Source of: **GEOCODE**

Test rate: 0 Draw down: 0 Draw down: 0 S water le: 0

S water me: Not Reported S water 1: 30-DEC-99

Cas ht: 0 Screen len: 5 Total dept: 21

08-JAN-00 Date of co: Located in:

Assoc rpt: Not Reported

Depth to b:

Drill year: Not Reported Comments: Not Reported

Well seal:

Date added: 07-JAN-02 Added by: **DENNIS CRIST** 30-DEC-99 Changed by: Date chang: Not Reported

Screen slo: .01 Screened i: 16 21 Screened 1: Sustained: 0

Attatch st: Not Reported

Screen dia:

Not Reported Screen typ: Screen mat: Not Reported

Pump type: Not Reported

Pump capac: 0 Pump set a:

Pitless ty: Not Reported

Pump inst:

Not Reported Elev sourc:

Water leve: 0

Well drill: Not Reported Subcon odh: Not Reported

Site id: OHDM10000004995

OH WELLS OHDM10000004994 **ENE** 1/8 - 1/4 Mile

Higher

Well log n: 919355 Well type: W U version: Not Reported End user i: 1413

Cnty code: 61 Twp code: 665

Orig owner: BF GOODRICH Not Reported Orig own 1: Drill type: Test type: Not Reported Α

Well use c: Aquifer ty: SND

Loc map ye: Not Reported Loc area: Not Reported

Loc no: Sub name: Not Reported Sub map ye: Not Reported

RD

Sub no: Not Reported Permit no: Not Reported Sec owner: Not Reported Lot no: Not Reported

Sect no: 30

St dir cod: Not Reported

St no: 2235

St name: LANGDON FARM St type co:

Sec add: Not Reported

Sec add no: 0

City: CINCINNATI State code: OH

Zip: 45237 Well loc d: Not Rep

Well loc d:

Zone code:

Horiz x:

Horiz y:

Horiz datu:

Horiz acc:

0

Not Reported

1415415.03

436500.8

NAD27

Horiz datu:

NAD27

Horiz ac 1: Not Reported

Vert loc: 631 Vert acc: 0

Vert acc u: Not Reported Latitude: 39.18206 Longitude: -84.45134

Source of: GEOCODE Flowing we: Not Reported

Test rate: 0
Draw down: 0
Draw down: 0
S water le: 0

S water me: Not Reported S water 1: 30-DEC-99

Cas ht: 0
Screen len: 5
Total dept: 21

Date of co: 08-JAN-00 Located in: Not Reported

Assoc rpt : Not Reported

Depth to b: 0

Drill year: Not Reported
Comments: Not Reported

Well seal: 0

Date added: 07-JAN-02 Added by: DENNIS CRIST Date chang: 30-DEC-99 Changed by: Not Reported

 Screen slo:
 .01

 Screened i:
 16

 Screened 1:
 21

 Sustained :
 0

Attatch st: Not Reported

Screen dia: 0

Screen typ: Not Reported Screen mat: Not Reported

Pump type: Not Reported

Pump capac: 0 Pump set a: 0

Pitless ty: Not Reported Pump inst: Not Reported

Elev sourc: Not Reported

Water leve: 0

Well drill: Not Reported Subcon odh: Not Reported

Site id: OHDM10000004994

Map ID Direction Distance

Elevation Database EDR ID Number C57 **OH WELLS** OHDM10000004997 **ENE** 1/8 - 1/4 Mile Higher Well log n: 919355 Well type: W U version: Not Reported End user i: 1413 Cnty code: 61 Twp code: 665 Orig owner: Not Reported Orig own 1: BF GOODRICH Drill type: Test type: Not Reported Well use c: Μ Aquifer ty: SND Not Reported Loc area: Not Reported Loc map ye: Loc no: 0 Sub name: Not Reported Sub map ye: Not Reported Not Reported Permit no: Not Reported Sub no: Not Reported Not Reported Sec owner: Lot no: Sect no: 30 St dir cod: Not Reported St no: 2235 LANGDON FARM RD St name: St type co: Not Reported Sec add: Sec add no: City: CINCINNATI State code: OH Zip: 45237 Well loc d: Not Reported Zone code: Not Reported 1415415.03 Horiz x: 436500.8 Horiz y: Horiz datu: NAD27 0 Horiz acc: Horiz acc1: 0 Horiz ac 1: Not Reported Vert loc: 631 Vert acc: 0 Not Reported Vert acc u: 39.18206 Latitude: Longitude: -84.45134 Source of: **GEOCODE** Flowing we: Not Reported Test rate: 0 Draw down: 0 Draw down: 0 S water le: 0 S water me: Not Reported S water 1: 30-DEC-99 Cas ht: 0

Located in:

 Cas ht:
 0

 Screen len:
 5

 Total dept:
 21

Date of co: 08-JAN-00

Assoc rpt : Not Reported

Depth to b: 0

Drill year: Not Reported Comments: Not Reported

Well seal: 0

Date added:07-JAN-02Added by:DENNIS CRISTDate chang:30-DEC-99Changed by:Not Reported

Not Reported

 Screen slo:
 .01

 Screened i:
 16

 Screened 1:
 21

 Sustained :
 0

Attatch st: Not Reported

Screen dia: 0

Screen typ: Not Reported Screen mat: Not Reported

Pump type: Not Reported

Pump capac: 0

Pump set a: 0

Pitless ty: Not Reported Pump inst: Not Reported

Elev sourc: Not Reported

Water leve: 0

Well drill: Not Reported Subcon odh: Not Reported

Site id: OHDM10000004997

C58
ENE OH WELLS OHDM1000005000
1/8 - 1/4 Mile
Higher

Well log n: 919355

Well type : U version: Not Reported

End user i: 1413 Cnty code: 61 Twp code: 665

Orig owner: Not Reported Orig own 1: BF GOODRICH

 Drill type:
 A
 Test type :
 Not Reported

 Well use c:
 M
 Aquifer ty:
 SND

Loc map ye: Not Reported Loc area: Not Reported

Loc no: 0

Sub name:Not ReportedSub map ye:Not ReportedSub no:Not ReportedPermit no:Not ReportedSec owner:Not ReportedLot no:Not Reported

Sect no: 30

St dir cod: Not Reported

St no: 2235

St name: LANGDON FARM St type co: RD

Sec add: Not Reported

Sec add no: 0

City: CINCINNATI State code: OH

 Zip:
 45237

 Well loc d:
 Not Reported

 Zone code:
 Not Reported

 Horiz x:
 1415415.03

 Horiz y:
 436500.8

 Horiz datu:
 NAD27

Horiz acc : 0
Horiz acc1: 0
Horiz acc1: Net Percette

Horiz ac 1: Not Reported

Vert loc: 631 Vert acc: 0

Vert acc u: Not Reported Latitude: 39.18206 Longitude: -84.45134

Source of: GEOCODE Flowing we: Not Reported

Test rate: 0
Draw down: 0
Draw down: 0
S water le: 0

S water me: Not Reported S water 1: 30-DEC-99

Cas ht: 0

Screen len: 5 Total dept: 21

Date of co: 08-JAN-00 Located in: Not Reported

Assoc rpt: Not Reported

Depth to b: 0

Drill year: Not Reported Comments: Not Reported

Well seal:

07-JAN-02 **DENNIS CRIST** Date added: Added by: 30-DEC-99 Changed by: Not Reported Date chang: Screen slo: .01

Screened i: 16 Screened 1: 21 Sustained: 0

Attatch st: Not Reported

Screen dia: 0

Screen typ: Not Reported Not Reported Pump type:

Pump capac: 0

Pump set a: 0 Pitless ty: Not Reported

Elev sourc: Not Reported

Water leve:

Well drill: Subcon odh: Not Reported Not Reported

Site id: OHDM1000005000

61

C59 **OH WELLS** OHDM10000004999

Twp code:

Screen mat:

Pump inst:

Not Reported

Not Reported

665

ENE 1/8 - 1/4 Mile Higher

Cnty code:

Well log n: 919355 Well type: W U version: Not Reported

End user i: 1413

BF GOODRICH Orig owner: Not Reported Orig own 1: Drill type: Α Test type: Not Reported Well use c: Aquifer ty: SND М

Loc map ye: Not Reported Loc area: Not Reported

Loc no: Sub name: Not Reported Sub map ye: Not Reported Sub no: Not Reported Not Reported Permit no: Sec owner: Not Reported Lot no: Not Reported Sect no: 30

St dir cod: Not Reported

2235

St no: LANGDON FARM St name:

RD St type co:

Sec add: Not Reported

Sec add no:

CINCINNATI State code: ОН City:

Zip: 45237 Well loc d: Not Reported Zone code: Not Reported Horiz x: 1415415.03 Horiz y: 436500.8 NAD27 Horiz datu: Horiz acc: 0

Horiz acc1:

Not Reported Horiz ac 1:

Vert loc: 631 Vert acc: 0

Vert acc u: Not Reported
Latitude: 39.18206
Longitude: -84.45134
Source of: GEOCODE

Source of : GEOCODE Flowing we: Not Reported

Test rate: 0
Draw down: 0
Draw down: 0
S water le: 0

S water me: Not Reported S water 1: 30-DEC-99

 Cas ht:
 0

 Screen len:
 5

 Total dept:
 21

Date of co: 08-JAN-00 Located in: Not Reported

Assoc rpt: Not Reported Depth to b: 0

Drill year: Not Reported Comments: Not Reported

Well seal: 0

Date added: 07-JAN-02 Added by: DENNIS CRIST Date chang: 30-DEC-99 Changed by: Not Reported

 Screen slo:
 .01

 Screened i:
 16

 Screened 1:
 21

 Sustained :
 0

Attatch st: Not Reported

Screen dia: 0

Screen typ: Not Reported Screen mat: Not Reported

Pump type: Not Reported

Pump capac: 0
Pump set a: 0

Pitless ty: Not Reported Pump inst: Not Reported

Elev sourc: Not Reported

Water leve: 0

Well drill: Not Reported Subcon odh: Not Reported

Site id: OHDM10000004999

C60
ENE OH WELLS OHDM1000004998

1/8 - 1/4 Mile Higher

 Well log n:
 919355

 Well type:
 W
 U version:
 Not Reported

End user i: 1413 Cnty code: 61 Twp code: 665

Orig owner: Not Reported Orig own 1: BF GOODRICH
Drill type: A Test type: Not Reported
Well use c: M Aquifer ty: SND

Loc map ye: Not Reported Loc area: Not Reported

Loc no: 0

Sub name:Not ReportedSub map ye:Not ReportedSub no:Not ReportedPermit no:Not ReportedSec owner:Not ReportedLot no:Not Reported

Sect no: 30

St dir cod: Not Reported

St no: 2235

St name: LANGDON FARM St type co: RD

Sec add: Not Reported

Sec add no:

City: CINCINNATI State code: OH

Zip: 45237

Well loc d: Not Reported Zone code: Not Reported Horiz x: 1415415.03 436500.8 Horiz y: NAD27 Horiz datu: Horiz acc: 0 Horiz acc1: 0

Horiz ac 1: Not Reported

Vert loc: 631 Vert acc: 0

Not Reported Vert acc u: 39.18206 Latitude: Longitude: -84.45134

Source of: **GEOCODE** Flowing we:

Test rate: 0 Draw down: 0 Draw down: 0 S water le: 0

S water me: Not Reported S water 1: 30-DEC-99

Cas ht: 0 Screen len: 5 Total dept: 21

08-JAN-00 Date of co: Located in: Not Reported

Assoc rpt: Not Reported

Depth to b:

Drill year: Not Reported Comments: Not Reported

Well seal:

Date added: 07-JAN-02 Added by: **DENNIS CRIST** Changed by: 30-DEC-99 Date chang: Not Reported

Screen slo: .01 Screened i: 16 21 Screened 1: Sustained: 0

Attatch st: Not Reported

Screen dia:

Not Reported Screen typ: Screen mat: Not Reported

Pump type: Not Reported

Pump capac: 0 Pump set a:

Pitless ty:

Not Reported Pump inst: Not Reported

Not Reported Elev sourc:

Water leve: 0

Well drill: Not Reported Subcon odh: Not Reported

Site id: OHDM10000004998

OH WELLS OHD700000298490 1/8 - 1/4 Mile

Higher

Well log n: 919355 Well type: WATER WELL U version: Not Reported

End user i: 1413 Cnty code: 61 Twp code: 665

Orig owner: BF GOODRICH Not Reported Orig own 1: Drill type: **AUGER** Test type: Not Reported Well use c: **MONITOR** Aquifer ty: SAND Loc map ye: Not Reported Loc area: Not Reported

Loc no:

Sub name: Not Reported Sub map ye: Not Reported

Not Reported

Sub no: Not Reported Permit no: Not Reported Sec owner: Not Reported Lot no: Not Reported

Sect no: 30

St dir cod: Not Reported

St no: 2235

St name: LANGDON FARM St type co: RD

Sec add: Not Reported

Sec add no: 0

City: CINCINNATI State code: OH

 Zip:
 45237

 Zone code:
 Not Reported

 Horiz x:
 1415415.03

 Horiz y:
 436500.8

 Horiz datu:
 NAD27

Horiz datu: NA Horiz acc : 0 Horiz acc1: 0

Horiz ac 1: Not Reported

Vert loc: 631 Vert acc: 0

Vert acc u: Not Reported Latitude: 39.18206
Longitude: -84.45134

Source of: GEOCODE Flowing we: Not Reported

Test rate: 0
Draw down: 0
Draw down: 0
S water le: 0

S water me: Not Reported S water 1: 18991230

Cas ht: 0
Screen len: 5
Total dept: 21

Date of co: 20000108 Located in: Not Reported

Assoc rpt : Not Reported

Depth to b: 0

Drill year: Not Reported

Well seal: 0

Date added: 20020107 Added by: DENNIS CRIST Date chang: 18991230 Changed by: Not Reported

 Screen slo:
 .01

 Screened i:
 16

 Screened 1:
 21

 Sustained :
 0

Attatch st: Not Reported

Screen dia: 0

Screen typ: Not Reported Screen mat: Not Reported

Pump type: Not Reported

Pump capac: 0
Pump set a: 0

Pitless ty: Not Reported Pump inst : Not Reported

Elev sourc: Not Reported

Water leve: 0

Well drill: Not Reported Subcon odh: Not Reported

Site id: OHD700000298490

C62 ENE 1/8 - 1/4 Mile Higher

OH WELLS OHD700000321528

Well log n: 985097

Well type: WATER WELL U version: Not Reported

End user i: 4128

Cnty code: 61 Twp code: 665

NPEC INC. Orig owner: Not Reported Orig own 1: Drill type: Not Reported Test type: Not Reported Well use c: Not Reported Aquifer ty: Not Reported Loc map ye: Not Reported Loc area: Not Reported

Loc no:

Not Reported Not Reported Sub name: Sub map ye: Sub no: Not Reported Permit no: Not Reported Sec owner: Not Reported Lot no: Not Reported

Sect no: 35

St dir cod: Not Reported St no: 2235

LANGDON FARM St name: St type co:

Sec add: Not Reported

Sec add no: 0

CINCINNATI OH City: State code:

Zip: 45237

Zone code: Not Reported Horiz x: 1415415.03 Horiz y: 436500.8 NAD27 Horiz datu: Horiz acc: 0 Horiz acc1:

Horiz ac 1: Not Reported

Vert loc: 631 Vert acc: 0

Not Reported Vert acc u: 39.18206 Latitude: Longitude: -84.45134

GEOCODE Not Reported Source of: Flowing we:

Test rate: 0 Draw down: 0 Draw down: 0 S water le:

S water me: Not Reported

S water 1: 18991230 Cas ht: 0

Screen len: 2 Total dept: 33

20050302 Date of co: Located in: Not Reported

Assoc rpt: Not Reported

Depth to b: 0

Drill year: Not Reported

Well seal:

BROWN,CLEVE Date added: 20050602 Added by: 18991230 Changed by: Not Reported Date chang:

Screen slo: 0 Screened i: 30 32 Screened 1: Sustained: 0

Attatch st: Not Reported

Screen dia: 0

Screen typ: Not Reported Screen mat: Not Reported

Pump type: Not Reported

Pump capac: 0 Pump set a: 0 RD

Pitless ty: Not Reported Pump inst: Not Reported

Elev sourc: Not Reported

Water leve: 0

Well drill: Not Reported Subcon odh: Not Reported

Site id: OHD700000321528

D63
NNW FED USGS USGS40000952410

1/4 - 1/2 Mile Lower

Org. Identifier: USGS-OH

Formal name: USGS Ohio Water Science Center

Monloc Identifier: USGS-391115084273501

Monloc name: H-155 MIAM NAWQA LUS WELL BVAS URB-30 CINCINNATI

Monloc type: Well: Test hole not completed as a well

Monloc desc: HOLE PLUGGED AND ABANDONED 9-13-2001

05090203 Huc code: Drainagearea value: Not Reported Contrib drainagearea: Drainagearea Units: Not Reported Not Reported Contrib drainagearea units: Not Reported 39.1874472 Latitude: Longitude: -84.4596722 Sourcemap scale: 24000 Horiz Acc measure: Horiz Acc measure units: seconds

Horiz Collection method: Global positioning system (GPS), uncorrected

Horiz coord refsys: NAD83 Vert measure val: 560 Vert measure units: 560 Vert measure val: 5

Vert accmeasure units: feet

Vertcollection method: Interpolated from topographic map

Vert coord refsys: NGVD29 Countrycode: US

Aquifername: Sand and gravel aquifers (glaciated regions)

Formation type: Outwash

Aquifer type: Unconfined single aquifer

Construction date: 20010913 Welldepth: Not Reported

Welldepth units: Not Reported Wellholedepth: 43

Wellholedepth units: ft

Ground-water levels, Number of Measurements: 0

D64
NW OH WELLS OHD700000301828

1/2 - 1 Mile Lower

Well log n: 933330
Well type: WATER WELL U version: Not Reported

End user i: 2637 Cnty code: 61 Twp code:

Cnty code: 61 Twp code: 583

Orig owner: Not Reported Orig own 1: US GEO SURVEY

Drill type: Not Reported Test type: Not Reported

Drill type: Not Reported Test type: Not Reported Well use c: Not Reported Aquifer ty: Not Reported Loc map ye: Not Reported Loc area: Not Reported

Loc no: 0

Sub name:Not ReportedSub map ye:Not ReportedSub no:Not ReportedPermit no:Not ReportedSec owner:Not ReportedLot no:Not Reported

Sect no: 0

St dir cod: Not Reported

St no: 1908

St name: SEYMOUR St type co: AVE

Sec add: Not Reported

Sec add no: 0

City: CINCINNATI State code: OH

Zip: 45237

Flowing we:

Not Reported

 Zone code:
 Not Reported

 Horiz x:
 1412806.33

 Horiz y:
 438448.03

 Horiz datu:
 NAD27

 Horiz acc :
 0

 Horiz acc1:
 0

Horiz ac 1: Not Reported

Vert loc: 580

Vert acc: 0

Vert acc u: Not Reported
Latitude: 39.18725
Longitude: -84.46069
Source of: GEOCODE

Source of : GEOCODE

Test rate: 0
Draw down: 0
Draw down: 0
S water le: 0

S water me: Not Reported S water 1: 18991230

 Cas ht:
 0

 Screen len:
 0

 Total dept:
 43

Date of co: 20010913 Located in: Not Reported

Assoc rpt : Not Reported

Depth to b: 0

Drill year: Not Reported

Well seal: 0

Date added: 20030113 Added by: BROWN,CLEVE Date chang: 18991230 Changed by: Not Reported

 Screen slo:
 0

 Screened i:
 0

 Screened 1:
 0

 Sustained :
 0

Attatch st: Not Reported

Screen dia: 0

Screen typ: Not Reported Screen mat: Not Reported

Pump type: Not Reported

Pump capac: 0

Pump set a: 0

Pitless ty: Not Reported Pump inst : Not Reported

Elev sourc: Not Reported

Water leve: 0

Well drill: Not Reported Subcon odh: Not Reported

Site id: OHD700000301828

D65

NW OH WELLS
1/2 - 1 Mile
Lower

Well log n: 996816

Well type: WATER WELL U version: Not Reported

End user i: 1407
Cnty code: 61 Twp code: 2770

Orig owner: Not Reported Orig own 1: SHELL Drill type: **AUGER** Test type: Not Reported **MONITOR** Well use c: Aquifer ty: Not Reported Loc map ye: Not Reported Loc area: Not Reported

Loc no: 0

Sub name: Not Reported Sub map ye: Not Reported

OHD700000123653

St type co:

Located in:

AVE

18991230

Not Reported

Sub no: Not Reported Permit no: Not Reported Sec owner: Not Reported Lot no: Not Reported

Sect no: 0

St dir cod: Not Reported St no: 1900 St name: SEYMOUR

Sec add: Not Reported

Sec add no: 0

City: CINCINNATI State code: OH

Zip: Not Reported
Zone code: Not Reported
Horiz x: 1412751.95
Horiz y: 438554.86
Horiz datu: Not Reported

Horiz acc: 0 Horiz acc1: 0

Horiz ac 1: Not Reported

Vert loc: 578 Vert acc: 0

Vert acc u: Not Reported Latitude: 39.18754
Longitude: -84.46089

Source of : Not Reported Flowing we: Not Reported

Test rate: 0
Draw down: 0
Draw down: 0
S water le: 0

S water me: Not Reported S water 1:

Cas ht: 0
Screen len: 15
Total dept: 30

Date of co: 20051014

Assoc rpt: Not Reported

Depth to b: 0

Drill year: Not Reported

Well seal: 0

Date added: 20060124 Added by: DENNIS CRIST Date chang: 18991230 Changed by: Not Reported Screen slo: .01

Screened i: 15
Screened 1: 30
Sustained: 0

Attatch st: Not Reported

Screen dia: 0

Screen typ: Not Reported Screen mat: Not Reported

Pump type: Not Reported

Pump capac: 0 Pump set a: 0

Pitless ty: Not Reported Pump inst : Not Reported

Elev sourc: Not Reported

Water leve: 0

Well drill: Not Reported Subcon odh: Not Reported

Site id: OHD700000123653

D66 NNW 1/2 - 1 Mile Lower

OH WELLS OHDM10000005111

Well log n: 2002833

Well type: U version: Not Reported

End user i: 1407

Cnty code:61Twp code:583Orig owner:Not ReportedOrig own 1:SHELLDrill type:ATest type :Not Reported

Well use c: M Aquifer ty: CLA

Loc map ye: Not Reported Loc area: Not Reported

Loc no:

Sub name:Not ReportedSub map ye:Not ReportedSub no:Not ReportedPermit no:Not ReportedSec owner:Not ReportedLot no:Not Reported

Sect no: 0

St dir cod: Not Reported

St no: 1900

St name: SEYMOUR St type co: AVE

Sec add: Not Reported

Sec add no: 0

City: CINCINNATI State code: OH

Zip: Not Reported Well loc d: Not Reported

Zone code: S

Horiz x: 1412770.85
Horiz y: 438641.88
Horiz datu: NAD27
Horiz acc : 0
Horiz acc1: 0

Horiz ac 1: Not Reported

Vert loc: 567 Vert acc: 0

Vert acc u: Not Reported Latitude: 39.18778
Longitude: -84.46083

Source of : GLOBAL POSITIONING SYSTEMFlowing we:

Test rate: 0
Draw down: 0
Draw down: 0
S water le: 0

S water me: Not Reported S water 1: 30-DEC-99

 Cas ht:
 0

 Screen len:
 10

 Total dept:
 22

Date of co: 14-APR-06 Located in: Not Reported

Assoc rpt: N Depth to b: 0

Drill year: Not Reported Comments: Not Reported

Well seal: 0

Date added: 30-DEC-99 Added by: Not Reported Date chang: 15-AUG-06 Changed by: Not Reported

 Screen slo:
 .01

 Screened i:
 22

 Screened 1:
 12

 Sustained :
 0

Attatch st: Not Reported

Screen dia: 2

Screen typ: MACHINE SLOTTED Screen mat: PVC

Pump type: Not Reported

Pump capac: 0 Pump set a: 0 Ν

Pitless ty: Not Reported Pump inst : Not Reported

Elev sourc: Not Reported

Water leve: 0

Well drill: Not Reported Subcon odh: Not Reported

Site id: OHDM10000005111

D67
NNW OH WELLS OHDM1000005112

1/2 - 1 Mile Lower

Vert loc:

Vert acc:

 Well log n:
 2002833

 Well type:
 W
 U version:
 Not Reported

Well type: W U version: Not Report End user i: 1407

Cnty code:61Twp code:583Orig owner:Not ReportedOrig own 1:SHELLDrill type:ATest type :Not Reported

Well use c: M Aquifer ty: CLA

Loc map ye: Not Reported Loc area: Not Reported

Loc no: 0

Sub name:Not ReportedSub map ye:Not ReportedSub no:Not ReportedPermit no:Not ReportedSec owner:Not ReportedLot no:Not Reported

Sect no: 0
St dir cod: Not Reported

St no: 1900

St name: SEYMOUR St type co: AVE

Sec add: Not Reported

Sec add no: 0
City: CINCINNATI State code: OH

Zip: Not Reported

Well loc d: Not Reported

Zone code: S
Horiz x: 1412770.85
Horiz y: 438641.88

 Horiz datu:
 NAD27

 Horiz acc :
 0

 Horiz acc1:
 0

 Horiz ac 1:
 Not Reported

567 0

Vert acc u: Not Reported
Latitude: 39.18778

Longitude: -84.46083

Source of : GLOBAL POSITIONING SYSTEMFlowing we: N
Test rate: 0
Draw down: 0

 Draw down :
 0

 S water le:
 0

 S water me:
 Not Reported
 S water 1:
 30-DEC-99

Cas ht: 0
Screen len: 10

Total dept: 22
Date of co: 14-APR-06 Located in: Not Reported

Assoc rpt : N

Depth to b: 0
Drill year: Not Reported

Comments: Not Reported
Well seal: 0
Date added: 30-DEC-99 Added by: Not Reported

Date added: 30-DEC-99 Added by: Not Reported Date chang: 15-AUG-06 Changed by: Not Reported

PVC

OH WELLS

OHD700000339634

 Screen slo:
 .01

 Screened i:
 22

 Screened 1:
 12

 Sustained :
 0

Attatch st: Not Reported

Screen dia: 2

Screen typ: MACHINE SLOTTED Screen mat:

Pump type: Not Reported

Pump capac: 0

Pump set a: 0

Pitless ty: Not Reported Pump inst: Not Reported

Elev sourc: Not Reported

Water leve: 0

Well drill: Not Reported Subcon odh: Not Reported

Site id: OHDM10000005112

D68 NNW 1/2 - 1 Mile Lower

Well log n: 2002833

Well type: WATER WELL U version: Not Reported

End user i: 1407

Cnty code: 61 Twp code: 583 SHELL Orig owner: Not Reported Orig own 1: Drill type: AUGER Test type: Not Reported Well use c: **MONITOR** Aquifer ty: CLA

Loc map ye: Not Reported Loc area: Not Reported

Loc no: 0

Sub name:Not ReportedSub map ye:Not ReportedSub no:Not ReportedPermit no:Not ReportedSec owner:Not ReportedLot no:Not Reported

Sect no: 0

St dir cod: Not Reported

St no: 1900

St name: SEYMOUR St type co: AVE

Sec add: Not Reported

Sec add no: 0

City: CINCINNATI State code: OH

Zip: Not Reported

Zone code: S

Horiz x: 1412770.85
Horiz y: 438641.88
Horiz datu: NAD27
Horiz acc : 0
Horiz acc1: 0

Horiz ac 1: Not Reported

Vert loc: 567 Vert acc: 0

Vert acc u: Not Reported Latitude: 39.18778 Longitude: -84.46083

Source of: GLOBAL POSITIONING SYSTEMFlowing we: N

Test rate: 0
Draw down: 0
Draw down: 0
S water le: 0

S water me: Not Reported S water 1: 18991230

Cas ht: 0

Screen len: 10 Total dept: 22

20060414 Date of co: Located in: Not Reported

Assoc rpt: Ν Depth to b: 0

Drill year: Not Reported

Well seal: 0

18991230 Date added: Added by: Not Reported Date chang: 20060815 Changed by: Not Reported

Screen slo: .01 Screened i: 22 Screened 1: 12 Sustained: 0

Attatch st: Not Reported

2

Screen dia:

MACHINE SLOTTED PVC Screen typ: Screen mat:

Pump type: Not Reported

Pump capac: 0 Pump set a: 0

Pitless ty: Not Reported Pump inst: Not Reported

Elev sourc: Not Reported

Water leve:

Well drill: Not Reported Subcon odh: Not Reported

OHD700000339634 Site id:

E69 **OH WELLS** OHDM1000005247 North

1/2 - 1 Mile Lower

> Well log n: 2036481 Well type: W U version: Not Reported

End user i: 4225 Cnty code: 61 Twp code:

TRC ENVIRONMENTAL Orig owner: Not Reported Orig own 1:

Drill type: DP Test type: В Well use c: Μ Aquifer ty: SIS

Loc map ye: Not Reported Loc area: Not Reported

Loc no: Sub name: Not Reported Sub map ye: Not Reported Sub no: Not Reported Permit no: Not Reported Sec owner: Not Reported Not Reported Lot no:

Sect no:

St dir cod: Not Reported St no: 6433

St name: WIEHE St type co: RD

Sec add: Not Reported

Sec add no:

City: CINCINNATI State code: OH 45237 Zip: MW-1 Well loc d:

Zone code: Not Reported 1414893.16 Horiz x: Horiz y: 439244.33 Horiz datu: NAD83

Horiz acc: 0 Horiz acc1: 0

Horiz ac 1: Not Reported

Vert loc: 610 Vert acc: 0

Vert acc u: Not Reported Latitude: 39.18956 Longitude: -84.45339 **GEOCODE**

Source of: Flowing we: Ν

Test rate: 0 Draw down: 0 Draw down: 0 S water le: 0 Τ

05-JAN-12 S water 1: S water me:

0 Cas ht: Screen len: 10 Total dept: 28

Date of co: 05-JAN-12 Located in: Not Reported

Assoc rpt: Ν 0 Depth to b:

Drill year: Not Reported Comments: Not Reported

Well seal: 0

Date added: 30-DEC-99 Added by: Not Reported 30-DEC-99 Date chang: Changed by: Not Reported

Screen slo: .01 Screened i: 18 Screened 1: 28 Sustained: 0

Attatch st: Not Reported

Screen dia:

MACHINE SLOTTED PVC Screen typ: Screen mat:

Not Reported Pump type:

Pump capac: Pump set a:

Pump inst: Pitless ty: Not Reported Not Reported

Elev sourc: Not Reported

Water leve: 0

Well drill: Subcon odh: Not Reported Not Reported

Site id: OHDM10000005247

E70 **OH WELLS** OHDM10000005248

North 1/2 - 1 Mile Lower

> 2036481 Well log n: Well type: U version: W Not Reported

End user i: 4225 Cnty code: 61 Twp code: 665

Orig owner: TRC ENVIRONMENTAL Not Reported Orig own 1:

Drill type: DP Test type: Well use c: Μ Aquifer ty: SIS

Loc map ye: Not Reported Loc area: Not Reported

Loc no: 0

Not Reported Not Reported Sub name: Sub map ye: Sub no: Not Reported Permit no: Not Reported Not Reported Not Reported Sec owner: Lot no:

Sect no:

Sec add no:

St dir cod: Not Reported

6433 St no: St name: WIEHE RD St type co:

Sec add: Not Reported

City: CINCINNATI State code: OH Zip: 45237

 Well loc d:
 MW-1

 Zone code:
 Not Reported

 Horiz x:
 1414893.16

 Horiz y:
 439244.33

 Horiz datu:
 NAD83

 Horiz acc :
 0

 Horiz acc1:
 0

Horiz ac 1: Not Reported

Vert loc: 610 Vert acc: 0

Vert acc u: Not Reported Latitude: 39.18956 Longitude: -84.45339

Source of : GEOCODE Flowing we: N

Test rate: 0
Draw down: 0
Draw down: 0
S water le: 0

S water me: T S water 1: 05-JAN-12

 Cas ht:
 0

 Screen len:
 10

 Total dept:
 28

Date of co: 05-JAN-12 Located in: Not Reported

Assoc rpt: N
Depth to b: 0

Drill year: Not Reported Comments: Not Reported

Well seal: 0

Date added: 30-DEC-99 Added by: Not Reported Date chang: 30-DEC-99 Changed by: Not Reported

 Screen slo:
 .01

 Screened i:
 18

 Screened 1:
 28

 Sustained :
 0

Attatch st: Not Reported

Screen dia: 2

Screen typ: MACHINE SLOTTED Screen mat: PVC

Pump type: Not Reported

Pump capac: 0

Pump set a: 0

Pitless ty: Not Reported Pump inst: Not Reported

Elev sourc: Not Reported

Water leve: 0

Well drill: Not Reported Subcon odh: Not Reported

Site id: OHDM10000005248

E71
North OH WELLS OHDM1000005249

1/2 - 1 Mile Lower

 Well log n:
 2036481

 Well type:
 W
 U version:
 Not Reported

End user i: 4225 Cnty code: 61 Twp

Cnty code: 61 Twp code: 665
Orig owner: Not Reported Orig own 1: TRC ENVIRO

Orig owner: Not Reported Orig own 1: TRC ENVIRONMENTAL Drill type: DP Test type : B

Well use c: M Aquifer ty: SIS

Loc map ye: Not Reported Loc area: Not Reported

Loc no: 0

Sub name: Not Reported Sub map ye: Not Reported

Sub no: Not Reported Permit no: Not Reported Sec owner: Not Reported Lot no: Not Reported

Sect no: 0

St dir cod: Not Reported St no: 6433

St name: WIEHE St type co: RD

Sec add: Not Reported

Sec add no: 0

City: CINCINNATI State code: OH

 Zip:
 45237

 Well loc d:
 MW-1

 Zone code:
 Not Reported

 Horiz x:
 1414893.16

 Horiz y:
 439244.33

 Horiz datu:
 NAD83

Horiz acc1: 0
Horiz acc1: 0

Horiz ac 1: Not Reported Vert loc: 610

Vert acc: 610

Vert acc u: Not Reported Latitude: 39.18956
Longitude: -84.45339

Source of : GEOCODE Flowing we: N

 Test rate:
 0

 Draw down:
 0

 Draw down:
 0

 S water le:
 0

 S water me:
 T

S water me: T S water 1: 05-JAN-12

Cas ht: 0
Screen len: 10
Total dept: 28

Date of co: 05-JAN-12 Located in: Not Reported

Assoc rpt: N
Depth to b: 0

Drill year: Not Reported Comments: Not Reported

Well seal:

Date added: 30-DEC-99 Added by: Not Reported Date chang: 30-DEC-99 Changed by: Not Reported

 Screen slo:
 .01

 Screened i:
 18

 Screened 1:
 28

 Sustained :
 0

Attatch st: Not Reported

Screen dia: 2

Screen typ: MACHINE SLOTTED Screen mat: PVC

Pump type: Not Reported

Pump capac: 0 Pump set a: 0

Pitless ty: Not Reported Pump inst: Not Reported

Elev sourc: Not Reported

Water leve: 0

Well drill: Not Reported Subcon odh: Not Reported

Site id: OHDM10000005249

Map ID Direction Distance

Elevation Database EDR ID Number

E72
North
OH WELLS OHDM1000005244

1/2 - 1 Mile Lower

Well log n: 2036481

Well type: W U version: Not Reported End user i: 4225

Cnty code: 61 Twp code: 665

Orig owner: Not Reported Orig own 1: TRC ENVIRONMENTAL

Drill type: DP Test type: B
Well use c: M Aquifer ty: SIS

Well use c: M Aquifer ty: SIS
Loc map ye: Not Reported Loc area: Not Reported

Loc no: 0
Sub name: Not Reported Sub map ye: Not Reported

Sub no: Not Reported Permit no: Not Reported Sec owner: Not Reported Lot no: Not Reported Sect no: 0

St dir cod: Not Reported
St no: 6433

St name: WIEHE St type co: RD

Sec add: Not Reported

Sec add no: 0

 City:
 CINCINNATI
 State code:
 OH

 Zip:
 45237

 Well loc d:
 MW-1

Zone code: Not Reported
Horiz x: 1414893.16
Horiz y: 439244.33
Horiz datu: NAD83
Horiz acc : 0

Horiz acc1: 0

Horiz ac 1: Not Reported

 Vert loc:
 610

 Vert acc:
 0

 Vert acc u:
 Not Reported

 Latitude:
 39.18956

 Longitude:
 -84.45339

Source of : GEOCODE Flowing we: N

Test rate: 0
Draw down: 0
Draw down: 0

S water le: 0
S water me: T S water 1: 05-JAN-12

 Cas ht:
 0

 Screen len:
 10

 Total dept:
 28

Date of co: 05-JAN-12 Located in: Not Reported

Assoc rpt: N
Depth to b: 0

Drill year: Not Reported Comments: Not Reported

Well seal: 0

Date added: 30-DEC-99 Added by: Not Reported Date chang: 30-DEC-99 Changed by: Not Reported

Pump inst:

U version:

PVC

Not Reported

OH WELLS

Not Reported

OHDM10000005245

 Screen slo:
 .01

 Screened i:
 18

 Screened 1:
 28

 Sustained :
 0

Attatch st: Not Reported

Screen dia: 2

Screen typ: MACHINE SLOTTED Screen mat:

Pump type: Not Reported

Pump capac: 0

Pump set a: 0

Pitless ty: Not Reported

Elev sourc: Not Reported

Water leve: 0

Well drill: Not Reported Subcon odh: Not Reported

Site id: OHDM10000005244

E73 North 1/2 - 1 Mile Lower

Well log n: 2036481

Well type: W

End user i: 4225

Cnty code: 61 Twp code: 6

Orig owner: Not Reported Orig own 1: TRC ENVIRONMENTAL

Drill type: DP Test type: B
Well use c: M Aquifer ty: SIS

Loc map ye: Not Reported Loc area: Not Reported

Loc no: 0

Sub name:Not ReportedSub map ye:Not ReportedSub no:Not ReportedPermit no:Not ReportedSec owner:Not ReportedLot no:Not Reported

Sect no: 0

St dir cod: Not Reported

St no: 6433

St name: WIEHE St type co: RD

Sec add: Not Reported

Sec add no: 0

City: CINCINNATI State code: OH

Zip: 45237 Well loc d: MW-1

 Zone code:
 Not Reported

 Horiz x:
 1414893.16

 Horiz y:
 439244.33

 Horiz datu:
 NAD83

 Horiz acc :
 0

 Horiz acc1:
 0

Horiz ac 1: Not Reported

Vert loc: 610 Vert acc: 0

Vert acc u: Not Reported Latitude: 39.18956 Longitude: -84.45339

Source of : GEOCODE Flowing we: N

Test rate: 0
Draw down: 0
Draw down: 0
S water le: 0

S water me: T S water 1: 05-JAN-12

Cas ht: 0

Screen len: 10 Total dept: 28

Date of co: 05-JAN-12 Located in: Not Reported

Assoc rpt: Ν Depth to b: 0

Drill year: Not Reported Comments: Not Reported

Well seal:

30-DEC-99 Date added: Added by: Not Reported 30-DEC-99 Changed by: Not Reported Date chang:

Screen slo: .01 Screened i: 18 Screened 1: 28 Sustained: 0

Attatch st: Not Reported

Screen dia: 2

MACHINE SLOTTED Screen typ: Screen mat: PVC

Not Reported Pump type:

Pump capac: Pump set a: 0

Pitless ty: Not Reported Pump inst: Not Reported

Elev sourc: Not Reported

Water leve:

Well drill: Subcon odh: Not Reported Not Reported

Site id: OHDM10000005245

E74 North 1/2 - 1 Mile Lower

U version:

Twp code:

Well log n: 2036481 Well type: W End user i: 4225

Cnty code: 61

Orig owner: TRC ENVIRONMENTAL Not Reported Orig own 1:

Drill type: DP Test type: В Well use c: Μ Aquifer ty: SIS

Loc map ye: Not Reported Loc area: Not Reported Loc no:

Sub name: Not Reported Sub map ye: Not Reported Sub no: Not Reported Not Reported Permit no: Sec owner: Not Reported Lot no: Not Reported Sect no:

St dir cod: Not Reported

St no: 6433

WIEHE St name:

RD St type co: Sec add: Not Reported

Sec add no:

CINCINNATI City:

State code: ОН 45237

Zip: Well loc d: MW-1 Zone code: Not Reported Horiz x: 1414893.16 Horiz y: 439244.33 NAD83 Horiz datu:

Horiz acc: 0 Horiz acc1:

Not Reported Horiz ac 1:

Vert loc: 610 Vert acc: 0

OH WELLS

Not Reported

665

OHDM10000005246

Vert acc u: Not Reported
Latitude: 39.18956
Longitude: -84.45339
Source of: GEOCODE

Source of: GEOCODE Flowing we: N

Test rate: 0
Draw down: 0
Draw down: 0
S water le: 0
S water me: T

S water me: T S water 1: 05-JAN-12

 Cas ht:
 0

 Screen len:
 10

 Total dept:
 28

Date of co: 05-JAN-12 Located in: Not Reported

Assoc rpt: N Depth to b: 0

Drill year: Not Reported Comments: Not Reported

Well seal: 0

Date added: 30-DEC-99 Added by: Not Reported Date chang: 30-DEC-99 Changed by: Not Reported

 Screen slo:
 .01

 Screened i:
 18

 Screened 1:
 28

 Sustained :
 0

Attatch st: Not Reported

Screen dia: 2

Screen typ: MACHINE SLOTTED Screen mat: PVC

Pump type: Not Reported

Pump capac: 0
Pump set a: 0

Pitless ty: Not Reported Pump inst: Not Reported

Elev sourc: Not Reported

Water leve: 0

Well drill: Not Reported Subcon odh: Not Reported

Site id: OHDM10000005246

E75
North
OH WELLS OHDM10000005253
1/2 - 1 Mile

Lower
Well log n: 2036481

Well type: W U version: Not Reported

End user i: 4225 Cnty code: 61 Twp code: 665

Orig owner: Not Reported Orig own 1: TRC ENVIRONMENTAL

Loc map ye: Not Reported Loc area: Not Reported

Loc no: 0

Sub name:Not ReportedSub map ye:Not ReportedSub no:Not ReportedPermit no:Not ReportedSec owner:Not ReportedLot no:Not Reported

Sect no: 0

St dir cod: Not Reported

St no: 6433

St name: WIEHE St type co: RD

Sec add: Not Reported

Sec add no: 0

City: CINCINNATI State code: OH

Zip: 45237

Well loc d: MW-1 Zone code: Not Reported Horiz x: 1414893.16 439244.33 Horiz y: NAD83 Horiz datu: Horiz acc: 0 Horiz acc1: 0

Horiz ac 1: Not Reported

610 Vert loc: Vert acc: 0

Not Reported Vert acc u: Latitude: 39.18956 Longitude: -84.45339

GEOCODE Source of: Flowing we: Ν

Test rate: 0 Draw down: 0 Draw down: 0 0 S water le:

S water me: Т S water 1: 05-JAN-12

Cas ht: 0 Screen len: 10 Total dept: 28

Date of co: 05-JAN-12 Located in: Not Reported

Assoc rpt: Ν Depth to b: 0

Drill year: Not Reported Comments: Not Reported

Well seal:

Date added: 30-DEC-99 Added by: Not Reported 30-DEC-99 Changed by: Date chang: Not Reported

Screen slo: .01 Screened i: 18 28 Screened 1: Sustained: 0

Attatch st: Not Reported

Screen dia:

MACHINE SLOTTED **PVC** Screen typ: Screen mat:

Pump type: Not Reported

Pump capac: 0 Pump set a:

Pitless ty:

Not Reported Pump inst: Not Reported

Elev sourc: Not Reported

Water leve: 0

Well drill: Not Reported Subcon odh: Not Reported

Site id: OHDM10000005253

E76 **OH WELLS** OHDM1000005254 North 1/2 - 1 Mile

Lower

Well log n: 2036481 Well type: W U version: Not Reported End user i: 4225

Cnty code: 61 Twp code: 665

Orig owner: Orig own 1: TRC ENVIRONMENTAL Not Reported

Drill type: DP Test type: В Well use c: Μ Aquifer ty: SIS

Loc map ye: Not Reported Loc area: Not Reported

Loc no:

Not Reported Sub name: Sub map ye: Not Reported

Sub no: Not Reported Permit no: Not Reported Sec owner: Not Reported Lot no: Not Reported

Sect no: 0

St dir cod: Not Reported St no: 6433

St name: WIEHE St type co: RD

Sec add: Not Reported

Sec add no: 0

City: CINCINNATI State code: OH

 Zip:
 45237

 Well loc d:
 MW-1

 Zone code:
 Not Reported

 Horiz x:
 1414893.16

 Horiz y:
 439244.33

 Horiz datu:
 NAD83

Horiz acc : 0
Horiz acc1: 0

Horiz ac 1: Not Reported

Vert loc: 610 Vert acc: 0

Vert acc u: Not Reported Latitude: 39.18956
Longitude: -84.45339

Source of : GEOCODE Flowing we: N

Test rate: 0
Draw down: 0
Draw down: 0
S water le: 0
S water me: T

S water me: T S water 1: 05-JAN-12

Cas ht: 0
Screen len: 10
Total dept: 28

Date of co: 05-JAN-12 Located in: Not Reported

Assoc rpt: N
Depth to b: 0

Drill year: Not Reported Comments: Not Reported

Well seal:

Date added: 30-DEC-99 Added by: Not Reported Date chang: 30-DEC-99 Changed by: Not Reported

 Screen slo:
 .01

 Screened i:
 18

 Screened 1:
 28

 Sustained :
 0

Attatch st: Not Reported

Screen dia: 2

Screen typ: MACHINE SLOTTED Screen mat: PVC

Pump type: Not Reported

Pump capac: 0 Pump set a: 0

Pitless ty: Not Reported Pump inst: Not Reported

Elev sourc: Not Reported

Water leve: 0

Well drill: Not Reported Subcon odh: Not Reported

Site id: OHDM10000005254

Map ID Direction Distance

Elevation Database EDR ID Number

665

E77 **OH WELLS** OHD700000423721 North

1/2 - 1 Mile Lower

St dir cod:

Vert loc:

Draw down:

Drill year:

Well log n: 2036481 WATER WELL Well type: U version: Not Reported

End user i: 4225

61

610

0

Not Reported

Cnty code: Twp code: Orig owner: Not Reported Orig own 1: TRC ENVIRONMENTAL

Drill type: DP Test type: **MONITOR** Well use c: Aquifer ty: SILT and SAND

Not Reported Loc area: Not Reported Loc map ye: Loc no: 0

Sub name: Not Reported Sub map ye: Not Reported Not Reported Permit no: Not Reported Sub no:

Not Reported Not Reported Sec owner: Lot no: Sect no: 0

Not Reported St no: 6433

WIEHE RD St name: St type co:

Not Reported Sec add:

Sec add no: City: CINCINNATI State code: OH

Zip: 45237

Well Loc: MW-1 Zone code: Not Reported 1414893.16 Horiz x:

439244.33 Horiz y: Horiz datu: NAD83 0 Horiz acc: Horiz acc1: 0 Horiz ac 1: Not Reported

Vert acc: 0 Not Reported Vert acc u:

39.18956 Latitude: Longitude: -84.45339

Source of: **GEOCODE** Flowing we: Ν Test rate: 0

0 Draw down: S water le: 0 S water me: Т S water 1: 20120105

Cas ht: 0 10 Screen len:

Total dept: 28

Date of co: 20120105 Located in: Not Reported Ν Assoc rpt:

Depth to b: 0

Well seal: 0 Date added: 18991230 Added by: Not Reported

Date chang: 18991230 Changed by: Not Reported

Screen slo: .01 Screened i: 18 Screened 1: 28 Sustained: 0

Attatch st: Not Reported

Screen dia: 2

Screen typ: MACHINE SLOTTED Screen mat:

Pump type: Not Reported

Pump capac:

Pump set a: 0

Pitless ty: Not Reported

Elev sourc: Not Reported

Water leve:

Well drill: Not Reported Subcon odh: Not Reported

OHD700000423721 Site id:

E78 **OH WELLS** OHDM10000005250 North 1/2 - 1 Mile

Pump inst:

PVC

Not Reported

Lower

Well log n: 2036481

U version: Well type: W Not Reported

End user i: 4225

Cnty code: 61 Twp code:

TRC ENVIRONMENTAL Orig owner: Not Reported Orig own 1:

Drill type: DP Test type: В Well use c: Μ Aquifer ty: SIS Not Reported

Loc area: Loc map ye: Not Reported

Loc no:

Sub name: Not Reported Sub map ye: Not Reported Not Reported Not Reported Sub no: Permit no: Sec owner: Not Reported Not Reported Lot no:

Sect no: 0

St dir cod: Not Reported

St no: 6433

WIEHE RD St name: St type co:

Sec add: Not Reported

Sec add no:

City: CINCINNATI State code: OH

Zip: 45237 MW-1 Well loc d:

Not Reported Zone code: Horiz x: 1414893.16 Horiz y: 439244.33 Horiz datu: NAD83 Horiz acc: 0

Horiz acc1: 0

Horiz ac 1: Not Reported

Vert loc: 610 Vert acc: 0

Vert acc u: Not Reported Latitude: 39.18956 Longitude: -84.45339

Source of: **GEOCODE** Flowing we: Ν

Test rate: 0 Draw down: 0 Draw down: 0 0 S water le:

Т 05-JAN-12 S water me: S water 1:

Cas ht: 0

Screen len: 10 Total dept: 28

Date of co: 05-JAN-12 Located in: Not Reported

Assoc rpt: Ν Depth to b: 0

Drill year: Not Reported Comments: Not Reported

Well seal:

30-DEC-99 Date added: Added by: Not Reported 30-DEC-99 Changed by: Not Reported Date chang:

Screen slo: .01 Screened i: 18 Screened 1: 28 Sustained: 0

Attatch st: Not Reported

Screen dia: 2

MACHINE SLOTTED Screen typ: Screen mat: PVC

Not Reported Pump type:

Pump capac: Pump set a: 0

Pitless ty: Not Reported Pump inst: Not Reported

Elev sourc: Not Reported

Water leve:

Well drill: Subcon odh: Not Reported Not Reported

Site id: OHDM10000005250

E79

North 1/2 - 1 Mile Lower

> Well log n: 2036481

> Well type: W U version: Not Reported End user i: 4225

Cnty code: 61 Twp code: 665 Orig owner: TRC ENVIRONMENTAL Not Reported Orig own 1:

Drill type: DP Test type: В Well use c: Μ Aquifer ty: SIS

Loc map ye: Not Reported Loc area: Not Reported

Loc no: Not Reported Sub map ye: Not Reported Sub name: Not Reported Not Reported Sub no: Permit no: Sec owner: Not Reported Lot no: Not Reported

Sect no:

St dir cod: Not Reported

6433 St no: **WIEHE** St name:

RD St type co:

Sec add: Not Reported Sec add no:

CINCINNATI State code: ОН City: Zip: 45237

Well loc d: MW-1 Zone code: Not Reported Horiz x: 1414893.16 Horiz y: 439244.33 NAD83 Horiz datu: Horiz acc: 0

Horiz acc1:

Not Reported Horiz ac 1:

Vert loc: 610 Vert acc: 0

OH WELLS

OHDM10000005251

Not Reported Vert acc u: Latitude: 39.18956 Longitude: -84.45339

GEOCODE Source of: Flowing we: Ν

Test rate: 0 Draw down: 0 Draw down: 0 S water le: 0 Τ S water me:

S water 1: 05-JAN-12

0 Cas ht: Screen len: 10 Total dept: 28

Date of co: 05-JAN-12 Located in: Not Reported

Assoc rpt: Ν 0 Depth to b:

Drill year: Not Reported Comments: Not Reported

Well seal: 0

Date added: 30-DEC-99 Added by: Not Reported 30-DEC-99 Date chang: Changed by: Not Reported

Screen slo: .01 Screened i: 18 Screened 1: 28 Sustained: 0

Attatch st: Not Reported

Screen dia:

MACHINE SLOTTED PVC Screen typ: Screen mat:

Not Reported Pump type:

Pump capac: Pump set a:

Pitless ty: Not Reported Pump inst: Not Reported

Elev sourc: Not Reported

Water leve: 0

Well drill: Subcon odh: Not Reported Not Reported

Site id: OHDM10000005251

2036481

E80 North 1/2 - 1 Mile **OH WELLS** OHDM10000005252

Lower Well log n:

Well type: W U version: Not Reported

End user i: 4225 Cnty code: 61 Twp code: 665

Orig owner: TRC ENVIRONMENTAL Not Reported Orig own 1:

Drill type: DP Test type: В Well use c: Μ Aquifer ty: SIS

Loc map ye: Not Reported Loc area: Not Reported

Loc no: 0

Not Reported Not Reported Sub name: Sub map ye: Sub no: Not Reported Permit no: Not Reported Not Reported Not Reported Sec owner: Lot no:

Sect no:

St dir cod: Not Reported

6433 St no: St name: WIEHE RD St type co:

Sec add: Not Reported

Sec add no: City: CINCINNATI State code: OH

Zip: 45237

 Well loc d:
 MW-1

 Zone code:
 Not Reported

 Horiz x:
 1414893.16

 Horiz y:
 439244.33

 Horiz datu:
 NAD83

 Horiz acc :
 0

 Horiz acc1:
 0

Horiz ac 1: Not Reported

Vert loc: 610 Vert acc: 0

Vert acc u: Not Reported Latitude: 39.18956 Longitude: -84.45339

Source of : GEOCODE Flowing we: N

Test rate: 0
Draw down: 0
Draw down: 0
S water le: 0

S water me: T S water 1: 05-JAN-12

 Cas ht:
 0

 Screen len:
 10

 Total dept:
 28

Date of co: 05-JAN-12 Located in: Not Reported

Assoc rpt: N
Depth to b: 0

Drill year: Not Reported Comments: Not Reported

Well seal: 0

Date added: 30-DEC-99 Added by: Not Reported Date chang: 30-DEC-99 Changed by: Not Reported

 Screen slo:
 .01

 Screened i:
 18

 Screened 1:
 28

 Sustained :
 0

Attatch st: Not Reported

Screen dia: 2

Screen typ: MACHINE SLOTTED Screen mat: PVC

Pump type: Not Reported

Pump capac: 0 Pump set a: 0

Ditloca to:

Pitless ty: Not Reported Pump inst: Not Reported

Elev sourc: Not Reported

Water leve: 0

Well drill: Not Reported Subcon odh: Not Reported

Site id: OHDM10000005252

E81 OH WELLS OHDM1000005241

1/2 - 1 Mile Lower

 Well log n:
 2036483

 Well type:
 W
 U version:
 Not Reported

End user i: 4225 Cnty code: 61 Twp code: 665

Orig owner: Not Reported Orig own 1: TRC ENVIRONMENTAL

Drill type: A Test type: B
Well use c: M Aquifer ty: SGD

Loc map ye: Not Reported Loc area: Not Reported

Loc no: 0

Sub name: Not Reported Sub map ye: Not Reported

Sub no: Not Reported Permit no: Not Reported Sec owner: Not Reported Lot no: Not Reported

Sect no: 0

St dir cod: Not Reported St no: 6433

St name: WIEHE St type co: RD

Sec add: Not Reported

Sec add no: 0

City: CINCINNATI State code: OH

 Zip:
 45237

 Well loc d:
 MW-3

 Zone code:
 Not Reported

 Horiz x:
 1415132.99

 Horiz y:
 439191.78

 Horiz datu:
 NAD83

 Horiz acc:
 0

Horiz acc1: 0
Horiz ac 1: Not Reported

Vert loc: 614 Vert acc: 0

Vert acc u: Not Reported Latitude: 39.18943 Longitude: -84.45254

Source of : GEOCODE Flowing we: N

 Test rate:
 0

 Draw down:
 0

 Draw down:
 0

 S water le:
 0

 S water me:
 T

S water me: T S water 1: 05-JAN-12

 Cas ht:
 0

 Screen len:
 10

 Total dept:
 15

Date of co: 05-JAN-12 Located in: Not Reported

Assoc rpt: N
Depth to b: 0

Drill year: Not Reported Comments: Not Reported

Well seal:

Date added: 30-DEC-99 Added by: Not Reported Date chang: 30-DEC-99 Changed by: Not Reported

 Screen slo:
 .01

 Screened i:
 5

 Screened 1:
 15

 Sustained :
 0

Attatch st: Not Reported

Screen dia: 2

Screen typ: MACHINE SLOTTED Screen mat: PVC

Pump type: Not Reported

Pump capac: 0 Pump set a: 0

Pitless ty: Not Reported Pump inst: Not Reported

Elev sourc: Not Reported

Water leve: 0

Well drill: Not Reported Subcon odh: Not Reported

Site id: OHDM10000005241

Map ID Direction Distance

Elevation Database EDR ID Number

E82 NNE **OH WELLS** OHDM10000005240

1/2 - 1 Mile Lower

> Well log n: 2036483 Well type: W U version: Not Reported

End user i: 4225 Cnty code: 61 665

Twp code: Orig owner: Not Reported Orig own 1: TRC ENVIRONMENTAL

Drill type: Test type: Well use c: M Aquifer ty: SGD

Not Reported Loc area: Not Reported Loc map ye:

Loc no: 0 Sub name: Not Reported Sub map ye: Not Reported

Not Reported Permit no: Not Reported Sub no: Not Reported Not Reported Sec owner: Lot no: Sect no: 0

St dir cod: Not Reported

St no: 6433 WIEHE RD St name: St type co:

Sec add: Not Reported

Sec add no:

City: CINCINNATI State code: OH

45237 Zip: MW-3 Well loc d:

Zone code: Not Reported 1415132.99 Horiz x: 439191.78 Horiz y: Horiz datu: NAD83 0 Horiz acc:

Horiz acc1: 0 Horiz ac 1: Not Reported

Vert loc: 614

Vert acc: 0 Not Reported Vert acc u: 39.18943 Latitude: -84.45254 Longitude:

Source of: **GEOCODE** Flowing we: Ν

Test rate: 0 Draw down: 0

0 Draw down: S water le: 0 S water me: Т S water 1: 05-JAN-12

Cas ht: 0 10 Screen len: Total dept: 15

Date of co: 05-JAN-12 Located in: Not Reported

Assoc rpt: Ν Depth to b: 0

Drill year: Not Reported Comments: Not Reported

Well seal:

30-DEC-99 Date added: Added by: Not Reported 30-DEC-99 Changed by: Date chang: Not Reported

 Screen slo:
 .01

 Screened i:
 5

 Screened 1:
 15

 Sustained :
 0

Attatch st: Not Reported

Screen dia: 2

Screen typ: MACHINE SLOTTED Screen mat:

Pump type: Not Reported

Pump capac: 0

Pump set a: 0

Pitless ty: Not Reported

Elev sourc: Not Reported

Water leve: 0

Well drill: Not Reported

Site id: OHDM10000005240

E83
NNE
OH WELLS
OHDM10000005239
1/2 - 1 Mile

Pump inst:

Subcon odh:

PVC

RD

Not Reported

Not Reported

Lower

Well log n: 2036483

Well type: W U version: Not Reported End user i: 4225

Cnty code: 61 Twp code: 665

Orig owner: Not Reported Orig own 1: TRC ENVIRONMENTAL

Drill type: A Test type: B
Well use c: M Aquifer ty: SGD

Loc map ye: Not Reported Loc area: Not Reported

Loc no: 0

Sub name:Not ReportedSub map ye:Not ReportedSub no:Not ReportedPermit no:Not ReportedSec owner:Not ReportedLot no:Not Reported

Sect no: 0

St dir cod: Not Reported

 St no:
 6433

 St name:
 WIEHE
 St type co:

Sec add: Not Reported

Sec add: Not Reported
Sec add no: 0

City: CINCINNATI State code: OH

Zip: 45237 Well loc d: MW-3

Zone code: Not Reported
Horiz x: 1415132.99
Horiz y: 439191.78
Horiz datu: NAD83
Horiz acc: 0

Horiz acc : 0
Horiz acc1: 0

Horiz ac 1: Not Reported

Vert loc: 614 Vert acc: 0

Vert acc u: Not Reported Latitude: 39.18943 Longitude: -84.45254

Source of : GEOCODE Flowing we: N

Test rate: 0
Draw down: 0
Draw down: 0
S water le: 0

S water me: T S water 1: 05-JAN-12

Cas ht: 0

Screen len: 10 Total dept: 15

Date of co: 05-JAN-12 Located in: Not Reported

Assoc rpt: N
Depth to b: 0

Drill year: Not Reported Comments: Not Reported

Well seal: 0

Date added: 30-DEC-99 Added by: Not Reported Date chang: 30-DEC-99 Changed by: Not Reported

 Screen slo:
 .01

 Screened i:
 5

 Screened 1:
 15

 Sustained :
 0

Attatch st: Not Reported

Screen dia: 2

Screen typ: MACHINE SLOTTED Screen mat: PVC

Pump type: Not Reported

Pump capac: 0
Pump set a: 0

Pitless ty: Not Reported Pump inst: Not Reported

Elev sourc: Not Reported

Water leve: 0

Well drill: Not Reported Subcon odh: Not Reported

Site id: OHDM10000005239

E84
NNE OH WELLS OHD700000428626

1/2 - 1 Mile Lower

Well log n: 2036483
Well type: WATER WELL U version: Not Reported

End user i: 4225

Cnty code: 61 Twp code: 665

Orig owner: Not Reported Orig own 1: TRC ENVIRONMENTAL Drill type: AUGER Test type : B
Well use c: MONITOR Aquifer ty: SAND/GRAVEL/CLAY

Loc map ye: Not Reported Loc area: Not Reported

 Loc no:
 0

 Sub name:
 Not Reported
 Sub map ye:
 Not Reported

 Sub no:
 Not Reported
 Permit no:
 Not Reported

 Sec owner:
 Not Reported
 Lot no:
 Not Reported

Sect no: 0
St dir cod: Not Reported

St dir cod: Not Reported St no: 6433

St name: WIEHE St type co:

Sec add: Not Reported

Sec add no: 0
City: CINCINNATI State code:

City: CINCINNATI State code: OH Zip: 45237

Well Loc: MW-3
Zone code: Not Reported

Horiz x: 1415132.99
Horiz y: 439191.78
Horiz datu: NAD83
Horiz acc : 0

Horiz acc1: 0

Horiz ac 1: Not Reported

Vert loc: 614 Vert acc: 0 RD

Vert acc u: Not Reported Latitude: 39.18943
Longitude: -84.45254

Source of : GEOCODE Flowing we: N

Test rate: 0
Draw down: 0
Draw down: 0
S water le: 0
S water me: T

S water me: T S water 1: 20120105

 Cas ht:
 0

 Screen len:
 10

 Total dept:
 15

Date of co: 20120105 Located in: Not Reported

Assoc rpt: N
Depth to b: 0

Drill year: Not Reported

Well seal: 0

Date added: 18991230 Added by: Not Reported Date chang: 18991230 Changed by: Not Reported

 Screen slo:
 .01

 Screened i:
 5

 Screened 1:
 15

 Sustained :
 0

Attatch st: Not Reported

Screen dia: 2

Screen typ: MACHINE SLOTTED Screen mat: PVC

Pump type: Not Reported

Pump capac: 0 Pump set a: 0

Pitless ty: Not Reported Pump inst: Not Reported

Elev sourc: Not Reported

Water leve: 0

Well drill: Not Reported Subcon odh: Not Reported

Site id: OHD700000428626

E85
NNE OH WELLS OHDM1000005243

NNE 1/2 - 1 Mile Lower

Well log n: 2036483
Well type: W U version: Not Reported

End user i: 4225 Cnty code: 61 Twp code: 665

Orig owner: Not Reported Orig own 1: TRC ENVIRONMENTAL

Drill type:ATest type :BWell use c:MAquifer ty:SGDLoc map ye:Not ReportedLoc area:Not Reported

Loc no: 0

Sub name:Not ReportedSub map ye:Not ReportedSub no:Not ReportedPermit no:Not ReportedSec owner:Not ReportedLot no:Not Reported

Sect no: 0

St dir cod: Not Reported St no: 6433

St name: WIEHE St type co: RD

Sec add: Not Reported

Sec add no: 0

City: CINCINNATI State code: OH

Zip: 45237

 Well loc d:
 MW-3

 Zone code:
 Not Reported

 Horiz x:
 1415132.99

 Horiz y:
 439191.78

 Horiz datu:
 NAD83

 Horiz acc :
 0

 Horiz acc1:
 0

Horiz ac 1: Not Reported

Vert loc: 614 Vert acc: 0

Vert acc u: Not Reported Latitude: 39.18943 Longitude: -84.45254

Source of : GEOCODE Flowing we: N

Test rate: 0
Draw down: 0
Draw down: 0
S water le: 0

S water me: T S water 1: 05-JAN-12

Cas ht: 0
Screen len: 10
Total dept: 15

Date of co: 05-JAN-12 Located in: Not Reported

Assoc rpt: N
Depth to b: 0

Drill year: Not Reported Comments: Not Reported

Well seal: 0

Date added: 30-DEC-99 Added by: Not Reported Date chang: 30-DEC-99 Changed by: Not Reported

 Screen slo:
 .01

 Screened i:
 5

 Screened 1:
 15

 Sustained :
 0

Attatch st: Not Reported

Screen dia: 2

Screen typ: MACHINE SLOTTED Screen mat: PVC

Pump type: Not Reported

Pump capac: 0 Pump set a: 0

Ditloca to:

Pitless ty: Not Reported Pump inst: Not Reported

Elev sourc: Not Reported

Water leve: 0

Well drill: Not Reported Subcon odh: Not Reported

Site id: OHDM10000005243

E86
NNE OH WELLS OHDM1000005242
1/2 - 1 Mile

Well log n: 2036483

Lower

Well type: U version: Not Reported

End user i: 4225

Cnty code: 61 Twp code: 665

Orig owner: Not Reported Orig own 1: TRC ENVIRONMENTAL

Drill type: A Test type: B
Well use c: M Aquifer ty: SGD

Loc map ye: Not Reported Loc area: Not Reported

Loc no: 0

Sub name: Not Reported Sub map ye: Not Reported

St type co:

State code:

RD

ОН

Sub no: Not Reported Permit no: Not Reported Sec owner: Not Reported Lot no: Not Reported

Sect no: 0

St dir cod: Not Reported

St no: 6433 St name: WIEHE

Sec add: WIEHE Not Reported

Sec add no: Not Kep

City: CINCINNATI

Zip: 45237 Well loc d: MW-3

 Zone code:
 Not Reported

 Horiz x:
 1415132.99

 Horiz y:
 439191.78

 Horiz datu:
 NAD83

 Horiz acc :
 0

 Horiz acc1:
 0

Horiz ac 1: Not Reported

Vert loc: 614 Vert acc: 0

Vert acc u: Not Reported Latitude: 39.18943 Longitude: -84.45254

Source of : GEOCODE Flowing we: N

Test rate: 0
Draw down: 0
Draw down: 0
S water le: 0
S weeter mo: T

S water me: T S water 1: 05-JAN-12

Cas ht: 0
Screen len: 10
Total dept: 15

Date of co: 05-JAN-12 Located in: Not Reported

Assoc rpt: N
Depth to b: 0

Drill year: Not Reported Comments: Not Reported

Well seal:

Date added: 30-DEC-99 Added by: Not Reported Date chang: 30-DEC-99 Changed by: Not Reported

 Screen slo:
 .01

 Screened i:
 5

 Screened 1:
 15

 Sustained :
 0

Attatch st: Not Reported

Screen dia: 2

Screen typ: MACHINE SLOTTED Screen mat: PVC

Pump type: Not Reported

Pump capac: 0 Pump set a: 0

Pitless ty: Not Reported Pump inst: Not Reported

Elev sourc: Not Reported

Water leve: 0

Well drill: Not Reported Subcon odh: Not Reported

Site id: OHDM10000005242

Map ID Direction Distance

Elevation Database EDR ID Number

E87
NNE
OH WELLS
OHDM1000005257
1/2 - 1 Mile

1/2 - 1 Mile Lower

Horiz ac 1:

Vert loc:

Drill year:

 Well log n:
 2036482

 Well type:
 W
 U version:
 Not Reported

End user i: 4225

Cnty code: 61 Twp code: 665
Orig owner: Not Reported Orig own 1: TRC ENVIRONMENTAL

Drill type: DP Test type: B

Well use c: M Aquifer ty: CSG

Loc map ye: Not Reported Loc area: Not Reported Loc no:

Sub name:Not ReportedSub map ye:Not ReportedSub no:Not ReportedPermit no:Not Reported

Sec owner: Not Reported Lot no: Not Reported Sect no: O

St dir cod: Not Reported
St no: 6433

St name: WIEHE St type co: RD

Sec add: Not Reported

Sec add no: 0

City: CINCINNATI State code: OH Zip: 45237

Well loc d: MW-2
Zone code: Not Reported
Horiz x: 1415088.83

 Horiz y:
 439247.38

 Horiz datu:
 NAD83

 Horiz acc :
 0

 Horiz acc1:
 0

Not Reported

Not Reported

612

Vert acc: 0

 Vert acc u:
 Not Reported

 Latitude:
 39.18958

 Longitude:
 -84.4527

 Source of :
 GEOCODE
 Flowing we:
 N

Source of: GEOCODE Flowing we: N

Test rate: 0

Draw down: 0

Draw down: 0
S water le: 0

 S water me:
 T
 S water 1:
 05-JAN-12

 Cas ht:
 0

 Screen len:
 10

Total dept: 28

Date of co: 05-JAN-12 Located in: Not Reported Assoc rpt : N

Depth to b:

Comments: Not Reported

Well seal: 0

Date added: 30-DEC-99 Added by: Not Reported

Date added:30-DEC-99Added by:Not ReportedDate chang:30-DEC-99Changed by:Not Reported

 Screen slo:
 .01

 Screened i:
 18

 Screened 1:
 28

 Sustained :
 0

Attatch st: Not Reported

Screen dia: 2

Screen typ: MACHINE SLOTTED Screen mat:

Pump type: Not Reported

Pump capac: 0

Pump set a: 0

Pitless ty: Not Reported

Elev sourc: Not Reported

Water leve:

Well drill: Not Reported Subcon odh:

Site id: OHDM10000005257

E88
NNE
OH WELLS
OHDM10000005258
1/2 - 1 Mile

Pump inst:

PVC

Not Reported

Not Reported

Lower

Well log n: 2036482

Well type : U version: Not Reported

End user i: 4225

Cnty code: 61 Twp code: 665

Orig owner: Not Reported Orig own 1: TRC ENVIRONMENTAL

Drill type: DP Test type: B
Well use c: M Aquifer ty: CSG

Loc map ye: Not Reported Loc area: Not Reported

Loc no: 0

Sub name:Not ReportedSub map ye:Not ReportedSub no:Not ReportedPermit no:Not ReportedSec owner:Not ReportedLot no:Not Reported

Sect no: 0

St dir cod: Not Reported

St no: 6433

St name: WIEHE St type co: RD

Sec add: Not Reported

Sec add no: 0

City: CINCINNATI State code: OH

Zip: 45237 Well loc d: MW-2

Volume d. Work Comments of the Comments of the

Horiz acc : 0 Horiz acc1: 0

Horiz ac 1: Not Reported

Vert loc: 612 Vert acc: 0

Vert acc u: Not Reported Latitude: 39.18958 Longitude: -84.4527

Source of : GEOCODE Flowing we: N

Test rate: 0
Draw down: 0
Draw down: 0
S water le: 0

S water me: T S water 1: 05-JAN-12

Cas ht: 0

Screen len: 10 Total dept: 28

Date of co: 05-JAN-12 Located in: Not Reported

Assoc rpt: Ν Depth to b: 0

Drill year: Not Reported Comments: Not Reported

Well seal:

30-DEC-99 Date added: Added by: Not Reported 30-DEC-99 Changed by: Not Reported Date chang:

Screen slo: .01 Screened i: 18 Screened 1: 28 Sustained: 0

Attatch st: Not Reported

Screen dia: 2

MACHINE SLOTTED Screen typ: Screen mat: PVC

Not Reported Pump type:

Pump capac: Pump set a: 0

Pitless ty: Not Reported Pump inst: Not Reported

Elev sourc: Not Reported

Water leve:

Well drill: Subcon odh: Not Reported Not Reported

Site id: OHDM10000005258

F89 **OH WELLS** OHDM10000005255

NNE 1/2 - 1 Mile Lower

> Well log n: 2036482 W

> Well type: U version: Not Reported End user i: 4225

Cnty code: 61 Twp code: 665 Orig owner: TRC ENVIRONMENTAL Not Reported Orig own 1:

Drill type: DP Test type: В Well use c: Μ Aquifer ty: CSG

Loc map ye: Not Reported Loc area: Not Reported

Loc no: Not Reported Sub map ye: Not Reported Sub name: Not Reported Not Reported Sub no: Permit no: Sec owner: Not Reported Lot no: Not Reported

Sect no:

St dir cod: Not Reported

6433 St no: **WIEHE** St name:

RD St type co: Sec add: Not Reported

Sec add no:

CINCINNATI State code: ОН City: Zip: 45237 Well loc d: MW-2

Zone code: Not Reported Horiz x: 1415088.83 Horiz y: 439247.38 NAD83 Horiz datu: Horiz acc: 0

Horiz acc1:

Not Reported Horiz ac 1:

Vert loc: 612 Vert acc: 0

Not Reported Vert acc u: Latitude: 39.18958 Longitude: -84.4527

GEOCODE Source of: Flowing we: Ν

Test rate: 0 Draw down: 0 Draw down: 0 S water le: 0 Τ

S water 1: 05-JAN-12 S water me:

0 Cas ht: Screen len: 10 Total dept: 28

Date of co: 05-JAN-12 Located in: Not Reported

Assoc rpt: Ν 0 Depth to b:

Drill year: Not Reported Comments: Not Reported

Well seal: 0

Date added: 30-DEC-99 Added by: Not Reported 30-DEC-99 Date chang: Changed by: Not Reported

Screen slo: .01 Screened i: 18 Screened 1: 28 Sustained: 0

Attatch st: Not Reported

Screen dia:

MACHINE SLOTTED PVC Screen typ: Screen mat:

Not Reported Pump type:

Pump capac: Pump set a:

Pitless ty: Not Reported Pump inst: Not Reported

Elev sourc: Not Reported

Water leve: 0

Well drill: Subcon odh: Not Reported Not Reported

Site id: OHDM10000005255

E90 NNE **OH WELLS** OHDM10000005256

1/2 - 1 Mile Lower

St no:

2036482 Well log n: Well type: W U version: Not Reported

End user i: 4225 Cnty code: 61 Twp code: 665

Orig owner: TRC ENVIRONMENTAL Not Reported Orig own 1:

Drill type: DP Test type: Well use c: Μ Aquifer ty: CSG

Loc map ye: Not Reported Loc area: Not Reported

Loc no: 0

Not Reported Not Reported Sub name: Sub map ye: Sub no: Not Reported Permit no: Not Reported Not Reported Not Reported Sec owner: Lot no:

Sect no: St dir cod: Not Reported 6433

St name: WIEHE RD St type co:

Sec add: Not Reported Sec add no:

City: CINCINNATI State code: OH

Zip: 45237

 Well loc d:
 MW-2

 Zone code:
 Not Reported

 Horiz x:
 1415088.83

 Horiz y:
 439247.38

 Horiz datu:
 NAD83

 Horiz acc :
 0

 Horiz acc1:
 0

Horiz ac 1: Not Reported

Vert loc: 612 Vert acc: 0

Vert acc u: Not Reported Latitude: 39.18958 Longitude: -84.4527

Source of : GEOCODE Flowing we: N

Test rate: 0
Draw down: 0
Draw down: 0
S water le: 0
S water me: T

S water me: T S water 1: 05-JAN-12

 Cas ht:
 0

 Screen len:
 10

 Total dept:
 28

Date of co: 05-JAN-12 Located in: Not Reported

Assoc rpt: N
Depth to b: 0

Drill year: Not Reported Comments: Not Reported

Well seal: 0

Date added: 30-DEC-99 Added by: Not Reported Date chang: 30-DEC-99 Changed by: Not Reported

 Screen slo:
 .01

 Screened i:
 18

 Screened 1:
 28

 Sustained :
 0

Attatch st: Not Reported

Screen dia: 2

Screen typ: MACHINE SLOTTED Screen mat: PVC

Pump type: Not Reported

Pump capac: 0 Pump set a: 0

Pitless ty: Not Reported

Elev sourc: Not Reported

Water leve: 0

Well drill: Not Reported Subcon odh: Not Reported

Site id: OHDM10000005256

E04

Pump inst:

1/2 - 1 Mile Lower

NNE

 Well log n:
 2036482

 Well type:
 W
 U version:
 Not Reported

End user i: 4225

Cnty code: 61 Twp code: 665

Orig owner: Not Reported Orig own 1: TRC ENVIRONMENTAL

Drill type: DP Test type: B
Well use c: M Aquifer ty: CSG

Loc map ye: Not Reported Loc area: Not Reported

Loc no: 0

Sub name: Not Reported Sub map ye: Not Reported

Not Reported

OH WELLS

OHDM1000005261

Sub no: Not Reported Permit no: Not Reported Sec owner: Not Reported Lot no: Not Reported

Sect no: 0

St dir cod: Not Reported St no: 6433

St name: WIEHE St type co: RD

Sec add: Not Reported

Sec add no: 0

City: CINCINNATI State code: OH

 Zip:
 45237

 Well loc d:
 MW-2

 Zone code:
 Not Reported

 Horiz x:
 1415088.83

 Horiz y:
 439247.38

 Horiz datu:
 NAD83

 Horiz acc:
 0

 Horiz acc1:
 0

Horiz ac 1: Not Reported

Vert loc: 612 Vert acc: 0

Vert acc u: Not Reported Latitude: 39.18958 Longitude: -84.4527

Source of : GEOCODE Flowing we: N

 Test rate:
 0

 Draw down:
 0

 Draw down:
 0

 S water le:
 0

 S water me:
 T

S water me: T S water 1: 05-JAN-12

Cas ht: 0
Screen len: 10
Total dept: 28

Date of co: 05-JAN-12 Located in: Not Reported

Assoc rpt: N
Depth to b: 0

Drill year: Not Reported Comments: Not Reported

Well seal: 0

Date added: 30-DEC-99 Added by: Not Reported Date chang: 30-DEC-99 Changed by: Not Reported

 Screen slo:
 .01

 Screened i:
 18

 Screened 1:
 28

 Sustained :
 0

Attatch st: Not Reported

Screen dia: 2

Screen typ: MACHINE SLOTTED Screen mat: PVC

Pump type: Not Reported

Pump capac: 0 Pump set a: 0

Pitless ty: Not Reported Pump inst: Not Reported

Elev sourc: Not Reported

Water leve: 0

Well drill: Not Reported Subcon odh: Not Reported

Site id: OHDM10000005261

Map ID Direction Distance

Elevation Database EDR ID Number

E92 NNE 1/2 - 1 Mile

St dir cod:

Vert loc:

Drill year:

OH WELLS OHD700000428625

665

Lower Well log n: 2036482

WATER WELL Well type: U version: Not Reported

End user i: 4225 Cnty code: 61 Twp code:

Orig owner: Not Reported Orig own 1: TRC ENVIRONMENTAL

Drill type: DP Test type: **MONITOR** Well use c: Aquifer ty: CLAY/SAND/GRAVEL Not Reported Loc area: Not Reported Loc map ye:

Loc no: 0 Sub name: Not Reported Sub map ye: Not Reported

Not Reported Permit no: Not Reported Sub no: Not Reported

Not Reported Sec owner: Lot no: Sect no: 0

Not Reported St no: 6433

WIEHE RD St name: St type co:

Not Reported Sec add:

Sec add no: City: CINCINNATI State code: OH

Zip: 45237

Well Loc: MW-2

Zone code: Not Reported 1415088.83 Horiz x:

439247.38 Horiz y: Horiz datu: NAD83 0 Horiz acc: Horiz acc1: 0 Horiz ac 1: Not Reported

612

Not Reported

Vert acc: 0 Not Reported Vert acc u:

39.18958 Latitude: -84.4527 Longitude:

Source of: **GEOCODE** Flowing we: Ν Test rate: 0 Draw down: 0

0 Draw down: S water le: 0 S water me: Т S water 1: 20120105

Cas ht: 0 10 Screen len:

Total dept: 28

Date of co: 20120105 Located in: Not Reported Ν Assoc rpt:

Depth to b: 0

Well seal: 0

Date added: 18991230 Added by: Not Reported Date chang: 18991230 Changed by: Not Reported

Screen mat:

Pump inst:

PVC

Not Reported

OH WELLS

Not Reported

OHDM10000005259

Screen slo: .01 Screened i: 18 Screened 1: 28 Sustained: 0

Attatch st: Not Reported

Screen dia: 2

Screen typ: MACHINE SLOTTED

Pump type: Not Reported

Pump capac:

0 Pump set a:

Pitless ty: Not Reported

Elev sourc: Not Reported

Water leve:

Well drill: Not Reported Subcon odh: Not Reported

OHD700000428625 Site id:

E93 NNE 1/2 - 1 Mile Lower

> Well log n: 2036482

U version: Well type: W

End user i: 4225

Cnty code: 61 Twp code:

TRC ENVIRONMENTAL Orig owner: Not Reported Orig own 1:

Drill type: DP Test type: В Well use c: Μ Aquifer ty: CSG Loc area: Not Reported

Loc map ye: Not Reported

Loc no:

Sub name: Not Reported Sub map ye: Not Reported Not Reported Not Reported Sub no: Permit no: Sec owner: Not Reported Not Reported Lot no:

Sect no: 0

St dir cod: Not Reported

St no: 6433

WIEHE RD St name: St type co:

Sec add: Not Reported

Sec add no:

City: CINCINNATI State code: OH

Zip: 45237 MW-2 Well loc d:

Not Reported Zone code: Horiz x: 1415088.83 Horiz y: 439247.38 Horiz datu: NAD83 Horiz acc: 0

Horiz acc1: 0

Horiz ac 1: Not Reported

Vert loc: 612 Vert acc: 0

Vert acc u: Not Reported 39.18958 Latitude: Longitude: -84.4527

Source of: **GEOCODE** Flowing we: Ν

Test rate: 0 Draw down: 0 Draw down: 0

0 S water le:

Т 05-JAN-12 S water me: S water 1:

Cas ht: 0

Screen len: 10 Total dept: 28

Date of co: 05-JAN-12 Located in: Not Reported

Assoc rpt: N
Depth to b: 0

Drill year: Not Reported Comments: Not Reported

Well seal: 0

Date added: 30-DEC-99 Added by: Not Reported Date chang: 30-DEC-99 Changed by: Not Reported

 Screen slo:
 .01

 Screened i:
 18

 Screened 1:
 28

 Sustained :
 0

Attatch st: Not Reported

Screen dia: 2

Screen typ: MACHINE SLOTTED Screen mat: PVC

Pump type: Not Reported

Pump capac: 0 Pump set a: 0

Pitless ty: Not Reported Pump inst: Not Reported

Elev sourc: Not Reported

Water leve: 0

Well drill: Not Reported Subcon odh: Not Reported

Site id: OHDM10000005259

E94
NNE OH WELLS OHDM1000005260

1/2 - 1 Mile Lower

 Well log n:
 2036482

 Well type:
 W
 U version:
 Not Reported

End user i: VV O version: Not Reported

Cnty code: 61 Twp code: 665
Orig owner: Not Reported Orig own 1: TRC ENVIRONMENTAL

Drill type: DP Test type: B
Well use c: M Aquifer ty: CSG

Loc map ye: Not Reported Loc area: Not Reported Loc no:

Sub page 1. Sub map ye: Not Reported Loc area: Not Reported Loc no: Not Reported Loc area: Not Reported Loc no: Not Reported Loc area: Not Reported L

Sub name:Not ReportedSub map ye:Not ReportedSub no:Not ReportedPermit no:Not ReportedSec owner:Not ReportedLot no:Not ReportedSect no:0

St dir cod: Not Reported

St no: 6433 St name: WIEHE

St name: WIEHE St type co: RD

Sec add: Not Reported
Sec add no: 0

City: CINCINNATI State code: OH

Zip: 45237

Well loc d: MW-2

Zone code: Not Reported

Horiz x: 1415088.83

Horiz y: 439247.38

Horiz y: 439247.38
Horiz datu: NAD83
Horiz acc : 0
Horiz acc1: 0

Horiz ac 1: Not Reported

Vert loc: 612 Vert acc: 0

Vert acc u: Not Reported Latitude: 39.18958
Longitude: -84.4527

Source of : GEOCODE Flowing we: N

 Test rate:
 0

 Draw down:
 0

 Draw down:
 0

 S water le:
 0

 S water me:
 T

S water me: T S water 1: 05-JAN-12

 Cas ht:
 0

 Screen len:
 10

 Total dept:
 28

Date of co: 05-JAN-12 Located in: Not Reported

Assoc rpt: N Depth to b: 0

Drill year: Not Reported Comments: Not Reported

Well seal: 0

Date added: 30-DEC-99 Added by: Not Reported Date chang: 30-DEC-99 Changed by: Not Reported

 Screen slo:
 .01

 Screened i:
 18

 Screened 1:
 28

 Sustained :
 0

Attatch st: Not Reported

Screen dia: 2

Screen typ: MACHINE SLOTTED Screen mat: PVC

Pump type: Not Reported

Pump capac: 0 Pump set a: 0

Pitless ty: Not Reported Pump inst: Not Reported

Elev sourc: Not Reported

Water leve: 0

Well drill: Not Reported Subcon odh: Not Reported

Site id: OHDM10000005260

F95
North OH WELLS OHD700000124630

North 1/2 - 1 Mile Lower

Well log n: 985540
Well type: WATER WELL U version: Not Reported

End user i: 1407 Cnty code: 61 Twp code: 2635

Orig owner: Not Reported Orig own 1: **ASHLAND FACILITY** Drill type: **AUGER** Test type: Not Reported **MONITOR** Well use c: Aquifer ty: Not Reported Loc map ye: Not Reported Loc area: Not Reported

Loc no: 0

Sub name:Not ReportedSub map ye:Not ReportedSub no:Not ReportedPermit no:Not ReportedSec owner:Not ReportedLot no:Not Reported

Sect no: 0

St dir cod: Not Reported

St no: 1953

St name: LOSENTVILLE St type co: RD

Sec add: Not Reported

Sec add no: 0

City: CINCINNATI State code: OH

Zip: Not Reported

Flowing we:

Not Reported

Not Reported

OH WELLS

Not Reported

OHD700000132910

Zone code: Not Reported Horiz x: 1414562.19 Horiz y: 439932.73 Horiz datu: Not Reported

Horiz acc: 0 Horiz acc1: 0

Horiz ac 1: Not Reported

Vert loc: 594

Vert acc: 0

Vert acc u: Not Reported
Latitude: 39.19143
Longitude: -84.45461
Source of: Not Reported

Source of : Not Reported Test rate: 0

Test rate: 0
Draw down: 0
Draw down: 0
S water le: 0

S water me: Not Reported S water 1: 18991230

 Cas ht:
 3

 Screen len:
 10

 Total dept:
 21

Date of co: 20050310 Located in: Not Reported

Assoc rpt : Not Reported

Depth to b: 0

Drill year: Not Reported

Well seal: 0

Date added: 20050527 Added by: BROWN,CLEVE Date chang: 18991230 Changed by: Not Reported

 Screen slo:
 .01

 Screened i:
 11

 Screened 1:
 21

 Sustained :
 0

Attatch st: Not Reported

Screen dia: 0

Screen typ: Not Reported Screen mat: Not Reported

Pump type: Not Reported

Pump capac: 0 Pump set a: 0

Pitless ty: Not Reported

Elev sourc: Not Reported

Water leve: 0

Well drill: Not Reported Subcon odh: Not Reported

Site id: OHD700000124630

Loc area:

Pump inst:

F96 North 1/2 - 1 Mile Lower

Well log n: 2010015

Well type: WATER WELL U version: Not Reported

End user i: 1407

Cnty code:61Twp code:2635Orig owner:Not ReportedOrig own 1:ASHLANDDrill type:AUGERTest type :Not Reported

Well use c: MONITOR Aquifer ty: CLA

Loc map ye: Not Reported Loc no: 0

Sub name: Not Reported Sub map ye: Not Reported

Sub no: Not Reported Permit no: Not Reported Sec owner: Not Reported Lot no: Not Reported

Sect no: 0

St dir cod: Not Reported

St no: 1953

St name: LOSANTIVILLE St type co: AVE

Sec add: Not Reported

Sec add no: 0

City: CINCINNATI State code: OH

 Zip:
 45237

 Zone code:
 Not Reported

 Horiz x:
 1414562.19

 Horiz y:
 439932.73

 Horiz datu:
 Not Reported

Horiz acc: 0 Horiz acc1: 0

Horiz ac 1: Not Reported

Vert loc: 594 Vert acc: 0

Vert acc u: Not Reported Latitude: 39.19143 Longitude: -84.45461

Source of : GLOBAL POSITION SYSTEM Flowing we:

Test rate: 0
Draw down: 0
Draw down: 0
S water le: 24

S water me: Not Reported S water 1:

Cas ht: 0
Screen len: 10
Total dept: 24

Date of co: 20070413 Located in: Not Reported

Assoc rpt: N
Depth to b: 0

Drill year: Not Reported

Well seal: 0

Date added: 18991230 Added by: Not Reported Date chang: 18991230 Changed by: Not Reported

 Screen slo:
 .01

 Screened i:
 24

 Screened 1:
 14

 Sustained :
 0

Attatch st: Not Reported

Screen dia: 2

Screen typ: MACHINE SLOTTED Screen mat: PVC

Pump type: Not Reported

Pump capac: 0 Pump set a: 0

Pitless ty: Not Reported Pump inst : Not Reported

Elev sourc: Not Reported

Water leve: 0

Well drill: Not Reported Subcon odh: Not Reported

Site id: OHD700000132910

F97 North 1/2 - 1 Mile Lower

OH WELLS OHD700000124628

Ν

20070413

Well log n: 979421

Well type: WATER WELL U version: Not Reported

End user i: 1407

Cnty code: 61 Twp code: 2635

ASHLAND FACILITY Orig owner: Not Reported Orig own 1: AUGER Drill type: Test type: Not Reported Well use c: **MONITOR** Aquifer ty: Not Reported Loc map ye: Not Reported Loc area: Not Reported

Loc no:

Not Reported Not Reported Sub name: Sub map ye: Sub no: Not Reported Permit no: Not Reported Sec owner: Not Reported Lot no: Not Reported

Sect no:

St dir cod: Not Reported

St no: 1953

LASONTOVILLE RD St name: St type co:

Sec add: Not Reported

Sec add no:

CINCINNATI OH City: State code:

Not Reported Zip: Zone code: Not Reported Horiz x: 1414562.19 Horiz y: 439932.73 Horiz datu: Not Reported

Horiz acc: 0 Horiz acc1:

Horiz ac 1: Not Reported

594 Vert loc: Vert acc: 0

Not Reported Vert acc u: 39.19143 Latitude: Longitude: -84.45461

Not Reported Not Reported Source of: Flowing we:

Test rate: 0 Draw down: 0 Draw down: 0 S water le:

S water me: Not Reported

S water 1: 18991230 Cas ht: 3

Screen len: 10 Total dept: 21

20050310 Date of co: Located in: Not Reported

Assoc rpt: Not Reported

Depth to b: 0

Drill year: Not Reported

Well seal:

BROWN,CLEVE Date added: 20050527 Added by: 18991230 Changed by: Not Reported Date chang:

Screen slo: .01 Screened i: 11 21 Screened 1: Sustained: 0

Attatch st: Not Reported

Screen dia: 0

Screen typ: Not Reported Screen mat: Not Reported

Pump type: Not Reported

Pump capac: 0 Pump set a: 0

Pitless ty: Not Reported Pump inst : Not Reported

Elev sourc: Not Reported

Water leve: 0

Well drill: Not Reported Subcon odh: Not Reported

Site id: OHD700000124628

F98
North OH WELLS OHD700000124629

1/2 - 1 Mile Lower

Well log n: 987123
Well type: WATER WELL U version: Not Reported

End user i: 1407 Cnty code: 61 Twp code:

2635 ASHLAND FACILITY Orig owner: Not Reported Orig own 1: Drill type: **AUGER** Test type: Not Reported **MONITOR** Not Reported Well use c: Aquifer ty: Not Reported Loc area: Not Reported

Loc map ye: Not Loc no: 0

Sub name:Not ReportedSub map ye:Not ReportedSub no:Not ReportedPermit no:Not ReportedSec owner:Not ReportedLot no:Not Reported

Sect no: 0

St dir cod: Not Reported

St no: 1953

St name: LOSENTVILLE St type co: RD

Sec add: Not Reported

Sec add no: 0

City: CINCINNATI State code: OH

Zip: Not Reported
Zone code: Not Reported
Horiz x: 1414562.19
Horiz y: 439932.73
Horiz datu: Not Reported

Horiz acc: 0

Horiz acc1: 0

Horiz ac 1: Not Reported

Vert loc: 594

Vert acc: 0

Vert acc u: Not Reported Latitude: 39.19143 Longitude: -84.45461

Source of : Not Reported Flowing we: Not Reported

 Test rate:
 0

 Draw down:
 0

 Draw down:
 0

 S water le:
 0

S water me: Not Reported S water 1: 18991230

Cas ht: 2
Screen len: 10
Total dept: 23

Date of co: 20050308 Located in: Not Reported

Assoc rpt: Not Reported

Depth to b: 0

Drill year: Not Reported

Well seal: 0

Date added: 20050527 Added by: BROWN,CLEVE Date chang: 18991230 Changed by: Not Reported

 Screen slo:
 .01

 Screened i:
 13

 Screened 1:
 23

 Sustained :
 0

Attatch st: Not Reported

Screen dia: 0

Screen typ: Not Reported Screen mat: Not Reported

Pump type: Not Reported

Pump capac: 0

Pump set a: 0

Pitless ty: Not Reported

Elev sourc: Not Reported

Water leve: 0

Well drill: Not Reported Subcon odh: Not Reported

Site id: OHD700000124629

F99

Pump inst:

Not Reported

OH WELLS

OHD700000132911

North 1/2 - 1 Mile Lower

wer

 Well log n:
 2010017

 Well type:
 WATER WELL
 U version:

Well type: WATER WELL U version: Not Reported End user i: 1407

 Cnty code:
 61
 Twp code:
 2635

 Orig owner:
 Not Reported
 Orig own 1:
 ASHLAND

 Drill type:
 AUGER
 Test type :
 Not Reported

Well use c: MONITOR Aquifer ty: CLA

Loc map ye: Not Reported Loc area: Not Reported

Loc no: 0

Sub name:Not ReportedSub map ye:Not ReportedSub no:Not ReportedPermit no:Not ReportedSec owner:Not ReportedLot no:Not Reported

Sect no: 0

St dir cod: Not Reported

St no: 1953

St name: LOSANTIVILLE St type co: AVE

Sec add: Not Reported

Sec add no: 0

City: CINCINNATI State code: OH

Zip: 45237

Zone code: Not Reported Horiz x: 1414562.19 Horiz y: 439932.73 Horiz datu: Not Reported

Horiz acc: 0 Horiz acc1: 0

Horiz ac 1: Not Reported

Vert loc: 594 Vert acc: 0

Vert acc u: Not Reported Latitude: 39.19143 Longitude: -84.45461

Source of : GLOBAL POSITION SYSTEM Flowing we:

 Test rate:
 0

 Draw down:
 0

 Draw down:
 0

 S water le:
 25

S water me: Not Reported S water 1: 20070413

Cas ht: 0

Ν

Screen len: 10 Total dept: 25

Date of co: 20070413 Located in: Not Reported

Assoc rpt : N
Depth to b: 0

Drill year: Not Reported

Well seal: 0

Date added: 18991230 Added by: Not Reported Date chang: 18991230 Changed by: Not Reported

 Screen slo:
 .01

 Screened i:
 25

 Screened 1:
 15

 Sustained :
 0

Attatch st: Not Reported

2

Screen dia:

Screen typ: MACHINE SLOTTED Screen mat: PVC

Pump type: Not Reported

Pump capac: 0 Pump set a: 0

Pitless ty: Not Reported Pump inst: Not Reported

Elev sourc: Not Reported

Water leve: 0

Well drill: Not Reported Subcon odh: Not Reported

Site id: OHD700000132911

F100
North OH WELLS OHD700000139662

1/2 - 1 Mile Lower

Well log n: 2018289
Well type: WATER WELL U version: Not Reported

End user i: 795
Cnty code: 61 Twp code:

Orig owner: Not Reported Orig own 1: ASHLAND DISTRIBUTION Drill type: AUGER Test type: Not Reported

Drill type:AUGERTest type :Not ReportedWell use c:MONITORAquifer ty:SANDLoc map ye:Not ReportedLoc area:Not Reported

 Loc no:
 0

 Sub name:
 Not Reported

 Sub no:
 Not Reported

 Sub no:
 Not Reported

 Permit no:
 Not Reported

 Sec owner:
 Not Reported

 Lot no:
 Not Reported

Sect no: 0
St dir cod: Not Reported

St no: 1953

St name: LOSANTIVILLE St type co: AVE

Sec add: Not Reported

Sec add no: 0

City: CINCINNATI State code: OH

Zip: 45237 Well Loc: MW-23

Zone code: Not Reported Horiz x: 1414562.19 Horiz y: 439932.73 Horiz datu: Not Reported

Horiz acc: 0 Horiz acc1: 0

Horizacci. U

Horiz ac 1: Not Reported

Vert loc: 594 Vert acc: 30

Vert acc u: Not Reported Latitude: 39.19143 Longitude: -84.45461

Source of: GLOBAL POSITION SYSTEM Flowing we: N

Test rate: 0
Draw down: 0
Draw down: 0
S water le: 0

S water me: Not Reported S water 1: 18991230

 Cas ht:
 2

 Screen len:
 10

 Total dept:
 28

 Date of co:
 200808

Date of co: 20080815 Located in: Not Reported

Assoc rpt: N Depth to b: 0

Drill year: Not Reported

Well seal:

Date added: 18991230 Added by: Not Reported Date chang: 18991230 Changed by: Not Reported

 Screen slo:
 .01

 Screened i:
 28

 Screened 1:
 18

 Sustained :
 0

Attatch st: Not Reported

Screen dia: 2

Screen typ: MACHINE SLOTTED Screen mat: PVC

Pump type: Not Reported

Pump capac: 0 Pump set a: 0

Pitless ty: Not Reported Pump inst: Not Reported

Elev sourc: Not Reported

Water leve:

Well drill: Not Reported Subcon odh: Not Reported

Site id: OHD700000139662

F101
North
1/2 - 1 Mile
OH WELLS
OHD700000139664

Well log n: 2018291

Lower

Well type: WATER WELL U version: Not Reported End user i: Not Reported

Cnty code: 61 Twp code: 2635

Orig owner: Not Reported Orig own 1: ASHLAND DISTRIBUTION

Drill type: AUGER Test type: Not Reported Well use c: MONITOR Aquifer ty: CLA

Loc map ye: Not Reported Loc area: Not Reported

Loc no: 0

Sub name:Not ReportedSub map ye:Not ReportedSub no:Not ReportedPermit no:Not ReportedSec owner:Not ReportedLot no:Not Reported

Sect no: 0

St dir cod: Not Reported

St no: 1953

St name: LOSANTIVILLE St type co: AVE

Sec add: Not Reported

Sec add no: 0

City: CINCINNATI State code: OH

Zip: 45237

Well Loc: MW-24

Zone code: Not Reported Horiz x: 1414562.19 Horiz y: 439932.73 Horiz datu: Not Reported

Horiz acc: 0

Horiz acc1: 0

Horiz ac 1: Not Reported

Vert loc: 594 Vert acc: 30

Vert acc u: Not Reported Latitude: 39.19143 Longitude: -84.45461

Source of: GLOBAL POSITION SYSTEM Flowing we: N

Test rate: 0
Draw down: 0
Draw down: 0
S water le: 0

S water me: Not Reported S water 1: 18991230

 Cas ht:
 0

 Screen len:
 10

 Total dept:
 30

Date of co: 20080812 Located in: Not Reported

Assoc rpt : N Depth to b: 0

Drill year: Not Reported

Well seal: 0

Date added: 18991230 Added by: Not Reported Date chang: 18991230 Changed by: Not Reported

 Screen slo:
 .01

 Screened i:
 30

 Screened 1:
 20

 Sustained :
 0

Attatch st: Not Reported

Screen dia: 2

Screen typ: MACHINE SLOTTED Screen mat: PVC

Pump type: Not Reported

Pump capac: 0 Pump set a: 0

Pitless ty: Not Reported

Elev sourc: Not Reported

Water leve: 0

Well drill: Not Reported Subcon odh: Not Reported

Site id: OHD700000139664

F102
North OH WELLS OHD700000132912

Pump inst:

1/2 - 1 Mile Lower

Well log n: 2010018

Well type: WATER WELL U version: Not Reported

End user i: 1407

Cnty code: 61 Twp code: 2635 **ASHLAND** Orig owner: Not Reported Orig own 1: Drill type: **AUGER** Test type: Not Reported Well use c: **MONITOR** Aquifer ty: CLA

Loc map ye: Not Reported Loc area: Not Reported

Loc no: 0

Sub name: Not Reported Sub map ye: Not Reported

Not Reported

Sub no: Not Reported Permit no: Not Reported Sec owner: Not Reported Lot no: Not Reported

Sect no: 0

St dir cod: Not Reported

St no: 1953

St name: LOSANTIVILLE St type co: AVE

Sec add: Not Reported

Sec add no: 0

City: CINCINNATI State code: OH

 Zip:
 45237

 Zone code:
 Not Reported

 Horiz x:
 1414562.19

 Horiz y:
 439932.73

 Horiz datu:
 Not Reported

Horiz acc: 0 Horiz acc1: 0

Horiz ac 1: Not Reported

Vert loc: 594 Vert acc: 0

Vert acc u: Not Reported Latitude: 39.19143 Longitude: -84.45461

Source of : GLOBAL POSITION SYSTEM Flowing we:

Test rate: 0
Draw down: 0
Draw down: 0
S water le: 30

S water me: Not Reported S water 1: 20070412

 Cas ht:
 0

 Screen len:
 10

 Total dept:
 30

Date of co: 20070412 Located in: Not Reported

Assoc rpt: N
Depth to b: 0

Drill year: Not Reported

Well seal:

Date added: 18991230 Added by: Not Reported Date chang: 18991230 Changed by: Not Reported

 Screen slo:
 .01

 Screened i:
 30

 Screened 1:
 20

 Sustained :
 0

Attatch st: Not Reported

Screen dia: 2

Screen typ: MACHINE SLOTTED Screen mat: PVC

Pump type: Not Reported

Pump capac: 0 Pump set a: 0

Pitless ty: Not Reported Pump inst : Not Reported

Elev sourc: Not Reported

Water leve: 0

Well drill: Not Reported Subcon odh: Not Reported

Site id: OHD700000132912

F103 North 1/2 - 1 Mile Lower

OH WELLS OHD700000139485

Ν

Well log n: 2018292

Well type: WATER WELL U version: End user i: 795

Tup code: 262

Not Reported

Cnty code: 61 Twp code: 2635
Orig owner: Not Reported Orig own 1: ASHLAND DISTRIBUTION

Drill type:AUGERTest type :Not ReportedWell use c:MONITORAquifer ty:SANDLoc map ye:Not ReportedLoc area:Not Reported

Loc no: 0

Sub name:Not ReportedSub map ye:Not ReportedSub no:Not ReportedPermit no:Not ReportedSec owner:Not ReportedLot no:Not Reported

Sect no: 0

St dir cod: Not Reported St no: 1953

St name: LOSANTIVILLE St type co: AVE

Sec add: Not Reported

Sec add no: 0

City: CINCINNATI State code: OH

Zip: 45237 Well Loc: MW-22

Zone code: Not Reported Horiz x: 1414562.19 Horiz y: 439932.73 Horiz datu: Not Reported

Horiz acc: 0 Horiz acc1: 0

Horiz ac 1: Not Reported

Vert loc: 594 Vert acc: 30

Vert acc u: Not Reported Latitude: 39.19143

Longitude: -84.45461

Source of : GLOBAL POSITION SYSTEM Flowing we: N

Test rate: 0
Draw down: 0
Draw down: 0
S water le: 0

S water me: Not Reported S water 1: 18991230

 Cas ht:
 2

 Screen len:
 10

 Total dept:
 35

 Date of co:
 2008081

Date of co: 20080814 Located in: Not Reported

Assoc rpt: N
Depth to b: 0

Drill year: Not Reported

Well seal: 0

Date added: 18991230 Added by: Not Reported Date chang: 18991230 Changed by: Not Reported

 Screen slo:
 .01

 Screened i:
 35

 Screened 1:
 25

 Sustained :
 0

Attatch st: Not Reported

Screen dia: 2

Screen typ: MACHINE SLOTTED Screen mat: PVC

Pump type: Not Reported

Pump capac: 0 Pump set a: 0

Pitless ty: Not Reported Pump inst: Not Reported

Elev sourc: GLOBAL POSITIONING SYSTEM

Water leve:

Well drill: Not Reported Subcon odh: Not Reported

OHD700000139485 Site id:

G104 OHD700000097634 **OH WELLS**

NW 1/2 - 1 Mile Lower

> Well log n: 899296 Well type: WATER WELL U version: Not Reported

End user i: 1407

Cnty code: 61 Twp code: Not Reported Orig owner: Not Reported Orig own 1: ABRAMS SWIFTON SVC C

Drill type: Ρ **AUGER** Test type: **MONITOR** Well use c: Aquifer ty: SAND Not Reported

Loc map ye: Not Reported Loc area:

Loc no: Sub name: Not Reported Sub map ye: Not Reported Sub no: Not Reported Permit no: Not Reported

Sec owner: Not Reported Lot no: Not Reported

Sect no:

St dir cod: Not Reported

St no: 7111

READING RD St name: St type co:

Not Reported Sec add:

Sec add no:

City: **CINCINNATI** State code: OH

Zip: Not Reported Not Reported Zone code: 1412137.79 Horiz x: Horiz y: 439515.38 Horiz datu: Not Reported

Horiz acc: 0

Horiz acc1: 0

Horiz ac 1: Not Reported

Vert loc: 560

Vert acc: 0

Not Reported Vert acc u: 39.19014 Latitude: -84.46313 Longitude:

Source of: Not Reported Flowing we: Ν

Test rate: Draw down: 0 0 Draw down: S water le: 0

S water me: Not Reported S water 1: 18991230

Cas ht: 0 Screen len: 0 Total dept: 50

20000111 Located in: Not Reported Date of co:

Assoc rpt: Not Reported

Depth to b: 0

Drill year: Not Reported

Well seal: 0

Date added: 18991230 Added by: Not Reported Date chang: 18991230 Changed by: Not Reported

Screen slo: 0 Screened i: 0 Screened 1: 0 Sustained: 0

Attatch st: Not Reported

Screen dia: 0

Screen typ: Not Reported Screen mat: Not Reported

Pump type: Not Reported

Pump capac: 0 0 Pump set a:

Pitless ty: Not Reported

Elev sourc: Not Reported

Water leve:

Well drill: Not Reported Subcon odh: Not Reported

OHD700000097634 Site id:

Pump inst:

Not Reported

OH WELLS

RD

OHD700000097635

G105 NW 1/2 - 1 Mile Lower

> Well log n: 899295 WATER WELL

Well type: U version: Not Reported End user i: 1407

Cnty code: 61 Twp code: Not Reported

ABRAMS SWIFTON SVC C Orig owner: Not Reported Orig own 1:

Drill type: AUGER Test type:

Well use c: **MONITOR** Aquifer ty: **ASPHALT** Not Reported

Not Reported Loc map ye: Loc area:

Loc no:

Sub name: Not Reported Sub map ye: Not Reported Not Reported Not Reported Sub no: Permit no: Sec owner: Not Reported Not Reported Lot no:

Sect no: 0

St dir cod: Not Reported

St no: 7111 **READING** St name: St type co:

Sec add: Not Reported

Sec add no:

City: CINCINNATI State code: OH

Zip: Not Reported Not Reported Zone code: 1412137.79 Horiz x:

Horiz y: 439515.38 Horiz datu: Not Reported

0 Horiz acc: 0 Horiz acc1:

Horiz ac 1: Not Reported

Vert loc: 560 Vert acc: 0

Vert acc u: Not Reported Latitude: 39.19014 Longitude: -84.46313

Source of: Not Reported Flowing we: Ν

Test rate: 0 0 Draw down: Draw down: 0 S water le: 0

S water me: Not Reported S water 1: 18991230

Cas ht:

Screen len: 0 Total dept: 20

Date of co: 20000111 Located in: Not Reported

Assoc rpt : Not Reported

Depth to b: 0

Drill year: Not Reported

Well seal: 0

Date added: 18991230 Added by: Not Reported Date chang: 18991230 Changed by: Not Reported

 Screen slo:
 0

 Screened i:
 0

 Screened 1:
 0

 Sustained :
 0

Attatch st: Not Reported

Screen dia: 0

Screen typ: Not Reported Screen mat: Not Reported

Pump type: Not Reported

Pump capac: 0
Pump set a: 0

Pitless ty: Not Reported Pump inst: Not Reported

Elev sourc: Not Reported

Water leve: 0

Well drill: Not Reported Subcon odh: Not Reported

Site id: OHD700000097635

G106 NW OH WELLS OHD70000097636

NW 1/2 - 1 Mile Lower

Well log n: 899294

Well type: WATER WELL U version: Not Reported End user i: 1407

Cnty code: 61 Twp code: Not Reported
Orig owner: Orig own 1: ABRAMS SWIFTON SVC C

Drill type:AUGERTest type :PWell use c:MONITORAquifer ty:ASPHALTLoc map ye:Not ReportedLoc area:Not Reported

 Loc no:
 0

 Sub name:
 Not Reported
 Sub map ye:
 Not Reported

 Sub no:
 Not Reported
 Permit no:
 Not Reported

 Sec owner:
 Not Reported
 Lot no:
 Not Reported

Sect no: 0

St dir cod: Not Reported
St no: 7111

St name: READING St type co: RD

Sec add: Not Reported

Sec add no: 0

 City:
 CINCINNATI
 State code:

 Zip:
 Not Reported

 Zone code:
 Not Reported

 Horiz x:
 1412137.79

 Horiz y:
 439515.38

Horiz datu: Not Reported Horiz acc: 0

Horiz acc1: 0
Horiz ac 1: Not Reported

Vert loc: 560 Vert acc: 0 OH

Vert acc u: Not Reported Latitude: 39.19014 Longitude: -84.46313

Not Reported Source of: Flowing we: Ν

Test rate: 0 Draw down: 0 Draw down: 0 S water le: 0

Not Reported S water 1: 18991230 S water me:

Cas ht: 0 Screen len: 0 Total dept: 17

Date of co: 20000110 Located in: Not Reported

Assoc rpt: Not Reported Depth to b: 0

Drill year: Not Reported

Well seal: 0

18991230 Added by: Not Reported Date added: 18991230 Date chang: Changed by: Not Reported

Screen slo: 0 Screened i: 0 Screened 1: 0 Sustained: 0

Attatch st: Not Reported

Screen dia: 0

Screen typ: Not Reported Screen mat: Not Reported

Pump type: Not Reported

Pump capac: 0 Pump set a: 0

Pitless ty: Not Reported Pump inst: Not Reported

Elev sourc: Not Reported

Water leve:

Not Reported Subcon odh: Not Reported Well drill:

OHD700000097636 Site id:

107 **OH WELLS** OHD700000093873 **ESE**

1/2 - 1 Mile Higher

> Well log n: 881617 Well type: WATER WELL U version: !

End user i: 1407 Cnty code: 61 Twp code: 583 Orig owner: Not Reported Orig own 1: **FUSITE** Drill type: AUGER Test type: Not Reported **MONITOR** SAND AND GRAVEL Well use c: Aquifer ty:

Loc map ye: Not Reported Loc area: Not Reported

Loc no:

Not Reported Not Reported Sub name: Sub map ye: Not Reported Sub no: Permit no: Not Reported Sec owner: Not Reported Lot no: Not Reported

Sect no: 0

St dir cod: Not Reported

St no: 5623

MONTGOMERY RD St name: St type co:

Sec add: Not Reported

Sec add no:

CINCINNATI City: State code: OH

Zip: Not Reported

Flowing we:

Not Reported

Not Reported Zone code: Horiz x: 1418465.17 Horiz y: 434362.2 Not Reported Horiz datu:

Horiz acc: 0 Horiz acc1: 0

Horiz ac 1: Not Reported

Vert loc: 648

Vert acc:

Not Reported Vert acc u: 39.17637 Latitude: Longitude: -84.44042 Source of: Not Reported

Test rate: 0 0 Draw down:

Draw down: 0 S water le:

Not Reported S water 1: 18991230 S water me:

Cas ht: 0 Screen len: 10 Total dept: 25

Date of co: 19980416 Located in: Not Reported

Assoc rpt: Not Reported

Depth to b: 0

Drill year: Not Reported

Well seal:

CUTLER Date added: 19991216 Added by: 19991216 Changed by: **CUTLER** Date chang:

Screen slo: 0 Screened i: 0 Screened 1: 0 Sustained: 0

Attatch st: Not Reported

Screen dia: 0

Screen typ: Not Reported Screen mat: Not Reported

Pump type: Not Reported

Pump capac: 0

Pump set a:

Pitless ty: Not Reported Pump inst: Not Reported

Elev sourc: Not Reported

Water leve:

Well drill: Not Reported Subcon odh: Not Reported

OHD700000093873 Site id:

H108

SSW 1/2 - 1 Mile **OH WELLS** OHD700000293082 Lower

Well log n: 756921

WATER WELL Well type: U version: !

End user i: 1488

Cnty code: 61 Twp code: 665 Orig owner: Not Reported Orig own 1: **NORCO** Drill type: **AUGER** Test type: Not Reported **MONITOR** FILL MATERIAL Well use c: Aquifer ty: Loc map ye: Not Reported Loc area: Not Reported

Loc no:

Sub name: Not Reported Sub map ye: Not Reported

St type co:

State code:

AVE

ОН

19980730

Not Reported

Sub no: Not Reported Permit no: MW#17
Sec owner: Not Reported Lot no: Not Reported

Sect no: 0

St dir cod: Not Reported St no: 4953 St name: SECTION

Sec add: Not Reported

Sec add no: 0

City: NORWOOD

 Zip:
 45212

 Zone code:
 Not Reported

 Horiz x:
 1412529.55

 Horiz y:
 431448.56

 Horiz datu:
 NAD27

 Horiz acc :
 0

 Horiz acc1:
 0

Horiz ac 1: Not Reported

Vert loc: 611 Vert acc: 0

Vert acc u: Not Reported Latitude: 39.168019
Longitude: -84.461135

Source of : GEOCODE Flowing we: Not Reported

 Test rate:
 0

 Draw down:
 0

 Draw down:
 0

 S water le:
 14

S water me: Not Reported S water 1:

 Cas ht:
 0

 Screen len:
 15

 Total dept:
 26

Date of co: 19980730 Located in: Not Reported

Assoc rpt : Not Reported

Depth to b: 0

Drill year: Not Reported

Well seal: 0

Date added: 19991214 Added by: CUTLER Date chang: 19991214 Changed by: CUTLER

Screen slo: 0
Screened i: 0
Screened 1: 0
Sustained : 0

Attatch st: Not Reported

Screen dia: 0

Screen typ: Not Reported Screen mat: Not Reported

Pump type: Not Reported

Pump capac: 0
Pump set a: 0

Pitless ty: Not Reported Pump inst :

Elev sourc: Not Reported

Water leve: 0

Well drill: Not Reported Subcon odh: Not Reported

Site id: OHD700000293082

H109 SSW 1/2 - 1 Mile Lower

OH WELLS OHD700000293083

Well log n: 756922
Well type: WATER WELL U version: !

End user i: 1488

665 Cnty code: 61 Twp code: Orig owner: Not Reported Orig own 1: **NORCO** AUGER Drill type: Test type: Not Reported Well use c: **MONITOR** Aquifer ty: FILL MATERIAL Loc map ye: Not Reported Loc area: Not Reported

Loc no: 0

Sub name:Not ReportedSub map ye:Not ReportedSub no:Not ReportedPermit no:MW#18Sec owner:Not ReportedLot no:Not Reported

Sect no: 0

St dir cod: Not Reported St no: 4953

St name: SECTION St type co: AVE

Sec add: Not Reported

Sec add no: 0

City: NORWOOD State code: OH

 Zip:
 43212

 Zone code:
 Not Reported

 Horiz x:
 1412504.12

 Horiz y:
 431452.76

 Horiz acc:
 0

Horiz acc : 0
Horiz acc1: 0

Horiz ac 1: Not Reported

Vert loc: 611 Vert acc: 0

Vert acc u: Not Reported
Latitude: 39.168033
Longitude: -84.461221

Source of : GEOCODE Flowing we: Not Reported

 Test rate:
 0

 Draw down:
 0

 Draw down:
 0

 S water le:
 16

S water me: Not Reported S water 1: 19980730

Cas ht: 0

Screen len: 15 Total dept: 26 Date of co: 1998

Date of co: 19980829 Located in: Not Reported

Assoc rpt : Not Reported

Depth to b: 0

Drill year: Not Reported

Well seal: 0

Date added: 19991214 Added by: CUTLER Date chang: 19991214 Changed by: CUTLER

Screen slo: 0
Screened i: 0
Screened 1: 0
Sustained : 0

Attatch st: Not Reported

Screen dia: 0

Screen typ: Not Reported Screen mat: Not Reported

Pump type: Not Reported

Pump capac: 0 Pump set a: 0

Pitless ty: Not Reported Pump inst: Not Reported

Elev sourc: Not Reported

Water leve:

Well drill: Not Reported Subcon odh: Not Reported

OHD700000293083 Site id:

H110 **OH WELLS** OHDM10000004401 SSW

1/2 - 1 Mile Lower

Draw down:

Well log n: 756921 Well type: W U version: !

End user i: 1488

665 Cnty code: 61 Twp code: Orig owner: Not Reported Orig own 1: **NORCO** Drill type: Α Test type: Not Reported Well use c: Μ Aquifer ty: FIL

Loc map ye: Not Reported Loc area: Not Reported

Loc no:

Sub name: Not Reported Sub map ye: Not Reported MW#17 Sub no: Not Reported Permit no:

Sec owner: Not Reported Lot no: Not Reported

Sect no: 0 St dir cod: Not Reported

St no: 4953 **SECTION** AVE St name: St type co:

Not Reported Sec add:

Sec add no:

City: **NORWOOD** State code: OH

Zip: 45212 Not Reported Well loc d: Zone code: Not Reported Horiz x: 1412529.55 Horiz y: 431448.56

Horiz datu: NAD27 Horiz acc: 0 Horiz acc1: 0 Horiz ac 1: Not Reported

Vert loc: 611 Vert acc: 0

0

Not Reported Vert acc u: 39.168019 Latitude:

Longitude: -84.461135 Source of: **GEOCODE** Flowing we: Not Reported

Test rate: 0 0 Draw down:

S water le: 14 30-JUL-98

Not Reported S water me: S water 1: Cas ht: 0 Screen len: 15

Total dept: 26 Date of co: 30-JUL-98 Located in: Not Reported

Assoc rpt: Not Reported

Depth to b: Drill year: Not Reported

Comments: Not Reported Well seal:

14-DEC-99 Added by: **CUTLER** Date added: Date chang: 14-DEC-99 Changed by: **CUTLER**

Screen slo: 0
Screened i: 0
Screened 1: 0
Sustained : 0

Attatch st: Not Reported

Screen dia: 0

Screen typ: Not Reported Screen mat: Not Reported

Pump type: Not Reported

Pump capac: 0

Pump set a: 0

Pitless ty: Not Reported Pump inst: Not Reported

Elev sourc: Not Reported

Water leve: 0

Well drill: Not Reported Subcon odh: Not Reported

Site id: OHDM10000004401

H111
SSW OH WELLS OHDM10000004400
1/2 - 1 Mile

Well log n: 756921

Lower

Well type: U version: !

End user i: 1488

Cnty code:61Twp code:665Orig owner:Not ReportedOrig own 1:NORCODrill type:ATest type :Not Reported

Well use c: M Aquifer ty: FIL

Loc map ye: Not Reported Loc area: Not Reported

Loc no: 0

Sub name:Not ReportedSub map ye:Not ReportedSub no:Not ReportedPermit no:MW#17Sec owner :Not ReportedLot no:Not Reported

Sect no: 0

St dir cod: Not Reported

 St no:
 4953

 St name:
 SECTION

 St type co:
 AVE

Sec add: Not Reported

Sec add no: 0

City: NORWOOD State code: OH Zip: 45212

Well loc d: Not Reported
Zone code: Not Reported
Horiz x: 1412529.55
Horiz y: 431448.56
Horiz datu: NAD27

Horiz datu: NAD27
Horiz acc: 0
Horiz acc1: 0

Horiz ac 1: Not Reported

Vert loc: 611 Vert acc: 0

Vert acc u: Not Reported Latitude: 39.168019 Longitude: -84.461135

Source of : GEOCODE Flowing we: Not Reported

 Test rate:
 0

 Draw down:
 0

 Draw down:
 0

 S water le:
 14

S water me: Not Reported S water 1: 30-JUL-98

Cas ht: 0

Screen len: 15 Total dept: 26

Date of co: 30-JUL-98 Located in: Not Reported

Assoc rpt : Not Reported

Depth to b: 0

Drill year: Not Reported Comments: Not Reported

Well seal: 0

Date added: 14-DEC-99 Added by: CUTLER Date chang: 14-DEC-99 Changed by: CUTLER

 Screen slo:
 0

 Screened i:
 0

 Screened 1:
 0

 Sustained :
 0

Attatch st: Not Reported

Screen dia: 0

Screen typ: Not Reported Screen mat: Not Reported

Pump type: Not Reported

Pump capac: 0
Pump set a: 0

Pitless ty: Not Reported Pump inst: Not Reported

Elev sourc: Not Reported

Water leve: 0

Well drill: Not Reported Subcon odh: Not Reported

Site id: OHDM10000004400

H112
SSW OH WELLS OHDM10000004403
1/2 - 1 Mile

1/2 - 1 Mile Lower

 Well log n:
 756921

 Well type:
 W
 U version:
 !

End user i: 1488 Cnty code: 61 Twp code: 665

Orig owner: Not Reported Orig own 1: NORCO
Drill type: A Test type: Not Reported
Well use c: M Aquifer ty: FIL

Loc map ye: Not Reported Loc area: Not Reported

Loc no: 0
Sub name: Not Reported Sub map ye: Not Reported Sub no: Not Reported Permit no: MW#17
Sec owner: Not Reported Lot no: Not Reported

Sect no: 0

St dir cod: Not Reported St no: 4953

St name: SECTION St type co: AVE

Sec add: Not Reported

Sec add no: 0

City: NORWOOD State code: OH

 Zip:
 45212

 Well loc d:
 Not Reported

 Zone code:
 Not Reported

 Horiz x:
 1412529.55

 Horiz y:
 431448.56

 Horiz datu:
 NAD27

Horiz acc: 0 Horiz acc1: 0

Horiz ac 1: Not Reported

Vert loc: 611 Vert acc: 0

Vert acc u: Not Reported
Latitude: 39.168019
Longitude: -84.461135
Source of: GEOCODE

Source of : GEOCODE Flowing we: Not Reported

 Test rate:
 0

 Draw down:
 0

 Draw down:
 0

 S water le:
 14

S water me: Not Reported S water 1: 30-JUL-98

 Cas ht:
 0

 Screen len:
 15

 Total dept:
 26

Date of co: 30-JUL-98 Located in: Not Reported

Assoc rpt: Not Reported Depth to b: 0

Drill year: Not Reported Comments: Not Reported

Well seal: 0

Date added: 14-DEC-99 Added by: CUTLER Date chang: 14-DEC-99 Changed by: CUTLER

 Screen slo:
 0

 Screened i:
 0

 Screened 1:
 0

 Sustained :
 0

Attatch st: Not Reported

Screen dia: 0

Screen typ: Not Reported Screen mat: Not Reported

Pump type: Not Reported

Pump capac: 0
Pump set a: 0

Pitless ty: Not Reported Pump inst: Not Reported

Elev sourc: Not Reported

Water leve: 0

Well drill: Not Reported Subcon odh: Not Reported

Site id: OHDM10000004403

H113 SSW OH WELLS OHDM10000004402

1/2 - 1 Mile Lower

Well log n: 756921

Well type: W U version: !

 End user i:
 1488

 Cnty code:
 61
 Twp code:
 665

 Orig owner:
 Not Reported
 Orig own 1:
 NORCO

 Drill type:
 A
 Test type :
 Not Reported

Well use c: M Aquifer ty: FIL

Loc map ye: Not Reported Loc area:

Loc no:

Sub name: Not Reported Sub map ye: Not Reported Sub no: Not Reported Permit no: MW#17
Sec owner: Not Reported Lot no: Not Reported

Sect no: 0
St dir cod: Not Reported

 St no:
 4953

 St name:
 SECTION

 St type co:
 AVE

Sec add: Not Reported

 Sec add no:
 0

 City:
 NORWOOD
 State code:
 OH

Zip: 45212

Not Reported

Well loc d: Not Reported Zone code: Not Reported Horiz x: 1412529.55 431448.56 Horiz y: NAD27 Horiz datu: Horiz acc: 0 Horiz acc1: 0

Horiz ac 1: Not Reported

Vert loc: 611 Vert acc: 0

Not Reported Vert acc u: 39.168019 Latitude: Longitude: -84.461135

Source of: **GEOCODE** Flowing we: Not Reported

Test rate: 0 Draw down: 0 Draw down: 0 S water le: 14

Not Reported S water me: S water 1: 30-JUL-98

Cas ht: 0 Screen len: 15 Total dept: 26

30-JUL-98 Date of co: Located in: Not Reported

Assoc rpt: Not Reported

Depth to b:

Drill year: Not Reported Comments: Not Reported

Well seal:

Date added: 14-DEC-99 Added by: **CUTLER** 14-DEC-99 Changed by: **CUTLER** Date chang:

Screen slo: Screened i: 0 0 Screened 1:

Sustained: 0

Attatch st: Not Reported

Screen dia:

Not Reported Screen typ: Screen mat: Not Reported

Pump type: Not Reported

Pump capac: 0 Pump set a:

Pitless ty: Not Reported Pump inst: Not Reported

Not Reported Elev sourc:

Water leve: 0

Well drill: Not Reported Subcon odh: Not Reported

Site id: OHDM10000004402

H114 **OH WELLS** OHDM1000004405

Well log n: 756922

1/2 - 1 Mile Lower

> Well type: W U version: !

End user i: 1488

Cnty code: 61 Twp code: 665 Orig owner: **NORCO** Not Reported Orig own 1: Not Reported Drill type: Test type: Α

Well use c: Aquifer ty: FIL

Loc map ye: Not Reported Loc area: Not Reported

Loc no:

Not Reported Sub name: Sub map ye: Not Reported

Sub no: Not Reported Permit no: MW#18
Sec owner: Not Reported Lot no: Not Reported

Sect no: 0

St dir cod: Not Reported St no: 4953 St name: SECTION

Sec add: Not Reported

Sec add no: 0

City: NORWOOD

 Zip:
 43212

 Well loc d:
 Not Reported

 Zone code:
 Not Reported

 Horiz x:
 1412504.12

 Horiz y:
 431452.76

 Horiz datu:
 NAD27

Horiz acc: 0 Horiz acc1: 0

Horiz ac 1: Not Reported

Vert loc: 611 Vert acc: 0

Vert acc u: Not Reported Latitude: 39.168033 Longitude: -84.461221

Source of : GEOCODE

 Test rate:
 0

 Draw down:
 0

 Draw down:
 0

 S water le:
 16

S water me: Not Reported

Cas ht: 0
Screen len: 15
Total dept: 26

Date of co: 29-AUG-98

Assoc rpt: Not Reported

Depth to b: 0

Drill year: Not Reported
Comments: Not Reported

Well seal:

Date added: 14-DEC-99
Date chang: 14-DEC-99

 Screen slo:
 0

 Screened i:
 0

 Screened 1:
 0

 Sustained :
 0

Attatch st: Not Reported

Screen dia: 0

Screen typ: Not Reported

Pump type: Not Reported

Pump capac: 0
Pump set a: 0

Pitless ty: Not Reported

Elev sourc: Not Reported

Water leve: 0

Well drill: Not Reported

Site id: OHDM10000004405

St type co: AVE

State code: OH

Flowing we: Not Reported

_ ...

S water 1: 30-JUL-98

Located in: Not Reported

.....

Added by: CUTLER

Changed by: CUTLER

Screen mat:

Subcon odh:

Not Reported

Pump inst: Not Reported

Not Reported

Map ID
Direction
Distance
Flancation

Database EDR ID Number Elevation H115 **OH WELLS** OHDM10000004404 1/2 - 1 Mile Lower Well log n: 756922 Well type: W U version: ! End user i: 1488 665 Cnty code: 61 Twp code: Orig owner: Not Reported Orig own 1: **NORCO** Drill type: Test type: Not Reported Well use c: M Aquifer ty: FIL Not Reported Loc area: Not Reported Loc map ye: Loc no: 0 Sub name: Not Reported Sub map ye: Not Reported Not Reported Permit no: MW#18 Sub no: Not Reported Sec owner: Lot no: Not Reported Sect no: 0 St dir cod: Not Reported St no: 4953 **SECTION** St name: St type co: AVE Sec add: Not Reported Sec add no: City: NORWOOD State code: OH Zip: 43212 Well loc d: Not Reported Zone code: Not Reported 1412504.12 Horiz x: 431452.76 Horiz y: Horiz datu: NAD27 0 Horiz acc: 0 Horiz acc1: Horiz ac 1: Not Reported Vert loc: 611 Vert acc: 0 Not Reported Vert acc u: 39.168033 Latitude: Longitude: -84.461221 Source of: **GEOCODE** Flowing we: Not Reported Test rate: 0 0 Draw down: Draw down: 0 S water le: 16 S water me: Not Reported S water 1: 30-JUL-98 Cas ht: 0 15 Screen len: Total dept: 26 29-AUG-98 Date of co: Located in: Not Reported Not Reported Assoc rpt: Depth to b: 0 Drill year: Not Reported Comments: Not Reported Well seal: 14-DEC-99 **CUTLER** Date added: Added by: 14-DEC-99 Changed by: **CUTLER** Date chang:

Screen slo: 0
Screened i: 0
Screened 1: 0
Sustained : 0

Attatch st: Not Reported

Screen dia: 0

Screen typ: Not Reported Screen mat: Not Reported

Pump type: Not Reported

Pump capac: 0

Pump set a: 0

Pitless ty: Not Reported Pump inst :

Elev sourc: Not Reported

Water leve: 0

Well drill: Not Reported Subcon odh: Not Reported

Site id: OHDM10000004404

H116
SSW OH WELLS OHDM10000004407
1/2 - 1 Mile

Lower

 Well log n:
 756922

 Well type:
 W
 U version:
 !

End user i: 1488

Cnty code: 61 Twp code: 665
Orig owner: Not Reported Orig own 1: NORCO

Drill type: A Test type: Not Reported Well use c: M Aquifer ty: FIL

Loc map ye: Not Reported Loc area: Not Reported

Loc no: 0

Sub name: Not Reported Sub map ye: Not Reported Sub no: Not Reported Permit no: MW#18

Sub no:Not ReportedPermit no:MW#18Sec owner:Not ReportedLot no:Not Reported

Sect no: 0

St dir cod: Not Reported

St no: 4953
St name: SECTION St type co: AVE

Sec add: Not Reported

Sec add no: 0

City: NORWOOD State code: OH Zip: 43212

Well loc d: Not Reported Zone code: Not Reported Horiz x: 1412504.12 Horiz y: 431452.76 Horiz datu: NAD27

Horiz acc: 0
Horiz acc1: 0

Horiz ac 1: Not Reported

Vert loc: 611 Vert acc: 0

Vert acc u: Not Reported Latitude: 39.168033 Longitude: -84.461221

Source of: GEOCODE Flowing we: Not Reported

Test rate: 0
Draw down: 0
Draw down: 0
S water le: 16

S water me: Not Reported S water 1: 30-JUL-98

Cas ht: 0

Not Reported

Screen len: 15 Total dept: 26

Date of co: 29-AUG-98 Located in: Not Reported

Assoc rpt: Not Reported

Depth to b: 0

Drill year: Not Reported Comments: Not Reported

Well seal:

14-DEC-99 **CUTLER** Date added: Added by: 14-DEC-99 **CUTLER** Changed by: Date chang:

Screen slo: 0 Screened i: 0 Screened 1: 0 Sustained: 0

Attatch st: Not Reported Screen dia: 0

Screen typ: Not Reported

Screen mat: Not Reported

Not Reported Pump type:

Pump capac: 0 Pump set a: 0

Pitless ty: Not Reported Pump inst: Not Reported

Elev sourc: Not Reported

Water leve:

Well drill: Subcon odh: Not Reported Not Reported

OHDM10000004407 Site id:

H117 **OH WELLS** OHDM10000004406

SSW 1/2 - 1 Mile Lower

> Well log n: 756922 Well type: W U version: !

> End user i: 1488

Cnty code: 61 Twp code: 665 Orig owner: NORCO Not Reported Orig own 1: Drill type: Α Test type: Not Reported Well use c: Μ Aquifer ty: FIL

Loc map ye: Not Reported Loc area: Not Reported Loc no: Sub name: Not Reported Sub map ye: Not Reported

MW#18 Sub no: Not Reported Permit no: Not Reported Sec owner: Not Reported Lot no: Sect no:

St dir cod: Not Reported

4953 St no: **SECTION** AVE St name: St type co:

Sec add: Not Reported

Sec add no: **NORWOOD** State code: ОН City:

Zip: 43212 Well loc d: Not Reported Zone code: Not Reported Horiz x: 1412504.12 Horiz y: 431452.76

NAD27 Horiz datu: Horiz acc: 0

Horiz acc1: Not Reported Horiz ac 1:

Vert loc: 611 Vert acc: 0

Located in:

Not Reported Vert acc u: Latitude: 39.168033 Longitude: -84.461221

GEOCODE Source of:

Flowing we: Not Reported

30-JUL-98

Not Reported

Test rate: 0 Draw down: 0 Draw down: 0 S water le: 16

Not Reported S water 1: S water me:

Cas ht: 0 Screen len: 15 Total dept: 26

Date of co: 29-AUG-98

Assoc rpt: Not Reported

Depth to b: 0 Drill year: Not Reported

Comments: Not Reported Well seal: 0

Date added: 14-DEC-99 **CUTLER** Added by: Date chang: 14-DEC-99 Changed by: **CUTLER**

Screen slo: 0 Screened i: 0 Screened 1: 0 0 Sustained:

Attatch st: Not Reported

Screen dia:

Not Reported Screen typ: Screen mat: Not Reported

Not Reported Pump type:

Pump capac: 0 Pump set a: 0

Pitless ty: Not Reported Pump inst: Not Reported

Elev sourc: Not Reported

Water leve: 0

Well drill: Subcon odh: Not Reported Not Reported

Site id: OHDM10000004406

H118 SSW **OH WELLS** OHD700000292809

Loc area:

1/2 - 1 Mile Lower

Loc map ye:

Well log n: 756920 Well type: WATER WELL U version: !

Not Reported

End user i: 1488 Cnty code: Twp code: 665 Orig owner: Not Reported Orig own 1: **NORCO AUGER** Test type: Not Reported Drill type: **MONITOR** FILL MATERIAL Well use c: Aquifer ty:

Loc no: 0

Not Reported Sub name: Not Reported Sub map ye: Sub no: Not Reported Permit no: MW#16 Not Reported Not Reported Sec owner: Lot no:

Sect no:

St dir cod: Not Reported

St no: 4953 St name: **SECTION**

AVE St type co: Not Reported

Sec add:

Sec add no:

NORWOOD OH City: State code:

Zip: 45212 Not Reported

Flowing we:

Not Reported

Not Reported

OH WELLS

OHD700000329492

Not Reported Zone code: Horiz x: 1412432.23 Horiz y: 431406.96 NAD27 Horiz datu: Horiz acc: 0 Horiz acc1: 0

Horiz ac 1: Not Reported

Vert loc: 608

Vert acc:

Not Reported Vert acc u: 39.167895 Latitude: Longitude: -84.461467

Source of: **GEOCODE**

Test rate: 0 0 Draw down: Draw down: 0 S water le: 14

Not Reported S water 1: 19980730 S water me:

Cas ht: 0 Screen len: 15 Total dept: 25

Date of co: 19980829 Located in: Not Reported

Assoc rpt: Not Reported

Depth to b: 0

Drill year: Not Reported

Well seal:

CUTLER Date added: 19991213 Added by: 19991213 Changed by: **CUTLER** Date chang:

Screen slo: 0 Screened i: 0 Screened 1: 0 Sustained: 0

Attatch st: Not Reported

Screen dia: 0

Screen typ: Not Reported Screen mat: Not Reported

Pump type: Not Reported

Pump capac: 0 Pump set a:

Pitless ty: Not Reported

Not Reported Elev sourc:

Water leve:

Well drill: Not Reported Subcon odh: Not Reported

OHD700000292809 Site id:

Pump inst:

I119 SSW 1/2 - 1 Mile Higher

> Well log n: 996235 Well type: WATER WELL U version:

Not Reported End user i: 795 Cnty code: 61 Twp code:

NORWOOD VENTURE Orig owner: Not Reported Orig own 1:

Drill type: **AUGER** Test type: Not Reported **MONITOR** Well use c: Aquifer ty: Not Reported Loc map ye: Not Reported Loc area: Not Reported

Loc no:

Sub name: Not Reported Sub map ye: Not Reported

St type co:

State code:

S water 1:

Located in:

Added by:

Changed by:

Screen mat:

Pump inst:

Subcon odh:

AVE

ОН

18991230

Not Reported

BROWN, CLEVE

Not Reported

Not Reported

Not Reported

Not Reported

Sub no: Not Reported Permit no: Not Reported Sec owner: Not Reported Lot no: Not Reported

Sect no: 0

St dir cod: Not Reported St no: 5050 St name: SECTION

Sec add: Not Reported

Sec add no: 0

City: CINCINNATI

 Zip:
 45212

 Zone code:
 Not Reported

 Horiz x:
 1412938.96

 Horiz y:
 431235.67

 Horiz datu:
 NAD27

 Horiz acc :
 0

 Horiz acc1:
 0

Horiz ac 1: Not Reported

Vert loc: 620 Vert acc: 0

Vert acc u: Not Reported Latitude: 39.16746
Longitude: -84.45967

Source of: GEOCODE Flowing we: Not Reported

Test rate: 0
Draw down: 0
Draw down: 0
S water le: 0

S water me: Not Reported

Cas ht: 0
Screen len: 10
Total dept: 147

Date of co: 20050610

Assoc rpt : Not Reported

Depth to b: 0

Drill year: Not Reported

Well seal: 0

 Date added:
 20050819

 Date chang:
 18991230

 Screen slo:
 .01

 Screened i:
 137

 Screened 1:
 147

Screened 1: 147 Sustained: 0

Attatch st: Not Reported

Screen dia: 0

Screen typ: Not Reported

Pump type: Not Reported

Pump capac: 0 Pump set a: 0

Pitless ty: Not Reported

Elev sourc: Not Reported

Water leve: 0

Well drill: Not Reported

Site id: OHD700000329492

H120 SSW 1/2 - 1 Mile Lower

OH WELLS OHDM10000004396

Well log n: 756920 Well type: W U version: ! End user i: 1488 Cnty code: 61 Twp code: 665

Orig owner: Not Reported Orig own 1: **NORCO** Drill type: Test type: Not Reported Α

Well use c: Μ Aquifer ty: FIL

Loc map ye: Not Reported Loc area: Not Reported Loc no: 0

Not Reported Not Reported Sub name: Sub map ye: MW#16 Sub no: Not Reported Permit no:

Sec owner: Not Reported Lot no: Not Reported Sect no:

St dir cod: Not Reported 4953 St no:

AVE St name: **SECTION** St type co:

Sec add: Not Reported

Sec add no: NORWOOD OH City: State code:

Zip: 45212 Well loc d: Not Reported Zone code: Not Reported

Horiz x: 1412432.23 431406.96 Horiz y: NAD27 Horiz datu: Horiz acc: 0 Horiz acc1: 0

Not Reported Horiz ac 1: Vert loc: 608

Drill year:

Sustained:

Vert acc: 0 Vert acc u: Not Reported Latitude: 39.167895

-84.461467 Longitude: **GEOCODE** Source of: Flowing we: Not Reported

Test rate: 0 Draw down: 0

Draw down: 0 S water le: 14 S water me: S water 1: 30-JUL-98

Not Reported Cas ht: 0 Screen len: 15

Total dept: 25

Date of co: 29-AUG-98 Located in: Not Reported

Assoc rpt: Not Reported Depth to b:

Comments: Not Reported Well seal:

13-DEC-99 **CUTLER** Date added: Added by: Date chang: 13-DEC-99 Changed by: **CUTLER**

Screen slo: 0 Screened i: 0 Screened 1: 0

Attatch st: Not Reported Screen dia:

Screen typ: Not Reported Screen mat: Not Reported

Pump type: Not Reported

Pump capac: 0 Pump set a: 0

0

Not Reported

Pitless ty: Not Reported Pump inst : Not Reported

Elev sourc: Not Reported

Water leve: 0

Well drill: Not Reported Subcon odh: Not Reported

Site id: OHDM10000004396

H121 SSW OH WELLS OHDM10000004395

1/2 - 1 Mile Lower

Sec add no:

 Well log n:
 756920

 Well type:
 W
 U version:
 !

End user i: 1488

Cnty code:61Twp code:665Orig owner:Not ReportedOrig own 1:NORCODrill type:ATest type :Not Reported

Well use c: M Aquifer ty: FIL

Loc map ye: Not Reported Loc area: Not Reported

 Loc no:
 0

 Sub name:
 Not Reported

 Sub map ye:
 Not Reported

Sub no: Not Reported Permit no: MW#16
Sec owner: Not Reported Lot no: Not Reported

Sect no: 0
St dir cod: Not Reported

St no: 4953

St name: SECTION St type co: AVE

Sec add: Not Reported

City: NORWOOD State code: OH

Zip: 45212
Well loc d: Not Reported
Zone code: Not Reported

Horiz x: 1412432.23
Horiz y: 431406.96
Horiz datu: NAD27
Horiz acc : 0
Horiz acc1: 0

Horiz ac 1: Not Reported

Vert loc: 608 Vert acc: 0

Vert acc u: Not Reported Latitude: 39.167895 Longitude: -84.461467

Source of : GEOCODE Flowing we: Not Reported

Test rate: 0
Draw down: 0
Draw down: 0
S water le: 14

S water me: Not Reported S water 1: 30-JUL-98

Cas ht: 0
Screen len: 15
Total dept: 25

Date of co: 29-AUG-98 Located in: Not Reported

Assoc rpt: Not Reported

Depth to b: 0

Drill year: Not Reported Comments: Not Reported

Well seal: 0

Date added: 13-DEC-99 Added by: CUTLER Date chang: 13-DEC-99 Changed by: CUTLER

Screen slo: 0
Screened i: 0
Screened 1: 0
Sustained : 0

Attatch st: Not Reported

Screen dia: 0

Screen typ: Not Reported Screen mat: Not Reported

Pump type: Not Reported

Pump capac: 0

Pump set a: 0

Pitless ty: Not Reported Pump inst: Not Reported

Elev sourc: Not Reported

Water leve: 0

Well drill: Not Reported Subcon odh: Not Reported

Site id: OHDM10000004395

H122 SSW 1/2 - 1 Mile Lower

ower

 Well log n:
 756920

 Well type:
 W
 U version:
 !

End user i: 1488

Cnty code: 61 Twp code: 665
Orig owner: Not Reported Orig own 1: NORCO

Drill type: A Test type: Not Reported

Drill type: A Test type: Not Reported Well use c: M Aquifer ty: FIL

Loc map ye: Not Reported Loc area: Not Reported

Loc no: 0

Sub name:Not ReportedSub map ye:Not ReportedSub no:Not ReportedPermit no:MW#16Sec owner:Not ReportedLot no:Not Reported

Sect no: 0

St dir cod: Not Reported

 St no:
 4953

 St name:
 SECTION

 St type co:
 AVE

Sec add: Not Reported

Sec add no: 0

City: NORWOOD State code: OH

 Zip:
 45212

 Well loc d:
 Not Reported

 Zone code:
 Not Reported

 Horiz x:
 1412432.23

 Horiz y:
 431406.96

 Horiz datu:
 NAD27

Horiz datu: NAD27
Horiz acc: 0
Horiz acc1: 0

Horiz ac 1: Not Reported

Vert loc: 608 Vert acc: 0

Vert acc u: Not Reported Latitude: 39.167895 Longitude: -84.461467

Source of: GEOCODE Flowing we: Not Reported

 Test rate:
 0

 Draw down:
 0

 Draw down:
 0

 S water le:
 14

S water me: Not Reported S water 1: 30-JUL-98

Cas ht: 0

OH WELLS

OHDM10000004397

Screen len: 15 Total dept: 25

Date of co: 29-AUG-98 Located in: Not Reported

Assoc rpt : Not Reported

Depth to b: 0

Drill year: Not Reported Comments: Not Reported

Well seal: 0

Date added: 13-DEC-99 Added by: CUTLER Date chang: 13-DEC-99 Changed by: CUTLER

 Screen slo:
 0

 Screened i:
 0

 Screened 1:
 0

 Sustained :
 0

Attatch st: Not Reported

Screen dia: 0

Screen typ: Not Reported Screen mat: Not Reported

Pump type: Not Reported

Pump capac: 0
Pump set a: 0

Pitless ty: Not Reported Pump inst: Not Reported

Elev sourc: Not Reported

Water leve: 0

Well drill: Not Reported Subcon odh: Not Reported

Site id: OHDM10000004397

H123
SSW OH WELLS OHDM10000004399

State code:

SSW 1/2 - 1 Mile Lower

 Well log n:
 756920

 Well type:
 W
 U version:
 !

End user i: 1488 Cnty code: 61 Twp code: 665

Orig owner: Not Reported Orig own 1: NORCO
Drill type: A Test type: Not Reported
Well use c: M Aquifer ty: FIL

Loc map ye: Not Reported Loc area: Not Reported Loc no: Sub name: Not Reported Sub map ye: Not Reported MW#16 Not Reported Sub no: Permit no: Not Reported Sec owner: Not Reported Lot no:

Sect no: 0
St dir cod: Not Reported

 St no:
 4953

 St name:
 SECTION

 St type co:

St name: SECTION St type co: AVE Sec add: Not Reported

Sec add no: 0

 City:
 NORWOOD

 Zip:
 45212

 Well loc d:
 Not Reported

 Zone code:
 Not Reported

 Horiz x:
 1412432.23

 Horiz y:
 431406.96

 Horiz datu:
 NAD27

Horiz acc: 0 Horiz acc1: 0

Horiz ac 1: Not Reported

Vert loc: 608 Vert acc: 0 ОН

Vert acc u: Not Reported Latitude: 39.167895 Longitude: -84.461467

Source of : GEOCODE Flowing we: Not Reported

 Test rate:
 0

 Draw down:
 0

 Draw down:
 0

 S water le:
 14

S water me: Not Reported S water 1: 30-JUL-98

 Cas ht:
 0

 Screen len:
 15

 Total dept:
 25

Date of co: 29-AUG-98 Located in: Not Reported

Assoc rpt: Not Reported Depth to b: 0

Drill year: Not Reported Comments: Not Reported

Well seal: 0

Date added: 13-DEC-99 Added by: CUTLER Date chang: 13-DEC-99 Changed by: CUTLER

 Screen slo:
 0

 Screened i:
 0

 Screened 1:
 0

 Sustained :
 0

Attatch st: Not Reported

Screen dia: 0

Screen typ: Not Reported Screen mat: Not Reported

Pump type: Not Reported

Pump capac: 0
Pump set a: 0

Pitless ty: Not Reported Pump inst: Not Reported

Elev sourc: Not Reported

Water leve: 0

Well drill: Not Reported Subcon odh: Not Reported

Site id: OHDM10000004399

H124
SSW OH WELLS OHDM10000004398

1/2 - 1 Mile Lower

Well log n: 756920

Well type: W U version:! End user i: !

Cnty code: 61 Twp code: 665 Orig owner: Not Reported Orig own 1: **NORCO** Test type: Not Reported Drill type: Α Well use c: Μ Aquifer ty: FIL

Loc map ye: Not Reported Loc area: Not Reported

Loc no: 0

Sub name:Not ReportedSub map ye:Not ReportedSub no:Not ReportedPermit no:MW#16Sec owner:Not ReportedLot no:Not Reported

Sect no: 0
St dir cod: Not Reported

 St no:
 4953

 St name:
 SECTION

 St type co:
 AVE

Sec add: Not Reported

Sec add no: Not Reported

City: NORWOOD State code: OH

Zip: 45212

Flowing we:

Not Reported

Well loc d: Not Reported Zone code: Not Reported Horiz x: 1412432.23 431406.96 Horiz y: NAD27 Horiz datu: Horiz acc: 0 Horiz acc1: 0

Horiz ac 1: Not Reported

608 Vert loc: Vert acc: 0

Vert acc u: Not Reported 39.167895 Latitude: Longitude: -84.461467

Source of: **GEOCODE** 0

Test rate: Draw down: 0 Draw down: 0 S water le: 14

Not Reported S water me: S water 1: 30-JUL-98

Cas ht: 0 Screen len: 15 Total dept:

29-AUG-98 Date of co: Located in: Not Reported

Assoc rpt: Not Reported

Depth to b:

Drill year: Not Reported Comments: Not Reported

Well seal:

Date added: 13-DEC-99 Added by: **CUTLER** Changed by: 13-DEC-99 **CUTLER** Date chang:

Screen slo: Screened i: 0 0 Screened 1: Sustained: 0

Attatch st: Not Reported

Screen dia:

Screen typ: Not Reported Screen mat: Not Reported

Pump type: Not Reported

Pump capac: 0

Pump set a:

Pitless ty: Not Reported Pump inst: Not Reported

Not Reported Elev sourc:

Water leve: 0

Well drill: Not Reported Subcon odh: Not Reported

Site id: OHDM10000004398

OH WELLS OHDM1000004387 1/2 - 1 Mile

Higher

Well log n: 996235 Well type: W U version: Not Reported

End user i: 795 Cnty code: 61

Twp code: 583

Orig owner: NORWOOD VENTURE Not Reported Orig own 1:

Drill type: Test type: Not Reported Α Well use c: Μ Aquifer ty: Not Reported

Loc map ye: Not Reported Loc area: Not Reported

Loc no:

Sub name: Not Reported Sub map ye: Not Reported

Permit no: Sub no: Not Reported Not Reported Sec owner: Not Reported Lot no: Not Reported

Sect no:

St dir cod: Not Reported St no: 5050 SECTION St name:

Sec add: Not Reported

Sec add no:

City: **CINCINNATI**

45212 Zip: Well loc d: Not Reported Zone code: Not Reported Horiz x: 1412938.96 431235.67 Horiz y: NAD27 Horiz datu: Horiz acc: 0

Horiz acc1:

Not Reported Horiz ac 1:

Vert loc: 620 Vert acc: 0

Vert acc u: Not Reported Latitude: 39.16746 -84.45967 Longitude:

GEOCODE Source of:

Test rate: 0 Draw down: 0 Draw down: 0 S water le: 0

S water me: Not Reported

Cas ht: 0 Screen len: 10 Total dept: 147

10-JUN-05 Date of co:

Not Reported Assoc rpt:

Depth to b: 0

Drill year: Not Reported Comments: Not Reported

Well seal: 0

Date added: 19-AUG-05 Date chang: 30-DEC-99 Screen slo: .01

Screened i: 137 Screened 1: 147 Sustained: 0

Attatch st: Not Reported

Screen dia:

Not Reported Screen typ:

Not Reported Pump type:

Pump capac: 0 Pump set a: 0

Not Reported Pitless ty:

Not Reported Elev sourc:

Water leve: 0

Well drill: Not Reported

Site id: OHDM10000004387

AVE St type co:

ОН State code:

Not Reported

S water 1: 30-DEC-99

Flowing we:

Screen mat:

Located in: Not Reported

BROWN, CLEVE Added by:

Changed by: Not Reported

Not Reported

Pump inst: Not Reported

Subcon odh: Not Reported

Map ID Direction Distance

Elevation Database EDR ID Number **I126**

SSW 1/2 - 1 Mile

Horiz ac 1:

Vert loc:

Drill year:

OH WELLS OHDM10000004386

Higher

Well log n: 996235

Well type: W U version: Not Reported

End user i: 795 Cnty code: 61 Twp code: 583

Orig owner: Not Reported Orig own 1: NORWOOD VENTURE

Drill type: Test type: Not Reported Well use c: Μ Aquifer ty: Not Reported Not Reported Loc area: Not Reported Loc map ye:

Loc no: 0 Sub name: Not Reported Sub map ye: Not Reported Not Reported Permit no: Not Reported Sub no:

Not Reported Sec owner: Lot no: Not Reported Sect no: 0

St dir cod: Not Reported St no: 5050

SECTION St name: St type co: AVE

Sec add: Not Reported

Sec add no: City: CINCINNATI State code: OH

Zip: 45212

Well loc d: Not Reported Zone code: Not Reported 1412938.96 Horiz x:

431235.67 Horiz y: Horiz datu: NAD27 Horiz acc: 0 0 Horiz acc1:

Not Reported

Not Reported

620

Vert acc: 0

Not Reported Vert acc u: 39.16746 Latitude: -84.45967 Longitude:

Source of: **GEOCODE** Flowing we: Not Reported Test rate: 0 Draw down: 0

Draw down: 0 S water le: 0

S water me: Not Reported S water 1: 30-DEC-99 Cas ht: 0 10 Screen len:

Total dept: 147 Date of co: 10-JUN-05 Located in: Not Reported

Not Reported Assoc rpt: Depth to b: 0

Comments: Not Reported Well seal: 19-AUG-05 BROWN, CLEVE Date added: Added by:

30-DEC-99 Changed by: Date chang: Not Reported

Screen slo: .01 Screened i: 137 Screened 1: 147 Sustained: 0

Attatch st: Not Reported

Screen dia: 0

Not Reported Screen typ: Screen mat: Not Reported

Pump type: Not Reported

Pump capac: 0

Pump set a: 0

Pitless ty: Not Reported Pump inst: Not Reported

Elev sourc: Not Reported

Water leve:

Well drill: Not Reported Subcon odh: Not Reported

OHDM10000004386 Site id:

I127 SSW 1/2 - 1 Mile **OH WELLS** OHDM10000004389

Higher

Well log n: 996235 Well type: W U version: Not Reported

End user i: 795

Cnty code: 61 Twp code:

NORWOOD VENTURE Orig owner: Not Reported Orig own 1:

Drill type: Test type: Not Reported Α Well use c: M Aquifer ty: Not Reported

Not Reported Loc map ye: Not Reported Loc area:

Loc no:

Sub name: Not Reported Sub map ye: Not Reported Not Reported Sub no: Permit no: Not Reported Sec owner: Not Reported Not Reported Lot no:

Sect no: 0 St dir cod: Not Reported

St no: 5050

SECTION AVE St name: St type co:

Sec add: Not Reported

Sec add no:

City: CINCINNATI State code: OH

Zip: 45212 Well loc d: Not Reported Not Reported Zone code:

Horiz x: 1412938.96 Horiz y: 431235.67 Horiz datu: NAD27 Horiz acc: 0 Horiz acc1: 0

Horiz ac 1: Not Reported

Vert loc: 620 Vert acc: 0

Vert acc u: Not Reported 39.16746 Latitude: Longitude: -84.45967

Source of: **GEOCODE** Flowing we: Not Reported

Test rate: 0 Draw down: 0 Draw down: 0 S water le: 0

Not Reported 30-DEC-99 S water me: S water 1:

Cas ht:

Screen len: 10 Total dept: 147

Date of co: 10-JUN-05 Located in: Not Reported

Assoc rpt : Not Reported

Depth to b: 0

Drill year: Not Reported Comments: Not Reported

Well seal: 0

Date added: 19-AUG-05 Added by: BROWN,CLEVE Date chang: 30-DEC-99 Changed by: Not Reported Screen slo: .01

Screened i: 137
Screened 1: 147
Sustained : 0

Attatch st: Not Reported

Screen dia: 0

Screen typ: Not Reported Screen mat: Not Reported

Pump type: Not Reported

Pump capac: 0
Pump set a: 0

Pitless ty: Not Reported Pump inst: Not Reported

Elev sourc: Not Reported

Water leve: 0

Well drill: Not Reported Subcon odh: Not Reported

Site id: OHDM10000004389

I128 SSW 1/2 - 1 Mile Higher

St dir cod:

Well log n: 996235

Well type: W U version: Not Reported End user i: Not Reported

Cnty code: 61 Twp code: 583
Orig owner: Not Reported Orig own 1: NORWOOD VENTURE

Orig owner: Not Reported Orig own 1: NORWOOD VENTURE

Drill type: A Test type: Not Reported

Well use c: M Aquifer ty: Not Reported

Loc map ye:
Loc no:

Not Reported
Loc area:
Not Reported
Loc no:

Sub name:
Not Reported
Sub map ye:
Not Reported
Not Reported
Not Reported

Sub name:Not ReportedSub map ye:Not ReportedSub no:Not ReportedPermit no:Not ReportedSec owner:Not ReportedLot no:Not ReportedSect no:0

St no: 5050

St name: SECTION St type co: AVE

Sec add: Not Reported

Sec add no: 0
City: CINCINNATI State code: OH

Zip: 45212

Well loc d: Not Reported

Zone code: Not Reported

Horiz y: 1412938 96

Horiz x: 1412938.96 Horiz y: 431235.67 Horiz datu: NAD27

Not Reported

Horiz acc: 0

Horiz acc1: 0
Horiz ac 1: Not Reported

Vert loc: 620 Vert acc: 0 **OH WELLS**

OHDM10000004388

Not Reported Vert acc u: Latitude: 39.16746 Longitude: -84.45967

GEOCODE Source of: Flowing we: Not Reported

Test rate: 0 Draw down: 0 Draw down: 0 S water le: 0

Not Reported S water 1: 30-DEC-99 S water me:

Cas ht: Screen len: 10 Total dept: 147

Date of co: 10-JUN-05 Located in: Not Reported

Assoc rpt: Not Reported Depth to b: 0

Drill year: Not Reported Comments: Not Reported

Well seal: 0

Date added: 19-AUG-05 **BROWN, CLEVE** Added by: 30-DEC-99 Date chang: Changed by: Not Reported

Screen slo: .01 Screened i: 137 Screened 1: 147 Sustained: 0

Attatch st: Not Reported

Screen dia:

Not Reported Screen typ: Screen mat: Not Reported

Not Reported Pump type:

Pump capac: 0 Pump set a: 0

Pitless ty: Not Reported Pump inst: Not Reported

Elev sourc: Not Reported

Water leve: 0

Well drill: Subcon odh: Not Reported Not Reported

Site id: OHDM10000004388

H129 **OH WELLS** SSW OHD700000292808

1/2 - 1 Mile Lower

> Well log n: 756919 Well type: WATER WELL U version: !

End user i: 1488 Cnty code: Twp code: 665 Orig owner: Not Reported Orig own 1: **NORCO AUGER** Test type: Not Reported Drill type:

GRAVEL AND CLAY Well use c: Aquifer ty: Loc map ye: Not Reported Loc area: Not Reported

Loc no: 0

Not Reported Sub name: Not Reported Sub map ye: Sub no: Not Reported Permit no: MW#15 Not Reported Not Reported Sec owner: Lot no:

Sect no:

St dir cod: Not Reported

MONITOR

St no: 4953 St name: **SECTION** AVE St type co:

Sec add: Not Reported Sec add no:

NORWOOD OH City: State code:

Zip: 45212

 Zone code:
 Not Reported

 Horiz x:
 1412442.85

 Horiz y:
 431373.95

 Horiz datu:
 NAD27

 Horiz acc :
 0

 Horiz acc1:
 0

Horiz ac 1: Not Reported

Vert loc: 609

Vert acc: 0

Vert acc u: Not Reported
Latitude: 39.167813
Longitude: -84.461431
Source of: GEOCODE

Source of: GEOCODE Flowing we: Not Reported

 Test rate:
 0

 Draw down:
 0

 Draw down:
 0

 S water le:
 14

S water me: G S water 1: 19980730

 Cas ht:
 0

 Screen len:
 15

 Total dept:
 26

Date of co: 19980730 Located in: Not Reported

Assoc rpt : Not Reported

Depth to b: 0

Drill year: Not Reported

Well seal: 0

Date added: 19991213 Added by: CUTLER Date chang: 19991213 Changed by: CUTLER

Screen slo: 0
Screened i: 0
Screened 1: 0
Sustained : 0

Attatch st: Not Reported

Screen dia: 0

Screen typ: Not Reported Screen mat: Not Reported

Pump type: Not Reported

Pump capac: 0 Pump set a: 0

Pitless ty: Not Reported

Elev sourc: Not Reported

Water leve: 0

Well drill: Not Reported Subcon odh: Not Reported

Site id: OHD700000292808

H130
SSW
OH WELLS OHD700000026782
1/2 - 1 Mile
Lower

Pump inst:

Well log n: 790658

Well type: WATER WELL U version:
End user i: 1488

Cnty code: 583

Orig owner: Not Reported Orig own 1: NORWOOD SASH & DOOR Drill type: **AUGER** Test type: Not Reported **MONITOR GRAVEL** Well use c: Aquifer ty: Loc map ye: Not Reported Loc area: Not Reported

Loc no: 0

Sub name: Not Reported Sub map ye: Not Reported

Not Reported

!

St type co:

State code:

Located in:

Pump inst:

AVE

ОН

18991230

Not Reported

Not Reported

Sub no: Not Reported Permit no: Not Reported Sec owner: Not Reported Lot no: Not Reported

Sect no: 0

St dir cod: Not Reported St no: 4953 St name: SECTION

Sec add: Not Reported

Sec add no: 0

City: Not Reported

Zip: Not Reported
Zone code: Not Reported
Horiz x: 1412561.9
Horiz y: 431371.36
Horiz datu: Not Reported

Horiz acc: 0

Horiz acc1: 0

Horiz ac 1: Not Reported

Vert loc: 612 Vert acc: 0

Vert acc u: Not Reported Latitude: 39.167805 Longitude: -84.461006

Source of : Not Reported Flowing we: N

 Test rate:
 0

 Draw down:
 0

 Draw down:
 0

 S water le:
 16.5

S water me: Not Reported S water 1:

Cas ht: 0
Screen len: 0
Total dept: 25

Date of co: 19950509

Assoc rpt: Y
Depth to b: 0

Drill year: Not Reported

Well seal: 0

Date added: 18991230 Added by: Not Reported Date chang: 18991230 Changed by: Not Reported

 Screen slo:
 0

 Screened i:
 0

 Screened 1:
 0

 Sustained :
 0

Attatch st: Not Reported

Screen dia: 0

Screen typ: Not Reported Screen mat: Not Reported

Pump type: Not Reported

Pump capac: 0
Pump set a: 0

Pitless ty: Not Reported

Elev sourc: Not Reported

Water leve: 0

Well drill: Not Reported Subcon odh: Not Reported

Site id: OHD700000026782

H131 SSW 1/2 - 1 Mile Lower

OH WELLS OHDM10000004391

Well type: W U version: ! End user i: 1488 665 Cnty code: 61 Twp code: Orig owner: Not Reported Orig own 1: **NORCO** Drill type: Test type: Not Reported Α Well use c: Μ Aquifer ty: **GCL** Loc map ye: Not Reported Loc area: Not Reported Loc no: 0 Not Reported Not Reported Sub name: Sub map ye: MW#15 Sub no: Not Reported Permit no: Sec owner: Not Reported Lot no: Not Reported Sect no: St dir cod: Not Reported 4953 St no: AVE St name: **SECTION** St type co: Sec add: Not Reported Sec add no: NORWOOD OH City: State code: Zip: 45212 Well loc d: Not Reported Zone code: Not Reported Horiz x: 1412442.85 Horiz y: 431373.95 NAD27 Horiz datu: Horiz acc: 0 Horiz acc1: 0 Not Reported Horiz ac 1: Vert loc: 609 Vert acc: 0 Vert acc u: Not Reported Latitude: 39.167813 -84.461431 Longitude: **GEOCODE** Source of: Flowing we: Not Reported Test rate: 0 Draw down: 0 Draw down: 0 S water le: 14 S water me: G S water 1: 30-JUL-98 Cas ht: 0 Screen len: 15

Date of co: 30-JUL-98 Located in: Not Reported

Assoc rpt: Not Reported

26

Depth to b: 0

Total dept:

Well log n:

756919

Drill year: Not Reported Comments: Not Reported

Well seal: 0

Date added:13-DEC-99Added by:CUTLERDate chang:13-DEC-99Changed by:CUTLER

 Screen slo:
 0

 Screened i:
 0

 Screened 1:
 0

 Sustained :
 0

Attatch st: Not Reported

Screen dia: 0

Screen typ: Not Reported Screen mat:

Pump type: Not Reported

Pump capac: 0 Pump set a: 0 Not Reported

Pitless ty: Not Reported Pump inst : Not Reported

Elev sourc: Not Reported

Water leve: 0

Well drill: Not Reported Subcon odh: Not Reported

Site id: OHDM10000004391

H132 SSW OH WELLS OHDM10000004390

SSW 1/2 - 1 Mile Lower

 Well log n:
 756919

 Well type:
 W
 U version:
 !

End user i: 1488

665 Cnty code: 61 Twp code: Orig owner: Not Reported Orig own 1: **NORCO** Drill type: Α Test type: Not Reported Well use c: Μ Aquifer ty: GCL

Loc map ye: Not Reported Loc area: Not Reported

Loc no: 0

Sub name:Not ReportedSub map ye:Not ReportedSub no:Not ReportedPermit no:MW#15Sec owner:Not ReportedLot no:Not Reported

Sect no: 0

St dir cod: Not Reported
St no: 4953

St name: SECTION St type co:

Sec add: Not Reported Sec add no: 0

City: NORWOOD State code: OH

 Zip:
 45212

 Well loc d:
 Not Reported

 Zone code:
 Not Reported

 Horiz x:
 1412442.85

 Horiz y:
 431373.95

 Horiz datu:
 NAD27

 Horiz acc:
 0

Horiz ac 1: Not Reported

0

Vert loc: 609 Vert acc: 0

Horiz acc1:

Vert acc u: Not Reported Latitude: 39.167813 Longitude: -84.461431

Source of: GEOCODE Flowing we: Not Reported

 Test rate:
 0

 Draw down:
 0

 Draw down:
 0

 S water le:
 14

 S water me:
 G

S water me: G S water 1: 30-JUL-98

Cas ht: 0
Screen len: 15
Total dept: 26

Date of co: 30-JUL-98 Located in: Not Reported

Assoc rpt: Not Reported

Depth to b: 0

Drill year: Not Reported Comments: Not Reported

Well seal: 0

Date added: 13-DEC-99 Added by: CUTLER Date chang: 13-DEC-99 Changed by: CUTLER

AVE

Screen slo: 0 Screened i: 0 Screened 1: 0 Sustained: 0

Attatch st: Not Reported

Screen dia: 0

Not Reported Screen typ: Screen mat: Not Reported

Pump type: Not Reported

0 Pump capac:

0 Pump set a:

Pitless ty: Not Reported Pump inst: Not Reported

Elev sourc: Not Reported

Water leve:

Lower

Well drill: Not Reported Subcon odh: Not Reported

OHDM10000004390 Site id:

H133 SSW 1/2 - 1 Mile **OH WELLS** OHDM10000004392

756919 Well log n:

Well type: W U version: !

End user i: 1488

Cnty code: 61 Twp code: 665 Orig owner: Not Reported Orig own 1: NORCO Drill type: Test type: Not Reported

Well use c: M Aquifer ty: **GCL** Not Reported Loc area:

Loc map ye: Not Reported

Loc no:

Sub name: Not Reported Sub map ye: Not Reported Not Reported MW#15 Sub no: Permit no: Sec owner: Not Reported Not Reported Lot no:

Sect no: 0

St dir cod: Not Reported

St no: 4953 SECTION AVE St name: St type co:

Sec add: Not Reported

Sec add no:

City: NORWOOD

State code: OH Zip: 45212

Well loc d: Not Reported Not Reported Zone code: Horiz x: 1412442.85

Horiz y: 431373.95 Horiz datu: NAD27 Horiz acc: 0 Horiz acc1: 0

Horiz ac 1: Not Reported

Vert loc: 609 Vert acc: 0

Vert acc u: Not Reported 39.167813 Latitude: Longitude: -84.461431

Source of: **GEOCODE** Flowing we: Not Reported

Test rate: 0 Draw down: 0 Draw down: 0 S water le: 14

G 30-JUL-98 S water me: S water 1:

Cas ht: 0

Screen len: 15 Total dept: 26

Date of co: 30-JUL-98 Located in: Not Reported

Assoc rpt: Not Reported

Depth to b: 0

Drill year: Not Reported Comments: Not Reported

Well seal:

13-DEC-99 **CUTLER** Date added: Added by: 13-DEC-99 **CUTLER** Changed by: Date chang:

Screen slo: 0 Screened i: 0 Screened 1: 0 Sustained: 0

Attatch st: Not Reported

Screen dia: 0

Screen typ: Not Reported Screen mat: Not Reported

Not Reported Pump type:

Pump capac: 0 Pump set a: 0

Pitless ty: Not Reported Pump inst: Not Reported

Elev sourc: Not Reported

Water leve:

Well drill: Subcon odh: Not Reported Not Reported

Site id: OHDM10000004392

H134 **OH WELLS** OHDM10000004394

SSW 1/2 - 1 Mile Lower

City:

Well log n: 756919 Well type: W U version: !

End user i: 1488

Cnty code: 61 Twp code: 665 Orig owner: **NORCO** Not Reported Orig own 1: Drill type: Α Test type: Not Reported Well use c: Μ Aquifer ty: GCL

Loc map ye: Not Reported Loc area: Not Reported Loc no: Sub name: Not Reported Sub map ye: Not Reported Sub no: Not Reported MW#15 Permit no: Not Reported Sec owner: Not Reported Lot no:

Sect no:

St dir cod: Not Reported 4953 St no:

SECTION St name: St type co:

Sec add: Not Reported

Sec add no: **NORWOOD** State code: ОН

Zip: 45212 Well loc d: Not Reported Zone code: Not Reported Horiz x: 1412442.85 Horiz y: 431373.95 NAD27 Horiz datu: Horiz acc: 0

Horiz acc1:

Not Reported Horiz ac 1:

609 Vert loc: Vert acc: 0

AVE

Not Reported Vert acc u: Latitude: 39.167813 Longitude: -84.461431 **GEOCODE**

Source of: Flowing we: Not Reported

Test rate: 0 Draw down: 0 Draw down: 0 S water le: 14 G S water me:

S water 1: 30-JUL-98

0 Cas ht: Screen len: 15 Total dept: 26

Date of co: 30-JUL-98 Located in: Not Reported

Assoc rpt: Not Reported Depth to b: 0

Drill year: Not Reported Comments: Not Reported

Well seal: 0

Date added: 13-DEC-99 **CUTLER** Added by: 13-DEC-99 Date chang: Changed by: **CUTLER**

Screen slo: 0 Screened i: 0 Screened 1: 0 0 Sustained:

Attatch st: Not Reported

Screen dia:

Not Reported Screen typ: Screen mat: Not Reported

Not Reported Pump type:

Pump capac: 0 Pump set a: 0

Pump inst: Pitless ty: Not Reported Not Reported

Elev sourc: Not Reported

Water leve: 0

Well drill: Subcon odh: Not Reported Not Reported

Site id: OHDM10000004394

H135 SSW 1/2 - 1 Mile **OH WELLS** OHDM10000004393

Lower

St no:

756919 Well log n: Well type: W U version: !

End user i: 1488

Cnty code: 61 Twp code: 665 Orig owner: Not Reported Orig own 1: **NORCO** Test type: Not Reported Drill type: Α Well use c: Μ Aquifer ty: **GCL**

Loc map ye: Not Reported Loc area: Not Reported

Loc no: 0

Not Reported Sub name: Not Reported Sub map ye: MW#15 Sub no: Not Reported Permit no: Not Reported Not Reported Sec owner: Lot no:

Sect no:

St dir cod: Not Reported

St name: **SECTION AVE** St type co:

Sec add: Not Reported

4953

Sec add no:

NORWOOD OH City: State code:

Zip: 45212

Well loc d: Not Reported Zone code: Not Reported Horiz x: 1412442.85 431373.95 Horiz y: NAD27 Horiz datu: Horiz acc: 0 Horiz acc1: 0

Horiz ac 1: Not Reported

609 Vert loc: Vert acc: 0

Not Reported Vert acc u: 39.167813 Latitude: Longitude: -84.461431

Source of: **GEOCODE** Flowing we: Not Reported

Test rate: 0 Draw down: 0 Draw down: 0 S water le: 14

S water me: G S water 1: 30-JUL-98

Cas ht: 0 Screen len: 15 Total dept: 26

30-JUL-98 Date of co: Located in: Not Reported

Assoc rpt: Not Reported

Depth to b:

Drill year: Not Reported Comments: Not Reported

Well seal:

Date added: 13-DEC-99 Added by: **CUTLER** 13-DEC-99 Changed by: **CUTLER** Date chang:

Screen slo: Screened i: 0 0 Screened 1:

Sustained: 0

Attatch st: Not Reported

Screen dia:

Screen typ: Not Reported Screen mat: Not Reported

Pump type: Not Reported

Pump capac: 0

Pump set a:

Pitless ty: Not Reported Pump inst: Not Reported

Not Reported Elev sourc:

Water leve: 0

Well drill: Not Reported Subcon odh: Not Reported

Site id: OHDM10000004393

I136 OH WELLS OHD700000103396

SSW 1/2 - 1 Mile Higher

> Well log n: 921991 Well type: WATER WELL U version: Not Reported

End user i: 1407

Cnty code: 61 Twp code: 665 Orig owner: **TONY STRIKE** Orig own 1: Drill type: **AUGER** Test type: Not Reported Well use c: **MONITOR** Aquifer ty: SAND AND GRAVEL Loc map ye:

Not Reported Loc area: Not Reported

Loc no:

Sub name: Not Reported Sub map ye: Not Reported

St type co:

State code:

S water 1:

Located in:

Pump inst:

AVE

ОН

18991230

Not Reported

BROWN, CLEVE

Not Reported

Not Reported

Not Reported

Permit no: Not Reported Sub no: Not Reported Sec owner: Not Reported Lot no: Not Reported

Sect no:

St dir cod: Not Reported St no: 5050 SECTION St name:

Sec add: Not Reported

Sec add no:

CINCINNATI City:

Not Reported Zip: Not Reported Zone code: Horiz x: 1412933.21 Horiz y: 431232.15 Horiz datu: Not Reported

Horiz acc: 0

Horiz acc1: 0

Horiz ac 1: Not Reported

Vert loc: 620 Vert acc: 0

Vert acc u: Not Reported Latitude: 39.16745 Longitude: -84.45969

Source of: Not Reported Flowing we: Not Reported

Test rate: 0 Draw down: 0 Draw down: 0 S water le: 0

Not Reported S water me:

Cas ht: 0 10 Screen len: Total dept: 39

20010803 Date of co:

Not Reported Assoc rpt:

Depth to b: 0

Drill year: Not Reported

Well seal:

20011123 Added by: Date added: 18991230 Date chang: Changed by: Screen slo: .01

Screened i: 29 Screened 1: 39 Sustained: 0

Attatch st: Not Reported

Screen dia: 0

Screen typ: Not Reported Screen mat:

Pump type: Not Reported

Pump capac: 0 0 Pump set a:

Pitless ty: Not Reported

Elev sourc: Not Reported

Water leve:

Well drill: Not Reported Subcon odh: Not Reported

OHD700000103396 Site id:

I137 SSW 1/2 - 1 Mile Higher

OH WELLS OHD700000125942

Well log n: 1003260 Well type: WATER WELL

End user i: 4005

Cnty code: 61 ZAND Orig owner: **AUGER** Drill type: Well use c: Not Reported Loc map ye: Not Reported

Loc no:

Not Reported Sub name: Sub no: Not Reported Sec owner: Not Reported

Sect no:

St dir cod: Not Reported 5050 St no:

St name: **SECTION**

Sec add: Not Reported

Sec add no: CINCINNATI City:

Zip: 45212

Zone code: Not Reported Horiz x: 1412933.21 Horiz y: 431232.15 Not Reported Horiz datu:

Horiz acc: 0 Horiz acc1:

Horiz ac 1: Not Reported

620 Vert loc: Vert acc: 0

Not Reported Vert acc u: 39.16745 Latitude: Longitude: -84.45969

Not Reported Source of:

Test rate: 0 Draw down: 0 Draw down: 0 S water le:

S water me: Not Reported

Cas ht: 0

Screen len: 10 Total dept: 37

20060427 Date of co:

Assoc rpt: Not Reported

Depth to b: 0

Drill year: Not Reported

Well seal:

Date added: 20060516 Added by: 18991230 Changed by: Not Reported Date chang:

Screen slo: .01 Screened i: 27 37 Screened 1: Sustained: 0

Attatch st: Not Reported

Screen dia: 0

Screen typ: Not Reported

Pump type: Not Reported

Pump capac: 0 Pump set a: 0 U version: Not Reported

665 Twp code: Orig own 1: BANK Test type: Not Reported Aquifer ty:

Not Reported Loc area: Not Reported

Not Reported Sub map ye: Permit no: Not Reported Lot no: Not Reported

AVE St type co:

OH State code:

Not Reported Flowing we:

S water 1: 18991230

Located in: Not Reported

BROWN,CLEVE

Screen mat: Not Reported

Pitless ty: Not Reported Pump inst : Not Reported

Elev sourc: Not Reported

Water leve: 0

Well drill: Not Reported Subcon odh: Not Reported

Site id: OHD700000125942

 138
 Site ID:
 3131623-00

 ENE
 Groundwater Flow:
 S
 AQUIFLOW
 16137

138 ENE 1/2 - 1 Mile Higher

Groundwater Flow: S
Shallow Water Depth: 17.57

Deep Water Depth: 19.59

Average Water Depth: Not Reported Date: 10/1994

GEOCHECK® - PHYSICAL SETTING SOURCE MAP FINDINGS RADON

AREA RADON INFORMATION

State Database: OH Radon

Radon Test Results

Zipcode	Num Tests	Maximum	Minimum	Arith Mean	Geo Mean
					
45212	77	9.2	0.1	1.97	1.24

Federal EPA Radon Zone for HAMILTON County: 1

Note: Zone 1 indoor average level > 4 pCi/L.

: Zone 2 indoor average level >= 2 pCi/L and <= 4 pCi/L.

: Zone 3 indoor average level < 2 pCi/L.

Federal Area Radon Information for Zip Code: 45212

Number of sites tested: 2

Area Average Activity % <4 pCi/L % 4-20 pCi/L % >20 pCi/L Living Area - 1st Floor Not Reported Not Reported Not Reported Not Reported Living Area - 2nd Floor Not Reported Not Reported Not Reported Not Reported 1.100 pCi/L Basement 100% 0%

PHYSICAL SETTING SOURCE RECORDS SEARCHED

TOPOGRAPHIC INFORMATION

USGS 7.5' Digital Elevation Model (DEM)

Source: United States Geologic Survey

EDR acquired the USGS 7.5' Digital Elevation Model in 2002 and updated it in 2006. The 7.5 minute DEM corresponds to the USGS 1:24,000- and 1:25,000-scale topographic quadrangle maps. The DEM provides elevation data with consistent elevation units and projection.

Current USGS 7.5 Minute Topographic Map Source: U.S. Geological Survey

HYDROLOGIC INFORMATION

Flood Zone Data: This data, available in select counties across the country, was obtained by EDR in 2003 & 2011 from the Federal Emergency Management Agency (FEMA). Data depicts 100-year and 500-year flood zones as defined by FEMA.

NWI: National Wetlands Inventory. This data, available in select counties across the country, was obtained by EDR in 2002, 2005 and 2010 from the U.S. Fish and Wildlife Service.

HYDROGEOLOGIC INFORMATION

AQUIFLOW^R Information System

Source: EDR proprietary database of groundwater flow information

EDR has developed the AQUIFLOW Information System (AIS) to provide data on the general direction of groundwater flow at specific points. EDR has reviewed reports submitted to regulatory authorities at select sites and has extracted the date of the report, hydrogeologically determined groundwater flow direction and depth to water table information.

GEOLOGIC INFORMATION

Geologic Age and Rock Stratigraphic Unit

Source: P.G. Schruben, R.E. Arndt and W.J. Bawiec, Geology of the Conterminous U.S. at 1:2,500,000 Scale - A digital representation of the 1974 P.B. King and H.M. Beikman Map, USGS Digital Data Series DDS - 11 (1994).

STATSGO: State Soil Geographic Database

Source: Department of Agriculture, Natural Resources Conservation Service (NRCS)

The U.S. Department of Agriculture's (USDA) Natural Resources Conservation Service (NRCS) leads the national Conservation Soil Survey (NCSS) and is responsible for collecting, storing, maintaining and distributing soil survey information for privately owned lands in the United States. A soil map in a soil survey is a representation of soil patterns in a landscape. Soil maps for STATSGO are compiled by generalizing more detailed (SSURGO) soil survey maps.

SSURGO: Soil Survey Geographic Database

Source: Department of Agriculture, Natural Resources Conservation Service (NRCS)

Telephone: 800-672-5559

SSURGO is the most detailed level of mapping done by the Natural Resources Conservation Service, mapping scales generally range from 1:12,000 to 1:63,360. Field mapping methods using national standards are used to construct the soil maps in the Soil Survey Geographic (SSURGO) database. SSURGO digitizing duplicates the original soil survey maps. This level of mapping is designed for use by landowners, townships and county natural resource planning and management.

PHYSICAL SETTING SOURCE RECORDS SEARCHED

LOCAL / REGIONAL WATER AGENCY RECORDS

FEDERAL WATER WELLS

PWS: Public Water Systems

Source: EPA/Office of Drinking Water

Telephone: 202-564-3750

Public Water System data from the Federal Reporting Data System. A PWS is any water system which provides water to at least 25 people for at least 60 days annually. PWSs provide water from wells, rivers and other sources.

PWS ENF: Public Water Systems Violation and Enforcement Data

Source: EPA/Office of Drinking Water

Telephone: 202-564-3750

Violation and Enforcement data for Public Water Systems from the Safe Drinking Water Information System (SDWIS) after August 1995. Prior to August 1995, the data came from the Federal Reporting Data System (FRDS).

USGS Water Wells: USGS National Water Inventory System (NWIS)

This database contains descriptive information on sites where the USGS collects or has collected data on surface water and/or groundwater. The groundwater data includes information on wells, springs, and other sources of groundwater.

STATE RECORDS

Public Water System Data

Source: Ohio Environmental Protection Agency

Telephone: 614-644-2752

The database includes community, transient noncommunity and nontransient noncommunity water wells; and source treatment unit locations.

Water Well Database

Source: Department of Natural Resources

Telephone: 614-265-6740

OTHER STATE DATABASE INFORMATION

Oil and Gas Wells Listing

Department of Natural Resources

A listing of oil and gas well locations in the state.

RADON

State Database: OH Radon Source: Department of Health Telephone: 614-644-2727

Radon Statistics for Zip Code Areas

Area Radon Information Source: USGS

Telephone: 703-356-4020

The National Radon Database has been developed by the U.S. Environmental Protection Agency

(USEPA) and is a compilation of the EPA/State Residential Radon Survey and the National Residential Radon Survey. The study covers the years 1986 - 1992. Where necessary data has been supplemented by information collected at

private sources such as universities and research institutions.

EPA Radon Zones

Source: EPA

Telephone: 703-356-4020

Sections 307 & 309 of IRAA directed EPA to list and identify areas of U.S. with the potential for elevated indoor

radon levels.

PHYSICAL SETTING SOURCE RECORDS SEARCHED

OTHER

Airport Landing Facilities: Private and public use landing facilities

Source: Federal Aviation Administration, 800-457-6656

Epicenters: World earthquake epicenters, Richter 5 or greater

Source: Department of Commerce, National Oceanic and Atmospheric Administration

Earthquake Fault Lines: The fault lines displayed on EDR's Topographic map are digitized quaternary faultlines, prepared

in 1975 by the United State Geological Survey

STREET AND ADDRESS INFORMATION

© 2015 TomTom North America, Inc. All rights reserved. This material is proprietary and the subject of copyright protection and other intellectual property rights owned by or licensed to Tele Atlas North America, Inc. The use of this material is subject to the terms of a license agreement. You will be held liable for any unauthorized copying or disclosure of this material.

Appendix 6 Historical Documentation

Confidential 20-Acre Property

2250 Seymour Avenue Cincinnati, OH 45212

Inquiry Number: 4535102.9

February 11, 2016

The EDR Aerial Photo Decade Package



EDR Aerial Photo Decade Package

Environmental Data Resources, Inc. (EDR) Aerial Photo Decade Package is a screening tool designed to assist environmental professionals in evaluating potential liability on a target property resulting from past activities. EDR's professional researchers provide digitally reproduced historical aerial photographs, and when available, provide one photo per decade.

When delivered electronically by EDR, the aerial photo images included with this report are for ONE TIME USE ONLY. Further reproduction of these aerial photo images is prohibited without permission from EDR. For more information contact your EDR Account Executive.

Thank you for your business.
Please contact EDR at 1-800-352-0050
with any questions or comments.

Disclaimer - Copyright and Trademark Notice

This Report contains certain information obtained from a variety of public and other sources reasonably available to Environmental Data Resources, Inc. It cannot be concluded from this Report that coverage information for the target and surrounding properties does not exist from other sources. NO WARRANTY EXPRESSED OR IMPLIED, IS MADE WHATSOEVER IN CONNECTION WITH THIS REPORT. ENVIRONMENTAL DATA RESOURCES, INC. SPECIFICALLY DISCLAIMS THE MAKING OF ANY SUCH WARRANTIES, INCLUDING WITHOUT LIMITATION, MERCHANTABILITY OR FITNESS FOR A PARTICULAR USE OR PURPOSE. ALL RISK IS ASSUMED BY THE USER. IN NO EVENT SHALL ENVIRONMENTAL DATA RESOURCES, INC. BE LIABLE TO ANYONE, WHETHER ARISING OUT OF ERRORS OR OMISSIONS, NEGLIGENCE, ACCIDENT OR ANY OTHER CAUSE, FOR ANY LOSS OF DAMAGE, INCLUDING, WITHOUT LIMITATION, SPECIAL, INCIDENTAL, CONSEQUENTIAL, OR EXEMPLARY DAMAGES. ANY LIABILITY ON THE PART OF ENVIRONMENTAL DATA RESOURCES, INC. IS STRICTLY LIMITED TO A REFUND OF THE AMOUNT PAID FOR THIS REPORT. Purchaser accepts this Report AS IS. Any analyses, estimates, ratings, environmental risk levels or risk codes provided in this Report are provided for illustrative purposes only, and are not intended to provide, nor should they be interpreted as providing any facts regarding, or prediction or forecast of, any environmental risk for any property. Only a Phase I Environmental Site Assessment performed by an environmental professional can provide information regarding the environmental risk for any property. Additionally, the information provided in this Report is not to be construed as legal advice.

Copyright 2016 by Environmental Data Resources, Inc., All rights reserved. Reproduction in any media or format, in whole or in part, of any report or map of Environmental Data Resources, Inc., or its affiliates, is prohibited without prior written permission.

EDR and its logos (including Sanborn and Sanborn Map) are trademarks of Environmental Data Resources, Inc. or its affiliates. All other trademarks used herein are the property of their respective owners.

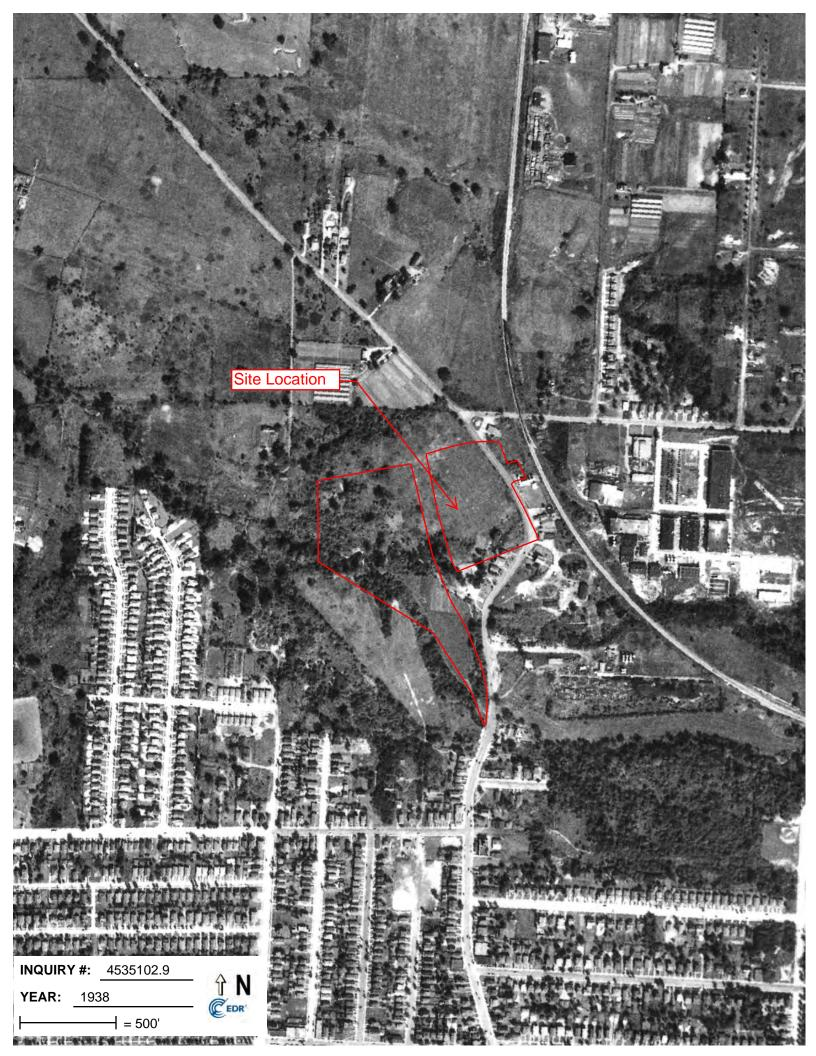
Date EDR Searched Historical Sources:

Aerial Photography February 11, 2016

Target Property:

2250 Seymour Avenue Cincinnati, OH 45212

<u>Year</u>	<u>Scale</u>	<u>Details</u>	<u>Source</u>
1938	Aerial Photograph. Scale: 1"=500'	Flight Date: September 23, 1938	USDA
1949	Aerial Photograph. Scale: 1"=500'	Flight Date: April 09, 1949	EDR
1950	Aerial Photograph. Scale: 1"=500'	Flight Date: November 06, 1950	USGS
1956	Aerial Photograph. Scale: 1"=500'	Flight Date: October 08, 1956	USDA
1962	Aerial Photograph. Scale: 1"=500'	Flight Date: August 11, 1962	EDR
1968	Aerial Photograph. Scale: 1"=500'	Flight Date: September 12, 1968	USDA
1975	Aerial Photograph. Scale: 1"=500'	Flight Date: November 05, 1975	USGS
1977	Aerial Photograph. Scale: 1"=500'	Flight Date: September 10, 1977	EDR
1977	Aerial Photograph. Scale: 1"=500'	Flight Date: September 10, 1977	USDA
1985	Aerial Photograph. Scale: 1"=500'	Flight Date: March 09, 1985	EDR
1985	Aerial Photograph. Scale: 1"=500'	Flight Date: March 09, 1985	USGS
1988	Aerial Photograph. Scale: 1"=500'	Flight Date: April 08, 1988	USGS
1994	Aerial Photograph. Scale: 1"=500'	Flight Date: April 01, 1994	USGS
2000	Aerial Photograph. Scale: 1"=500'	DOQQ - acquisition dates: October 20, 2000	USGS/DOQQ
2005	Aerial Photograph. Scale: 1"=500'	Flight Year: 2005	USDA/NAIP
2009	Aerial Photograph. Scale: 1"=500'	Flight Year: 2009	USDA/NAIP
2010	Aerial Photograph. Scale: 1"=500'	Flight Year: 2010	USDA/NAIP
2011	Aerial Photograph. Scale: 1"=500'	Flight Year: 2011	USDA/NAIP



































Confidential 20-Acre Property 2250 Seymour Avenue Cincinnati, OH 45212

Inquiry Number: 4535102.4

February 10, 2016

EDR Historical Topo Map Report

with QuadMatch™



EDR Historical Topo Map Report

02/10/16

Site Name:

Confidential 20-Acre Property 2250 Seymour Avenue

Cincinnati, OH 45212 EDR Inquiry # 4535102.4 **Client Name:**

APEX Companies LLC 155 Tri-County Parkway Cincinnati, OH 45246 Contact: Adam Flege



EDR Topographic Map Library has been searched by EDR and maps covering the target property location as provided by APEX Companies LLC were identified for the years listed below. EDR's Historical Topo Map Report is designed to assist professionals in evaluating potential liability on a target property resulting from past activities. EDRs Historical Topo Map Report includes a search of a collection of public and private color historical topographic maps, dating back to the late 1800s.

0		D	
Sear	cn.	Resu	ITS:

Site Name:

Confidential 20-Acre Property

Address: 2250 Seymour Avenue

City, State, Zip: Cincinnati, OH 45212

P.O.# NA

Project: Confidential 20-Acre Property

Coordinates:

Latitude: 39.181317 39° 10′ 53″ North

Longitude: -84.45522 -84° 27' 19" West

UTM Zone: Zone 16 North

UTM X Meters: 719808.19

UTM Y Meters: 4339982.90

Elevation: 615.19' above sea level

Maps Provided:

2013

1981

1974

1970

1961

1953 1914

1898

Disclaimer - Copyright and Trademark Notice

This Report contains certain information obtained from a variety of public and other sources reasonably available to Environmental Data Resources, Inc. It cannot be concluded from this Report that coverage information for the target and surrounding properties does not exist from other sources. NO WARRANTY EXPRESSED OR IMPLIED, IS MADE WHATSOEVER IN CONNECTION WITH THIS REPORT. ENVIRONMENTAL DATA RESOURCES, INC. SPECIFICALLY DISCLAIMS THE MAKING OF ANY SUCH WARRANTIES, INCLUDING WITHOUT LIMITATION, MERCHANTABILITY OR FITNESS FOR A PARTICULAR USE OR PURPOSE. ALL RISK IS ASSUMED BY THE USER. IN NO EVENT SHALL ENVIRONMENTAL DATA RESOURCES, INC. BE LIABLE TO ANYONE, WHETHER ARISING OUT OF ERRORS OR OMISSIONS, NEGLIGENCE, ACCIDENT OR ANY OTHER CAUSE, FOR ANY LOSS OF DAMAGE, INCLUDING, WITHOUT LIMITATION, SPECIAL, INCIDENTAL, CONSEQUENTIAL, OR EXEMPLARY DAMAGES. ANY LIABILITY ON THE PART OF ENVIRONMENTAL DATA RESOURCES, INC. IS STRICTLY LIMITED TO A REFUND OF THE AMOUNT PAID FOR THIS REPORT. Purchaser accepts this Report "AS IS". Any analyses, estimates, ratings, environmental risk levels or risk codes provided in this Report are provided for illustrative purposes only, and are not intended to provide, nor should they be interpreted as providing any facts regarding, or prediction or forecast of, any environmental risk for any property. Only a Phase I Environmental Site Assessment performed by an environmental professional can provide information regarding the environmental risk for any property. Additionally, the information provided in this Report is not to be construed as legal advice.

Copyright 2016 by Environmental Data Resources, Inc. All rights reserved. Reproduction in any media or format, in whole or in part, of any report or map of Environmental Data Resources, Inc., or its affiliates, is prohibited without prior written permission.

EDR and its logos (including Sanborn and Sanborn Map) are trademarks of Environmental Data Resources, Inc. or its affiliates. All other trademarks used herein are the property of their respective owners.

Topo Sheet Thumbnails

This EDR Topo Map Report is based upon the following USGS topographic map sheets.

2013 Source Sheets



Cincinnati East 2013 7.5-minute, 24000

1981 Source Sheets



Cincinnati East 1981 7.5-minute, 24000 Photo Revised 1981 Aerial Photo Revised 1979

1974 Source Sheets



Cincinnati East 1974 7.5-minute, 24000 Photo Revised 1974 Aerial Photo Revised 1974

1970 Source Sheets



Cincinnati East 1970 7.5-minute, 24000 Photo Revised 1970 Aerial Photo Revised 1970

Topo Sheet Thumbnails

This EDR Topo Map Report is based upon the following USGS topographic map sheets.

1961 Source Sheets



Cincinnati East 1961 7.5-minute, 24000 Aerial Photo Revised 1949 Edited 1961

1953 Source Sheets



Cincinnati East 1953 7.5-minute, 24000 Aerial Photo Revised 1950

1914 Source Sheets

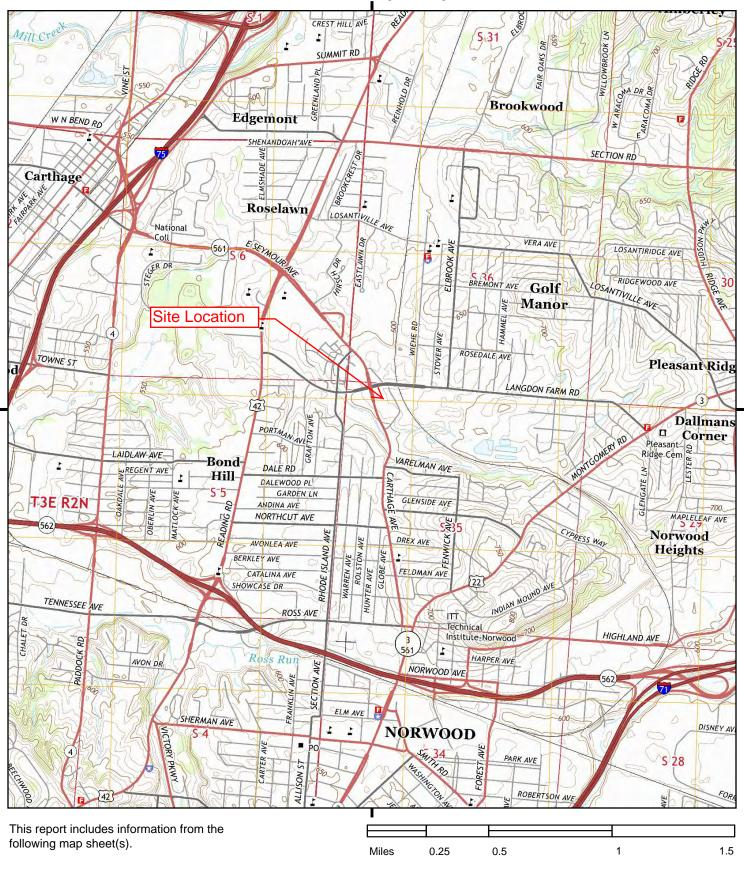


East Cincinnati 1914 15-minute, 62500

1898 Source Sheets



East Cincinnati 1898 15-minute, 62500



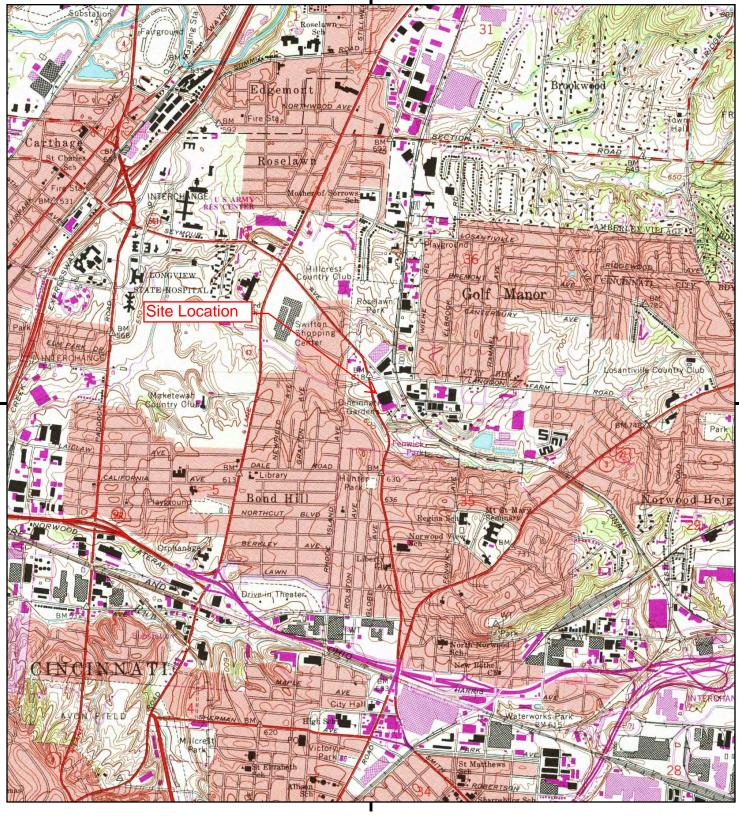
W N NE

TP, Cincinnati East, 2013, 7.5-minute

SITE NAME: Confidential 20-Acre Property ADDRESS: 2250 Seymour Avenue

Cincinnati, OH 45212

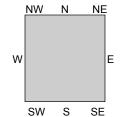
CLIENT: APEX Companies LLC



Miles

0.25

This report includes information from the following map sheet(s).



TP, Cincinnati East, 1981, 7.5-minute

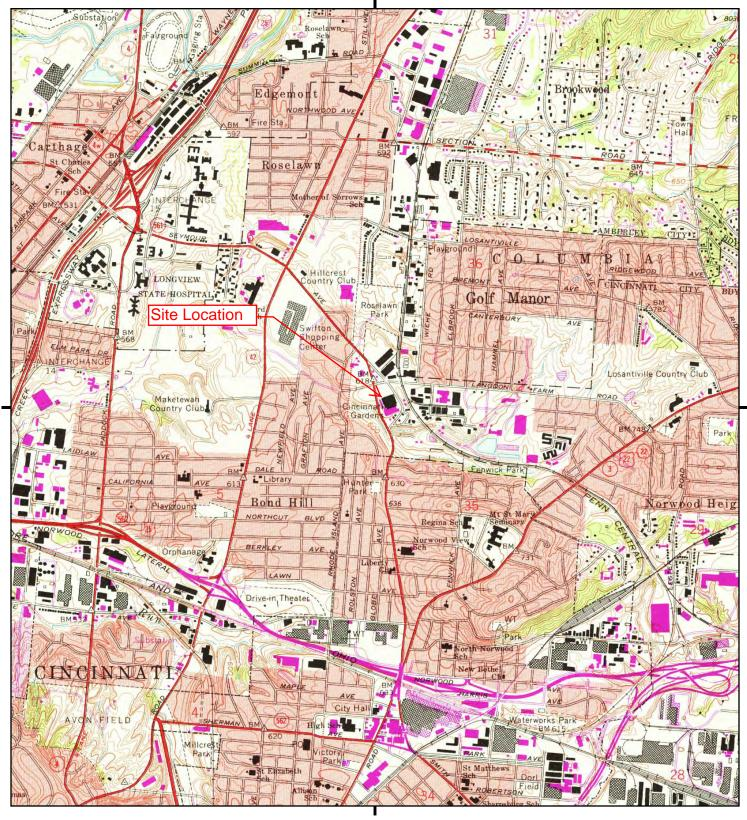
SITE NAME: Confidential 20-Acre Property

0.5

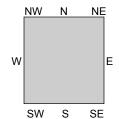
ADDRESS: 2250 Seymour Avenue Cincinnati, OH 45212

APEX Companies LLC CLIENT:





This report includes information from the following map sheet(s).



TP, Cincinnati East, 1974, 7.5-minute

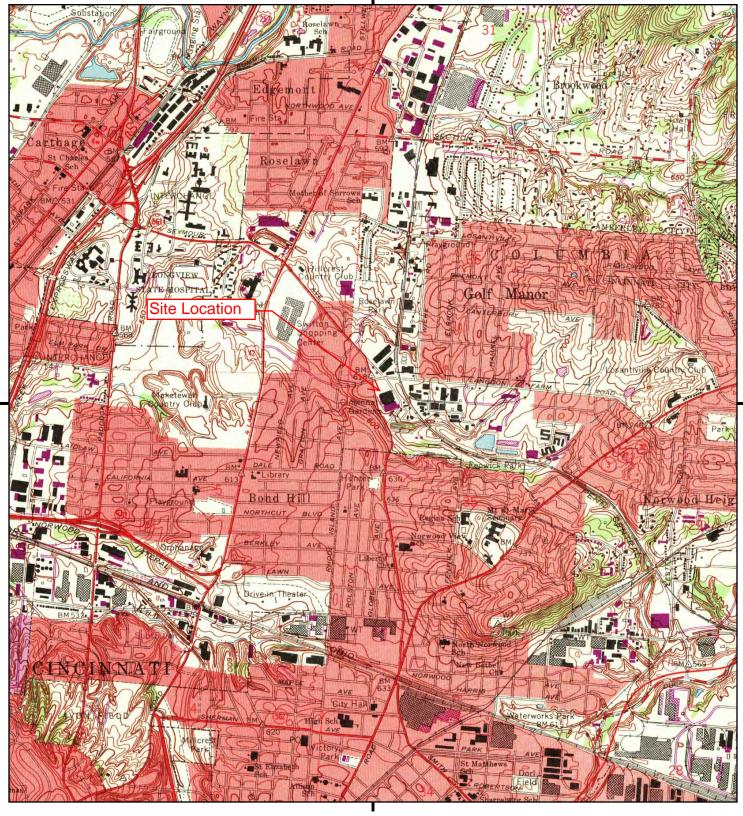
Miles 0.25 0.5 1 1.5

SITE NAME: Confidential 20-Acre Property ADDRESS: 2250 Seymour Avenue

Cincinnati, OH 45212

CLIENT: APEX Companies LLC

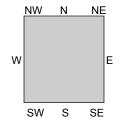




Miles

0.25

This report includes information from the following map sheet(s).



TP, Cincinnati East, 1970, 7.5-minute

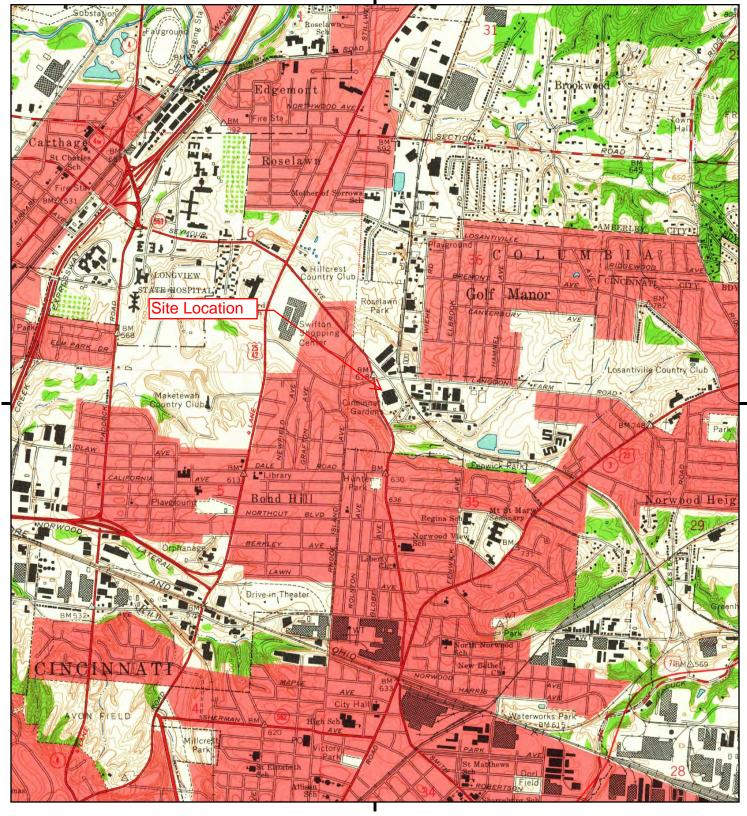
SITE NAME: Confidential 20-Acre Property

0.5


ADDRESS: 2250 Seymour Avenue

CLIENT: Cincinnati, OH 45212
CLIENT: APEX Companies LLC





This report includes information from the following map sheet(s).



TP, Cincinnati East, 1961, 7.5-minute

Miles 0.25 0.5 1 1.5

SITE NAME: Confidential 20-Acre Property

ADDRESS: 2250 Seymour Avenue

Cincinnati, OH 45212

CLIENT: APEX Companies LLC

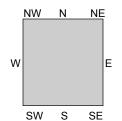




Miles

0.25

This report includes information from the following map sheet(s).



TP, Cincinnati East, 1953, 7.5-minute

SITE NAME: Confidential 20-Acre Property

2250 Seymour Avenue ADDRESS:

0.5

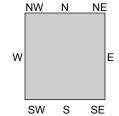
Cincinnati, OH 45212

APEX Companies LLC CLIENT:





This report includes information from the following map sheet(s).



TP, East Cincinnati, 1914, 15-minute

Miles 0.25 0.5 1

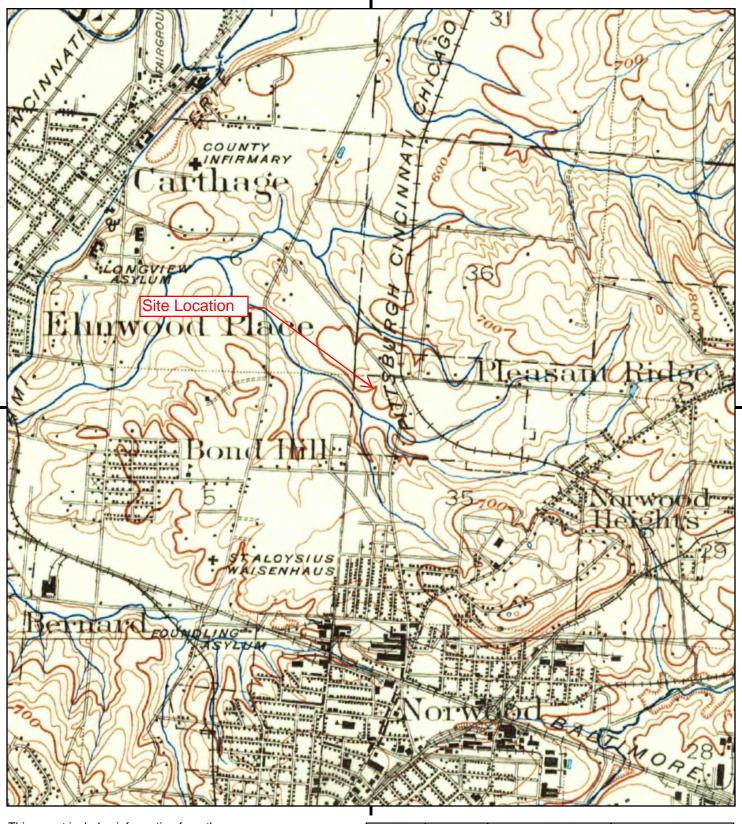
SITE NAME: Confidential 20-Acre Property

ADDRESS: 2250 Seymour Avenue

Cincinnati, OH 45212

CLIENT: APEX Companies LLC

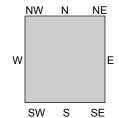




Miles

0.25

This report includes information from the following map sheet(s).



TP, East Cincinnati, 1898, 15-minute

SITE NAME: Confidential 20-Acre Property

0.5

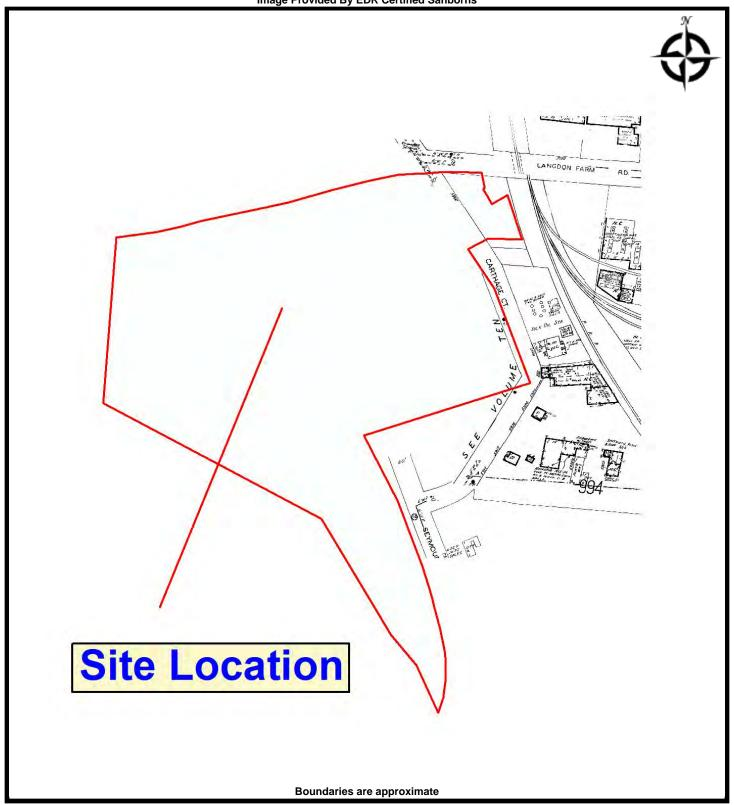
ADDRESS: 2250 Seymour Avenue

Cincinnati, OH 45212

CLIENT: APEX Companies LLC



1.5



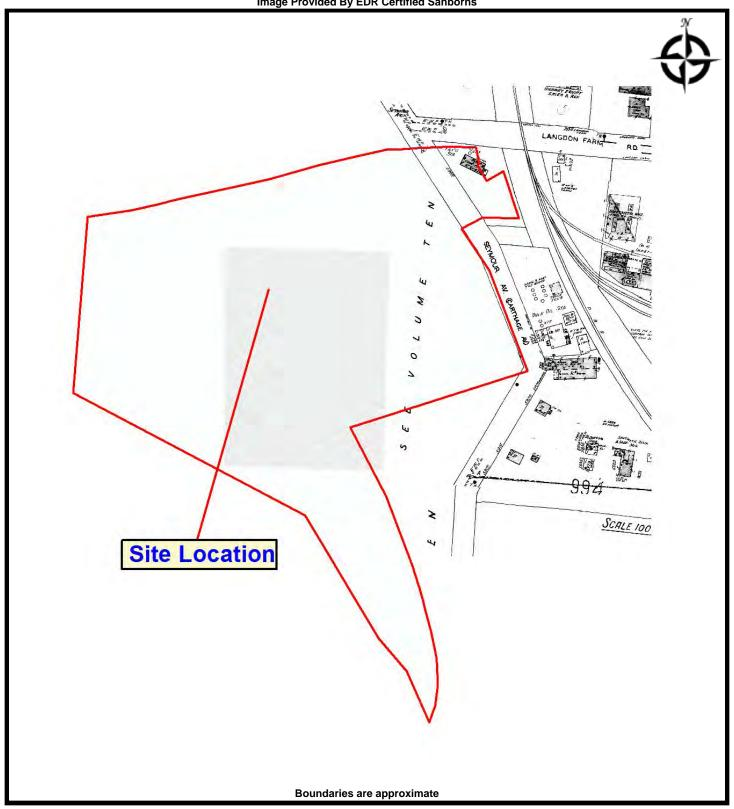


SANBORN - 1981 CONFIDENTIAL 20-ACRE PROPERTY 2250 Seymour Avenue Cincinnati, Ohio 45212

PREPARED FOR: Port of Greater Cincinnati

PROJ. MGR: Jane Allan DATE: 2/12/2016

DRAWN BY: Adam Flege PROJ. #: Confidential 20-





SANBORN - 1950 CONFIDENTIAL 20-ACRE PROPERTY 2250 Seymour Avenue Cincinnati, Ohio 45212

PREPARED FOR: Port of Greater Cincinnati

PROJ. MGR: Jane Allan DATE: 2/12/2016

DRAWN BY: Adam Flege PROJ. #: Confidential 20-

Confidential 20-Acre Property

2250 Seymour Avenue Cincinnati, OH 45212

Inquiry Number: 4535102.3

February 10, 2016

Certified Sanborn® Map Report



Certified Sanborn® Map Report

2/10/16

Site Name: Client Name:

Confidential 20-Acre Property 2250 Seymour Avenue Cincinnati, OH 45212 APEX Companies LLC 155 Tri-County Parkway Cincinnati, OH 45246

EDR Inquiry # 4535102.3 Contact: Adam Flege



The Sanborn Library has been searched by EDR and maps covering the target property location as provided by APEX Companies LLC were identified for the years listed below. The Sanborn Library is the largest, most complete collection of fire insurance maps. The collection includes maps from Sanborn, Bromley, Perris & Browne, Hopkins, Barlow, and others. Only Environmental Data Resources Inc. (EDR) is authorized to grant rights for commercial reproduction of maps by the Sanborn Library LLC, the copyright holder for the collection. Results can be authenticated by visiting www.edrnet.com/sanborn.

The Sanborn Library is continually enhanced with newly identified map archives. This report accesses all maps in the collection as of the day this report was generated.

Certified Sanborn Results:

Site Name: Confidential 20-Acre Property

Address: 2250 Seymour Avenue City, State, Zip: Cincinnati, OH 45212

Cross Street:

P.O. # NA

Project: Confidential 20-Acre Property

Certification # 972A-4F99-BAF0

Maps Provided:

1981 1950

1922



Sanborn® Library search results Certification # 972A-4F99-BAF0

The Sanborn Library includes more than 1.2 million fire insurance maps from Sanborn, Bromley, Perris & Browne, Hopkins, Barlow and others which track historical property usage in approximately 12,000 American cities and towns. Collections searched:

Library of Congress

University Publications of America

▼ EDR Private Collection

The Sanborn Library LLC Since 1866™

Limited Permission To Make Copies

APEX Companies LLC (the client) is permitted to make up to FIVE photocopies of this Sanborn Map transmittal and each fire insurance map accompanying this report solely for the limited use of its customer. No one other than the client is authorized to make copies. Upon request made directly to an EDR Account Executive, the client may be permitted to make a limited number of additional photocopies. This permission is conditioned upon compliance by the client, its customer and their agents with EDR's copyright policy; a copy of which is available upon request.

Disclaimer - Copyright and Trademark notice

This Report contains certain information obtained from a variety of public and other sources reasonably available to Environmental Data Resources, Inc. It cannot be concluded from this Report that coverage information for the target and surrounding properties does not exist from other sources. NO WARRANTY EXPRESSED OR IMPLIED, IS MADE WHATSOEVER IN CONNECTION WITH THIS REPORT. ENVIRONMENTAL DATA RESOURCES, INC. SPECIFICALLY DISCLAIMS THE MAKING OF ANY SUCH WARRANTIES, INCLUDING WITHOUT LIMITATION, MERCHANTABILITY OR FITNESS FOR A PARTICULAR USE OR PURPOSE. ALL RISK IS ASSUMED BY THE USER. IN NO EVENT SHALL ENVIRONMENTAL DATA RESOURCES, INC. BE LIABLE TO ANYONE, WHETHER ARISING OUT OF ERRORS OR OMISSIONS, NEGLIGENCE, ACCIDENT OR ANY OTHER CAUSE, FOR ANY LOSS OF DAMAGE, INCLUDING, WITHOUT LIMITATION, SPECIAL, INCIDENTAL CONSEQUENTIAL, OR EXEMPLARY DAMAGES. ANY LIABILITY ON THE PART OF ENVIRONMENTAL DATA RESOURCES, INC. IS STRICTLY LIMITED TO A REFUND OF THE AMOUNT PAID FOR THIS REPORT. Purchaser accepts this Report "AS IS". Any analyses, estimates, ratings, environmental risk levels or risk codes provided in this Report are provided for illustrative purposes only, and are not intended to provide, nor should they be interpreted as providing any facts regarding, or prediction or forecast of, any environmental risk for any property. Only a Phase I Environmental Site Assessment performed by an environmental professional can provide information regarding the environmental risk for any property. Additionally, the information provided in this Report is not to be construed as legal advice.

Copyright 2016 by Environmental Data Resources, Inc. All rights reserved. Reproduction in any media or format, in whole or in part, of any report or map of Environmental Data Resources, Inc., or its affiliates, is prohibited without prior written permission.

EDR and its logos (including Sanborn and Sanborn Map) are trademarks of Environmental Data Resources, Inc. or its affiliates. All other trademarks used herein are the property of their respective owners.

Sanborn Sheet Thumbnails

This Certified Sanborn Map Report is based upon the following Sanborn Fire Insurance map sheets.



1981 Source Sheets





Volume 8, Sheet 994

Volume 8, Sheet 1008

1950 Source Sheets





Volume 8, Sheet 1008

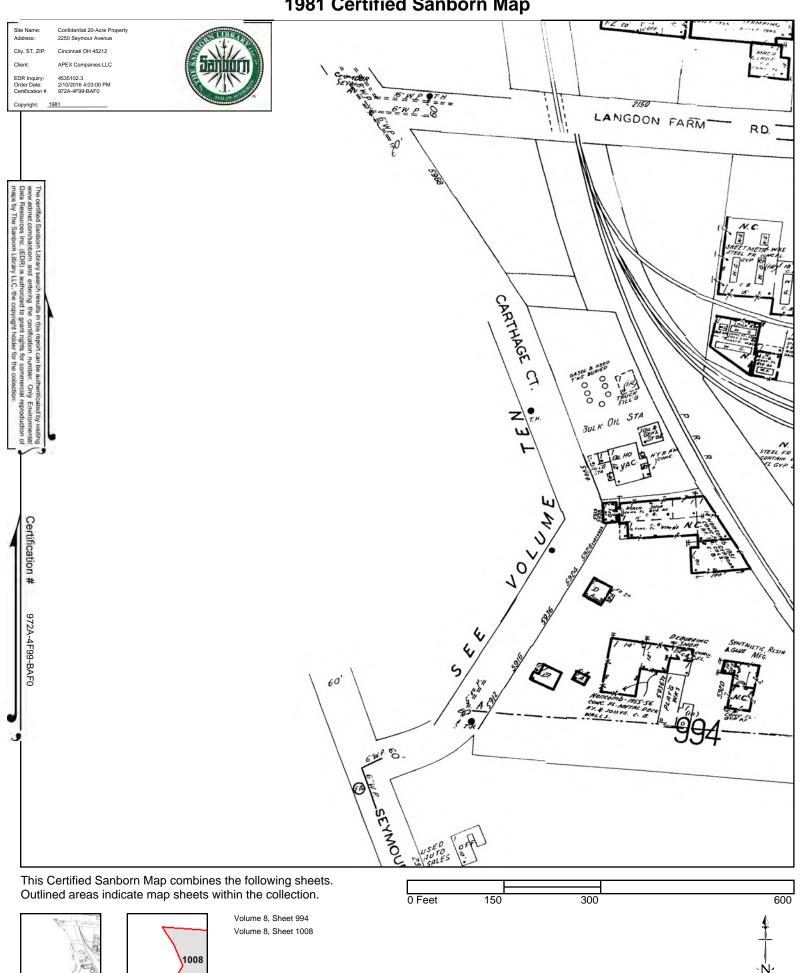
Volume 8, Sheet 994

1922 Source Sheets



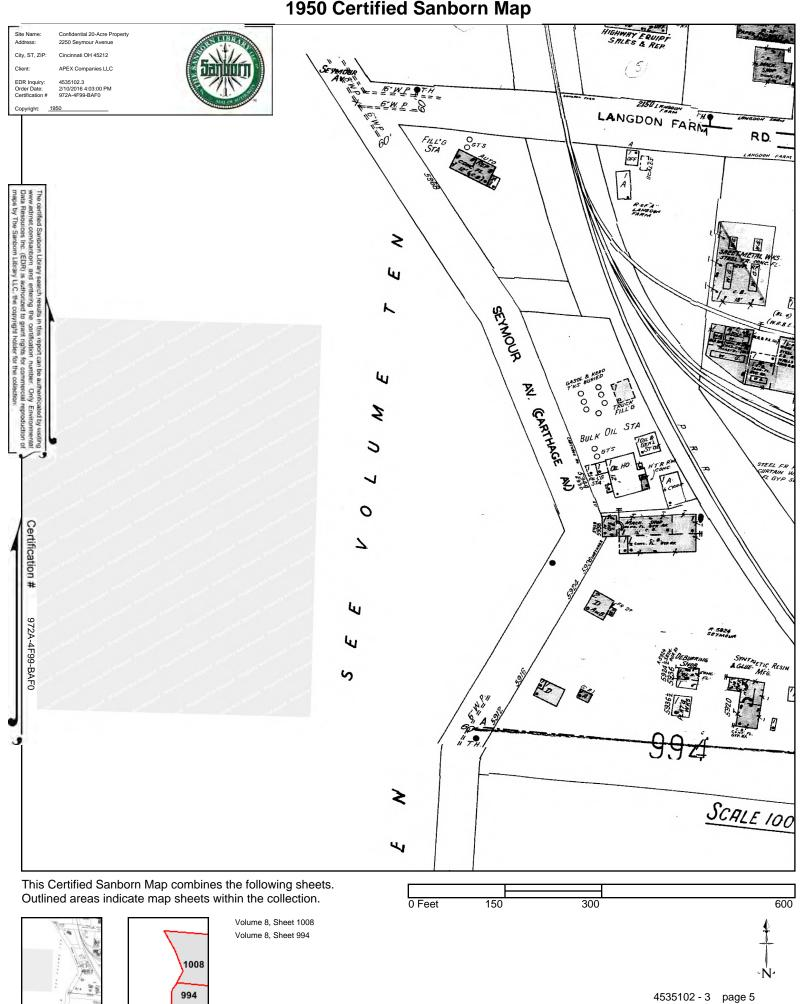
Volume 2, Sheet 87

1981 Certified Sanborn Map

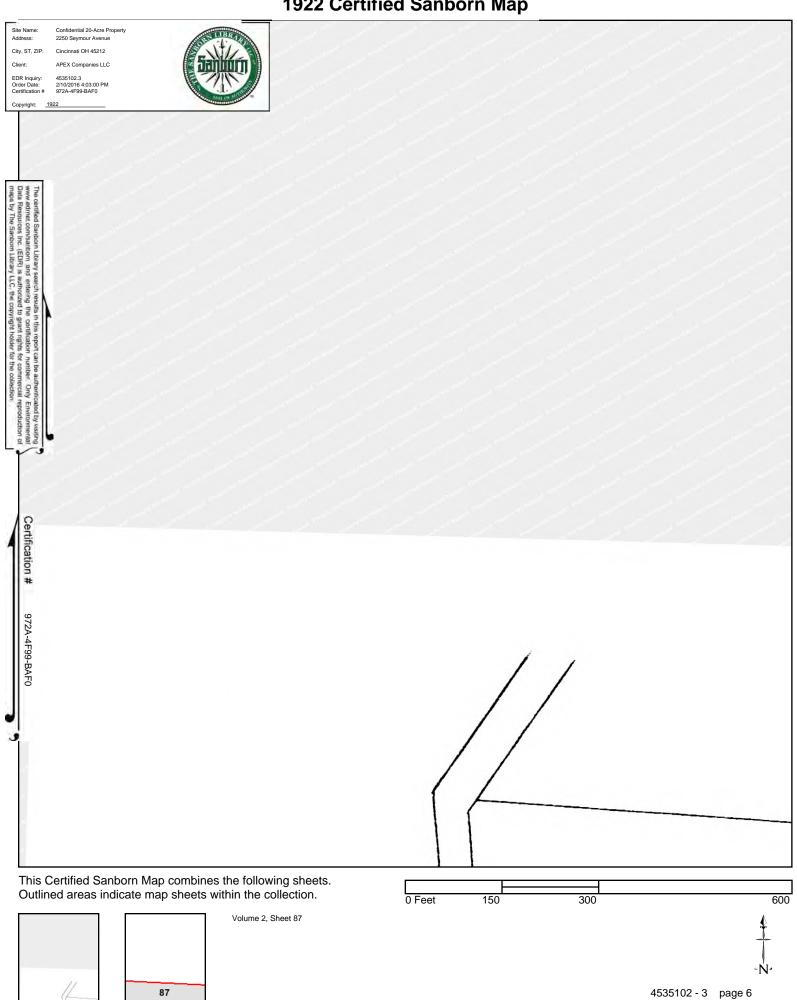


4535102 - 3 page 4

1950 Certified Sanborn Map



1922 Certified Sanborn Map



Confidential 20-Acre Property

2250 Seymour Avenue Cincinnati, OH 45212

Inquiry Number: 4535102.5

February 10, 2016

The EDR-City Directory Abstract



TABLE OF CONTENTS

SECTION

Executive Summary

Findings

City Directory Images

Thank you for your business.Please contact EDR at 1-800-352-0050 with any questions or comments.

Disclaimer - Copyright and Trademark Notice

This Report contains certain information obtained from a variety of public and other sources reasonably available to Environmental Data Resources, Inc. It cannot be concluded from this Report that coverage information for the target and surrounding properties does not exist from other sources. NO WARRANTY EXPRESSED OR IMPLIED, IS MADE WHATSOEVER IN CONNECTION WITH THIS REPORT. ENVIRONMENTAL DATA RESOURCES, INC. SPECIFICALLY DISCLAIMS THE MAKING OF ANY SUCH WARRANTIES, INCLUDING WITHOUT LIMITATION, MERCHANTABILITY OR FITNESS FOR A PARTICULAR USE OR PURPOSE. ALL RISK IS ASSUMED BY THE USER. IN NO EVENT SHALL ENVIRONMENTAL DATA RESOURCES, INC. BE LIABLE TO ANYONE, WHETHER ARISING OUT OF ERRORS OR OMISSIONS, NEGLIGENCE, ACCIDENT OR ANY OTHER CAUSE, FOR ANY LOSS OR DAMAGE, INCLUDING. WITHOUT LIMITATION, SPECIAL, INCIDENTAL, CONSEQUENTIAL, OR EXEMPLARY DAMAGES. ANY LIABILITY ON THE PART OF ENVIRONMENTAL DATA RESOURCES, INC. IS STRICTLY LIMITED TO A REFUND OF THE AMOUNT PAID FOR THIS REPORT. Purchaser accepts this Report "AS IS". Any analyses, estimates, ratings, environmental risk levels or risk codes provided in this Report are provided for illustrative purposes only, and are not intended to provide, nor should they be interpreted as providing any facts regarding, or prediction orforecast of, any environmental risk for any property. Only a Phase I Environmental Site Assessment performed by an environmental professional can provide information regarding the environmental risk for any property. Additionally, the information provided in this Report is not to be construed as legal advice.

Copyright 2016 by Environmental Data Resources, Inc. All rights reserved. Reproduction in any media or format, in whole or in part, of any report or map of Environmental Data Resources, Inc. or its affiliates is prohibited without prior written permission.

EDR and its logos (including Sanborn and Sanborn Map) are trademarks of Environmental Data Resources, Inc. or its affiliates. All other trademarks used herein are the property of their respective owners.

EXECUTIVE SUMMARY

DESCRIPTION

Environmental Data Resources, Inc.'s (EDR) City Directory Abstract is a screening tool designed to assist environmental professionals in evaluating potential liability on a target property resulting from past activities. EDR's City Directory Abstract includes a search and abstract of available city directory data. For each address, the directory lists the name of the corresponding occupant at five year intervals.

Business directories including city, cross reference and telephone directories were reviewed, if available, at approximately five year intervals for the years spanning 1920 through 2013. This report compiles information gathered in this review by geocoding the latitude and longitude of properties identified and gathering information about properties within 660 feet of the target property.

A summary of the information obtained is provided in the text of this report.

RECORD SOURCES

EDR is licensed to reproduce certain City Directory works. Reproduction of City Directories without permission of the publisher may be a violation of copyright.



RESEARCH SUMMARY

The following research sources were consulted in the preparation of this report. An "X" indicates where information was identified in the source and provided in this report.

<u>Year</u>	Source	<u>TP</u>	<u>Adjoining</u>	Text Abstract	Source Image
2013	Cole Information Services	Χ	X	X	-
2008	Haines Company, Inc.	Χ	X	X	-
2002	Haines Company	Χ	X	X	-
	Haines Company	Χ	X	X	X
	Haines & Company	Χ	X	X	X
1995	R. L. Polk Co.	Χ	X	X	X
1989	R. L. Polk Co.	Χ	X	X	X
1983	The Williams Directory Co.,	Χ	X	X	X
1979	The Williams Directory Co.,	Χ	X	X	X
1974	The Williams Directory Co.,	Χ	X	X	X
1969	THE WILLIAMS DIRECTORY CO.	Χ	X	X	X
1964	The Williams Directory Co.,	-	-	-	-
1961	THE WILLIAMS DIRECTORY CO.	-	-	-	-
1958	The Williams Directory Co.,	Χ	X	X	X
1952	The Williams Directory Co.,	Χ	Χ	X	X

EXECUTIVE SUMMARY

<u>Year</u>	<u>Source</u>	<u>TP</u>	<u>Adjoining</u>	Text Abstract	Source Image
1947	The Williams Directory Co.,	-	X	X	X
1940	The Williams Directory Co.,	-	-	-	-
1935	The Williams Directory Co.,	-	-	-	-
1930	The Williams Directory Co.,	-	-	-	-
1925	The Williams Directory Co.,	-	-	-	-
1920	The Williams Directory Co.,	-	-	-	-

EXECUTIVE SUMMARY

SELECTED ADDRESSES

The following addresses were selected by the client, for EDR to research. An "X" indicates where information was identified.

<u>Address</u>	<u>Type</u>	<u>Findings</u>
2020 Langdon Farm Road	Client Entered	X
2098 Seymour Avenue	Client Entered	X
2270 Seymour Avenue	Client Entered	X
5930 Carthage Court	Client Entered	X
5924 Carthage Court	Client Entered	X
5944 Carthage Court	Client Entered	X
2300 Seymour Avenue	Client Entered	X

TARGET PROPERTY INFORMATION

ADDRESS

2250 Seymour Avenue Cincinnati, OH 45212

FINDINGS DETAIL

Target Property research detail.

SEYMOUR AVE

2250 SEYMOUR AVE

<u>Year</u>	<u>Uses</u>	Source	
2013	CINCINNATI GARDENS	Cole Information Services	
	CINCINNATI MIGHTY DUCKS	Cole Information Services	
	KENKO CORPORATION	Cole Information Services	
2008	CINTI GARDENS	Haines Company, Inc.	
	CINTI MIGHTY DUCKS	Haines Company, Inc.	
	KENKOCORP	Haines Company, Inc.	
2002	CINTI GA	Haines Company	
	CINTIMIGHTYDUCKS	Haines Company	
	KENKOCORP	Haines Company	
	CINTI GA	Haines & Company	Image pg. A1
	CINTIMIGHTYDUCKS	Haines & Company	Image pg. A1
	KENKOCORP	Haines & Company	Image pg. A1
1995	CINTI GARDENS	R. L. Polk Co.	Image pg. A5
	CYCLONES HOCKEY CLUB	R. L. Polk Co.	Image pg. A5
	DJS GOLF	R. L. Polk Co.	Image pg. A5
	EMC CORP	R. L. Polk Co.	Image pg. A5
	KENKO CORP	R. L. Polk Co.	Image pg. A5
1989	Cinc Innati Gardens Inc Rental Hall	R. L. Polk Co.	Image pg. A8
	Kenko Corporation property management	R. L. Polk Co.	Image pg. A8
	Robinson Gerald J lwyr	R. L. Polk Co.	Image pg. A8
1983	Cincinnati Gardens Inc Rental Hall	The Williams Directory Co.,	Image pg. A11
1979	Cincinnati Gardens Inc amusement	The Williams Directory Co.,	Image pg. A14
	Midwest Sportservice Inc concessions	The Williams Directory Co.,	Image pg. A14
1974	Cincinnati Gardens Inc amusement	The Williams Directory Co.,	Image pg. A17
	Midwest Sportservice Inc concessions	The Williams Directory Co.,	Image pg. A17
1969	CINCINNATI GARDENS INC	THE WILLIAMS DIRECTORY CO.	Image pg. A20

<u>Year</u>	<u>Uses</u>	<u>Source</u>	
1969	CINCINNATI ROYALS	THE WILLIAMS DIRECTORY CO.	Image pg. A20
	MIDWEST SPORTSERVICE INC CONCESSIONS	THE WILLIAMS DIRECTORY CO.	Image pg. A20
	PRO BASKETBALL CLUB	THE WILLIAMS DIRECTORY CO.	Image pg. A20
	THEATRE CANDY & PCPCCRN CO CONCESSIONERS	THE WILLIAMS DIRECTORY CO.	Image pg. A20
1958	Cinti Gardens Inc	The Williams Directory Co.,	Image pg. A22
	Cinti Retail Grocers & Meat Dirs Assn	The Williams Directory Co.,	Image pg. A22
	Cinti Royals	The Williams Directory Co.,	Image pg. A22
	Citizens Sch of Foundation	The Williams Directory Co.,	Image pg. A22
	Midwest Sportswire Concessionaires	The Williams Directory Co.,	Image pg. A22
	Ohio Natl Guard 147 Infantry Div	The Williams Directory Co.,	Image pg. A22
	Ohio Natl Guard Co F	The Williams Directory Co.,	Image pg. A22
	Ohio Natl Guard Hq Hq Co	The Williams Directory Co.,	Image pg. A22
	Ohio Natl Guard Hq Hq Co 1st Bn	The Williams Directory Co.,	Image pg. A22
1952	Cintt Gardens Inc	The Williams Directory Co.,	Image pg. A24
	Midwest Sportservice Corp	The Williams Directory Co.,	Image pg. A24

ADJOINING PROPERTY DETAIL

The following Adjoining Property addresses were researched for this report. Detailed findings are provided for each address.

Carthage Court

5924 Carthage Court

<u>Year</u>	<u>Uses</u>	<u>Source</u>	
2008	NICKELS George	Haines Company, Inc.	
1983	Gaylor Terry	The Williams Directory Co.,	Image pg. A12
	Rear Gaylor Gene	The Williams Directory Co.,	Image pg. A12
1979	Vacant	The Williams Directory Co.,	Image pg. A15
	Gaylor Gene	The Williams Directory Co.,	Image pg. A15
1974	Gaylor Gene	The Williams Directory Co.,	Image pg. A18
	Lee Jim F	The Williams Directory Co.,	Image pg. A18
1969	WILLER JOSEPH A SONS SODDING	THE WILLIAMS DIRECTORY CO.	Image pg. A21
	REAR WILLER WILBUR B	THE WILLIAMS DIRECTORY CO.	Image pg. A21
	WILLER WM C	THE WILLIAMS DIRECTORY CO.	Image pg. A21
1958	Lyons Danl J jr	The Williams Directory Co.,	Image pg. A23
	Willer Wilbur B	The Williams Directory Co.,	Image pg. A23
	Willer Jos A Sons genl contrs	The Williams Directory Co.,	Image pg. A23
1952	Rosenfeldt Wm E	The Williams Directory Co.,	Image pg. A25
	Willer Jos A	The Williams Directory Co.,	Image pg. A25
	Willer Jos A Sons genl contrs	The Williams Directory Co.,	Image pg. A25

5930 Carthage Court

<u>Yea</u>	<u>ar</u>	<u>Uses</u>	<u>Source</u>	
200	8	CAR COMPANY	Haines Company, Inc.	
		MIKES AUTOMOTIVE	Haines Company, Inc.	
200)2	CAR COMPANY	Haines & Company	Image pg. A2
		MIKES AUTOMOTIVE	Haines & Company	Image pg. A2
		CAR COMPANY	Haines Company	
		MIKES AUTOMOTIVE	Haines Company	
199	95	CAR COMPANY	R. L. Polk Co.	Image pg. A6
		MIKES AUTOMOTV	R. L. Polk Co.	Image pg. A6
198	19	Vacant	R. L. Polk Co.	Image pg. A9
198	3	Vacant	The Williams Directory Co.,	Image pg. A12
197	'9	Arrow Petroleum Co oil whol	The Williams Directory Co.,	Image pg. A15
197	'4	Arrow Petroleum Co oil producers	The Williams Directory Co.,	Image pg. A18

<u>Year</u>	<u>Uses</u>	Source	
1969	ARROW PETROLEUM CO OIL PRODUCERS	THE WILLIAMS DIRECTORY CO.	Image pg. A21
1958	Arrow Petroleum Co whol gas and oil	The Williams Directory Co.,	Image pg. A23
1952	Arrow Petroleum Co gas and oil whol	The Williams Directory Co.,	Image pg. A25
5944 Carth	nage Court		
<u>Year</u>	<u>Uses</u>	Source	
2002	SMERGENTHALMichael	Haines Company	
	SMERGENTHALMichael	Haines & Company	Image pg. A2
1952	No return	The Williams Directory Co.,	Image pg. A25
CARTHA	GE CT		
5913 CAR	THAGE CT		
<u>Year</u>	<u>Uses</u>	Source	
1989	Vacant	R. L. Polk Co.	Image pg. A9
1983	Salah Sam Auto Body Shop	The Williams Directory Co.,	Image pg. A12
1974	Buckeye Auto SIs garage	The Williams Directory Co.,	Image pg. A18
1969	NORWOOD WELDING CO	THE WILLIAMS DIRECTORY CO.	Image pg. A21
5915 CAR	THAGE CT		
<u>Year</u>	<u>Uses</u>	Source	
1952	Wade Vernon Co contrs	The Williams Directory Co.,	Image pg. A25
5916 CAR	THAGE CT		
<u>Year</u>	<u>Uses</u>	Source	
2002	xxxx	Haines Company	
	XXXX	Haines & Company	Image pg. A2
1995	Smithers W	R. L. Polk Co.	Image pg. A6
1989	Allsion Josephine D	R. L. Polk Co.	Image pg. A9
1983	Dixon Bill R trucker	The Williams Directory Co.,	Image pg. A12
1979	Dixon Bill trucker	The Williams Directory Co.,	Image pg. A15
1974	Vacant	The Williams Directory Co.,	Image pg. A18
1969	LONNEMAN RICHD	THE WILLIAMS DIRECTORY CO.	Image pg. A21
1958	Willer Ervin J	The Williams Directory Co.,	Image pg. A23
1952	Willer Ervin J	The Williams Directory Co.,	Image pg. A25
5917 CAR	THAGE CT		
<u>Year</u>	<u>Uses</u>	Source	
2008	a HEFLINMark	Haines Company, Inc.	
	SMITHERS W	Haines Company, Inc.	

<u>Year</u>	<u>Uses</u>	Source	
2002	CINCINNATI	Haines Company	
	CINCINNATI CSD	Haines Company	
	SOUTHEAST FROM	Haines Company	
	SHAFELEImogene	Haines Company	
	SMITHERSW	Haines Company	
	CINCINNATI	Haines & Company	Image pg. A2
	CINCINNATI CSD	Haines & Company	Image pg. A2
	SOUTHEAST FROM	Haines & Company	Image pg. A2
	SHAFELEImogene	Haines & Company	Image pg. A2
	SMITHERSW	Haines & Company	Image pg. A2
1995	Rice K A	R. L. Polk Co.	Image pg. A6
1983	Haile Peter J	The Williams Directory Co.,	Image pg. A12
1979	Smith James B	The Williams Directory Co.,	Image pg. A15
1974	Franz Thos A	The Williams Directory Co.,	Image pg. A18
1969	STEPP C	THE WILLIAMS DIRECTORY CO.	Image pg. A21
1958	Pieper Louise C Mrs	The Williams Directory Co.,	Image pg. A23
1952	Pleper Herman F	The Williams Directory Co.,	Image pg. A25
5920 CAR	THAGE CT		
5920 CAR <u>Year</u>	THAGE CT <u>Uses</u>	<u>Source</u>	
	-	Source The Williams Directory Co.,	Image pg. A23
<u>Year</u>	<u>Uses</u>		Image pg. A23 Image pg. A25
Year 1958 1952	<u>Uses</u> Polymer Chemical Co glue mfrs	The Williams Directory Co.,	
Year 1958 1952	Uses Polymer Chemical Co glue mfrs Polymer Chemical Co	The Williams Directory Co.,	
<u>Year</u> 1958 1952 5923 CAR	Uses Polymer Chemical Co glue mfrs Polymer Chemical Co THAGE CT	The Williams Directory Co., The Williams Directory Co.,	
<u>Year</u> 1958 1952 5923 CAR <u>Year</u>	Uses Polymer Chemical Co glue mfrs Polymer Chemical Co THAGE CT Uses	The Williams Directory Co., The Williams Directory Co., Source	
<u>Year</u> 1958 1952 5923 CAR <u>Year</u>	Uses Polymer Chemical Co glue mfrs Polymer Chemical Co THAGE CT Uses a LANOD Eva	The Williams Directory Co., The Williams Directory Co., Source Haines Company, Inc.	
<u>Year</u> 1958 1952 5923 CAR <u>Year</u> 2008	Uses Polymer Chemical Co glue mfrs Polymer Chemical Co THAGE CT Uses a LANOD Eva JACKSON Denise	The Williams Directory Co., The Williams Directory Co., Source Haines Company, Inc. Haines Company, Inc.	
<u>Year</u> 1958 1952 5923 CAR <u>Year</u> 2008	Uses Polymer Chemical Co glue mfrs Polymer Chemical Co THAGE CT Uses a LANOD Eva JACKSON Denise JONESE	The Williams Directory Co., The Williams Directory Co., Source Haines Company, Inc. Haines Company, Inc. Haines Company	Image pg. A25
Year 1958 1952 5923 CAR Year 2008	Uses Polymer Chemical Co glue mfrs Polymer Chemical Co THAGE CT Uses a LANOD Eva JACKSON Denise JONESE JONESE	The Williams Directory Co., The Williams Directory Co., Source Haines Company, Inc. Haines Company Haines & Company Haines & Company	Image pg. A25
Year 1958 1952 5923 CAR Year 2008 2002	Polymer Chemical Co glue mfrs Polymer Chemical Co THAGE CT Uses a LANOD Eva JACKSON Denise JONESE JONESE Cooper Karen	The Williams Directory Co., The Williams Directory Co., Source Haines Company, Inc. Haines Company Haines & Company R. L. Polk Co.	Image pg. A25 Image pg. A2 Image pg. A9
Year 1958 1952 5923 CAR Year 2008 2002 1989 1983	Uses Polymer Chemical Co glue mfrs Polymer Chemical Co THAGE CT Uses a LANOD Eva JACKSON Denise JONESE JONESE Cooper Karen Vacant	The Williams Directory Co., The Williams Directory Co., Source Haines Company, Inc. Haines Company Haines & Company R. L. Polk Co. The Williams Directory Co.,	Image pg. A25 Image pg. A2 Image pg. A9 Image pg. A12
Year 1958 1952 5923 CAR Year 2008 2002 1989 1983 1979	Uses Polymer Chemical Co glue mfrs Polymer Chemical Co THAGE CT Uses a LANOD Eva JACKSON Denise JONESE JONESE Cooper Karen Vacant Vacant	The Williams Directory Co., The Williams Directory Co., Source Haines Company, Inc. Haines Company Haines & Company R. L. Polk Co. The Williams Directory Co., The Williams Directory Co.,	Image pg. A25 Image pg. A2 Image pg. A9 Image pg. A12 Image pg. A15
Year 1958 1952 5923 CAR Year 2008 2002 1989 1983 1979 1974	Polymer Chemical Co glue mfrs Polymer Chemical Co THAGE CT Uses a LANOD Eva JACKSON Denise JONESE Cooper Karen Vacant Vacant Costella John L	The Williams Directory Co., The Williams Directory Co., Source Haines Company, Inc. Haines Company Haines & Company Haines & Company R. L. Polk Co. The Williams Directory Co., The Williams Directory Co., The Williams Directory Co.,	Image pg. A25 Image pg. A2 Image pg. A9 Image pg. A12 Image pg. A15 Image pg. A18

5924 CARTHAGE CT

<u>Year</u>	<u>Uses</u>	<u>Source</u>	
2008	NICKELS George	Haines Company, Inc.	
1983	Rear Gaylor Gene	The Williams Directory Co.,	Image pg. A12
	Gaylor Terry	The Williams Directory Co.,	Image pg. A12
1979	Gaylor Gene	The Williams Directory Co.,	Image pg. A15
	Vacant	The Williams Directory Co.,	Image pg. A15
1974	Gaylor Gene	The Williams Directory Co.,	Image pg. A18
	Lee Jim F	The Williams Directory Co.,	Image pg. A18
1969	WILLER WM C	THE WILLIAMS DIRECTORY CO.	Image pg. A21
	REAR WILLER WILBUR B	THE WILLIAMS DIRECTORY CO.	Image pg. A21
	WILLER JOSEPH A SONS SODDING	THE WILLIAMS DIRECTORY CO.	Image pg. A21
1958	Willer Jos A Sons genl contrs	The Williams Directory Co.,	Image pg. A23
	Willer Wilbur B	The Williams Directory Co.,	Image pg. A23
	Lyons Danl J jr	The Williams Directory Co.,	Image pg. A23
1952	Willer Jos A	The Williams Directory Co.,	Image pg. A25
	Willer Jos A Sons genl contrs	The Williams Directory Co.,	Image pg. A25
	Rosenfeldt Wm E	The Williams Directory Co.,	Image pg. A25
5927 CA	RTHAGE CT		
<u>Year</u>	<u>Uses</u>	Source	
2008	SPELLER Nepton	Haines Company, Inc.	
2002	SSOUTH Denise	Haines & Company	Image pg. A2
	SSOUTH Denise	Haines Company	
1989	Vacant	R. L. Polk Co.	Image pg. A9
1983	Gruenemeier David	The Williams Directory Co.,	Image pg. A12
1979	Gruenemeier David	The Williams Directory Co.,	Image pg. A15
1974	Gruenemeier David	The Williams Directory Co.,	Image pg. A18
1969	COSTELLO JOHN L	THE WILLIAMS DIRECTORY CO.	Image pg. A21
1958	Costello John L	The Williams Directory Co.,	Image pg. A23
1952	Costello John L	The Williams Directory Co.,	Image pg. A25
5929 CAI	RTHAGE CT		
<u>Year</u>	<u>Uses</u>	<u>Source</u>	
1958	Mireo Metal Finishing Co stge	The Williams Directory Co.,	Image pg. A23
5930 CAI	RTHAGE CT		
<u>Year</u>	<u>Uses</u>	<u>Source</u>	
2013	MIKES AUTOMOTIVE	Cole Information Services	
	MIKES AUTOMOTIVE	Cole Information Services	

<u>Year</u>	<u>Uses</u>	<u>Source</u>	
2008	MIKES AUTOMOTIVE	Haines Company, Inc.	
	CAR COMPANY	Haines Company, Inc.	
2002	CAR COMPANY	Haines & Company	Image pg. A2
	MIKES AUTOMOTIVE	Haines & Company	Image pg. A2
	MIKES AUTOMOTIVE	Haines Company	
	CAR COMPANY	Haines Company	
1995	MIKES AUTOMOTV	R. L. Polk Co.	Image pg. A6
	CAR COMPANY	R. L. Polk Co.	Image pg. A6
1989	Vacant	R. L. Polk Co.	Image pg. A9
1983	Vacant	The Williams Directory Co.,	Image pg. A12
1979	Arrow Petroleum Co oil whol	The Williams Directory Co.,	Image pg. A15
1974	Arrow Petroleum Co oil producers	The Williams Directory Co.,	Image pg. A18
1969	ARROW PETROLEUM CO OIL PRODUCERS	THE WILLIAMS DIRECTORY CO.	Image pg. A21
1958	Arrow Petroleum Co whol gas and oil	The Williams Directory Co.,	Image pg. A23
1952	Arrow Petroleum Co gas and oil whol	The Williams Directory Co.,	Image pg. A25
5934 CAR	THAGE CT		
<u>Year</u>	<u>Uses</u>	<u>Source</u>	
1983	Smith Electrochemical Co platers	The Williams Directory Co.,	Image pg. A12
1979	Smith Electrochemical Co	The Williams Directory Co.,	Image pg. A15
1979 1974	Smith Electrochemical Co Smith Electrochemical Co	The Williams Directory Co., The Williams Directory Co.,	Image pg. A15 Image pg. A18
		•	
1974 1969	Smith Electrochemical Co SMITH ELECTROCHEMICAL CO	The Williams Directory Co.,	Image pg. A18
1974 1969	Smith Electrochemical Co SMITH ELECTROCHEMICAL CO ELECTRO PLATING	The Williams Directory Co.,	Image pg. A18
1974 1969 5936 CAR	Smith Electrochemical Co SMITH ELECTROCHEMICAL CO ELECTRO PLATING THAGE CT	The Williams Directory Co., THE WILLIAMS DIRECTORY CO.	Image pg. A18
1974 1969 5936 CAR Year	Smith Electrochemical Co SMITH ELECTROCHEMICAL CO ELECTRO PLATING THAGE CT Uses	The Williams Directory Co., THE WILLIAMS DIRECTORY CO. Source	Image pg. A18
1974 1969 5936 CAR Year 2013	Smith Electrochemical Co SMITH ELECTROCHEMICAL CO ELECTRO PLATING THAGE CT Uses SMITH ELETROCHEMICAL CO	The Williams Directory Co., THE WILLIAMS DIRECTORY CO. Source Cole Information Services	Image pg. A18
1974 1969 5936 CAR Year 2013	Smith Electrochemical Co SMITH ELECTROCHEMICAL CO ELECTRO PLATING THAGE CT Uses SMITH ELETROCHEMICAL CO SMITH	The Williams Directory Co., THE WILLIAMS DIRECTORY CO. Source Cole Information Services Haines Company, Inc.	Image pg. A18
1974 1969 5936 CAR Year 2013 2008	Smith Electrochemical Co SMITH ELECTROCHEMICAL CO ELECTRO PLATING THAGE CT Uses SMITH ELETROCHEMICAL CO SMITH ELECTROCHEMCL	The Williams Directory Co., THE WILLIAMS DIRECTORY CO. Source Cole Information Services Haines Company, Inc. Haines Company, Inc.	Image pg. A18 Image pg. A21
1974 1969 5936 CAR Year 2013 2008	Smith Electrochemical Co SMITH ELECTROCHEMICAL CO ELECTRO PLATING THAGE CT Uses SMITH ELETROCHEMICAL CO SMITH ELECTROCHEMCL SMITH	The Williams Directory Co., THE WILLIAMS DIRECTORY CO. Source Cole Information Services Haines Company, Inc. Haines & Company	Image pg. A18 Image pg. A21
1974 1969 5936 CAR Year 2013 2008	Smith Electrochemical Co SMITH ELECTROCHEMICAL CO ELECTRO PLATING THAGE CT Uses SMITH ELETROCHEMICAL CO SMITH ELECTROCHEMCL SMITH ELECTROCHEMCL	The Williams Directory Co., THE WILLIAMS DIRECTORY CO. Source Cole Information Services Haines Company, Inc. Haines & Company Haines & Company Haines & Company	Image pg. A18 Image pg. A21
1974 1969 5936 CAR Year 2013 2008	Smith Electrochemical Co SMITH ELECTROCHEMICAL CO ELECTRO PLATING THAGE CT Uses SMITH ELETROCHEMICAL CO SMITH ELECTROCHEMCL SMITH ELECTROCHEMCL ELECTROCHEMCL ELECTROCHEMCL	The Williams Directory Co., THE WILLIAMS DIRECTORY CO. Source Cole Information Services Haines Company, Inc. Haines & Company Haines & Company Haines & Company Haines Company	Image pg. A18 Image pg. A21
1974 1969 5936 CAR Year 2013 2008	Smith Electrochemical Co SMITH ELECTROCHEMICAL CO ELECTRO PLATING THAGE CT Uses SMITH ELETROCHEMICAL CO SMITH ELECTROCHEMCL SMITH ELECTROCHEMCL ELECTROCHEMCL SMITH SMITH	The Williams Directory Co., THE WILLIAMS DIRECTORY CO. Source Cole Information Services Haines Company, Inc. Haines & Company Haines & Company Haines & Company Haines Company Haines Company Haines Company Haines Company	Image pg. A21 Image pg. A21 Image pg. A2 Image pg. A2
1974 1969 5936 CAR Year 2013 2008	Smith Electrochemical Co SMITH ELECTROCHEMICAL CO ELECTRO PLATING THAGE CT Uses SMITH ELETROCHEMICAL CO SMITH ELECTROCHEMCL SMITH ELECTROCHEMCL ELECTROCHEMCL SMITH SMITH SMITH	The Williams Directory Co., THE WILLIAMS DIRECTORY CO. Source Cole Information Services Haines Company, Inc. Haines Company, Inc. Haines & Company Haines & Company Haines Company Haines Company R. L. Polk Co.	Image pg. A18 Image pg. A21 Image pg. A2 Image pg. A2 Image pg. A2 Image pg. A6
1974 1969 5936 CAR Year 2013 2008 2002	Smith Electrochemical Co SMITH ELECTROCHEMICAL CO ELECTRO PLATING THAGE CT Uses SMITH ELETROCHEMICAL CO SMITH ELECTROCHEMCL SMITH ELECTROCHEMCL ELECTROCHEMCL SMITH SMITH SMITH ELECTROCHEMICAL SMITH SMITH ELECTROCHEMICAL SMITH	The Williams Directory Co., THE WILLIAMS DIRECTORY CO. Source Cole Information Services Haines Company, Inc. Haines & Company Haines & Company Haines & Company Haines Company Haines Company Haines Company R. L. Polk Co. R. L. Polk Co.	Image pg. A18 Image pg. A21 Image pg. A2 Image pg. A2 Image pg. A6 Image pg. A6
1974 1969 5936 CAR Year 2013 2008 2002	Smith Electrochemical Co SMITH ELECTROCHEMICAL CO ELECTRO PLATING THAGE CT Uses SMITH ELETROCHEMICAL CO SMITH ELECTROCHEMCL SMITH ELECTROCHEMCL ELECTROCHEMCL SMITH SMITH SMITH SMITH ELECTROCHEMCL SMITH SMITH SMITH SMITH ELECTROCHEMICAL CO Smith Electrochemical Co platers	The Williams Directory Co., THE WILLIAMS DIRECTORY CO. Source Cole Information Services Haines Company, Inc. Haines & Company Haines & Company Haines & Company Haines Company Haines Company R. L. Polk Co. R. L. Polk Co. R. L. Polk Co.	Image pg. A18 Image pg. A21 Image pg. A2 Image pg. A2 Image pg. A6 Image pg. A6 Image pg. A9

<u>Year</u>	<u>Uses</u>	<u>Source</u>	
1969	MICRO MECHANICAL FINISHING CO	THE WILLIAMS DIRECTORY CO.	Image pg. A21
1958	Smith Electrochemical Co platers	The Williams Directory Co.,	Image pg. A23
1952	Micro Metal Finshing Co platers	The Williams Directory Co.,	Image pg. A25
	Smith Electrochemical Co platers	The Williams Directory Co.,	Image pg. A25
5937 CAF	RTHAGE CT		
<u>Year</u>	<u>Uses</u>	<u>Source</u>	
2002	XXXX	Haines Company	
	XXXX	Haines & Company	Image pg. A2
5938 CAF	RTHAGE CT		
<u>Year</u>	<u>Uses</u>	Source	
2002	ENTERPRS	Haines & Company	Image pg. A2
	RALPARTHA	Haines & Company	Image pg. A2
	ENTERPRS	Haines Company	
	RALPARTHA	Haines Company	
1995	RAL PARTHA ENTERPRISES	R. L. Polk Co.	Image pg. A6
1989	Ral Partha Enterprises Inc	R. L. Polk Co.	Image pg. A9
1983	Manzakk Publishing	The Williams Directory Co.,	Image pg. A12
	Ral Partha Enterprises Inc	The Williams Directory Co.,	Image pg. A12
	Citadel Miniatures U S	The Williams Directory Co.,	Image pg. A12
	P L Graphics	The Williams Directory Co.,	Image pg. A12
1979	Concession Supply	The Williams Directory Co.,	Image pg. A15
	Greeno John S Co FCTY	The Williams Directory Co.,	Image pg. A15
1974	Aqua Sportsman Inc plastic prod	The Williams Directory Co.,	Image pg. A18
1969	AQUA SPORTSMAN INC PLASTIC PROD	THE WILLIAMS DIRECTORY CO.	Image pg. A21
1958	Henderson Tire Changer Div	The Williams Directory Co.,	Image pg. A23
	Big Four Industries Inc tools	The Williams Directory Co.,	Image pg. A23
1952	Henderson Tire Changer Co	The Williams Directory Co.,	Image pg. A25
	Big Four Industries tools	The Williams Directory Co.,	Image pg. A25
	Big Four Carbide Tool Co Inc	The Williams Directory Co.,	Image pg. A25
5944 CAF	RTHAGE CT		
<u>Year</u>	<u>Uses</u>	Source	
2002	SMERGENTHALMichael	Haines Company	
	SMERGENTHALMichael	Haines & Company	Image pg. A2
1952	No return	The Williams Directory Co.,	Image pg. A25

5950 CARTHAGE CT

<u>Year</u>	<u>Uses</u>	<u>Source</u>	
2002	xxxx	Haines & Company	Image pg. A2
	XXXX	Haines Company	

5951 CARTHAGE CT

<u>Year</u>	<u>Uses</u>	<u>Source</u>	
2002	xxxx	Haines Company	
	XXXX	Haines & Company	Image pg. A2
1989	Vacant	R. L. Polk Co.	Image pg. A9
1983	Vacant	The Williams Directory Co.,	Image pg. A12
	Vacant	The Williams Directory Co.,	Image pg. A12
1979	Theatre Candy & Popcorn Co concessionaires	The Williams Directory Co.,	Image pg. A15
1974	Theatre Candy & Popcorn Co concessionaires	The Williams Directory Co.,	Image pg. A18

FAITH DR

2051 FAITH DR

<u>Year</u>	<u>Uses</u>	<u>Source</u>
2008	AEVANSAngela	Haines Company, Inc.

FAITH WAY

2038 FAITH WAY

<u>Year</u>	<u>Uses</u>	<u>Source</u>	
2002	POWELLTommy	Haines Company	
	WYNN Brandon	Haines Company	
	WYNN Brandon	Haines & Company	Image pg. A3
	CARPENTERPA	Haines & Company	Image pg. A3
	POWELLTommy	Haines & Company	Image pg. A3
	CARPENTERPA	Haines Company	

2040 FAITH WAY

<u>Year</u>	<u>Uses</u>	Source	
2002	XXXX	Haines Company	
	XXXX	Haines & Company Image p	g. A3

2042 FAITH WAY

<u>Year</u>	<u>Uses</u>	<u>Source</u>	
2002	JACKSON Frank	Haines & Company	Image pg. A3

<u>Year</u> <u>Uses</u> **Source** 2002 JACKSON Frank Haines Company 2044 FAITH WAY <u>Year</u> <u>Uses</u> **Source** 2002 SIMSTracy Haines & Company Image pg. A3 Haines & Company **SANOERSMarlo** Image pg. A3 Haines & Company Image pg. A3 **KIRKY** Haines Company SIMSTracy Haines Company SANOERSMarlo **KIRKY** Haines Company 2046 FAITH WAY <u>Year</u> <u>Uses</u> **Source** 2002 Haines Company **CURRY Lushana** Haines Company DIALLOAbdular **CURRY Lushana** Haines & Company Image pg. A3 Haines & Company Image pg. A3 DIALLOAbdular 2048 FAITH WAY <u>Year</u> <u>Uses</u> <u>Source</u> 2002 REYNOLDSAngela Haines & Company Image pg. A3 Haines & Company Image pg. A3 MARSHALLBrandr Haines Company REYNOLDSAngela Haines Company MARSHALLBrandr 2050 FAITH WAY <u>Year</u> <u>Uses</u> **Source** 2002 **WILSON Carmela** Haines Company **WILSON** Carmela Haines & Company Image pg. A3 2051 FAITH WAY <u>Year</u> <u>Uses</u> **Source** 2002 XXXX Haines & Company Image pg. A3 Haines Company XXXX

Source

Haines Company
Haines & Company

2053 FAITH WAY

Uses

ONeal Scot

ONeal Scot

<u>Year</u>

2002

4535102-5 Page 13

Image pg. A3

2055 FAITH WAY

<u>Year</u> <u>Uses</u> <u>Source</u>

2002 LEONSleven Haines & Company Image pg. A3

LEONSleven Haines Company

2056 FAITH WAY

<u>Year</u> <u>Uses</u> <u>Source</u>

2002 WILLIAMSTS Haines Company

WILLIAMSTS Haines & Company Image pg. A3

2057 FAITH WAY

<u>Year</u> <u>Uses</u> <u>Source</u>

2002 SHACK Mark A Haines & Company Image pg. A3

SHACK Mark A Haines Company

LANGDON FARM RD

2020 LANGDON FARM RD

YearUsesSource2013MACK STORAGECole Information ServicesNIXS NETWORKING SOLUTIONSCole Information ServicesXTREME AUTO SALESCole Information ServicesJ & J CYCLESCole Information Services

UHAUL NEIGHBORHOOD DEALER LA AUTO

2021 LANGDON FARM RD

<u>Year</u> <u>Uses</u> <u>Source</u>

2002 OWENSJohn Haines & Company Image pg. A4

Cole Information Services

OWENSJohn Haines Company

2149 LANGDON FARM RD

<u>Year</u> <u>Uses</u> <u>Source</u>

1947 Wilson Jas S coal The Williams Directory Co., Image pg. A26

Langdon Farm Road

2020 Langdon Farm Road

<u>rear</u>	<u>Uses</u>	Source	2
2008	J & J CYCLES	Haines	Company, Inc.
0000			•

2002 HUFFMANARTHUOR Haines Company

J&J CYCLES Haines Company

Ч			
Voor	Hoop	<u>Source</u>	
<u>Year</u>	<u>Uses</u>		
2002	MCINTOSH Thomas	Haines Company	
	RUSH AUTO SALES	Haines Company	
	HUFFMANARTHUOR	Haines & Company	Image pg. A4
	J&J CYCLES	Haines & Company	Image pg. A4
	MCINTOSH Thomas	Haines & Company	Image pg. A4
	RUSH AUTO SALES	Haines & Company	Image pg. A4
1995	EGINGTON AUTO CARE	R. L. Polk Co.	Image pg. A7
	SEEMORE AUTO SALE	R. L. Polk Co.	Image pg. A7
	MIDWEST AUTO EXCH	R. L. Polk Co.	Image pg. A7
	MIDWEST AUTO PAWN	R. L. Polk Co.	Image pg. A7
1989	Norwood Auto Mart used auto sis	R. L. Polk Co.	Image pg. A10
1983	Vacant	The Williams Directory Co.,	Image pg. A13
1979	Country World Auto Auction Inc	The Williams Directory Co.,	Image pg. A16
1974	Kenwood Chrysler Plymouth Garden Lot	The Williams Directory Co.,	Image pg. A19
SEYMO	UR AVE		
2098 SE	YMOUR AVE		
<u>Year</u>	<u>Uses</u>	<u>Source</u>	
2013	SEYMOUR SUNOCO	Cole Information Services	
2270 SE	YMOUR AVE		
<u>Year</u>	<u>Uses</u>	Source	
2013	MARKS AUTO BODY	Cole Information Services	
	MARKS AUTO BODY	Cole Information Services	
2008	MARKS AUTO BODY	Haines Company, Inc.	
2002	HEFLINGerald	Haines & Company	Image pg. A1
	MARKS AUTO BODY	Haines & Company	Image pg. A1
	HEFLINGerald	Haines Company	
	MARKS AUTO BODY	Haines Company	
1995	MARKS AUTO BODY	R. L. Polk Co.	Image pg. A5
4000		D D 0	1

R. L. Polk Co.

The Williams Directory Co.,

The Williams Directory Co.,

The Williams Directory Co.,

THE WILLIAMS DIRECTORY CO.

2280 SEYMOUR AVE

Vacant

Vacant

VACANT

1989

1983

1979

1974

1969

<u>rear</u>	<u>oses</u>	<u> 30urce</u>
2008	AUTOBODY	Haines Company, Inc.

Marks Motors used car sis & serv

Garden Auto Sales used auto sls

4535102-5 Page 15

Image pg. A8

Image pg. A11

Image pg. A14

Image pg. A17

Image pg. A20

<u>Year</u>	<u>Uses</u>	Source	
2008	REPAIR	Haines Company, Inc.	
	ARTWORKS	Haines Company, Inc.	
1995	HARTS AUTO BODY & TOWG	R. L. Polk Co.	Image pg. A5
1989	National Motor Car Co used autos	R. L. Polk Co.	Image pg. A8
1983	Vacant	The Williams Directory Co.,	Image pg. A11
1979	Carls Auto Repair	The Williams Directory Co.,	Image pg. A14
1974	Buckeye Auto Sls	The Williams Directory Co.,	Image pg. A17
1969	PADGET PAUL AUTOS USED CARS	THE WILLIAMS DIRECTORY CO.	Image pg. A20
2290 SEY	MOUR AVE		
<u>Year</u>	<u>Uses</u>	<u>Source</u>	
2013	DICKS AUTO & RADIO SERV	Cole Information Services	
	DICKS AUTOCOUSTICS	Cole Information Services	
2008	DICKSAUTO&RADIO	Haines Company, Inc.	
	DICKS RADIO	Haines Company, Inc.	
2002	DICKS AUTOERADIO	Haines & Company	Image pg. A1
	ODICKIrn 00 S	Haines & Company	Image pg. A1
	AUTOCOUSTICS	Haines & Company	Image pg. A1
	AUTOCOUSTICS	Haines Company	
	ODICKIrn 00 S	Haines Company	
	DICKS AUTOERADIO	Haines Company	
1995	RADIO SERV 1106 C	R. L. Polk Co.	Image pg. A5
	DICKS AUTO	R. L. Polk Co.	Image pg. A5
2298 SEY	MOUR AVE		
<u>Year</u>	<u>Uses</u>	<u>Source</u>	
1974	Economy Chevrolet Co Br	The Williams Directory Co.,	Image pg. A17
2300 SEY	MOUR AVE		
<u>Year</u>	<u>Uses</u>	<u>Source</u>	
1979	Vacant	The Williams Directory Co.,	Image pg. A14
1974	Schott Inc Used Car Dept	The Williams Directory Co.,	Image pg. A17
1969	SCHOTT INC USED CAR DEPT	THE WILLIAMS DIRECTORY CO.	Image pg. A20
Seymour	Avenue		
2098 Seyı	mour Avenue		
<u>Year</u>	<u>Uses</u>	<u>Source</u>	
2008	SEYMOURSUNOCO	Haines Company, Inc.	
1995	Seymour Sunoco	R. L. Polk Co.	Image pg. A5
	•		

<u>Year</u>	<u>Uses</u>	<u>Source</u>	
1989	Comptons Sunoco Service	R. L. Polk Co.	Image pg. A8
1983	Swifton Sunoco Service	The Williams Directory Co.,	Image pg. A11
1979	Swifton Sunoco Service	The Williams Directory Co.,	Image pg. A14
1974	Swifton Sunoco Service	The Williams Directory Co.,	Image pg. A17
1969	SWIFTON SUNOCO SERVICE	THE WILLIAMS DIRECTORY CO.	Image pg. A20
1958	Triangle Sunoco	The Williams Directory Co.,	Image pg. A22
1952	Bernhardts Sunoco Serv Sta gas sta	The Williams Directory Co.,	Image pg. A24
2270 Sey	mour Avenue		
<u>Year</u>	<u>Uses</u>	<u>Source</u>	
2008	MARKS AUTO BODY	Haines Company, Inc.	
2002	HEFLINGerald	Haines Company	
	MARKS AUTO BODY	Haines Company	
	HEFLINGerald	Haines & Company	Image pg. A1
	MARKS AUTO BODY	Haines & Company	Image pg. A1
1995	MARKS AUTO BODY	R. L. Polk Co.	Image pg. A5
1989	Marks Motors used car sis & serv	R. L. Polk Co.	Image pg. A8
1983	Vacant	The Williams Directory Co.,	Image pg. A11
1979	Garden Auto Sales used auto sls	The Williams Directory Co.,	Image pg. A14
1974	Vacant	The Williams Directory Co.,	Image pg. A17
1969	VACANT	THE WILLIAMS DIRECTORY CO.	Image pg. A20
2300 Sey	mour Avenue		
<u>Year</u>	<u>Uses</u>	<u>Source</u>	
1979	Vacant	The Williams Directory Co.,	Image pg. A14
1974	Schott Inc Used Car Dept	The Williams Directory Co.,	Image pg. A17
1969	SCHOTT INC USED CAR DEPT	THE WILLIAMS DIRECTORY CO.	Image pg. A20

TARGET PROPERTY: ADDRESS NOT IDENTIFIED IN RESEARCH SOURCE

The following Target Property addresses were researched for this report, and the addresses were not identified in the research source.

Address ResearchedAddress Not Identified in Research Source2250 Seymour Avenue1964, 1961, 1947, 1940, 1935, 1930, 1925, 1920

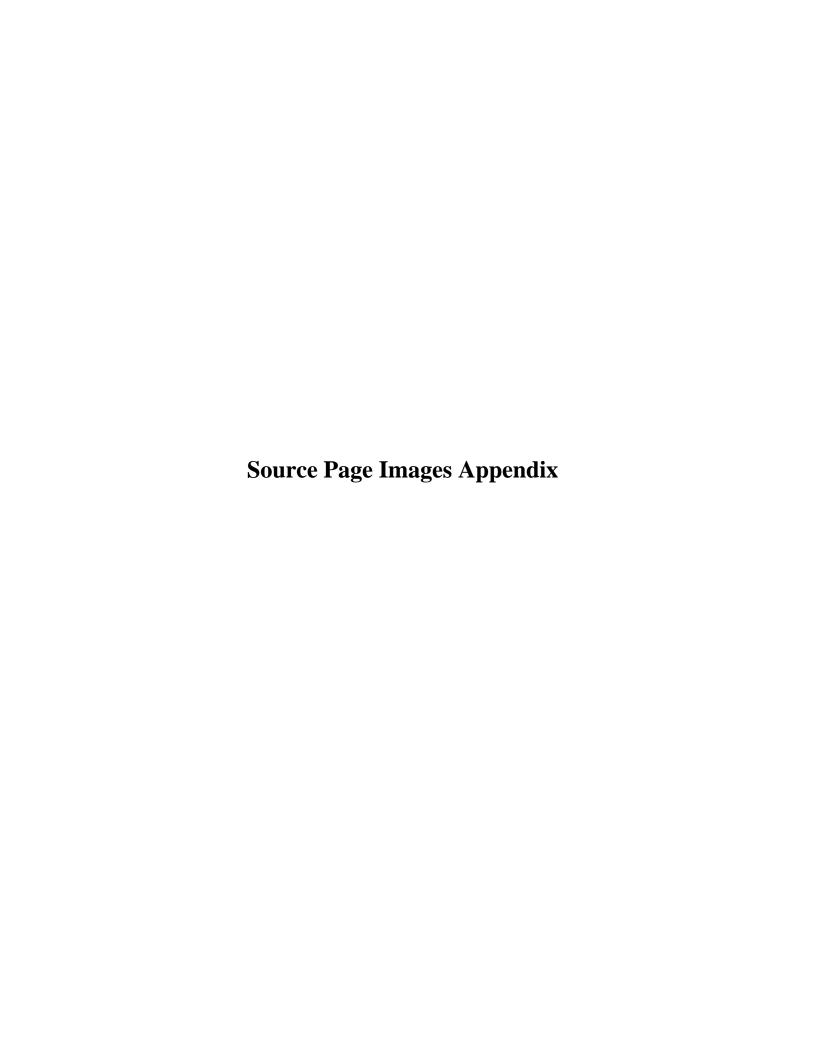
ADJOINING PROPERTY: ADDRESSES NOT IDENTIFIED IN RESEARCH SOURCE

The following Adjoining Property addresses were researched for this report, and the addresses were not identified in research source.

Address Researched	Address Not Identified in Research Source
2020 LANGDON FARM RD	2008, 2002, 1995, 1989, 1983, 1979, 1974, 1969, 1964, 1961, 1958, 1952, 1947, 1940, 1935, 1930, 1925, 1920
2020 Langdon Farm Road	2013, 1969, 1964, 1961, 1958, 1952, 1947, 1940, 1935, 1930, 1925, 1920
2021 LANGDON FARM RD	2013, 2008, 1995, 1989, 1983, 1979, 1974, 1969, 1964, 1961, 1958, 1952, 1947, 1940, 1935, 1930, 1925, 1920
2038 FAITH WAY	2013, 2008, 1995, 1989, 1983, 1979, 1974, 1969, 1964, 1961, 1958, 1952, 1947, 1940, 1935, 1930, 1925, 1920
2040 FAITH WAY	2013, 2008, 1995, 1989, 1983, 1979, 1974, 1969, 1964, 1961, 1958, 1952, 1947, 1940, 1935, 1930, 1925, 1920
2042 FAITH WAY	2013, 2008, 1995, 1989, 1983, 1979, 1974, 1969, 1964, 1961, 1958, 1952, 1947, 1940, 1935, 1930, 1925, 1920
2044 FAITH WAY	2013, 2008, 1995, 1989, 1983, 1979, 1974, 1969, 1964, 1961, 1958, 1952, 1947, 1940, 1935, 1930, 1925, 1920
2046 FAITH WAY	2013, 2008, 1995, 1989, 1983, 1979, 1974, 1969, 1964, 1961, 1958, 1952, 1947, 1940, 1935, 1930, 1925, 1920
2048 FAITH WAY	2013, 2008, 1995, 1989, 1983, 1979, 1974, 1969, 1964, 1961, 1958, 1952, 1947, 1940, 1935, 1930, 1925, 1920
2050 FAITH WAY	2013, 2008, 1995, 1989, 1983, 1979, 1974, 1969, 1964, 1961, 1958, 1952, 1947, 1940, 1935, 1930, 1925, 1920
2051 FAITH DR	2013, 2002, 1995, 1989, 1983, 1979, 1974, 1969, 1964, 1961, 1958, 1952, 1947, 1940, 1935, 1930, 1925, 1920
2051 FAITH WAY	2013, 2008, 1995, 1989, 1983, 1979, 1974, 1969, 1964, 1961, 1958, 1952, 1947, 1940, 1935, 1930, 1925, 1920
2053 FAITH WAY	2013, 2008, 1995, 1989, 1983, 1979, 1974, 1969, 1964, 1961, 1958, 1952, 1947, 1940, 1935, 1930, 1925, 1920
2055 FAITH WAY	2013, 2008, 1995, 1989, 1983, 1979, 1974, 1969, 1964, 1961, 1958, 1952, 1947, 1940, 1935, 1930, 1925, 1920
2056 FAITH WAY	2013, 2008, 1995, 1989, 1983, 1979, 1974, 1969, 1964, 1961, 1958, 1952, 1947, 1940, 1935, 1930, 1925, 1920
2057 FAITH WAY	2013, 2008, 1995, 1989, 1983, 1979, 1974, 1969, 1964, 1961, 1958, 1952, 1947, 1940, 1935, 1930, 1925, 1920
2098 SEYMOUR AVE	2008, 2002, 1995, 1989, 1983, 1979, 1974, 1969, 1964, 1961, 1958, 1952, 1947, 1940, 1935, 1930, 1925, 1920

Address Researched	Address Not Identified in Research Source
2098 Seymour Avenue	2013, 2002, 1964, 1961, 1947, 1940, 1935, 1930, 1925, 1920
2149 LANGDON FARM RD	2013, 2008, 2002, 1995, 1989, 1983, 1979, 1974, 1969, 1964, 1961, 1958, 1952, 1940, 1935, 1930, 1925, 1920
2270 SEYMOUR AVE	2008, 2002, 1995, 1989, 1983, 1979, 1974, 1969, 1964, 1961, 1958, 1952, 1947, 1940, 1935, 1930, 1925, 1920
2270 SEYMOUR AVE	2008, 2002, 1995, 1989, 1983, 1979, 1974, 1969, 1964, 1961, 1958, 1952, 1947, 1940, 1935, 1930, 1925, 1920
2270 SEYMOUR AVE	2013, 1964, 1961, 1958, 1952, 1947, 1940, 1935, 1930, 1925, 1920
2270 Seymour Avenue	2013, 1964, 1961, 1958, 1952, 1947, 1940, 1935, 1930, 1925, 1920
2280 SEYMOUR AVE	2013, 2002, 1964, 1961, 1958, 1952, 1947, 1940, 1935, 1930, 1925, 1920
2290 SEYMOUR AVE	2013, 1989, 1983, 1979, 1974, 1969, 1964, 1961, 1958, 1952, 1947, 1940, 1935, 1930, 1925, 1920
2290 SEYMOUR AVE	2008, 2002, 1995, 1989, 1983, 1979, 1974, 1969, 1964, 1961, 1958, 1952, 1947, 1940, 1935, 1930, 1925, 1920
2298 SEYMOUR AVE	2013, 2008, 2002, 1995, 1989, 1983, 1979, 1969, 1964, 1961, 1958, 1952, 1947, 1940, 1935, 1930, 1925, 1920
2300 SEYMOUR AVE	2013, 2008, 2002, 1995, 1989, 1983, 1964, 1961, 1958, 1952, 1947, 1940, 1935, 1930, 1925, 1920
2300 Seymour Avenue	2013, 2008, 2002, 1995, 1989, 1983, 1964, 1961, 1958, 1952, 1947, 1940, 1935, 1930, 1925, 1920
5913 CARTHAGE CT	2013, 2008, 2002, 1995, 1979, 1964, 1961, 1958, 1952, 1947, 1940, 1935, 1930, 1925, 1920
5915 CARTHAGE CT	2013, 2008, 2002, 1995, 1989, 1983, 1979, 1974, 1969, 1964, 1961, 1958, 1947, 1940, 1935, 1930, 1925, 1920
5916 CARTHAGE CT	2013, 2008, 1964, 1961, 1947, 1940, 1935, 1930, 1925, 1920
5917 CARTHAGE CT	2013, 1989, 1964, 1961, 1947, 1940, 1935, 1930, 1925, 1920
5920 CARTHAGE CT	2013, 2008, 2002, 1995, 1989, 1983, 1979, 1974, 1969, 1964, 1961, 1947, 1940, 1935, 1930, 1925, 1920
5923 CARTHAGE CT	2013, 1995, 1964, 1961, 1947, 1940, 1935, 1930, 1925, 1920
5924 Carthage Court	2013, 2002, 1995, 1989, 1964, 1961, 1947, 1940, 1935, 1930, 1925, 1920
5924 CARTHAGE CT	2013, 2002, 1995, 1989, 1964, 1961, 1947, 1940, 1935, 1930, 1925, 1920
5927 CARTHAGE CT	2013, 1995, 1964, 1961, 1947, 1940, 1935, 1930, 1925, 1920
5929 CARTHAGE CT	2013, 2008, 2002, 1995, 1989, 1983, 1979, 1974, 1969, 1964, 1961, 1952, 1947, 1940, 1935, 1930, 1925, 1920
5930 Carthage Court	2013, 1964, 1961, 1947, 1940, 1935, 1930, 1925, 1920
5930 CARTHAGE CT	2008, 2002, 1995, 1989, 1983, 1979, 1974, 1969, 1964, 1961, 1958, 1952, 1947, 1940, 1935, 1930, 1925, 1920
5930 CARTHAGE CT	2008, 2002, 1995, 1989, 1983, 1979, 1974, 1969, 1964, 1961, 1958, 1952, 1947, 1940, 1935, 1930, 1925, 1920
5930 CARTHAGE CT	2013, 1964, 1961, 1947, 1940, 1935, 1930, 1925, 1920
5934 CARTHAGE CT	2013, 2008, 2002, 1995, 1989, 1964, 1961, 1958, 1952, 1947, 1940, 1935, 1930, 1925, 1920

Address Researched	Address Not Identified in Research Source
5936 CARTHAGE CT	2013, 1964, 1961, 1947, 1940, 1935, 1930, 1925, 1920
5936 CARTHAGE CT	2008, 2002, 1995, 1989, 1983, 1979, 1974, 1969, 1964, 1961, 1958, 1952, 1947, 1940, 1935, 1930, 1925, 1920
5937 CARTHAGE CT	2013, 2008, 1995, 1989, 1983, 1979, 1974, 1969, 1964, 1961, 1958, 1952, 1947, 1940, 1935, 1930, 1925, 1920
5938 CARTHAGE CT	2013, 2008, 1964, 1961, 1947, 1940, 1935, 1930, 1925, 1920
5944 Carthage Court	2013, 2008, 1995, 1989, 1983, 1979, 1974, 1969, 1964, 1961, 1958, 1947, 1940, 1935, 1930, 1925, 1920
5944 CARTHAGE CT	2013, 2008, 1995, 1989, 1983, 1979, 1974, 1969, 1964, 1961, 1958, 1947, 1940, 1935, 1930, 1925, 1920
5950 CARTHAGE CT	2013, 2008, 1995, 1989, 1983, 1979, 1974, 1969, 1964, 1961, 1958, 1952, 1947, 1940, 1935, 1930, 1925, 1920
5951 CARTHAGE CT	2013, 2008, 1995, 1969, 1964, 1961, 1958, 1952, 1947, 1940, 1935, 1930, 1925, 1920



TP ✓

SEYMOUR AVE 2002

SENTRY HILL DR SENTRYHILLDR 45140 CONT.	CINCINNATI E SETON CT 45103 CONT.	THE HAINES	SEYMOUR AV 45237 CONT	2002 SEYMOURAV 45237 CONT	SHADETREE DR 45242 CONT
209 • KNEIPPD A 513-683-8155 & 211 • BROOKES Alan R 513-683-8090 1	250 JEFFRIES N Ellen 513-732-2043 251 XXXX OO	CINCINNATI OH	SHOFFNER British 2D 513-531-5230 1 1576 XXXX OO 1582 *C&L DISTRIBUTORS 513-631-2333 9	2008 WALTON John W 513-631-5886 7 2009 MITCHELL Latoya 513-631-1837 +2 2010 XXXX OO	BLUE ASH OH AREA
212	252 XXXX CO 253 XXXX CO 256 RUBY Geo 513-732-1580	1171 - 11737 SYMMES TWP	 LONG Charles OO 1 LONG'S WHOLESALE 513-631-3555 9 	2011 XXXX OC 2013 PIERCE Emile 513-351-4799 +2	9001 •MOFFAT Mary 513-791-6242 9006 •SPAETH France J 513-891-7644
215 XXXX OO 216 •BRADV J Park 513-583-5017 0	257 XXXX OC 258 XXXX OC	SYCAMORE COMMUNITY CSD MONTGOMERY OH AREA	YURNITURE X SHONA DR	2014 RICHMOND Delois A 513-631-7307 5 2017 DJIMERA Madako 513-351-8779 +2 2019 XXXX 00	9007 •GALLANT Francis L 513-791-1261 9012 •SULLIVAN Andrew T 513-791-4198 9013 •SCHLUETER Edw.J 513-891-4745 8
→ 0 BUS 12 RES 0 NEW	259 XXXX OO 260 DYE Barry : \$13-735-2504		1722 * I AM FELLOWSHIP 513-631-5517 9 1726 BROWN L 513-631-1482 9 * CAMPUS CRUSADE 513-231-5121 +2	2021 HOLMES Hartie 513-351-9392 2025 XXXX OO	 SCHLUETER Margaret M 513-891-4745 8 9018 MEHNE Edw P 513-891-7401
SEQUOIA DR 45171 SARDINIA OH	265 GALLAGHER Dennis 513-735-6174 1 268 EVERHART Cleresas 513-735-2228	X MONTGOMERY RD	FOR CHRIST *STUDENT VENTURE 513-231-5121 +2	2027 XXXX OO 2029 LITTLEJOHN John W 513-841-0566 0	MEHNE Mary Lou 513-891-7431 •WOLF Thomas 00 0
	X SWEETBRIAR DR * 0 BUS 17 RES 0 NEW	X WINDFIELD LN X VAULKVALLEY LN	1730 ± A 1 TRISYATE 513-396-7340 1 INS&INVSTMT AGCY	RUSSELL Patricia 513-351-5177 1 2053 XXXX 00 2055 XXXX 00	9019 MCOONOUGH Jas A 513-791-4034 7
WEALTH CODE 3 0 109 - 114	SETTLE RD 45227	11711	LEE Roosevell 513-351-9142 7 ★ YRI ST INS AGCY 513-395-6900 0 ROSELAWN 9RNCH	2057 BROWN Dense 513-531-5133 +2 2051 COLEMAN Ramona 513-731-5327 +2	9023 •JUSTICE Jack 513-793-1969 •JUSTICE Jack 513-794-1669 9
FRANKLIN TWP EASTERN LSD	CINCINNATI OH	11715 SANFORD Russell 513-774-8078 0 • SPOONER John OO 0 11717 XXXX OO	1738 *RIVERCITY 513-351-2200 9 WHOLESALE FLORIST	DANIEL N D 513-351-5089 1 2055 BOULDIN Gerald 513-731-3962 +2 GOODE Robi 513-601-7175 +2	9029 BUCHHEIT Donald W 513-792-9930 7 • PHILLIPS G 513-984-6297 9035 • LEVERONE C Steven 513-791-1357 •
X WAYNOKA DR	WEALTH CODE 7.0	15719 XXXX 00 11721 XXXX 00	1740 ± WHOLESALE 513-396-6287 0 FURNITURE WAREHOUSE	2099 XXXX OO 2071 REITTER Susan 513-651-5074 1	9035
106 TOWNSEND CA 937-446-3112 +2 109 • DYER Siephania 937-446-2504 1	3710 - 3886 MARIEMONT	11726 * SYCMR PRESBY CH 513-683-9680 1 CHRISTN CTR 11737 * KINDER CARE 513-774-0111 0	1746 XXXX OO 1748 *AUTOZONE 513-351-8600 5	2081 * ALLEN THERESA INS 613-531-9967 1	9051
114 • CRUMMIE Linds 00 +2 121 WOLFE Randy 937-446-4276 6	MARIEMONT CSD 4105 - 4216	LEARNING ONTR X MASON RD	1750 XXXX OO 1752 *CLUB DASIS 513-051-0123 0 1754 XXXX OO	* AMER FAMILY 513-531-9867 1 INSURANCE AGENT * COMMUNIPLEX 513-731-6301	KLOHE Wm K 513-793-0004 9057 SCHWIETER Norton 513-891-9279 9063 ROBB Dani J 513-793-0010
X CHOCTAW DR * 0 BUS 4 RES 2 NEW	CINCINNATI CINCINNATI CSD	* 2 BUS 8 RES 0 NEW	1756 *TORAIN'S BARBER 513-531-2855 7	AGENCY INC * COMMUNIPLEX 513-731-6300	9067 •DILLMANJack 513-793-7826 9070 •RE Chas 513-791-2855
SERENDIPITY LN 45697	MARIEMONT OH AREA	SEVEN LANDS DR 45150	*TORAIN'S BEAUTY 513-531-2854 9 SHOP	SERVICE *INTEGRITY HALL 513-731-6307 *KIDDS KORNER 513-831-5335 1	9073
WINCHESTER OH	N FROM BELMONT AV	MILFORD OH	1762 XXXX 00 1776 XXXX 00 X READING RD	DAYCARE * MINORITY CONTR BUS 513-831-7665 7	9079 •GRAVES Beny W 513-791-6188 8 9082 •GEADES Lawrence H Jr 513-791-9960 9085 •REED K 513-936-8484 (
76 GROOMS Wayne 837-544-4725 185 BARTLETTE R 807-544-5599	X BELMONT AV 5710 • ZULIACN 513-561-5874	GOSHEN TWP GOSHEN LSD	1824 *CARQUESTAUTO 513-733-4635 +2 PARTS	ASSISTANCE 2081A PRESCE A 513-531-4185 1 2081 ** REESE FOR COUNCIL 513-731-9468 1	●REED W.E 513-936-8494 (9088 ●INKROT Rosemany OO +2
269 MEADOWS Angle 937-544-6062 MEADOWS Reggie 937-544-6062 + 0 BUS 4 RES 0 NEW	3712 • CRANE Kovin CO +: 3714 • 8ECKUL 513-581-1190@	X DEERFIELD RD	1828 *DUDS N SUDS 513-531-8313 1836 *BLOCK H&R 513-631-4777 4	2081 # REESE FOR COUNCIL \$13-731-9468 1 2085 XXXX OO 2092 #SALAMEH Yasar OO 9	9089
+SERENITY DR E (02)	3716 ■LANE David M 513-271-2457 ⊕ LANE David M 513-581-1581 ⊕ +:		*BLDCK H&R \$13-631-6777 +2 1832 XXXX OO 1834 *ACETY RENTALS 513-531-9100 0	+SAM'S CARRY 513-831-4574 8 OUT&DRIVETHRU	9095 •GUNTHERL 513-745-0445 +2 X TIMBERKNOLL DR
45103 BATAVIA OH	■LAME Jamet M 513-271-2457 ⊕ 3717 XXXX 00 3718 ■ GEGNER Richard 513-271-8519	1885	1836 * KY CHECK EXCHANGE 513-731-9996 0 1838 * CHEAP 513-841-1666 1	± U-HAUL 513-631-4640 +2 CO-INDEPENDENT DEALERS	9101 •CARLSON C 513-794-1868 +2 •CARLSON Karen 513-794-1866 +2
4250 * WORLD SUPLMTS 513-735-6999 +2	3718 •GEGNER Richard 513-271-8519 3720 •NUCKOLSE 513-271-5005 3732 •KELLER David M 513-271-1404	1896 •SMITHRD 513-722-0150 +2 1897 •POWERS K R 513-722-9962 +2 + 0 BUS 6 RES 2 NEW	BEDS&FURNITURE 1840 +SIMPLY FASHIONS 513-351-1190 6	2095	9102 • ROSS Jas V 513-793-6868 9103 • PRESHAW Gloria OO 9
4282 PERRY Kimberly \$13:735-6149 +2 4283 MOORE Rool R \$13:735-9164 +2 4264 DECKER Clink \$13:735-6938 +2	3734 PADAMS Virginia F 513-271-1340 3736 PBRYAN Christopher 513-271-4127	SEVEN SCHOOLHOUSE	1844 XXXX OO 1845 * CINCY NAILS 513-731-0900 1	2098 COMPTON Robert OO 9	9112 •CONDON Chas R 513-891-5711 42 9117 SCOTT B H 513-793-6698 9120 •FRIEDHOFF Broki 513-791-1211
4265 PAUL Craig 513-735-6730 +2 * 1 BUS 4 RES 5 NEW	3796 • MOZENA Jean 513-271-9466 6 3800 DANIELS M 513-271-3297	RD 45121 GEORGETOWN	1845 *E&D BEAUTY SUPPLIES 513-531-2729 1850 *FIFTH THIRD BK 513-731-3900 5	CO-INDEPENDENT DE ALERS	9125
+SERENITY SPRINGS	3804 • KOEPKE Lisa 513-561-7379 • KOEPKE Marán 513-561-7379 3807 • ARDEHALI Alsaneh OO	ОН	1852 XXXX OO 1854 * MALE MAN THE 513-731-4015 1856 * JACKSON HEWITT TAX 513-351-7727 9	2172 * GREEN SALES CO 513-731-3304 6 2174 * B L T COML STORAGE 513-731-8362 7 + CENTRL VACUUM 513-458-6555 7	9133
(02) 45140 LOVELAND OH	ZAHEDI Karnya: 513-271-9422 4 3808 • CORBETT Jim 513-561-9975 5		SERV 1858 *BLOCKBUSTER VIDEO 513-351-5454 5	SYSTMS RON GOENS * RON GOENS SYSTEMS \$13-458-5555 7	9141 • LUERS Wm R 513-791-2303 9148 • BLUMER Grace 513-891-5764
1290 WILBER John R 513-683-7610 +2 * 0 BUS 1 RES 1 NEW	3811 • GARLAND H Randall 513-271-7026 • 3812 • DORSEY Daniel QO +6	5588 - 5632 PLEASANT TWP GEORGETOWN EVSD	1850 *FAMILY 001LAR 513-631-5450 9 STORE INC *WALGREEN DRUG 513-351-3641	X LANGDON FARM RD	BLUMER Thos E 513-891-5784 9149 • BECK Win G 513-793-0578
SERVICE RD 45140	PFINGSTAG Lori 513-271-2499 (PFINGSTAG Mark E 513-271-2499 (3816 • JDERGENSEN Mike 513-271-8068 +1		STORES-INFO	ZIP CODE 45212	X KENNEDY LN * 0 BUS 53 RES 6 NEW
LOVELAND OH	UDERGENSENTonys 513-271-8068 +3 S817 FAKES Ellen		STORES-PRSCPTNS 1861 * BURGER KING 513-731-5464 RSTRNTS	CINCINNATI OH	SHADOWCREST CT
X MAIN	 FAXES John 513-271-3141 3821 BOWLING Paircin 513-272-3702 	5648 WATSON Philip G 837-378-3626 6 * 0 BUS 4 RES 0 NEW	●ROOKS Wesley CO 9 1864 ★ KROGER 513-631-7884	WEALTH CODE 6.6	45242 CINCINNATI OH
507 *A WISEWAY TO BUY 513-576-1111 +2 PLUMBING SPLY *WISEWAY PLRG 513-576-1111 +2	●BOWLING Tom 513-272-3702 3823 ●KOENIG Sharon A 513-561-1084 ⊕ 3824 ●JOHNSON Jack 513-581-3024	SEYFFER DR 45140	* KROGER PHARMACIES 513-631-6320 1884 XXXX OO 1894 XXXX OO	2250 * CINTI GARDENS 513-631-7793 * CINTI NIGHTY DUCKS 513-351-3999 1	WEALTH CODE 9.0
ELCTL&LIGHTING SPL 663 +FRISCHS BIG BOY 513-631-3575	3628 COLLUM Joan 513-561-5203 3628 WHITE Ken 513-272-0873	LOVELAND OH	1894 XXXX CO X HIRSCH DR 1900 * ACTION TOWING 513-631-2452	★KENKO CORP 513-351-9110 2270 ◆HEFLIN Gerald OO 8	10707 - 10715 MONTGOMERY
X MOHAWKTRL * 3 BUS 0 RES 2 NEW	●WHITE Ken 513-581-7907 : 3630 ●CAMPSELL Michael 513-581-1509	WEALTH CODE 8.0	* SWIFTON SHELL SERV 513-631-2452 1908 * CINTI ONTR FOR 513-631-8992 6	* MARKS AUTO BODY 513-731-4273 2280 * ACTION AUTOBODY 513-731-2203 6	SYCAMORE COMMUNITY CSD MONTGOMERY OH AREA
SESAME 45244	3834	100 - 124 LOVELAND CITY	YOUNG FAMILIES * CINTI SC CREST HILLS 513-458-2000 4 * SC CREST HILLS MODE 513-458-2000 4	*DEEDS Joseph OO 9 2290 *AUTOCOUSTICS 513-531-7590 7 *DICK Irvin OO 9	
CINCINNATIOH	3849 PIERCE Elizabeth 513-272-6292 3852 TACKETT Carol DO	LOVELAND CSD	*SC CREST HILLS MIDDL 613-458-2040 4 *YMCA GRTR CINTI 513-631-8992 9 YOUNG FAMILIES	* DICKS AUTOBRADID 613-531-7581 +2 SERV	X SHADOWHILL WAY 10707 •GUNTZELMAN E P 513-793-6877 10708 •ENGEL Beni Bennard 513-964-8720
WEALTH CODE 9 0	 MIKESELL Teresa 513-272-2190 3857 PESE Thos A 513-271-9582 	100 •ROCKWOOD Nathan 513-583-8425 5 106 •LUCAS Paul OO 1	*YMCA OF GREATER 513-731-9622 0 CINTI	X CARTHAGE CT	10708
4963 - 5005 UNION TWP	3859	114 * ACCURATE APPRISE 513-597-5666 9 SERVICES • MCNALLY John OO 9	1930 SIMMONS Perry 513-531-5484 1 1931 * RACHEL'S 513-731-6673 9 RARBOUERSOUL	2350 *THOMAS TRUCKG INC \$13-731-8411 2375 XXXX 00 X CARTHAGE AV	10711
MILFORD EVSD	CHIMNEY • JACOSS David 513-271-3480 • JACOSS Jan 513-271-3480	118 •GEST Barolay M 513-683-6432 124 •HENRY Geo R 513-683-7264	1932 BURTON K 513-396-6740 +2 1934 TAYLOR J 513-841-1995 8	NO # * RADIOSHACK CNSMR 513-631-4570 ELCTRICS STR	 HAMMER Mindy 513-745-9052 8 10713 • KENNEDY Douglas 513-792-9272 9 10714 • HINZMAN Microsei 513-985-9702 8
X PEPPER RIDGE RD	3861 PHOFFER Paul 513-271-2494 PHOFFER Saugh 513-271-2494	●HENRY Laural J 513-883-7264 X HANNA AV	1935 BAH Ibrahima 513-751-1868 +2 BARRIE Abdular 513-531-3218 1 MCMILLAN Tawanna 513-351-7315 0	* 72 BUS 136 RES 35 NEW	10715
4968 ACUSC R 513-831-7608 5 • CHRISTOPHERS B OO 9	3852 BORGERDING Anthony 513-272-2762 9BORGERDING Maria \$13-272-2762	* 1 BUS 6 RES 0 NEW	- WHITEHEAD R L 513-531-0593 0	SHADE RD 45255 CINCINNATI OH	SHADOW GLEN DR (93)
4969	3853	SEYMOUR AV 45237 CINCINNATI OH	1939 XXXX OO 1943 XXXX OO		45140 LOVELAND OH
4978 •BROWN Robt W 513-248-2478 4977 •CAMPRELL Scrit J 513-831-8499 5	•MASCN Paul 513-561-7295 3885 •BAUER Robi S 513-271-4713	WEALTH CODE 1.2	X JOYCE LN 1947 DREW Margaret 513-531-7602 DUNN Alvester 513-531-7602 3	WEALTH CODE 8.0 522 - 538	WEALTH CODE 6.0
4980 ●BASTIN Wayne N 513-831-6789 ◆ 4984 ●MERCER Wm J 513-831-6134	3886 *GREER Michael OO +: 3867 *WIETHORN M 513-271-3054	1530 - 2350	1948 XXXX OO 1949 SHAW D 513-351-0595 8	PIERCE TWP WEST CLERMONT LSD	10860 - 10959 SYMMES TWP
X OREGANO DR 4988 •GAERTWER Emest 513-831-7241 4992 •BRUNK Barry 513-248-0835 3	3868	CINCINNATI CINCINNATI GSD	1951 XXXX 90 1954 XXXX 00	522 JOHNSTON G G 513-753-5730 ♦ 4	LOVELANO CSD
4993	3871 •SMITH Damon CO 1 3886 •HAINES Stephanie 513-272-2528	SDUTHEASY FROM 7100 PADDOCK RD	1955 XXXX OO 1958 WHITEHEAD C.J. 513-531-7657 1957 XXXX OO	•MILLER Robi C Jr 513-753-3342 3 524 •LACK Steven OO +2	10860
MCFARLAND Shannon	4105 *BUSSONE Daniel CO !! NATICCHIONI Rodney 513-271-6526 +:		1958 XXXX OO 1959 COLEMAN Lawerne 513-731-5446 0	*QUEEN CTY STONE 513-943-4860 +2 X HOPPER RIDGE RD	10862 ●SCHWEIKERT Gregory 00 ® 9 10863 ●HUBE Sleven P 513-683-4217 3
500S •KAMATH Surendra OD 8 * 0 BUS 17 RES 1 NEW	4107 BUSSONE Dan 513-272-8322 +4 4108 *EDWARDS Heibert OO +4	1600 * US ARMY RES POSTAL 513-351-5507 * US ARMY RES 320TH 513-351-8505 5	LEWIS Marian 513-631-8485 MITCHELL Dorothy W 513-351-5583 WINDOM Melvin 513-731-3171 +2	525 ●SAWYER Jack 513-752-0102 ⊕ 5 ●SAWYER Jack 513-752-0094 Ø 5 526 ●FISCH John B 513-752-9119	10869 •GERSIN Kerih OO +2 10870 •RUNYON Genava 513-583-1856 •RUNYON Wm Robt 513-583-1856
SETCHELL 45226	4111	AG COMPANY * US ARMY RERVE 513-351-1480 MORROW CT MNTNC	1960 WILKINS Emma M 513-531-5968 WILKINS Marcus 513-531-5968	527 ◆HUBBLE Edward OO ⊕ 8 528 ★ SHAWNEE HOMES INC 513-752-9149 1	10876
CINCINNATI OH	4120	± US ARMY RSRVE 513-351-5506 MORROW CT 377TH	1964 XXXX OO 1968 STEWART Chas 513-531-7145 +2 1968 REYNOLDS E M 513-531-4871 5	SKINNER Jeffrey R 513-752-9147 0 S29 FOREBACK Publics 513-752-8407 FOREBACK Thee 513-752-8407	10882 •SHLYAKTICHMAN Alex \$13-583-0573 3 10884 •RIGGSBEE Jamle \$13-583-1733 0 10888 •ESCHENBACH Jeff \$13-774-0381 0
WEALTH CODE (0 232 - 253	4124A LEMMERIMAN Kelly S 513-561-5499 +; 4124B WILLIAMS Multhew 513-561-1053 +;	1601 ASDURASUL Ahadov 513-531-1490 +2 GLENN Geo 513-351-3450	1986 WILLIS Allred 513-831-9267 +2 1972 BEAN Florence 513-351-8867 6	530 ◆SNYDER Jos M 513-752-9716 531 ◆JACOBS Val Jr 513-753-7792	10892
232 - 253 CINCINNATI CINCINNATI CSD	4132C BREIDER Lydia 5(3-561-2961 H: 4132 BURROWS Wm 513-527-4661 I •FRANER Luke OO !	1811 OIENGO 513-631-9447 +2	THOMPSON Hayward C 513-631-2905 +2 1973 HILL Janet 513-531-3662 +2	532 CORRELL Duane 513-753-4824 534 POWELL Donna J 513-752-1026 0	10902 •CLINE Michael 513-697-0585 9 10903 •MEINEKE Debra OO 9
NORTH FROM ONIC RIVER	4133 XXXX DO 4135 • MICHELS Terry DO	1621 HURT Clarence 513-631-7112 6 1621A WILLIAMS Rashari A 513-731-9855 +2	1975 XXXX 00	POWELL Jas J 513-752-1026 0 535 •SHEPPARD Jos 513-753-5560 0 536 •FRANK G W 513-752-7292 0	10908 •KLUEH Christine 513-577-9923 •KLUEH Douglas 513-577-9923 10911 •GRIGAS Robl 513-583-8463 5
	4136 *GOLUTHWAITES 513-561-4563 (4137 *FOSTER Danis CO +:	M OLEMBAEADOMINI	1977 BATES R 513-531-4893 +2 BLACK Milichell 513-631-1605 +2	538 *BRUNO Ralph 513-752-8994 9 540 BRUNO Mike 513-752-3230 +2	10913
232	4140	1647 XXXX OO 1657 JONES B 513-351-4424 0	GRAVES Dons J 513-924-1021 +2 OVERSON Leroy 513-351-2095 1 1980 MERRITT Dawn 513-531-5813 +2	* 2 BUS 19 RES 3 NEW	●SZAZ Trani 513-583-5851 6 10918 ●SEIDNER J 513-583-6896 4 10917 ●KUBASEK Peler OO ⊕ 9
247	4145	16578 SWAIN Leon M Bishop 513-731-0286 5 1688 SAVAGE Herbert 513-531-3202 +2	1981 XXXX OO 1982 XXXX OO	SHADEMORE PK (94) 45244 CINCINNATI OH	*MAUBU GROUP 513-583-5413 +2 10924 *OFFENBURGER Tammy OO 0
251 ●WILSON Paul 00 8 253 ●ZIMMERMAN D 513-321-6169	●GROEN Susan 513-271-0013 4149 ●FEEBACK Sydney OO 8	19 ELUS Jas 513-351-7385 0 GRISBY Dave W 513-531-0770 0	1983 BROWN Sassenia 513-531-7533 +2 JAMES Donesia L Sister 513-731-3054 +2 JENNINGS Lercy 513-631-3716 5	WEALTH CODE 4.0	STIVERS John 513-774-8478 1 10927 • SORCE M 513-583-1876 1
260 XXXX OQ ★ 0 BUS 8 RES 0 NEW	4152	21 LEMONS Leonora 513-351-3046 3 17 MBAYE MacOumba 513-351-2108 +2	MCCOWLAN Gerald W Jr 513+731+2895 +2 1984 XXXX CO		SORCEP 513-583-1676 1 19933 •CROUSE David 513-697-9851 1 •CROUSE Michele 513-697-9851 1
SETON CT 45103	X HALEY AV 4204 •MORANJohn 513-271-4308 4205 •BANIELS Clara OO 1	MILNER Clarrell 513-731-2928 1 22 TRAVIS Anthony 513-396-7914 0 1670	1985 PHILLIPS Florence 513-731-0167 6 1986 XXXX OO 1989 XXXX OO	406 STELZER Butch 513-561-9590 ♦ 4 STELZER Gina 513-661-9590 ♦ 4 ★ 0 BUS 2 RES 0 NEW	10936 ●PALMER Paul 513-774-8349 1 10941 ●DAVIDOVICH Manna \$13-677-5165 β
BATAVIA OH	4205 *DAMELS CHAR OU 8 4208 *BAILEY Willie C 513-561-7494 * 4209 *JACOBSON J A 513-272-3023 (1672 APARTMENTS 35 BARNER Young 513-396-6189 8	1991 XXXX OC 1992 CLAY Chas 513-351-0144 0	SHADETREE DR 45242	◆DAVIDDVICH Pavel \$13-877-5185 6 10943 ◆NEUSS Gustave DD 9 10944 ◆SANTANGELO Chrs 513-683-9694 4
WEALTH CODE 4.0	4212	34 POPE Lula 513-531-4313 0 SILIMOND Areger Mrs 513-531-7792 • STALNAKER John OO 9	DAWSON Jas 513-731-8004 4 1993 CUNNINGHAM Rosia M 513-531-1628 JOHNSON Toshis 513-841-0257 42	CINCINNATI OH	10945 EALY Raigh 513-774-8259 +2 10947
242 XXXX OO 244 STOCKTON Serah 513-735-0461 0	4213A PHENIX John 513-272-8002 +14 4218 DYER Dwight J 513-581-0171 +14	TARAN Lecrid 513-841-9430 ±2 27 WISE Azime 513-631-5513 1	X RHODE ISLAND AV	WEALTH CODE 9.0	10952 ◆ADKINS Markin J 513-677-8864 3 10953 ◆WRIGHT Stephan 513-697-9333 0
245 XXXX 00 247 DURHAMC 513-732-1310 8	SIMPSON Date W 513-271-2182 0 • TRIBBLE James 00 5 X BRAMBLE AV	1672	2005 XXXX OD 2006 XXXX OD	9001 - 9149 SYCAMORETWP	WRIGHT Stephan W 513-583-9447 4 GOLDWASSER Howard 513-774-8584 #2 GOLDWASSER Rebecca 513-774-8584 #2
248 BOWER Cands 513-732-9867 9 249 XXXX OC	* 1 BUS 98 RES 19 NEW	SHERMAN Callie 513-331-1485 0	X EAGLE CT MAIL Ø#DO NOT CALL OR MAIL	SYCAMORE COMMUNITY CSD	10957 ◆RODRIGUEZ Marcos OO 9

<u>TP</u>

Carthage Court

2002

92 CARTER AV	CINCINNATI E	THE HAINES (CR	DIRECTORY	2002	
CARTER AV 45212 CONT 4300 BECKHAML 513-731-5326 1	CARTERWAY DR 45150	CARTHAGE AV 45212 CONT	CARTHAGE AV 45212 CONT ** BARR'S LIMOUSINE 513-531-7388 7	CARVER WOODS DR	CASE RD 45157 CONT
4300 BECKHAMIL 513-731-8326 1 GORDO Raymond L 513-351-0537 0 • HINKLE David OO 1	MILFORD OH	5211	9 SERV *CAREY CINTI LIMO SV 513-531-7388 3	45242 CINCINNATI OH	2595 * KIRKER A WAYNE 513-734-4886 • KIRKER Wayne 513-734-4866
LIVA Alfonso 513-531-6315 4304 FISHTAR Stelanse 513-531-3557 1	WEALTH CODE 9 0	5215 NOEL Scott CO 5216 KEEBLE Kenneth CO	9 ** CAREY CINTIBARR'S 513-531-7321 LTD LINO SV	WEALTH CODE 9 8	X MOORE RD X STATE ROUTE 232
LAY E M 513-351-9828 7 • LILLY Stephen OO 9	5430 - 5486 MIAMI TWP	5220 •BENSON Ph/sp OO 5221 •ATWOOD Larry W 513-531-1658 5224 •GUNDERSON Enc OO	1 *PLATINUM COACH 513-841-1227 +2 5711 *MOLLIFIELD L D 513-631-4922 9 5712 XXXX OO	BLUE ASH	2619 *TRITCH Pamela W 513-734-0558 2625 *PICKELHEIMER L OO
4308 GODDARD Charlotte 513-631-0963 9 KALB Wm 513-531-2898 +2 4310 **DORNETTE C.1** 513-731-9896	MILEORIO EVSO	SIMPSON Terry Lee 513-841-0858 5225 • BOLING War 513-351-3896	5713 •PIFHER Michael 513-841-0154 5 X VARELMAN AV	SYCAMORE COMMUNITY CSO BLUE ASH OH AREA	2635 •WARREN Brock 513-734-6545 2650 •HAVILAND M 513-734-0505
4360 XXXX OO 4398 XXXX OO	RURAL ROUTE 1	5227 •WALTERS Coon 513-631-1724 5229 •OEATONL 513-641-2116 +	5715 •OWENS DH 513-631-6543 (* OH ST PARK&RESORT 513-734-4949 + 2665 *SCHOTTELKOTTE Card 513-734-0645
X COURTLAND AV	5430 • MEYER Alan W 513-831-9038 8 5432 • KLESCH Richard J 513-831-7740	\$230	HUDDLESTON Harry Jr 513-731-6223 &	4410 ★ CRAWFOHD 513-984-9545 9 HEAUTHCARE ★ CRAWFORD&COMPANY 513-984-9950	2670 •KAFFENBERG A Alan 513-734-7884 2671 •WEBER Reigh 513-734-2970 2687 •HOLLANDSWORTH 513-734-64(0.6)
4408 •ADAMS Chester OO +2 GRAY Margie 513-396-7101 0	5433 • DALELB 513-831-9567 5434 • BOYETTE Joel 513-985-0994 0 5437 • GRIFFIE Chas 513-831-9135	5233 COX A L 513-391-2829 +	5721	* ERIE PLASTICS CORP 513-793-2906 8 * S D S WIRELESS INC 513-891-2137 +2	Everett HOLLANDSWORTH 513-734-640343
MCDANEL Jas 513-631-0662 +2 MCDANEL M 513-531-1205 4	5437 • GRIFFIE Chas 513-831-9135 5438 • ARMSTRONG John P 513-831-5677 5441 • BURTT Howard 513-831-7974	X FELDMAN AV	AUTO SERV • PATTERSON Kirby OD 5 5723 • MATTHEWS R A 513-531-7347 0	* SQUARE D CO 513-793-5811 * UNIFIED HEALTHCARE 513-984-5040 +2	Wanda 2700 • RINEHART Gerald OO g
4412 XXXX OO 4416 * KASSEM BROS GENL 513-351-5368 C	5442 •WEBBER Gena 513-248-2178 @ (•WEBBER Jenny 513-248-2178 @ (X WAYNE AV	5725 •HAMNER E OO S JOHNSON Michelle 513-731-7817 +2	CONSLITHTS * UNION PLANTERS 513-985-9494 1	2707
X LINCOLN AV	5447 • SINGLETON BRI H 513-831-3533 • SINGLETON Vivian G 513-831-3533	5308 PENNINGTON C OO 5309 PLAMMERS Brian OO	9 5726 • ELLIOTT Lista OO +2 9 5727 • KNIGHT James OO 9	BANK 4412 *HARRELL CROUP INC 513-891-2277 +2 *SMITH JOS A CPA&CO 513-984-3320 3	2727 •BRIDGES Dale 513-734-2198 9 •BRIDGES Kallileen W 513-734-2198 9
X MILLS AV 4500 XXXX O0 4502 •BABA Asign O0 5	5449 MILLER Christopher M 513-831-5017 +2 5450 • GIBSON John H 513-831-4249 5451 MCLAUGHLIN Linda A 513-248-9141 1	5310 • CAHALL C M 513-631-4653 5312 • CENTRIL DISPATCH 513-351-9200 + • MOOPE Jay OO		INC 4420 + CIGN A BEHAVIORAL 513-891-4344 1	2742 PDAY James OO 9 2743 PHOLBROOK Charle 513-734-6802
4504 CRISP Lea 513-531-6437 1 4505 DETWEILER Lintoid 513-731-6837 1	9SINGLETON Wittern 00 +2 5457 9BALL John A 513-831-4434 4	5313 •W000 Jonathan DO + X HANNAFORD AV	X SEYMOUR AV NO. * * NORWD CTY SC 513-396-5525 0	HEALTH ★ PAR EXCELLENCE \$13-936-9744 0	2745 PUCKETT Steve 513-734-2649 2748 COFFEY Sherry OO 9
4506 FLEMING Jacquetrae 513-531-7550 +2 4507 • COX Earlene OO 1	5458 ◆STUMP Geo A 513-831-4949 5467 ◆SMAY Howard L 513-831-3830 ◆	5315	NORWD VW ELEM SC NO # * \$C NORWOOD VIEW \$13-396-5526	SYSTEMS INC 4422 * ACCUNET INC \$13-793-8000 0 * BETTER ELAINE S MD 513-984-2800 9	2752 •JONES Jas 513-734-3072 2795 •COOK Janes OO 9 * 2 BUS 22 RES 1 NEW
POOR KL 513-731-7421 (4509 XXXX OO	5468 • JENKINS Adnan 513-575-6565 6 • JENKINS Kathy 513-575-6585 6 5472 PADGETT C X 513-831-5755	5317 • VDGES Greg 513-986-6528 5318 • THE PLANET 513-631-6664	5 * 28 BUS 191 RES 35 NEW	* CRESCI JOS V JR MD 513-984-2800 * KLEINMAN JEROME J 513-984-2800	
4509 ANDERSON Chas 513-351-7903 +2 • HEINLEINKent OO 6 4516 XXXX OO	9YOUNG Rena OO 5	5319 • BURNETTE Beiha M 513-351-8022 5320 • LYONS PLUMBING 513-531-1170	CARTHAGE CT 45212	MD → KLEINMAN R MARA 513-984-2800	CASH 45150 MILFORD OH
X CLEVELAND AV	5478 XXXX 00 5480 •STRIEF Douglas R 513-248-0911	5321 •BRYSON Louise OO + 5322 XXXX OO 5323 •FULKS Brian 513-531-5855	CINCINNATI OH	PHD *MONTGMRY PRO \$13-984-2800 ASCTS	WEALTH CODE 6 0
4520 • BARGER Mary OO 5 4522 • FEDERLE Laura OO 5 4524 XXXX OO	5482	5324 XXXX OO 5325 •WHARFF Cathering OO	WEALTH CODE 60	* SALTZ 513-984-1489 8 SHAMIS&GOLDFARB	126-229 MILFORD CITY
4526 • MATHIS Henry 513-351-4320 4527 • COLLIER Wayne 00 9	5488 •K//TE John N 513-831-9427 * 0 BUS 29 RES 2 NEW	5326 * NORWODD 513-531-2528 TAEKWONDO	7 5917 - 5944 CINCINNATI	INC + SHONFIELD LEE J MD 513-984-2800	MILFORD EVSO FROM I BLK
SCHLOTTERER M 513-396-7325 C 4529 • BRADFIELD Stephen CO 6	CARTHAGE AV 45212	5327 PHELTON Boone 513-531-9863 5329 POHAPMAN Charles CO 5331 POANIELS Lee 513-531-7251	GINCINNATI CSD SOUTHEAST FROM	4424 * ARDEN GROUP INC 513-936-5800 9 4430 * GE CO ATMTN EQUIP 513-792-2021 4 * GE CO ELCTL DISTBN 513-792-2045 4	SOUTH OF ELM
4530 APARTMENTS DIAZ Losin L 513-841-9515 +6 FIGUERIOA David 513-531-9655 +6	CINCINNATI OH	5331 *** CLERMONT AV	3 2250 SEYMOUR AV	*G E CO ELCTL DISTRN 513-792-2045 4 4434 *FT JAMES CORP 513-936-5440 0 CONSUMER DIV	126 • CASSINELLI Anica 513-248-8228 I
GARCIA Joel 513-841-9079 +2 GARZA Abel 513-824-0739 +2	WEALTH CODE 16	5335 * EXECUTIVE 513-351-8180 TELEPHONE	X SEYMOUR AV	★FT JAMES CORP 513-936-6300 0 PCKGNG DIV	X ELM 214 DARRER Cindy 513-831-8865 1
LUNA Francisco Z 513-841-0701 (OLVERA Victor 513-731-4316 +9	5012 - 5730	COMMISTN +TDUCH OF STYLE HAIR 513-731-2717	5916 XXXX OO 5917 •HAFELEImogene OO 9	*TECHNOSOFT INC 513-985-9877 8 4438 * JOB NEWS 513-984-5724 1	*HUMPHRIES Thomas OO 9 217 *JONAS Francis N 513-831-8243
PAREDES Ruben 513-351-7216 1 PEREZ Javier 513-531-0121 +2	NORWOOD CSD	5337 •STROUP Wm 513-631-7697 5339 •ELLIS Ina OO	SMITHERS W 513-731-9041 0 5923 *JONES E 513-531-5120 1	4440 * BDBEL JANE GRAPHIC 513-793-7161 8 DESIGN * CINTI OCCUPATIONAL 513-791-5688 9	219 XXXX OQ 220 •MCMULLEN Eileen 513-831-6372 8 229 •JONAS Francis OQ 8
4530 + SMITH R&F PLMBG CO 513-731-2608	NORTH FROM 4921 MONTGOWERY AV	5341 •NAPIER Paul 513-531-4661 5343 •WEDDING Michael C 513-531-6996 X DREX AV	5927 • SOUTH Denise OO 9 5930 * CAR COMPANY 513-351-9713	* CINTO CCOPATIONAL 513-791-5688 9 THRPY INST *LAINESLANE 513-984-2959 8	X LOCUST
X SHERMAN AV 4601 XXXX DO 4603 *POTTS AIR 513-531-4540 1		X DHEXAV 5345 •MCDONALD Maude 513-531-3851 5847 •BURGESS E D 513-731-6283	*MIKES AUTOMOTIVE \$13-531-5227 5938 *SMITH 513-351-7227 ELECTROCHEMICL	MARKETING COMMNCTNS	
CONDITIONINGSHEATI-	X NORWOOD AV 5012 * BELVEDERE CAFE 513-631-5814	5349		* MULLIN E OTRL 513-791-5688 * NEWCOMER E A 513-791-5588	CASSATT AV 45219 CINCINNATI OH
★ POTTS WM C INC 513-531-4540 1 4606 GLASS Darlene 513-631-9522 (9GRAY Matthow 00 8 5014 XXXX 00	5351	S ENTERPRS 1 5944 •MERGENTHAL Michael OC +2	NEWCOMER E A OTRL 513-791-5588 ★ ONCOLOGY PARTNERS \$13-745-8700 9 NETWORK	WEALTH CODE 0.6
●KEYL OD S 4608 ●HUBBELL Lawrence OD S	X MONTGOMERY RD X ROSS AV	5354 •MOORE Billy R 513-531-1452 5355 •KENNEDY J.F 513-631-2877 6356 •TRACEY John 513-531-6061 +	5950 XXXX OO 5951 XXXX OO	*SCARDINA V OTRL 513-791-5688 *TRI THERAPY 513-936-0300 0	WERCH CODE 0.0
4610 • JONES Wilburn B 513-531-4316 4611 • SIMMONS Michael DO 0 4614 • DOMINQUEZ Catalina DO 8	5102 *WOLF JAMES GREY 513-731-3800 +2	5356 • TRACEY John 513-531-5061 +: 5380 • CARSON Ovia 513-351-0995 5362 • DUNLAP William OO	2 * 4 BUS 9 RES 1 NEW	ASSOCIATES LLC 4444 * KING 513-791-6100 +2	CINCINNATI CINCINNATI CSD
NETO Menael C 513-731-9502 +2 9615 HUGHES Albert J 513-731-6560	5106 •GAINES JR 513-731-3155 1 5108 •HELLMANN George OO S 5108 •BURT Diane 513-531-9290	5364 •CARROLL Charles OO 5386 •BOLIN Rulus OO	CARVER RD 45242 CINCINNATI OH	COMMUNICATIONS INC *KUNIMURA 513-791-8090 5	PAIRVIEW OH AREA
NOLAND Michele 513-531-9019 8 • RICK ARO James DO 9	5112 XXXX OO 5113 *ATYOUR SERVINC 513-841-1159 (X CATHEDRAL AV		MITCHELL&CO CPA *MITCHELL ROY A CPA 513-791-8690 7 *PACTECH ENGRG INC 513-792-1890 8	WEST FROM 2378 FLORA
4616 JAMES K 513-924-0625 +2 • SEAMAN Bruce OO 9	■EVERHARO Janel OO (*MRDICAL DELIVERY 513-841-1157 (X WORTH AV 5400 + SHAFFRS TAVERN 513-731-4423	WEALTH CODE 9.0 9900 - 10151	4450 * BLUE ASH 513-984-9940 9 PSYCHOLOGY CNTR	ESTO FLORA
4617	SERV 5114 *WHALEN Sandra 00 +2 5115 *CRISPHJ 513-351-3541 0	5401	BLUE ASH SYCAMORE COMMUNITY CSD	*GRANT KATHLEEN 513-984-9940 +2 PSYD	X RAVINE 341 SPENCER Robs 513-651-2054 5
4620 ADAMS Samantha 513:351-8698 +2 •5VANS Judith CO 9	5115 • CRISPH J 513-351-3541 C 5116 • PLETCHER Michael OO 9 MARSH N J 513-531-5011 1		BLUE ASH OH AREA	*GREGORY JANE C 513-984-9940 0 PSYD *LEHMAN CAROL PHD 513-984-9840 8	342 SINGH Ray DO 9 UTTLEY LL 513-381-8345 8
HUELSMAN David 513-351-7337 +2 4621	5117	5405 •MEECE Wm 513-841-1747 5406 ELDRIDGE Christina 513-731-4275 •WINCHESTER Jaremy OO	9900 + ALEXANDER MUSS NI 513-891-6890 +2	* RECKMAN RICHARD F 513-984-9940 8	344 *MENKE Alma OO +2 345 XXXX GO
X TILDEN AV W 4627 •GAEBARD Herman 513-531-7284	KENNEDY John 513-351-6948 +2 5119 *BOCKWEG Trecy OO +2	5407	SC IN ISRAEL * EAST INTERIORS 513-984-5000 6	* RUBIN MARIAN K LISW 513-984-9940 0 * SUMITOMO ELEC 513-891-4000 8	347 NIESEN M.J 513-421-0747 X FLORA AV
4630 *ACFERRON Kewn OO 9 WHETSTONE formbering 513-251-4056 8 4831 *GARBARD M O 513-531-4989 ±2	ROSS Kimberty Ann 513-924-0027 +2 5120 • GJBSON A E 513-531-2764 5121 • DOVER O 513-531-8682 3	\$410 • DEAN Darrell 513-531-4705	* EDWARD JONES 513-791-0609 0	CARBIDE 4465 * VIOX SERV INC 513-984-5444 +2	* 0 BUS 6 RES 1 NEW
4631 •GABBARD M O 513-531-4999 +2 4634 BARADHI Melissa: 513-351-7913 1 •NDRRIS John OO 1	5122 *GLEASON Bernard 513-351-8845 4 5123 *REED C 513-731-8433 6	*OEAN Kim 513-531-4705 ** 5411 APARTMENTS 2 BRADY Dani 513-731-1729	* GENL MILLS 513-793-0117 0 INSTITUTINL FOOD SRV	4460 * BAXTER PEAS 513-792-7600 * CABOT INDSTRUTRUST 513-936-9933 0 * COLUMBIA NATU MRTG 513-794-9900 6	CASSEL RUN RD 45616 BLUE CREEK OH
4635 ● HOLTMAN Michael OO 0	5124 •LIVESAY Kenneth OO 5 5125 •HARRIS G D 513-731-5322	7 CLARK Bob 513-631-7482 7 CLARK H 513-351-4591	# GREEN REALTY CORP \$13-794-9700 0 # INTERTECH DESIGN 513-791-5588 +2 SERVICES INC	4464 *SILVERMAN MARCH 513-984-3700 DDS	
4639 • SESTER Ricke OO 9 4641 • • • • • • • • • • • • • • • • • • •	5127 •MULUNS OM 513-631-7905 4 5130 •LEVERENZ Reigh OO 9 MAYHUGH Sarah 513-731-8595 1	5 MASON Judy 513-731-4235 O'Brian K.A 513-731-5871	* JEWISH NATL FUND 513-794-1300 8 * JONES EDW 513-791-0609 0	*SILVERMAN&SILVERM- 513-984-3700 AN	125 BENHASE E R 937-544-5342 936 GODWIN Audrey J 937-544-9313 1205 RUDD Carl 937-544-3500
4844	5131 •I.OV Harry OO 9 ROBERTS K 513-731-0306 4	5411	* JOSEPH S R AIA 513-984-6000 6 * SCHERRER JASON 513-791-9609 0	X CARVER RD * 52 BUS 0 RES 6 NEW	1205 RUDD Carl 937-544-3500 1413 BDLDMAN Hayes 937-544-3568 1440 GODWIN Amber 937-544-7508 •
4648 CREEDEN Jas 513-396-6714 D CREEDEN Mary Jo 513-396-6714 D	WETHERALD S 513-841-1917 C 5132 BUTLER M 513-531-4336 S	RDOFERS •BRAUN Gregory CO	9902 *A AA DAN&STEVE 513-793-9020 0 FLEMING INS	CARYL ACRES CT 45167	GODWIN Philip 937-544-958 • 1450 BOLDMAN Gene 937-544-989
*LACK Wilbur 513-731-9505 4649 *GUY Richard 513-531-4897 1	5133 APARTMENTS 1 CALHOUN Gary 513-631-0572 6 • FELIX Berry OO 9	5417 •LONG Clyde 513-731-3637 5419 NUSSBAUM David 513-731-1098	* ALTEMEIER 513-984-5648 +2 DLIVER&CO AGENCY	RIPLEY OH	BOLDMAN Sharon 937-544-6668 1900
4650 •BROTHERTONM 00 3	HENGESJ 513-351-3082 +2 RUNCK Carl 513-351-8818 +2	●WHITE Mary CO 5423 ★ WRIGHT'S REPAIR 513-531-5476 SERVICE	* ALTEMEIER 513-984-5335 3 OLIVERSCOMPANY	WEALTH CODE 20	* 0 BUS 9 RES 0 NEW
* 4 BUS 151 RES 25 NEW	STEWART Robi 513-924-1282 +2 5133	5425 •ROGERS John OO 5500 XXXX OO	AGCY * FLEMING DANLL 513-793-0020 +2	7286	CASTLE AV 45154 MOUNT ORAB OH
CARTER AV 45242 CINCINNATI OH	5134	X QUATMAN AV	*GUMBLETON MICHAEL 513-792-9840 0 JCO	CAMPBELL Ray 937-392-1479 ★ 0 BUS 2 RES 0 NEW	
BLUE ASH OH AREA	5136	5503	* JOHNSON RICHARD H 513-984-6672 +2 LWYR * LOGIK RESEARCH 513-965-9696 +2	CARYL ACRES DR 45167	WEALTH CODE 3 6
NO LISTINGS	5141 MASSENGILL, Den 513-351-5613 5142 CONFY Berbara OO 9	SERVICES 5505 •SOMMERS Gr 513-396-7584	* LOGIK RESEARCH 513-985-9598 +2 * MCELWEE JOHN L 513-984-1811 LWYR	RIPLEY OH	102 - 412 MT ORAB VILLAGE WESTERN BROWN LSD
CARTER GRV CT (95)	5148 • DRIGGS Don OO 9 5145 • BELL David G 513-731-0246 1	5506 XXXX OO 5507 •KRIICK Roy 513-351-5146 5508 XXXX OO	* MCELWEE MARY H 513-984-1611 LWYR	WEALTH CODE 2 0	
15140 LOVELAND OH	DISANTO Joseph CO 9 JOHNSON D 513-731-2107 WATTERS Paul L 513-731-3187 +2	5509 NORFLEET John 513-351-5112 5510 RICHARDS Wayne OO	* CH EDUC ASSN 513-984-3879 4 * SIMPSON PRESTON M 513-984-1811	5316 - 5347	102 CRANK Tracy 907-444-1615 1 • RUTHERFORD Bally CO 9
WEALTH CODE 5 0	5146 APARTMENTS 4 DEAN Goo H 513-631-0982 0	5511 •HUBER T 513-531-1896 5512 •PATTERSON Rodger OO	LWYR 9906 XXXX CO 9908 * Q FA C T MKT RSRCH \$13-891-2271	UNION TWP RIPLEY UN LWS HINTINGTIN (,SD	103 ELLISONK 937-444-5237 0
11802 - 11860	HAWK Wm 513-631-0116 +2 + KING KEY RLTR 513-631-5276	5513 •KNOX Donald Lee 513-731-7208 5514 •BRINKMAN Richard OO +: 5515 •DAWES Wavne OO +:	* VIDEDCONFERENCING 513-891-9271 7	5316 ◆FRYMAN Raymond R 937-392-4267 1	194 XXXX OC 105 SMITH Edwin L 937-444-3726 9 107 •MCCARTY Pamels OD 9
SYMMES TWP LOVELAND CSD	* KOEHNKE GEO W 3D 513-631-5276 *KOEHNKE George OO +2	5517 •DAWES Waynii OO +: DAWLS Francine 513-351-9880 +:	9912 * MIDWEST MORTGAGE 513-688-8080 +2 GROUP	5317 MALONE Kevin 937-392-1301 MALONE Missy 937-392-1301	168 XXXX DO 169 *ALL ABOUTHAIR 937-4446625 5
11802 MILLER Lizbein 513-677-9818 0	NICHOLS Rick 513-631-1418 +2 VASKE David 513-351-3062 1 5146	5520 CONLEY Wm P 513-731-9232 5521 BREWINGTON Sue CO	9916 * CAREER LADDERS 513-791-6445 1 *ENTERPRISE DATA 513-791-7272 7	5318 XXXX OO 5319 •HOWARD David R 937-392-4027 1	200 • TAYLOR Mary L 937-444-6801 6 WATSON Allen 937-444-6801 6
●RICHARDS Scott 513-677-9988 G 11810 ●TURLEY Diane N 513-697-0547 8	X LAWN AV	KEUFFER Michael 513-731-4121 PICKLESIMER Kewn 513-924-0723 +:	MANAGEMENT INC *ENTERPRISE DATA 513-794-8910 +2 MANAGEMENT INC		X CROSS 202 *GERLEYE 937-444-9710
◆TURLEY W Lance 513-697-0547 8 ◆TURLEY Wm L 513-697-6151 0 11820 ◆SMITHJ David 513-683-0558 7	*BAYSIDE TANNING 513-531-8266 +2 GREGORY T Jay 513-531-9611 +2	5600 * ALFORD MOTORS INC 513-351-7600 LOT 2 X GLENSIDE AV	*JADE CENTER FOR 513-984-4400 1 HEAUNG ARTS	5331 •HINES Michael 937-392-4797 5346 •REED Bobby 937-392-4787	203 BONHAM Earl 937-444-2673 • WHITEHEAD Carol OO 9
11820 • TOBIN Dake 513-774-0428 0 • TOBIN Sharen 513-774-0428 0	MEADOWS J 513-531-7089 1 4 MEADOWS Steve 513-531-5961 0	5601 •MCDONALD Turn W 513-731-2032 5602 XXXX 00	*TARGET SOLUTIONS 513-791-6445 6 9518 *DANIS BLOG CONST CO 513-984-9896	 REED Jolin 937-392-4787 \$347 POPHAM Donald I. 937-392-4491 	205 •SHINKLEDONAMUL 937-444-3704 +2 X PLEASANT
11831	PENNINGTON Life 513-731-7277 8 9 POLLITT Walker 513-731-4147 +2 • ROBINSON Jell CO 9	5603	+SYLVAN LEARNING 513-745-9000 CENTER	X GARDNER RD * 0 BUS 12 RES 0 NEW	X SHORT
11840 • GuiSE Thomas OG +2 11843 • RAMSEY Jas F 513-697-9756 1	◆ROBINSON Jell OO 9 5200	KAES Alan W 513-731-5944 +: MEYER Shriey J 513-841-0704	9920 * R D 6 MKTG SERVICES 513-984-5927 X MALSBARY RD	CASE RD 45157	369 SIDWELL GWI Jr 937-444-3824 X WATER
X SOMERSET DR 11850 •EWAL*JOHN D 513-774-8695 1	RSTRNT REYNOLDS Mark R 513-351-6972 +2	5807 *PRICE Dani 513-841-2004 +: 5608 *PARSONS Jammy 90 ::	9935 XXXX QQ 9966 XXXX QQ	NEW RICHMOND OH	401 RILEY Richard 937-444-3151 7 405 WOODRUFF Donna C 937-444-9706 +2
FWALT John D 513-774-9053 +2 1185: •DESALR 513-683-2410 5	◆5ANDERS Robert OO 9 5203 XXXX OO	5612 ± CLOWN ALLEY PRODS 513-396-8089 • CUNDALL Michael OD 5613 • HENDERSON Jerry DO	X CARVER WOODS DR	WEALTH CODE 5 0	407 PHILLIPS George 937-444-2312 408 BRENNER Dawid 937-444-2334
11856 • WERNÉR Alan OO 9 11859 • JANG Sandy 513-697-0774 7 • JANG Worl H 513-697-0774 7	5205 •BALLOU Robert OO 9 EALY Tammy 513-841-9976 9 5207 •HENSLEY Issae OO 9	5638 XXXX 00 X DALE RD	10125 ± VORTEC CORP 513-891-7474 10151 XXXX OO	2595 - 2795	409 XXXX OO 410 XXXX OO 411 DENNISTON Ronnie 937-444-3679 0
JARG WATH 513-997-0774 7 11890	5207 •HENSLEY ISSAC OO 9 5209 •JONES Hozel OO 9 5210 HICKMAN S F 513-731-3839 7	5708 XXXX DO 5707 BARR KA 513-051-4454	X ANDERSON WAY * 33 BUS 4 RES 8 NEW	TAYE TWP BETHEL-TAYE LSO	411 DENVISTON Ronnie 937-444/679 0 412 • FEIX Fredenck OO 9 TURNER Brian 937-444/3224 +2
· · · -			MAIL Ø=DO NOT CAUL OR MAIL		1

<u>Adjoining</u>

<u>TP</u>

<u>Source</u>

Haines & Company

FAITH WAY 2002

	CINCINNATIE	THE HAINES (RE	DIRECTORI	2002	FARM ACRE DR
IRWIND DR 45242 NCINNATI OH	FALCON LN 45140 LOVELAND OH	FALLEN TREE LN 45236 CINCINNATI OH	FALLING WATERS LN 45241 CINCINNATI OH	FALLSINGTON CT 45242 CINCINNATI OH	#542 CONT #5242 CONT #5242 CONT #5242 CONT #513-891-7076 #513-791-1281 #513-791-4290 #513-4290 #513-420 #513-420 #513-420 #513-4
WEALTH CODES 0	WEALTH CODE 9 0	WEALTH CODE 9 8	WEALTH CODE 9 0	WEALTH CODE 8 0	LEVY Markin 513-791-1281 LEVY Markin 513-791-4290 0 MCKENNA Jos A. ir 513-891-0393
7630 - 7656 MONTGOMERY	1681 - 1750 LOYELAND LOYELAND CSD	3700 - 3793 BLUE ASH SYCAMORE COMMUNITY CSD	10238 - 10290 EVENDALE PRINCETON CSD	10740 - 10899 BLUE ASH SYCAMORE COMMUNITY CSD	9489 •KOGAN Edward OO +2 9489 •KOGAN Edward S13-984-3917 •GEIS Chas F 513-984-3917
SYCAMORE COMMUNITY CSD MONTGOMERY DH AREA	1681 •MINKS Jeffrey 513-693-9522 +2	3700 •BAILES Michael 00 1	10238	BLUE ASH OH AREA	9494 DGAWA Koji K 513-985-0899 7 • WILDER Paul DO 9
N FROM BAYWIND DR	1682 • KENNEDY Celeste M 513-677-1029 • KENNEDY John E 513-677-1029 1687 • BALBACH W P 513-677-5475	3705 FORD B R 513-791-8247 3706 HUDT Kanneth 513-891-7226 HUDT Tern 513-891-7226	10245 ●HOWARD Walter D 513-563-7468 10246 ●ASHER A C 513-733-4892	10740	
X BAYWIND DR ISO •MERSHONJohn 00 @ 0	1688 • GOODWIN Mchael K \$13-677-9065 1689 XXXX OO 1693 • BISCHOFF Andela E 513-683-5823	3713 ■KISSELWin A 513·791-6186 KISSELWin A Chid 513·791-6233 3714 ■ROUSE Raymond H 513·793·8033 ©		STECZ Karon OO 9 10748	9506 •THOMAS H M 513-891-5334 9509 •HILLJ 513-745-0779 7
31 •STRICKLAND Andy 513-745-9230 5 •STRICKLAND Julie 513-745-9230 5 32 •KOVACS Chas R 513-793-8251	●BISCHOFFJ@s € 513-683-5823 X PINTAIL DR	3719 *FROURENCUSINC 513-791-2597 5 *ZALTA Kuren 513-791-0024 0 3720 *SUTER Glenn 513-936-8763 £) 0	10280 ●KRAMER Timothy R 513-733-1952 ♦ ± LAWSON MARDON 513-733-1851 0 FLEXIBLE	GRYNSZTEJN M 513-891-3221 1 10752 •BANNEN ELge 513-984-9026 4 10753 TENHUNDFELD M R 513-984-3402 0	9517 •LIU Jell 513-565-9169 0 9522 •HEINEKAMP Geo A Jr 513-791-5461
33 KREMCHEK Dani 513-965-9899 +2 KREMCHEK Kathy 513-965-9899 +2 •WYANT Keni OO +2		3727 • WEISSER J G 513-794-1351 7 3728 • RICE Virginia OO 1 3733 • FOGG Don G 513-891-1075 (2) 4	19261 • BHETANABHOLTA 513-733-8055 5 Murithy 19267 • RANZ John H Jr 513-563-2040	10755 JOHNSONLISAK 513-984-5717 8 10755 •MUELLER Sally L 513-984-4067 6 •MUELLER Steven E 513-984-4067 6	9523
34 •WELLING P.L. 513-793-9319 WELLING P.L. Chid 513-793-0753 35 •PINALES Murkin S.Layer 513-793-1998	1713 • BRUNNEH A 513-677-2590 1 • BRUNNER Michael 513-697-8522 £ 1714 • CLODFELTER David 513-697-6623 +2	3734 SCHMBERG David M 513-884-110 0 3741 RABKIN Kalie 513-891-9111 SCHNECK Melvin 513-891-7825	•RANZ John H Jr 513-563-2070 10270 •BRAUN Way OO 9 10275 •HIRNIKELL F 513-563-8394 +2	10757 WOLF Harry 513-783-2871 10759 •HICKS HamidM 513-984-4631 10750 •GERBER R 513-981-5007	* 0 BUS 25 RES 1 NEW FALLSWOOD CT 45140
36	CLODFELTER Jenniter 513-697-6623 +2 1719 OHNSON Jim 513-697-8899 8 1720 OLIPKER Stephen OO 0	3742 • BRODY Alan 513-791-1272 7 • BRODY Maisila 513-791-1272 7 3747 • PIERCE Cyril M 513-791-2306	■HIRMINEL Tern 513-563-8394 +2 10280 ■ARILINGHAUS Jas H 513-733-9834 10281 ■CARACCI Dave 513-769-1033 1		LOVELAND OH
38 ●TAPPELEOWF 513-793-7861 © X FOURWINDS DR	PERCIVAL Suzeite 513-677-1304 1 1725 •WILSON Trick 513-774-9434 1 1728 •KENNY Paul W 513-683-2916	PIERCE Dywl M Child 513-791-2308 3748 • LUCAS Kimberly OO +2	10282 •SANNEMAN Bruce R 513-563-8159 0 10283 •GEISER Jay OO 9 10283 •UUTHER Robert OO 9		WEALTH CODE 9 0
40 ● KURESMAN Robt A 513-891-4638 6 ● KURESMAN Robt A 513-984-4832 41 ● LEIBY Dawl W 513-793-1476	1731 SUDER Amy 513-583-2036 SUDER David 513-683-2036 1732 MARKGRAF David J 513-683-2660	3756 ●REID Antonio OO 9 3761 ●MCCLURE Donald OO +2	10285 BOWEN Deborah 513-733-1635 8 •BOWEN F H Jr 513-733-1635 8		100 - 119 LOVELAND LOVELAND CSD
42	1738 •BROCKS Jim 513-677-5730 4 •BROCKS Jim 513-677-5293 1743 •BLANKEMEYER Mary J 513-683-2236	3762 •NDRRIS Michael 513-745-0884 6 **TITABIUM CONSLTG 512-793-6085 +2 GROUP INC 3787 •ARITZ Richard 513-984-2012 +2	10290 ◆OUNSAR Gary T 513-563-7256 ◆ ★ 1 BUS 21 RES 2 NEW	10772 • GIBB Brute J 513-791-2646 10774 • ELKUS Max OO +2 10775 • MCWHORTER Sandra OO 9	100 •BATCHELOR Jay 513-683-7285 5
◆ALSIP Karen 513-793-6584 5 544 ◆MAZE Søymour Dr 513-793-4494 546 ◆PAXSDN Allen 513-984-3270 (BLANKEMEYERTHOS A 513-683-2236 1744 WHEATLEY JLarry 513-677-9650 WHEATLEY Shella 513-677-9850	3778 • FREKE Albert J Jr 513-984-5705 6 3773 • MARTIN Walter F 3D 513-984-0884	FALLING WOODS DR 45241 CINCINNATI OH	10776 CUNDIFF Kennelh R 513-793-5957 10777 HAGEMAN Judih 513-745-9288 HAGEMAN Robi 513-745-9286	X WOODCREST DR 101
518 KOLLMAN Carta Chid 513-891-3505 ●KOLLMAN Carta M 513-891-4420 ISO ●JAUCH Edw 513-936-9332 €7 5	1750 • GAINES VICKIN 513-583-9845 • +2 X QUAILWOODS DR	MARTIN Waller F 3D Chid 513-984-8994 B 3776	WEALTH CODE 9 0	10779 • THOMAS Sudmp Z 513-936-8315 1 10781 • GRAMENZM P 513-793-2859 10782 • HEALEY Amy 513-794-9012 +2	106 •HEIDT John Rehard 513-677-8818 •HEIDT Sharon 513-677-8818 107 ARMBRUSTER E J 513-683-8451 3
52 ●HAUSER Brenda 513-984-9446 ●HAUSER Datel 513-984-9446 54 ●WHITE Peter 513-984-5694	FALLCREEK LN (98)	3784	7192 - 7258 UNION TWP	10783 *WOOD RJ 513-791-8978 WOOD RJ 513-984-2809 +2	
56 •BARRON Richard J 513-891-0597 * 0 BUS 30 RES 3 NEW	45140 LOVELAND ÓH	3793	LAKOTA LSD	10785 REINHARDT C A 513-891-1362 10785 KALBERER Roderick 513-885-9212 9 10787 HELMERS Jayana OO 9	113 •LDX Digne 513-583-0845 3 •LDX Louis 513-583-0845 118 •SEIPEL Richard A 513-677-2498 3
ITH (00) 45237 NCINNATI OH	11918 - 11961 SYMMES TWP LOVELAND CSD	FALLEN TREE WAY 45102	7192 •KING Donald OO +2 7195 •CLEMENT Lorella OO 5 HUSAIN M 513-779-7007	MARNELL Richard R Mrs 513-793-4363 3 10789	118 ●DOUGLAS RaymondF 513-577-5725 ★ 8 BUS 13 RES 0 NEW
05 XXXX 00	11909 PAGE Chas 513-683-3058 +2	AMELIA OH	7205 •THORNTON J 513-759-5341 +5 •THORNTON M 513-759-5341 +2 7215 •SHELTON Dennis OO 8	ACTALIDITATION 510 700 0701	FAR HILLS DR 45208 CINCINNATI OH
006 BOSTON Verna Lee 513-631-7046 (CLARK Jack 513-531-2393 +: 008 AXANBI Abel Ayobami 513-531-1285 (11918 • SHILLING Gary 513-677-2779 0	WEALTH CODE 8 0 3727 - 3750	7225	10797 •SCHOMAKER P 513-745-9215 10799 •LIPP L S 513-791-2955 0	WEALTH CODE 9 0
INGRAME 513-631-9595 SANGODELE Mana A 513-531-8021 +2	 SHILLING Karen 513-677-2779 D 	PIERCE TWP WEST CLERMONT LSD	7240 SCHUMAN Karl Michael 513-759-5420 (•WATSON Randolph OO 97245 •CONWAY Susan OO +2	10803 •HALL Donald H 513-791-9320 4 10805 •HENDRICKS Wm R 513-793-8567 3	7-22 CINCIBNATI
018 ROBINSON Domonique 519-731-9216 RUFFIN Lucdel 519-731-7472 +1 020 XXXX 00	1 11933 ●MEYER Mark 00 +2	3727 •HAASJean 513-752-6856 X IVY FARM WAY	7254 • BOWEN Ova 513-779-7037 7 7255 • WRIGHT Joseph OO 1	10807 •KUPER Jery P 513-792-9502 5 10809 •MITCHELL B 513-831-9714 10811 •EMANUEL Richard 513-984-4463 +2	CINCINNATI CSD HYDE PARK OH AREA
022 DANE Jennier 513-351-2287 +: 024 BRAY Louise M 513-351-4162 (024 MYRICK D.L 513-531-5429 (3729 • CLIFFORO Michael 513:752:6045 3731 • GRUBER Robt 513:752:0168 4 3732 • ESBERGER Robt 513:752:6758	7258	10813 USOR Fetrando L 513-793-7290 +2 10815	SOUTH IN A CIR FROM 1220 MICHIGAN AV
WHITE Robin 513-731-3782 +: 026 HARRIS Francis L 513-531-5177 +: SCOTT Mark A 513-841-9535 +:	TEACLE DEST DE (UZ)	3733 •MATSON Wm 513-752-8356 3734 •KOBYLSKI Siephen A 513-752-1572 3735 •WILLENBRINK Sieve 513-752-5849 4	FALLIS RD 45140	10817	X GREEN HILLS RD
028 XXXX OC 029 CLEMENTS Amber 513-531-5041 +: COACH Antwan 513-531-0796 +:	2 4177 SINGER Jesson E 513-943-0349 +2	3736 • KEMME Jas Raymond 513-752-7652 3737 • STEVENS Don 513-752-1458 3738 • MILLER Davold D 513-753-6529	LOVELAND OH	Sekhar 10819	7
DUNSON Toney 513-841-1786 +: LARKIN Larry 513-731-9529 +: 031 + NUNTINGTON 513-731-4981 +:	2 + 0 BUS 2 RES 2 NEW	3739 •LANG Patk R 513-752-5039 •LANG Patk R 513-752-8102 0 3740 •SLOUFFMAN Jay OO 8	WEALTH CODE 3 0 10324 - 10893	10821 *UNIVERSITY OF TAIL SONS	9 • JOHNSON Morse Mrs 513-871-0091 12 • WANG Ichin 513-321-2112 • WANG Venetra 513-321-2112
MEADOWS APTS SAFETY MITCHUM P 513:951-2622	FALLEN BRANCH 45241 CINCINNATI OH	3741 • KILCOYNE Stephen OO +2 3742 • HOFFMAN D 513-753-5568 • 1 3743 • CERMAK Gerard 513-753-5959	SYMMES TWP LOVELAND CSD	10827 ** ** ** ** ** ** ** ** ** ** ** ** **	14 •SYRUBBE John L 513:321-1990 +2 15 •REBHUN G 513:321-5428 18 DUADE Cyndy 513:871-0019 1
STRICKLAND Desco 2D 513-531-2715 +: 003 XXXX OO 0088 CARPENTER P.A 513-631-1451	WEALTH-CODE 9.0	3744	X RICH RD	10835	DUADE Rassell 513-871-9019 1 16% BUSEMEYER Wm A 513-321-0451 17 SPRONG Nathan 513-533-1684 0
POWELL Tommy 513-924-1251 +: WYNN Brandon 513-351-1659 +:	2 16 · 25 2 BLUE ASH	REED D C 513-753-5757 3747 • CARTON C 613-943-1405 8 3748 • RROWN las 513-753-6053	X RIVEROAKS DR 10450 *DALEIDEN Paul J 513-683-0595 10465 *LANNOM John T 513-683-0592	10839 DEMAREST Carolyn Sut. 513-793-5053 8 10844 DEULIVAN DE 513-793-1178 0 10843 GUD How OD 9 HERTHEL Jacqueline 513-984-1606 +2	18 ◆FISCHER John W Iv 513-871-8611 3 ◆FISCHER John W 3D 513-871-9050 Lwyr
00 XXXX 00 042 JACKSDN Frank 513-351-3579 + 044 KIRKY 513-924-0592 + SANDERS Mailo 513-351-3659	2	3749	10486 • MILLITZER Grear \$13-683-3551 10494 • DYSON Dexide \$13-683-0349	10847 *** *** *** *** *** *** *** *** *** *	18 •STRUBBE Km 513-321-7814 6 •STRUBBE With B 513-871-5378 4 20 •LEBLOND Chas JJr 613-321-8274 4
SIMS Tracy 513-731-6909 + 046 CURRY Lushana 513-531-4370 +		X TWIGGS LN	DYSON Richard 513-663-0349 10554 PICCIANO Nicholas D 513-660-2547 10570 SCH-ULTZ Judith 513-660-8049	10853 *BROWN Richard 513-991-3846 10855 *GRUBER Daniel OO 9 10857 *BRACKER C A \$13-793-2841 9	22 •SCHNEIDER Kathy 513-321-5437 0 •SCHNEIDER Phit 513-321-5437 0 * 0 BUS 19 RES 1 NEW
D48 MARSHALL Brand 613-351-3470 + REYNOLDS Angeta 513-531-1122 +	2 17 •FELLA Nancy V 513-985-9123 0	FALLER RD 45039	SCHULTZ Stephen A Jr. 513-663-6049 10580	MILERIUS 513-793-2841 0 10859 *BIELLER A 513-794-0773 +2 10881 *CORNIST Sandra CO 9	117111221 27 (02) 1010
050 WILSON Carmeta 513-351-8402 051 XXXX DO DO 053 O'Neal Soutt 513-631-2403 + 155 I FON Strute 513-924-0757 +	19 • KORCHMAR Bennett 513-891-3830 • KORCHMAR Marsha 513-891-3830	MAINEVILLE OH	10990	10863 *BLANKENSHIP Fred 513-791-9010 10864 *NEHAUS Thomas CO 1 10865 *BUMSTEAD Lifa M 513-793-9445 0	MOUNT ORAB OH
DS6 WILLIAMS T.S 513-731-7905 DS7 SHACK Mark A 513-924-0684 +	●BLATT Sol J 513-984-5656 9	8973 - 8135 HAMP TON TUP	19602	10867 PROANE N 513-884-1392 0 10888 PFDWLSDon E 513-984-1513 +2 10889 PHXLTD B 513-794-1771 9	★ 0 BUS 1 RES 1 NEW
058 HDDGES Lasonya R 513-731-0646 JETT Brandon 513-351-2929 + SCRUGGS Win L 513-351-2049 BED HEADTERON Seed D 513-351-0618 +	23 •LOWENSTÉIN Raigh J \$13-793-3460 5 24 ROHRER Jas W 513-745-0746 •	LITTLE MAMILSO 8252 - 8252 HAMILTON TWP	X BETTYRAY DR 10650 •MYERS Raymond L 513-683-2949 10951 •WINANS Andrew 513-677-1557	10870 *STEWART This H 513-794-1422@ 1 10871 *XAUFMANJU6 CO 5 4 10873 *DECUBELLIS Lisa 513-984-3920 +5	FARLOOK LN 45140 LOVELAND OH
SHERMAN Diane 513-731-3824 360 PITTS Laskonda 513-731-5282	25 •WAYNE Myron 513-793-7760 8 •WAYNE Susan 513-793-7760 8 • 0 BUS 15 RES 0 NEW	KINGSLSD	●WINANS Andrew 513-677-9210 10853 ●LOWRY Kristine OO	7 10875 KERCHERVALSHDRTM 513-784-0359 (WEALTH CODE 8 0
081 BUCHANON O 513-731-3370 062 ECHOLS Cheryl T 513-351-5296 PAYNEL 513-351-0538	FALLEN OAK CT 45140	X FOSTERS-MNVLL RD W	10555	7 10877 *LEKKEN Harry E Sr 513-891-5101 10879 *DENNEDY Kevin P 513-791-1047 10881 *SEGAL Christins 513-793-2868	6227 - 6235 MIAMI TWP MILEORD EVSD
064 DIALLO Mamadou 513-841-1655 + 065 DENNIS Belly 513-351-7768 068 XXXX OO	LOVELAND OH	8073	• GUASTAFERRO Wendy 513-683-4304 10668 • DYKES Paul X 513-683-6509 10678 • MORRIS Calvin 513-683-3754	10883 PAYNE Chas L 513-984-3229 10884 • BUTTRESS Chasine CO CZERWONKA Lee 513-745-0402	9
070 XXXX OO ★ 1 BUS 55 RES 26 NEW	WEALTH GODE 9.0 100 - 154	8135 •BUTLER James CO 9 8252 •SHUMAR Dave 513-583-8288 0 X PEAR TREE LN	10892	9 10885 •WOLF Martin 00 H 10886 •FREGERICK David J 513-783-7827 10887 •BARNES John 00	2 6227 •BRDWN Geo W Jr 513-831-6854 8228 •HOFFMAN Brid 513-831-0116 6 •HOFFMAN Debra 513-831-0116 6
ITH RD 45693 EST UNION OH	LOVELANO LOVELAND CSD	* 0 BUS 5 RES 0 NEW	* 0 BUS 29 RES 0 NEW	10889 • ARIANO Merin A 513-793-0357 10890 • MEISER Kent 513-881-4798	8 6235 •FEINK Hall OO - 9 8 # 0 BUS 5 RES 0 NEW
71 FANNIN Dan 937-544-9531	100 ●ANDERSON Sleven OO 1 101 ●GARBARINO John A 513-677-8532	FALLING BROOK 45241 CINCINNATI OH	FALLS CHURCH RD 45150 MILFORD OH	10891 •SMITHS 513-891-3091 10893 •FASLEY Edith OO + 10895 •JORDAN Gwen 513-794-1998	FARM ACRE DR 45237
FANRIN Kathy 937-544-8531 184 CHANEY Claudo 957-544-3618 564 SHUPERT Gladden L 937-544-3850	106 ORR Robit 518-677-0484 1 107 OSCHULTHEIS College 513-583-5169 +6 OSCHULTHEIS Ronald 513-583-5169 +6	WEALTH CODE 9 0	WEALTH CODE 9 0	10895 •WONG A 513-791-1859 10897 •SABATINI Thomas OO + SPIESS Philip D 513-791-3136	
* 0 BUS 4 RES 0 NEW LCON CIR 45102	112 ◆BISIGEdw 513-883-5455 118 ◆ORAEGER Jerry 513-877-3730 1 124 ●XERH Denice 513-677-6051 ◆	6 - 15 BLUE ASH SYCAMORE COMMUNITY CSD	1091 - 1096 MIAMO TWP	16699 • CAIN Gayle OD # 2 BUS 109 RES 18 NEW	9 WEALTH CODE 9.0 6802 - 6890
MELIA OH		X CARPENTERS RUN	MILFORD EVSD	FALLSON CT 45242	AMBERLEY CINCINNATI CSD
WEALTH CODE 5 0	●SCHWARTZHOFF Steve 513-697-9384 ② 1 130 ●FEITZJohn M 513-677-9729	DR 6 •SAMUELSTom 513-791-9229 1	1091	6 CINCINNATI OH 6 WEALTH-CODE 9.0	8802 •STEIMBERG Barbara OO 8 8805 •KAPLAN Eugene OO 8
51 - 55 AMELIA VILLAGE WEST CLERIMONT LSD	136 • ADDUCI Wm 513-583-9174 137 • GOLDENBERG Peter 513-677-9867	7 ●PRATHER Robi Jr 513-745-9984 ⊕ 0 8 ●FRANK JEROME LWYR 513-985-0105 0 9 ●STOTTS Jane CO 9	 HRYCYK Leah 513-248-8617 HRYCYK Shelley 513-248-8517 	0 9474 - 9530 0 8474 - 9530	E615 ●FREI William 00 +2 E622 ●KAO Yuan 00 8 E625 ●FFI DMAN Seminal 00 8
X HUNTSMAN TRCE	142 •SWARD Richard 513-697-6219 143 •BRUM Jose M 513-583-0127 X RAVINEWOOD TER	10 ■ OSSEGE Deborah 513-794-9002 ⊕ +2 ■ OSSEGE Mark 513-794-9002 ⊕ +2 11 ■ CHRISTENSEN Crison H 513-791-3354	1003 BALCHINE 513-831-4432 -	22 SYCAMORE COMMUNITY CSD 7 BLUE ASH OH AREA	6840
51 •KUHIN Wim G 513-753-4745 52 •EURWELL Donald Jas 513-947-0068 + 53 •MEEK Anthony CO	148 • JACKSON Wesley C 513-677-8037 2 149 GIBSON Jes E 513-677-8878 9 GIBSON Stacey A 513-677-8878	12 GALLANT Marilyn 513-791-7520 • GALLANT Malvin 513-791-7520 13 • ELDER G L 513-793-3026 +2	1994	8 7	6945
	3	14 • DEUTCH Leonard 513-984-5522 9 15 • BLAKE Jean G 513-984-5589 9	●VANPRAAG Louise 513-248-9349 1096 ●COLEGROVE Marina CO ★ 0 8US 12 RES 1 NEW	7 X LANSFORD DH 8 9474 •LEWIS Michael J 513-791-9004 9475 •SCARR Carol 513-891-7076	5 5665 •LUSTIG Jacob OO 9 6673 •VANLANDINGHA Becky OO +2

TP Adjoining

<u>Source</u>

Haines & Company

LANGDON FARM RD 2002

	CINCINNATI E	THE HAI	NES (CR	S DIRECTO	RY 2002	LANSFORD DR
ANDSDOWNE AV 45236	LANG DR 45102	LANGDON FARM RD BA Baba	45237 CONT 513-531-3631 +6	5 @	45237 CONT LANGLEY AV 45217	LANSDOWNE AV 45236 CONT •TAYLOR Paintile 513-936-9409 1
CINCINNATI OH SEE LANSDOWNE AV	AMELIA OH	BRADLEY Dawd CLAY Kimberly 5 JOHNSON Varrieda	513-531-3426 +2 513-351-1359 +2 513-351-6264 1	2352 ●POPE ON OD	S31-8089 +2 CINCINNATI OH	3808 *LAEHR Earl M 513-791-8409 3809 *JOHNSON Calvin 513-891-4751 3812 *MCCREARY L 513-791-2165
ANDS END CT 45039	WEALTH CODE 8 0 1097 - 1119	7 MORGAN M G 1816	513-351-1570 C	X GRACELAND 2360 *HOWARD Sleven OO 2363 * EVERS GREENHSE 513-3	+2 351-9366 6 4210-4249	3813 •WELBORNE Ches 513-891-5858 • •WELBORNE Neal 513-891-6858 •
MAINEVILLE OH	PIERCE TWP WEST CLERMONT LSD	TIDWELL Christine 1819 XXXX 1820 BA Mamadou	513-531-6882 OO 513-351-1144 1		331-0175 ST BERNARD 351-6229 +2 ST BERNARD-ELMWD PLC CSD	3817 • ZIEBOLD Clark OO つ 1 3820 • HOEFFER Mana J 513-793-4156
WEALTH CODE 8 0 5795 - 6808	1097	DIALLO Samba GUEYE Ndeye A	513-841-9983 +2 513-351-9591 +2	WHITE Sylvester 513-7 2372 •WHITE Many OO	731-7390 7 SAINT BERNARD OH AREA 9 N FROM MITCHELL AV	3821
HAMILTON TWP LITTLE MIAMILSO	X MERWIN TEN MILE RD	WARNER Helana 1922 FANE Mamadou REYNOLOS Sonja	513-351-6883 0 513-841-2212 +2 513-351-1672 +2	2376 •THOMAS Charles 00 2380 •BANTA Marron 00 X HAMMEL AV	X MITCHELL AV E	*MY 3 SONS STUMP 513-791-8914 0 REMOVAL 3828 • RICHTER Many 513-791-8843 3
6795 •GARY Melissa 513-697-7377 0	1103	1836 GORDON Paulette ROBINSON Doobse 1838 BLANKUMSEE Jack 8	513-731-1226 0 513-531-0617 +2 513-351-1634 1	2402	9 4210 LEGERE Richard 313-641-3475 531-4655 METZGER Nation 513-242-1245 + 531-4620 1 • WOLL Thomas OO	8 3829 *HOEFFER Ed 513-791-4414 2 *HOEFFER Paula 513-791-4414
•GARY Perry 513-897-7377 0 8796 •LAINEL 513-583-9354 +2 6800 •SCHRANK Dand 00 1	1107 •MARSHALL Pat 513-753-5950 5 1108 •BOAZ Brent 513-752-7801 1111 •CONNELL Robt C 513-753-5242 7	CHILES Catherine LLOYD R R 1840 BROWN J	513-396-6978 9 513-731-7406 +2 513-631-4318 3	Jacquelyne GRANT Georgia 513-5	4212	7 ZENNI Christopher 513-792-9850 +2 2 3833 • PERKINS William OO 1
6801	1112 • SCULL Dorothy OO 8 1115 • ADAMS Fredoria OO 8 1118 • GRAU Jas A 513-752-8338	NIXCN Devore M 1844 XXXX 1846 XXXX	513-731-0445 +2 CO CO	2410		2 3836 • DEVINE Jas 513-984-0906 3837 • BROWN Sarah Dean 513-936-8375 1 1 3840 • WHEELER Patrica OO 9
6807 •LOWERY Kiriberley 513-683-5549 0 •LOWERY Richard 513-683-5549 0 6808 •VANOSDELLJ 513-697-1971 8	1119 •NEEDELS Claude A 513-752-1725 X OHIO PIKE W	1849 XXXX 1849 ARRINGTON Richard DAVIS B.J.	00 513-531-0176 +2 513-531-8861 7	2434 XXXX 00 2445 XXXX 00	SHEEDY July 513-641-1704 4225 DWYYER Park W 513-242-5236 4228 WILKENS Kris A 513-242-4712	1 3841 •MCKERNAND 513-936-9246 0 3843 •HINES S.L. 513-793-3867 2844 •GLASGOW Even 513-791-7144
6814 CAWOCD Jeffrey 513-677-5853 8 # 0 BUS 19 RES 1 NEW	* 0 BUS 12 RES 0 NEW LANG RD 45244	MOORETanica X GRAFTON	513-924-1243 +2 V AV	2450 *ZION BENEVOLENT 513-6 BAPTIST CHURCH 2495 XXXX 00	31-8885 4232	3845 • REYNOLDS P 513-791-7636 7 3848 * A 1 TREE SERV 513-891-0770 0
ANE AV 45214 INCINNATI OH	CINCINNATI OH	1850 GIBBS Lakesha 1851 THIAM Awa 1852 XXXX	513-351-7910 1 513-351-2596 5 OO	X RIDGEACRES		3 3850 * AL'S AUTO CNTR 513-984-2407 9 * RYDER TRUCK 513-791-6138 4
EAST FROM 2107	WEALTH CODE 9.0	1854 XXXX 1858 ADAMS E 1860 THURLKILL Emesine	00 513-351-4095 0 513-731-7271	ZIP CODE 4521	2 4238 •PHELPSJ 513-641-5069 UGHTMANJ 513-641-5069	RENTAL-ONE-WAYING X OHIO AV
SELIM AV ND LISTINGS	507 - 604 UNION TWP MILFORD EVSD	1866 CHANOLER Goodnes 1870 BROOKS T GENTRY Shanai	513-531-3967 +2 513-351-6463 +2	CINCINNATI O	4241 XXXX OO 513-641-0017	9 3901 SREWER Jack E 513-806-8355 1 • DUNAWAY Emile 512-793-7814 1 * DUNAWAY PLUMBING 513-793-7358 1
ANE RD 45693 JEST UNION OH	505 SWARTZJM 513-576-9538 0	MCCLOUD Raymonds SARR Abdoul	513-731-4089 +2 513-531-2702 +2 513-731-4195 +2		◆MOSLEY L 513-641-0017 4243 BUCHANAN Bright 513-242-6995 +: BUCHANAN Melissa 513-242-6995 +:	7 INC 2 3902 •CAMBRE Brian QO 5 2 SNOW Michael L 513-984-9040 8
167 GANIM Nick 937-549-1996	507 HOWE Robi 513-985-9392 +2 HOWE Toni 513-965-9392 +2	1872 ANDERSON B HOWZE M 1874 BYRD Enga	513-531-9188 1 513-731-9503 +2 513-351-5496 7	2500 •SMITH Levis OO 2503 •BUTLER R P 513-3 2507 •BRADY J 513-5	1 •WURSTER Brian OO 51-1966 8 4244 SCHAPPACHER B 513-641-4365, 1 31-9886 5 4245 •EDWARDS Mark OO	1 3964 ◆DIPIETRANTONA 00 9 3905 COLLINS BA 513-891-7082 0
383 CALKINS Alvin 937-549-3544 453 THOMAS Russ 937-549-4419 500 MICADAMS Jim 937-549-2952	X BRIARWOOD LN 511 • ADAMSON Todd 00 0 515 • MANNITTI Louis Jr 513-831-1597	LARKINS Leonna MASBY S 1878 XXXX	513-631-2375 +2 513-731-8464 1 OO	●BRADY Jason L 513-5 2511 ●HAGAN Steve 513-9	31-1816 8 4248 •GIBSON Jack OO : 24-0067 +-2 NARBOUR Linda Lee 513-641-3805	9 3907 ◆BUSH Nathaniel 00 +2 VARNER Amy K 513-831-0219 +2
★ 0 BUS 4 RES 0 NEW	519 EADS Pauls A 513-248-9226 4 • GLUTZ Chris 513-248-9228 4 523 • SHANNON Chas Wm 513-831-7103	1882 CROSBY Joann GARY Rosemary 1884 BROOKS Baronica	513-731-5153 1 513-631-1399 0 513-531-3903 +2	2519 ◆CLARK G 513-3	51-6853 1 WILSON Tim 513-242-8598 31-3894 6 4249 •CUMMINS Dani 513-641-5437	2 3909 ◆HARTMAN Jason 513-891-2755 +2 1 KELLY C R 513-891-1441 ◆ +2 5 3926 ◆CHADWELL J M 513-791-7793
ANETTE DR 45230 INCINNATI OH	531 •LOWE Righ OO 8 537 •OELONG Robt 513-576-9270 5	SOUTHERS Wm WDOOS in	513-531-3852 +2 513-731-4116 +2	●MARRONE John J 513-6	\$31-5917	3930 •CONRADYS 513-791-2290 +2 3933 XXXX OC
WEALTH CODE 6.6	541 •YATES Ronald V 513-831-9075 550 •DAY Lincoln OO 9 551 •LUGINBUHL Stuart 513-831-5997 0	1886 GAINES Dominick JENKINS D 1888 CULBERSON Ricky	513-351-3252 +2 513-731-5356 1 513-351-8032 1	2535 TUCKER Fred D 513-7 TUCKER Fredk D 613-7	31-2198 0 * 0 BUS 35 RES 6 NEW 31-3334	3934 • SCHOTT Ferguson Army 513-984-8469 0 X MAY 4003 • FOLICHI Adelo CO 9
1003 - 1149 ANDERSON TWP	554 •FREEMAN Ruthann C 513-248-0817 •FREEMAN Sidney W 513-248-0817 555 •COLLINS Josy CO 8	1890 MATTHEWS Daranes 1892 XXXX 1894 STOTS L	513-531-4544 1 OO 513-396-7051 8	2539 *TUCKER Frederick 00 2543 *ALLEN KD 513-3 X FERNVIEW AV	LANG OVER THE RHINE 45210 CINCINNATI OH	RHODES Brends 513-984-2989 +2 4004 •HOFFMAN Paul F 513-792-0611 7
FOREST HILLS LSD MOUNT WASHINGTON OH	558	1897 ROBINSON O 1899 XXXX 1901 WILSON A	513-731-5466 0 00 513-351-0262 0	2603 HATCHETT M G 513-3	51-1505 1 1705 MACEZondia 513-784-0421 40	4006 •MEAD Larry OO 1 4007 •VONHAGEL Robi D 513-793-5023
AREA	563 •WALERIUS Jas E 513-831-0352 567 •HATFIELD Joans OO 9	1903 FRANK Thos E THOMPSON Regers Elder	513-731-5220 +2 513-531-6094		0 WESTBROOKS Esther 513-784-1181 +0 31-7118 0 1766 WRIGHT Maxine 513-684-8057 +0 51-3020 X MCMICKEN AV E	4009 • SEWELL Enc 613-793-5455 +2 4010 • ERNST Jeff 513-985-9433 +2 HINNERS Shan 513-985-9433 +2
NORTH FROM 1 BLK SOUTH OF 6606 HITCHING POST LIN	571 •KYLEJ 513-831-8237 0 572 •PENNINGTON Chas W 513-831-1842	1910 LANGFORD Debra 1911 EOWARDS Rebecca	513-351-2915 +2 513-731-8427	2619 *JANG Ho 2D 513-7. 2627 *MABRY Stanton L 513-7.	31-8861 X WALNUT 31-5887 1713 XXXX 00	4011 *BLANKENSHIP David 513-793-5011 * 5 4012 *REESE Tom P 513-984-0626 0
1003 •HEEKIN Anthony 513-232-1928 0 1004 •SUNNER Paul 513-231-4865 ©	575 ●HELMS Anne Marie 513-576-6382 ⊕ 6 ●HELMS Bradley 513-576-6382 ⊕ 6 576 ●SCHMIDTGELSI Crarg OO +2	1912 XXXX 1913 BLYTHE Patricia WELLS Rayshaundra	00 513-531-5249 +2 513-841-9632 +2	2533 ◆JOHNSON Scott K 513-7:	31-3388 0 X HUSTALY 31-4809 8 X CLIFTONAVE	4013
1009 •NELSON Richard H 513-231-7111 1010 •O'Toole Jas J 513-231-3310 8	SCHMIDTGESLING Crarg 513-965-4858 +2 580 •STEIN A 513-831-8595 583 •BENDER Mark DO 8	1916 CORDNER T COTTO Dana IVORY Bertha	513-351-1738 0 513-351-3010 +2 513-351-8226 3	●BATTLE Lynwood L Jr 513-6 2855 ●RUSSELLS E 513-6	31-6738 1805 NEWSUME Frank 533-621-6745 31-6907 7 PINKSTON Regnald 513-684-9532	4015 •BOSSE Gary 513-794-0870 8 4016 •PADGETT K 513-984-1639 8 •PADGETT P 513-984-1639 8
OTOOLE Berly DO 8 X HITCHINGPOST LN 1016 *GRAVES George OO 1	584 •GALLOWAY David 00 9 X CONCORD GLEN	KINDER Wm 1917 CREW Shelia SIMS Office	513-531-6970 513-351-7378 1 513-531-2511 7	●RUSSELL Sherman H 513-6 2863 ●DICK Lonne CO	31-2136 5 * 0 BUS 6 RES 3 NEW	4017 •MUELLERIB 513-792-9019 5 4020 •HALLBerty OO 9
1016 •GRAVES George OO 1 1020 •CONNERS Chas W 513-231-1886 9 1027 •DOMINGUEZ Paolo 513-232-5298 9	DR 588 •WILLIAMS Earl 513-831-5056 589 •CASON Leroy 513-831-6224	1918 NJIE Manadou 1919 ALLEN I JOHNSON Tiffany	513-631-1307 0 513-731-3324 +2 513-531-8934 +2	◆BOLUNO Wm 513-7:	31-4658 8 LANSDOWNE AV 45236 31-4558 8 CINCINNATI OH	4025 •EVANS F 513-791-6497 4031 YOUNG Dennis 513-891-2523 8 4038 •KINDERMAN Herbert L 513-891-1827
■ DOMINGUEZ Traci A 513-232-5298 9 1028 ■ GREENE Ray OO 9 1034 ■ OLSON Dennis 513-232-6698	592 ●VONROHR Malcolm 513-965-0420 0 VONROHR Sarah 513-965-0420 0	1920 DIAKHATE Mory THOMAS Tammy	513-731-0542 4 513-631-2516 +2	2803	0 51-0143 1 WEALTH CODE 5 6	4840 •BROOKBANK Tros J 513-793-9382 4841 CHILDERS L 513-794-9559 8 •CHILDERS M OO 9
1035 • FORBES Fredenc 00 1 1040 • HEISS Edw L 513-231-5978 •	590 • TEKE Larry E 513-831-5305 596 • O'Oell 8 M 513-831-5595 8 597 • MARSH V 513-248-2142	TIJCKER Kenney 1922 ANNE Soury ROBINSON Jeroma	513-631-5449 513-531-2657 +2 513-631-1781 7	2807 •MARTIN Saundra 00 2811 •HOFF John S 513-6 X FAIRWAY DR	+2 31-5932 ⊚ 35/4 - 3697 AMBERLEY	4042
1041 •GLISSON J 513-232-5129 4 •GLISSON M 513-232-5129 4 1046 •WALSH Margaret DO 1	600 • SMITH Esther 513-831-2882 0 • SMITH John R 513-831-2882 0 604 • NAYLOR Troy J 513-831-2715	1924 XXXX 1926 XXXX 1931 *HUNTINGTON	00 00 513-731-7700 9	2819 • FOSTER William OO 2821 • OWENS John 513-5:	9 CINCINNATI CSD 3700 - 4150 31-8489 1 DEER PARK	4043 HART Charle C 513-793-1152 HART Marie 513-793-1152
1047 ●MCDANIEL Deborah OO 9 1050 ●VONLUEHRTE Mike 513-232-0179 1053 ●GIBBONS Jos C 513-251-4715 Ø	X BEECHWOOD RD	MEADOWS APTSHING * HUNTINGTON MEADOWS	513-531-6886 9	2831 •DANIEL Jeffrey DQ 2835 •JDNES Wm A 513-31	51-7650 DEER PARK COMMUNITY CSD 8 51-3321 AMBERLEY VILLAGE OH	•WAGNER Mary OO 9 4044 •PERRY K 513-791-8202 +2 4045 •SCHEARING Chad 513-745-0246 !
1054	LANG RD 45121	APTSRENTAL ★ P M ONE LTD-AMO ★ T E A C H	513-731-0228 +2 513-731-0333 +2	2847 HEYDT MJ 513-3	96-7876 +2 AREA 51-8722 5 51-8722 E FROM SAGAMORE DR	SCHEARING Elizabeth 513-745-0246 1 4047
1056 •MANGAT Bri 513-291-8140 1059 •KRAEMEH Noel C 513-232-2390 1084 •KELLEY David 513-232-1604	GEORGETOWN OH	1935 FRANKLIN Oddessa MARCUS Barry S MODRE Robin	513-351-8036 0 513-351-2914 513-531-9539 1	2853 •LITTLE Pameia OO 2859 •SIPPEL Richard L 513-5:	31-0120 3804 ●KOMERDFSKYD C 513-745-0339	4052
1085 •SCHMITT William 00 9 1071 •BEACH Thos 513-231-0015 1072 •ROWER Mark S 513-624-7441 7	WEALTH CODE 3.0 2190 - 2190	WILLIAMS Odessa 1936 SMITH BJ	513-351-8036 0 513-351-3032 6	2875 BOYD Steve K 513-8- DYSON D A 513-8-	3607 PIENING J Robi 513-891-2854 41-9399 L 3514 PHADLEY Clayton 513-791-9378 6 41-9581 +2 3817 PHENING John L 513-791-9378 6	4057 ●DALTON Raiph GO © 9 4069 ●YOUNG Bernard W 513-793-1027
1076	2309 - 2391 LEWIS TWP GEORGETOWN EVSD	X RHODE IS 1960 WELLS Jacqueline 1961 XXXX	5LAND AV 513-731-0286 +2	X MONTGOMEF * 19 BUS 105 RES 5	X SAGAMORE DR 53 NEW 3629 ●REPASYMB 513-791-4196 ⊕	4081
1084 • ADKINS Howard DO 9 SULLIVAND Ouglas 513-232-8606 3 X WINDYHILLS RD	2302 - 2302 LEWIS TWP RIPLEY UN LWS HNTNGTN LSD	X SEYMOUR	R AV	LANGHORST CT 452	3867 *MASSEL, BLUDB 313-791-3344	X PLAINFIELD RD 4116 *GIFFORD Estel 513-891-5241
1108 • SHELTON Cindy 513-232-0942 • SHELTON Todd 513-232-0942	2190 •LANG Richard DO 9	2020 * HUFFMAN ARTHUR * J&J CYCLES • MCINTOSH Thomas	513-531-5122 0 513-351-5959 +2 OO 0	CINCINNATI OH	3677 ### ### #########################	•GIFFORD Pat 513-891-5241 4117 •KAMP Jos 513-791-4482 g 4119 •PRIVETT Mary Ann 513-791-1724
1109 *EASTRN 513-231-4339 3 TRNSP&LGSTCS *EDWARDS Bob 513-231-1536 © 9	SHIPMAN Pailty 937-378-5209 8 2002 •SEIDEL Russell OO 9 2009 •GLOVER Greg 937-378-2350 7	* RUSH AUTO SALES 2150 * ALTAIR CONST * DETZEL CONST	513-351-2680 +2 513-531-8585 3 513-631-3190 +2	WEALTH CODE 9 0 3644 - 3774	3890 •MCDANIEL Harry 513-791-2303 3897 •FISHER 0 M 513-891-8430 X GWENWYN DR	4120 •MATSUNO Nobunako OO +2 7 4122 •BECKSTEDT John 513-745-0619 •BECKSTEDT Karen 513-745-0619
●EDWARDS Joanne 513-231-1536 9 1118 ●DONOVAN David L 513-231-3463 1117 ●BATCHELOR Robi 513-231-0969	*GLOVER LANDSCAPE 937-378-4526 7 2391 •BELL Sieve 837-378-6800	* FENTON RIGGING CO * THE FENTON RIGGING CO	513-731-9759 +2 513-631-5500 +2	SYCAMORE TWP DEER PARK COMMUNITY CSD	3700 • ARMOR Ronald 513-791-9429 3701 • LYONS Rosina CO	4123 KRAMER J A 513-984-5234 9 4125 XXXX OO 4126 • SCHMIEDER Kirk 513-791-7411 1
1120 • JURICH Wayne M 513-232-3324 3 1121 • BROWN Ches Arthur 513-232-2572	2439 DUNN R 937-378-9129 1 * 1 BUS 6 RES 6 NEW	X WIEHERD) _∞ ,	ROSSMOYNE OH AREA E FROM GWILADA DR	MILLER J 513-745-0281 3702 ●MEYER R M 513-984-2057 3703 ●OEMBRINK Edw C 513-891-6918	4129 • WIETHE Andrew C 513-791-9056 4130 • HUTZEL Matthew CO +2
1124 •STEPP Bryan OO +2 1125 •MEHRING David 513-232-8835 0 1128 •SIMON A J 513-232-7751	LANGDON FARM RD 45237 CINCINNATI OH	2200 •SCHUSTER Virgina *TAKE 2 RESALEACONSIGNME	513-731-8505 +2		3764 • BENDER Jon H 513-891-0285 3768 • ENGLAND Jas A 513-791-3088 3769 • KISSINGER Ronald 513-791-1744	4133
1129 •ROLFES Mark 513-232-5179 1132 •HUMMEL Helen 513-524-9264 +2 1133 •CLUXTON Robert OO 1	WEALTH CODE 1.9	NT SHOP 2204 +WASHING WELL THE 2205 +A&A	513-731-5400 4 513-396-6212 3	 ANDERSON Floridal 513-8 3647 CECIL W 513-7 	91-8636 9 KISSINGER Ronald 513-791-6429 91-8636 9 3712 •TOLES Gene 513-793-5603 91-6711 5 3713 •TUCHFARDER Roper July 513-891-1418	DR
MICK Kim 513-233-0116 1 1136 • HERZNER Cheryl OD 9	1931 • 2020 2200 • 2222	MILLWRIGHTARIGGING SERVICE 2210 • SCHUSTER Vugina	00 9	3648 • OEMAS Peter 513-8: 3649 • SMITH Ragon 513-8:	91:3019 3716 •STREET BOOM OO 91:0005 B 3717 •CAN Tromas OO 92:9589 6 3720 •SMTH Jelliey OO	9
1137	2226 - 2875 CINGNINATI CINGNINATI CSD	2212 •SCHUSTER Virginia *SCHUSTERS INN 2214 •SCHUSTER Virginia	OO 9 513-631-1331 OO 9	■ROTH Derothy 513-76 3659 ●HAUCK John 00	92-9589 5 3721 •WILEY Gregory OO + +2 3724 •JAMESON John C 513-791-0180	2 4142 •KRIPP Jas 513-791-9114 4143 •BILLUPS Michael 513-793-4749 +2
1144 •WALDECK Jule 513-232-6655 +2 •WALDECK Roger 513-232-6655 +2 1145 •STEEVER Bart 513-231-4626	2150 - 2150 2224 - 2224	2217 * CINTECH IND COATNG: 2218 • AUGUTEX Katherine	S 513-631-4270 OO 9	3679 • WALL Jas 513-7: X GWILADA DR 3709 • MORRIS Drew 00	a) a/26 VSINEEI WIRGHT GO	2 4145 4 NEDROW Mundord 513-791-5275 9 4146 4 NLAYMAN Markin DO 1
1148 ●BAIRD Sally DO +2 CRABTREE John 8 513-232-0609 +2	GOLF MANOR CINCINNATI CSD	2219 •MULLER billian 2222 •SCHUSTER Vuginia 2224 •AULO Antennie	00 9 00 9	3720 ● REED James CO 3721 ANGONA Dominio 513-9	9 3729 •SHELTON Oeborah OO + 1 3732 •MOORE Howard P 513-891-3870 94-5262+9 9 3733 •GREENE F 513-791-2120	2 NARSHALL D 513-794-1295 +2 4147 •WDZIECZNY Wile 513-793-8604 4148 •KLAYMAN Markin 513-791-6814 © 1
1149 ●KRAMER Scoll DO +2 MURRAY Kevin 513-624-7182 7 ★ 1 BUS 57 RES 8 NEW	PLEASANT FIOGE OH AREA EAST FROM 8900	2225 JONES Jennifer • SCHUSTER Virginia X FARMDAL	513-351-7729 3 00 9 .E RD		84-5262/9 9 3735 •CALDWELL S A 513-791-8138 93-4632 3737 •TORE M 513-791-8854 • 8 3740 •THURSTON Berrico 513-891-0894	4150 BACHMAN David OO 1 BACHMANN Crarg 513-745-9890 +2
ANEY RD (99) 45697	READING RD	2234 ◆BAHR Henry 2235 ★GOODRICH B F	513-731-0107 513-841-4000 0	3743	91-3318	* 7 BUS 159 RES 24 NEW LANSFORD DR 45242
INCHESTER OH	X NEWFIELD AV	2238 •JENNINGS Robi L 2242 •CAMP Lee 2246 •PETERSON Brenda	513-531-1029 513-731-8572 00-9 9	3755 ■VILLALOBOS R E 513-7. 3764 ●COX Frank 513-9.	93-6395 3 3744 •GLARDON B.J 513-984-0037 36-0154 +2 3745 •HARDIN Robil 513-791-7261	CINCINNATI OH
0924 THURNER William 937-446-3731 9	1894 HARRIS J L Rev 513-731-3923 0 KENNEDY Dorolly M 513-351-5024 3 1806 MILLS Wm 2D 513-531-3330 7	X ELBROOK 2316 •LAMB Roy	AV 00 8 513-731-5405 6	●COX Phyllis 513-9 3765 ■SMITH David E 513-7	38-0164 +2 91-6355♦ X OUARTER MAINE	6 WEALTH CODE 9 0
X UNITD STTS HGHWY 62	1908 CRUSOE Tarah A 513-531-6637 +2 HOLLIS Helen 513-624-0717 +2 LEE Arron 513-531-0838 0	X MAYFLOV 2344 •HAMPTON Charlene		3773 PRUSHING Richard A 513-7 3774 PCOMBS Roger 513-7	91-6355 ♦ AV 93-2099 4 3891 ●CONOVER David 513-792-0637 9 91-6335 4 3894 ●CONROY John CO ⊕	9326 - 9894 BLUE ASH
* 0 BUS 2 RES 0 NEW	1816 APARTMENTS	2345 XXXX	00	+ 0 BUS 25 RES	3 NEW 3895 TAYLOR David 513-936-9409	SYCAMORE COMMUNITY CSD

SEYMOUR AVE 1995

Seward Ave to W Seymour Ave

952

-	d Are Conscious To						
	rd Ave (CINCINNATI) (cont'd)	-	d Rd (FAIRFIELD) (cont'd)		our Ave (CINCINNATI) (cont'd)		our Ave (CINCINNATI) (cont'd)
Addres 8115	Wellborn Lovey -3276 C086 522-3477	Address 9341	Zip+4CarrRt Phone DANCE ACAD THE5409 C088 874-8335	Addres 1858	a Zip+4CarrRtPhone 9LOCKBUSTER	Addrei 2095	Zip+4CarrftPhone COOPER & CO INC4746 C028 631-6066
6115	Wiesner Rudolph3276 C086 522-5172	9341	TRI-COUNTY		VIDEO4002 C028 351-5454	2095	COOPER PRODUCTS -4746 C028 631-6066
B115 B115	Williams S R3276 C086 522-4548 Winkler E M3276 C086 931-5434	9361	CREATE-A-BOOK5409 C086 670-0055 PREMIER CONST CO -5409 C088 674-2611	1860	WALGREEN DRUG STORES4002 C028 351-3641	2098 2174	Seymour Sunoco4756 C028 731-1507 SEYMOUR STORAGE
8115 8115	Witt R B3276 C086 931-5816 Wuellner B H3276 C086 521-6453	9450	MERCANTILE STORES	1861	BURGER KING		& HANDLG 4753 C028 731,8362
8125	Berry D3277 C086 521-6471 Bleill Marion S3277 C086 522-8935	9471	CO INC5412 C088 881-6000 Coyle R K5411 C088 874-3792	1864	RESTAURANTS4001 C028 731-5464 KROGER CO THE4002 C028 631-6320	2174	MFG INC4753 C028 631-0076
8125 8125	Honos C P -3277 C086 521-4103	9491 9651	ROSE LAMINATING5411 C088 860-2980	1864 1900	KROGER CO THE4002 C028 531-7884 ACTION TOWING4044 C028 631-2462	2174	TWYMAN TEMPLETON
8125 8125	Bolam J 3277 C086 931-3539 Bolin Ann 3277 C086 522-6861 Bostwick M 3277 C086 931-1152 Boyd Shirley A 3277 C086 729-2463 Brenner Cafl J &	9651	Hughes Jennifer5494 C091 870-0695 STUDIO PLUS5494 C091 860-5733	1900	ALITO ALADM	2250	CO INC
8125	Bostwick M3277 C086 931-1152	RESIDE		1900	SPECIALISTS4044 C028 631-2462 SWIFTON SHELL	2250	CLUB1100 C063 531-7825
8125 8125	Boyd Shirley A3277 C086 729-2463	Sewar	rd Rd (HAMILTON) 45011		SERV STA4044 C028 631-2462	2250	DJ'S GOLF1100 C063 531-7825
	Grace -3277 C086 931-6442 Broughton V -3277 C086 729-1705 Busker R V -3277 C086 931-7428 Cantrell Pearl -3277 C086 522-2377	7944	Miller John9715 R012 874-9622	1908	CINTI PUBLIC SCHOOLS (CREST	2250 2250	DJ'S GOLF
8125 8125	Broughton V	7950 8105	Miller Jas H9715 R012 874-5582 Jacquemin Leroy P9715 R012 874-5599		HILLS MIDDLE	2270	MARK'S AUTO BODY -1106 C063 731-4273
8125	Cantreli Pearl3277 C086 522-2377	8200	Davis Norbert A9715 R012 874-1411	1908	SCHOOL)4007 C028 458-2000 SCHOOLS-PUBLIC &	2280	#ART'S AUTO BODY & TOWG1106 C063 731-2203
8125 9125	Centner E3277 C086 522-9813 Church L W3277 C086 522-3117	8217 8238	Broermann Jos9715 R012 874-5567 Morris J9715 R012 874-9128		PAROCHIAL (CREST	2290	DICK'S AUTO &
8125 8125	Cismati T3277 C086 521-3527 Clarke Ida M3277 C086 522-8360	8246	Morris Wm L9715 R012 874-4159	1926	HILLS MIDDLE)4007 C028 458-2000 Sneed Diane4007 C028 841-1318	2350	RADIO SERV1106 C063 531-7581 KEENAN OIL CO1107 C063 631-2900
8125		8250 8301	Morris Harry A9715 R012 874-2799 Adkins Donald E &	1931 1934	ICE BOX4008 C028 351-8777 J	2350	THOMAS TRUCKG INC1107 C063 731-8411
8125 8125	Delrnonaco Jack3277 C086 521-6558 Oiscepoli Edna3277 C088 729-4985 Engelhard Elmer M3277 C086 521-3415		Carol9716 R012 860-1937	1935	Thomas Jos4007 C028 351-2649 Sow Mamadou4023 C028 351-9876	BESIDE	ENTS 117 BUSINESSES 66
8125	Engelhard Eimer M3277 C086 521-3415	8324 8491	RUFF GLENN J INC9716 R012 860-1999 VIBRA FINISH CO9716 R012 870-6300	1943 1943	Brooks K4022 C028 351-5431 Johnson F4022 C028 351-5687		mour Ave (CINCINNATI) 45216
8125 8125	Evans B	8550 8551	Hotiman Earl9716 B012 860-5708	1943	Palel Minesh4022 C028 731-9211	6	
8125	Forch Harold3277 C086 521-0532	8625	BOWLING PRECISION	1947 1947	Drew Margaret	110	Feldman Gerald2023 C049 821-8885 BUTSCHA A & E CO -2024 C049 761-1919
8125 8125	Frazer D 13277 C086 521-4593 Furkin F -3277 C086 931-6814	8655	MACHINING INC9716 R012 860-3469 DRESSER-RAND9716 R012 874-8388	1947			ENTS 1 BUSINESSES 1
8125	Furkin E	1	ENTS 11 BUSINESSES 4	1948 1949	Jones Elaine4024 C028 631-8637 Farmer R C4020 C028 841-9114	W Se	ymour Ave (CINCINNATI) 45216
8125 8125			II Rd (UNION) 41091	1949	Favors Gary4020 C028 351-9031	7	Conwell Jas A1863 C055 821-7877
8125	Hendel R G	10707	Beasley M9755 R001 384-2365	1951 1951	Favors Gary4020 C028 351-9031 Curtis Carolyn J4019 C028 631-7083 Huddleston Dwight4019 C028 631-3826	16	Conwell Jas A
8125 8125	Hyde Ethel3277 C086 729-4715 Johnson A3277 C086 521-3881	10726	Rankin A9782 R001 384-4914	1951 1956	Pittman M4019 C028 351-8220	20	THE1820 C055 821-4669
8125 8125	3277 C086 521-3881 Johnson L 3277 C086 522-6038 Keller Elmer 3277 C086 521-1946 Lawson P A 3277 C086 931-2876 Listerman A B 3277 C086 521-1978	10736	Fultz Riley S9782 R001 384-1746 Bishop Ray9755 R001 384-2513	1957	Whitehead C J4036 C028 531-7657 Stols L4008 C028 396-7051	20	Leigh John1820 C055 821-5137 Leigh John1820 C055 761-1223
8125	Lawson P A3277 C086 931-2876	10854	Arnold P S9782 R001 384-1889	1959 1959	Carr I -4018 C028 531-9765 I	20 108	Thomas Wm1820 C055 761-7972
8125 8125	Lisierman A R3277 C086 521-1978 Martin F3277 C086 521-7488	10865	Bishop M L9783 R001 384-3497 Ellis T L9761 R001 384-4717	1959	Lewis Marian4018 C028 631-8468 Mitchell Dorothy W4018 C028 351-5583	114	King J F1822 C055 921-4133 Johnson S G1822 C055 761-4178 ST CHARLES
8125	Marvin Maurice J3277 C086 729-1176	10958	Schildmeyer Dieter9/61 H001 384-4117	1960	Wilkins Marcus & Emma M4036 C028 531-5968	115	BORROMEO-CARTHAGE
8125 8125	Martin F	RESIDE		1964 1968	Emma M	119	1821 C055 821-2971
8125	Palmer E3277 C086 931-7954 Parson Clara B3277 C086 729-3019		er Dr (LOVELAND) 45140	1968	Parrish Osa4025 C028 351-0173 Reynolds E M4025 C028 531-4871	119	Mouch Paul G1821 C055 821-4661 Rumpke Bernard1821 C055 821-7608
8125 8125	Paster Willis3277 C086 522-9147	100 106	Rockwood Nathan8846 R016 583-8425 Hering Thos8846 R016 677-3413	1969 1969	Christian C M4017 C028 631-6896 Ray H L4017 C028 351-0684	123	Mouch Thos
8125 8125		106	Miller J C8846 R016 683-3161 Gest Barclay M8846 R016 683-6432	1969	Sherman Pearl4017 C028 841-0612	124 124	Mivar J1822 C055 948-8173
8125	RIDGEWOOD II	118	Gest Barclay M8846 R016 683-6432	1969	Tolbert Henry4017 C028 731-5859	127	Drake L1821 C055 948-8361 Hohil Wm F1821 C055 821-8376
8125 8125	Royse B V3277 C086 931-7593 Royse B V3277 C086 521-8008	124	Henry Geo R & Laural J8846 R016 683-7264	1969 1972	White V	127 129	Weber J E1821 C055 821-1544
8125	Saversan John -3277 COR6 521-7909	RESIDE	ENTS 5	1972 1973	Walker A E	133	Weber J E
8125 8125	Shearer R K3277 C086 522-0538 Sheppard H3277 C086 729-1271		our Ave (CINCINNATI)	1974		200	Knoop Lester
8125	Strunk C M		RADIO SHACK-A	1977	Morgan K4016 C028 396-6420 Maddox M P4036 C028 731-9712	208 211	Leigh Albert E
8125 8125	Tibbetts Stanley A3277 CD86 729-5059 Troth Julia3277 C086 931-6301		DIVISION OF TANDY	1981	Bonner Wm4015 C028 841-1043 1	211	Capetillo Felipe1860 C055 821-6916
8125		1530	DOMICILE REALTORS -3008 C016 781-6800	1981	Lewis Jason4015 C028 731-8964	218 221	Thoms Peter & Diane1824 C055 821-6253 Harrod_Tina S Jas1860 C055 761-8314
8125 8125	Tullis Cuba	1600	U S GOVERNMENT	1983	Henry Venessa4014 C028 631-4518 Jennings Leroy4014 C028 631-3716	222	Leidh Terrence A1824 CU55 /61-9449
8125	Walk Edith3277 C086 521-1311	1601	(ARMY DEPT OF)3010 C016 351-6505 Bamer Young3044 C016 396-6189	1983 1984	Jennings Leroy4014 C028 631-3716 Morton Wm4036 C028 531-1218	223 227	Shadoan Boyd1860 C055 821-1113 Moran D
8125 8125	Weaver Betty Jane3277 C086 931-2947 Wetherald Mary3277 C086 521-9843	1801	Barner Young3044 C016 396-6189 Glenn Geo3044 C016 351-3450	1985		230	Moran D
8127	Allard John N3279 C086 522-0955 Androne Arthur3279 C086 729-2065	1601 1615	Richardson D	1985 1992	Wright A	233 234	Whitegrapher Vernon -1824 C055 761-0988
8127 8127	Alwood Palsy J3279 C086 729-3059	1615 1621	Huelsman Myron3042 C016 351-2693 Rice A L3041 C016 731-5040	1992		237	Phelps Margie
8127	Raumann D J3279 C086 S21-5835	1621	Wallace Willie E3041 C016 631-2352	1993 1993	Austin E	300 300	Brashear David Millon -1852 C055 761-9737 Burns David
8127 8127	Britt Fernell3279 C086 522-7984 Clifford Raymond3279 C086 522-6921	1645 1657	Adams N3040 C016 351-5428 Swain Leon M3039 C016 731-0286	1993	Hixon B H & Denise4012 C028 631-3339	300	Burns David
8127 8127	Clifford Raymond3279 C086 522-6921 Connors Beverly M3279 C086 729-3728 Crawford Gilbert W Sr -3279 C086 729-3635	1668	Conner Ron3047 C016 531-9105	1993	Hoberts Diana4012 C028 351-7441 Underwood Lisa4012 C028 531-4376	300 300	Nesz John R1852 C055 821 0738
8127	Crooks F3279 C086 522-5441	1668		2004	Ventus Williams Yevette-4720 C028 351-8596	300	Niesz John R1852 C055 821 0738 Saunders Wm F1852 C055 821 6419
8127 8127	Day M L	1668	Miller Ann3047 C016 631-7303 Sherman Richard M3047 C016 351-5222	2005 2005	Hayes L D4741 C028 631-4043 Irvin Julia4741 C028 351-8762	302 308	Rutherford Ruth1854 C055 761-5961 Dillon Jas E1851 C055 948-1513
8127		1668	Walker Priscilla3047 C016 841-0341 Lemons Leonora3048 C016 351-3048	2005 2005	Johnson Nancy4741 C028 351-0832	314	Caudil D1851 C055 948-8167 GE COMPANY1825 C055 679-5000
8127 8127	Erdman D	1670	Mayo Dorothy3048 C016 351-5076	2005	Rey Ervin4741 C028 731-3916 Lowe Wm4720 C028 631-8946	360	
8127	Engla Jos	1670 1672	Stephens S3048 C016 631-2114 Austin G3049 C016 531-5731	2009 2010	Jordan Evelyn4721 C028 351-7214	360	CHARTER1864 C055 761-1200 BON DEVELOPMENT
8127 8127	UNIDALA C	1672		2011	Chappell A M4720 C028 631-6468 Grawford Emma4721 C028 531-9908 CAMPBELL GROUP HOME 4740 C028 731-9332		CO1864 C055 948-8649
8127 8127	Hilaman M	1672 1672	Mobley Curis3049 C016 396-6093 Silimond Areger3049 C016 631-7792	2013	HOME4740 C028 731-9332	360	CONWAY TRANSPREATN1864 C055 821-5811
B127	Maloney R J3279 C086 521-6706	1672	Tumor Lawson3049 C016 531-6721	2013	Richardson Kurley4740 C028 731-6622 Richmond Delois A4720 C028 631-7307	360	DURABLE SLATE CO -1864 C055 821-1241
8127 8127	Mason Gertoide I -3279 C086 521-8160	1672 1674	Wimbleduff J3049 C016 351-3507 Collins J3050 C016 351-6345	2014	Lykes P A4720 C028 531-7307	360	FORE WAY EXPRESS INC1864 C055 821-4454
8127		1674	Demoss M	2017	Mabrey C L4739 C028 731-2343	360	MOTIVATION TRANSPRIATN
8127 8127	McCuire Hanny P &	1674	Dukes L3050 C016 731-9574	2017	Handall Ronald4739 C028 396-6207 Smith Jean L4739 C028 351-1765 Braxton Frankie4738 C028 731-5898		SERVICES INC1864 C055 821-8139
	Mary T3279 C086 729-51/9	1674	Larkin Earry3050 C016 631-1573 Smiley Mary3050 C016 351-8724	2019 2019	Braxton Frankie4738 C028 731-5898	360	QUICKWAY TRANSPRTATN1864 C055 821-0808
B127 B127	Mulligan Michael3279 C086 522-9265 Nubson E Ted3279 C086 522-1460	1722	KNAPP SAFETY	2019	Jones Lewis4738 C026 531-6535 Rochester Urane Deiz -4738 C028 631-6948	360	SKYLINE
8127 8127	Nubson E 1803279 C086 522-1400 Pierman M3279 C086 729-5783 Pierman H3279 C086 521-1208	1722	SHOE CO	2021 2021	France Michelle4737 C028 351-7439 Holmes Hattle4737 C028 351-9392	360	TRANSPRTATN INC1864 C055 821-9599 TEMPO TRUCKING
8127	Pletman M 3279 C086 733-1725 Plagge H 3279 C086 721-1208 Policy J 3279 C086 729-3849 Potts Leonard 3279 C086 521-6449		RETAIL STORE	2021	Kinsey L4737 C028 531-0219 Grossman Richard4721 C028 531-3839		INC1864 C055 761-3366
8127 8127		1726 1726	Shearer Wm3029 Cute 396-7089	2025 2027	Falion John R4721 C028 631-1187	360	TOOLROOM CALIBRATION1864 C055 821-9440
8127		1	MANAGMT3029 C016 841-1134 Zimmerman Zimax3029 C018 841-1228	2029 2029	Black Kevin4736 C028 351-6443 Galloway Dani & Dottie-4738 C028 631-6368	360	
8127 8127	Sheehan D	1726 1730	ABIDING WORD	2053	McConnell G N & Sare-4746 C028 631-4968	360	STORAGE1864 C055 821-4822 VALLEY TERMINAL1864 C055 821-4822
8127	Strittholt Fred3279 C086 931-2089		CHRISTIAN	2057 2057	Lambert S. & O	408	GRINDG INC1828 C055 761-0636
8127 8127	Ticknor E M3279 C088 931-2074	1746	ASSEMBLY3030 C016 351-1313 LONG'S WHOLSLE	2057	McEiroy Jas4735 C028 351-4766 Ritchie Robt4735 C028 631-7865	415	
B127	Sprowl Dorothy -3279 C088 821-5261 Stillholt Fried -3279 C086 831-2609 First Field -3279 C086 831-2610 Tickhor E M -3279 C086 831-24617 Turner D -3279 C088 821-4475 Underwood G -3279 C088 821-4475 Underwood G -3279 C088 822-8983 Wanstrath Wm F -3278 C088 831-2611 Waever A W -3279 C086 931-2611	1748	FURNTR3012 C016 631-3555 AUTOZONE3012 C016 351-8600	2061 2061	Gordon E V	415	EXCELSIOR CO1927 C055 761-7384 ENTERPRISE
6127 8127	Wanstrath Wm F3279 C088 522-4093	1750	INNOVATIVE AUTO	2065	Adams Jas4733 C028 351-0830		TRANSPRTATN1627 C055 948-8886 GREEN SALES CO1827 C055 761-4743
8127 8127	Weaver A W3279 C086 931-2611 Weddendorf Elmer R3279 C086 522-0615	1752	MOTIVES3012 C016 731-3098 SKIPPERS LOUNGE3012 C016 631-3212	2065 2065	Adams K4733 C028 351-3002	427 428	DOUBLE D EXPRESS -1828 C055 948-8686
8127	White Lizzie3279 C086 521-0859	1752	DHIO STATE OF	2081	Martin R4733 C028 631-0840 COMMUNIPLEX	428	DADID LINE INC -1828 C055 761-8380
8127	Witson Andrew3279 C086 931-8239	1	(LIQUOR STORES-RETAIL)3012 C018 531-6407	2081	AGENCY INC4757 C028 731-6301 COMMUNIPLEX	430	AIRGUARO INDUSTRIES1828 C055 821-5885 BON DEVELOPMENT CO1828 C055 761-0140
RESIDE	NTS 195 BUSINESSES 2	1762	A TO 7 DISCUT		SERVICES4757 C028 731-6300 GRAND MASTER	430	BON DEVELOPMENT -1828 C055 761-0140
		1762	QUICK PRINTG3012 C016 531-9700 RABY TENDA OF	2081		430	
9175 9195	M T S 5405 C088 860-1280 FLAGG INC5405 C088 874-4900		GREATER CINTI3012 C016 531-5000	200-	MASONS4757 C028 731-3380 INTEGRITY HALL4757 C028 731-6307	430	INC1828 C055 761-9270 Steele Johnny1828 C055 761-5417
9201	H & F METAL &	1762	E-Z BINDERY SERVICES3012 C016 531-5027	2081 2081	Mann Davio	430 431	
9217	SERV5407 C088 874-7132	1764	COMMUNITY		Congressman4757 C028 631-4027	434	ASSOCIATES1827 C055 948-9988
	COATINGS & INK INC-5407 CUBS 874-USUS	l	LAUNDROMAT SEYMOUR PLAZA3012 C016 731-9274	2081	CONGRESSMAN		PRODS INC1828 C055 821-3255 LEACH PALLET REPR-1828 C055 821-8727
9233 9243	CALVARY CHEML CO-5407 C088 874-1113 GREAT AMER FARMS	1776	SEYMOUR PLAZA3012 C016 731-9274 SEE-MORE BOWLG3012 C016 731-5779	200-	FIRST DIST OF OHIO -4757 C028 631-4027	434 434	STACK CONTAINER
	INC5407 C088 874-3388	1826	DOMINO'S PIZZA4002 C028 531-5050 OUD'S N SUDS4002 C028 531-6313	2081	INSURANCE		SERV INC1828 C055 751-7655
9265 9310	NORMAC FIBERS INC-5407 C088 874-0860 Cisie Don S5410 C088 874-3452 Farmer Carol5410 C088 874-8916	1830	BLOCK H & R 4002 C028 631-4777	2081	COMPANIES4757 C028 351-1587 Neal Wm 4757 C028 351-1587	434	PATTERNS1828 C055 761-3911
9310	Farmer Carol5410 C088 874-8916	1840 1840	REMCO4002 C028 731-0111 THORN INTRNATL	2081	Neal Wm4757 C028 351-1587 NEAL WM AGCY4757 C028 351-1587	435	AUTO MAINTNCE CLUB1827 C055 761-4629
9321	WAREHSE-NORTH5409 C088 874-9881		PENTALS4002 C028 731-0111	2081 2081	REECE'S-N-ONE4757 C028 731-3363	435	
9321	INDUSTRIAL LADDER & SUPPLY CO INC5409 C088 860-9720	1848	SUPLS4002 C028 531-2729	2001	(CONGRESSIONAL		INC
9331		1850	FIFTH THIRD BANK4002 C028 731-3900	2081	REPRESENTATIVES)4757 C028 631-4027 WATSON LEE	435	
	HOME BLDRS INC5409 C088 860-2121	1850 1854	SUPLS		REALTY CO4757 C028 631-8225	436	J WELD
9341	COLUCTION	1856	SUBURBAN FEDERAL SAVINGS BANK4002 C028 731-3311	2092	KARL'S BEVERAGE SERV4756 C028 631-4674	588	CLNG INC1855 C055 761-9680
	SERV5409 C088 874-2026	<u> </u>					
			Closine	tell, OH			

TP Adjoining Source
- R. L. Polk Co.

Carthage Court

1995

	POLK & CO.			177			Carter Ave to Carver Rd
	Ave (CINCINNATI) (cont'd)	-	age Ave (CINCINNATI) (cont'd)	Carth	age Ave (CINCINNATI) (co.	(d) Car	twheel Ter (CINCINNATI) (cont'd)
Addres 4310		Addres 5121	Dougs D .1505 C056 531 0000	Addre	ss Zip+4CarrRtP DUNIGAN'S AUTO	one Add	
4310	Dominate Wm J	5122	Gleason Bernard1506 C056 351-8845	5706	SERV1030 C063 531	423 3767	Wagner Matthew S Jr5824 C006 385-2164
4310 4408	Alkins Gary G Sr2910 CO49 731-3919	5123 5125	Waters Wm A1505 C055 351-8487	5707	CAREY CINTI-BARR'S LTD LIMO SERV INC -1051 C063 531	3770 321 3787	Detmerion Chas .5865 Cons 385-5592
4408	McDaniel M2946 C049 531-1205	5127		5711	Hollifield L O1051 C063 631	922 3795	Rus Donald6865 C006 385-3123
4408 4500	HAP'S PONY KEG &	5130 5131	BIADV I EE'C UAID	5713 5715	Pilher Michael1051 C063 841	154 3802	PHYSICAL MEDICINE SYSTEMS 5803 COOR 741,0004
	DELCTSN2924 G054 731-4062 Oppenheimer D M2943 C054 731-1476		STYLG	5717	Barrett Wm D	223 3802	Seitz Richard C &
4502 4502	Oppenheimer D M2943 C054 731-1476 Pike S M2943 C054 841-9121	5131 5133	Roberts K1505 C056 731-0308 Murphy Maurice -1500 C056 631-7417	5721 5722	Henderson Wm Wick1051 C063 631 HOMESTEAD AUTO	3807	Seliz Filtrard C & Judle
4502	Puchta Christian2943 C054 351-0436	5133	Pennington Brad1500 C056 396-6430		SALES .1052 C063 631	MB0 3810	Dorlman Carol J5803 C006 385-4679
4509 4524	Hellon John Jr2923 C054 531-6064 Turner S2965 C054 351-0817	5134 5135	Longmire D1506 C056 351-3616 Miller C C1505 C058 351-5074	5723	Lewis P	028 3820 855 3821	Seal Wm B
4526	Mathis Henry2965 C054 351-4320	5136	Valerius Robt H1506 C056 731-1272	5725 5727	Knight Jas D1051 C063 631		
4527 4529	Nicholas M M2964 C054 351-0947 Bradfield Sieve FI2964 C054 631-4292	5139 5140	Mize Virginia1505 C056 731-1578	RESID	ENTS 127 BUSINESSE		Brickweg J Clyde5802 C006 385-0921
4530	Fields Darrell G2944 C054 351-3402	5141	Ace Marvin	Carth	age Ave (HAMILTON) 45	11 3846	
4533	SMITH R & F	5142 5145	Massengill Don 1505 C056 351-5613 Davis Daryle 1506 C056 841-0558 Johnson D 1502 C056 731-2107 Sims Robit C 1502 C056 531-8416 Dunn F S 1530 C056 351-8974 KING KEY RLTR 1530 C056 331-8714 KING KEY RLTR 1530 C056 331-8278 KOZENNEE GEO W 3D -1530 C056 331-8278	5706	CITYWIDE AMBLINCE	3849 3856	Frondorf Jack A5802 C006 385-3367 Renner Chas J5803 C006 385-0656
4603	MADIETY CYCOE GEGO COEA 631.7631	5145	Sims Robt C1502 C056 531-8416	0,00	SERV 863	000 3864	Rush Neil A5803 C006 385-0679
4608	Struk Dewey E2508 C054 351-2735 Jones Wilburn B2506 C054 531-4316	5146 5146	Dunn F S1530 C056 351-0927	BUSIN	ESSES 1	3874	Rush Neil A5803 C006 385-0679 English Thos D5803 C006 385-1711
4610 4611	Ho 102539 C054 351-0200 RTK ENTERPRISES2506 C054 631-3260	5146	KING KEY FLTR1530 C056 631-5276	Carth	age Ct (CINCINNATI) 45	12 3892	Martin Robt C5800 C005 385-55-0 Rogers Wayne5800 C006 385-2188 Rogers Wayne M5800 C006 385-9170
4614	RTK ENTERPRISES2506 C054 631-3260	5146 5146	KOEHNKE GEO W 3D-1530 C056 631-5276 Koehnke Geo W 3d1530 C056 631-5276	5916	Smithers W1103 C063 731	413 3892	
4615 4615	Burgans Roy	5146	Markwall Billy _1530 C056 531-0059	5917 5930	Rice K A	1819 RES	DENTS 22 BUSINESSES 1
4618	Clark GuV2006 C054 351-1756	5146 5146	Ritenhouse M Jr	5930	MIKE'S AUTOMOTY1103 C063 531	227 Car	ver Woods Dr (CINCINNATI) 45242
4620 4620	Campbell G E2506 C054 351-3172 English Dawn2508 C054 841-0350 Segnst John H Sr2539 C054 631-8373	5200	Cook Ricky1531 C056 351-5231	5936	SMITH ELECTROCHEMICAL	4410 4410	
4621	Segnst John H Sr2539 C054 631-8373	5200 5200	Davidson Bertie1531 C056 731-6838		CO1103 C063 351	227 4410	COMPANY5522 C043 984-9950 DIVERSIFIED
4627 4631	Gabbard Herman2539 C054 531-7284 Hagedom A K2539 C054 631-0343		CRAFTS1531 C056 631-3720	5938	RAL PARTHA ENTERPRISES1103 C063 631	4410	DIVERSIFIED
4631	Hagedom S A2539 C054 531-2059	5200	CRAFTS	BERIN	ENTS 2 BUSINESS		PROPERTIES GROUP INC5522 C043 984-6000
4634 4639	Schaiper Lawrence2530 C054 731-0917 Sester Rick & Judy2539 C054 731-0381	5201	RESTRNT1507 C056 631-6050			4410	INC
4645	Hacker Smokey2539 C054 531-6805	5205	RESTRNT	Carth	age Rd (CINCINNATI)	4410	ELLAR CO5522 CO43 691-1111
4647 4648	Napier Norvella2539 C054 731-9768 Lack Wilbur2540 C054 731-9505	5205 5209	Wolf C A1537 C056 731-0706 Hamilton Bonnie1507 C056 531-3372		Alford Eldon 635	026 4410	Joseph S R5522 C043 984-6000
4649	Gabbard M D2539 C054 531-4999	5210	Bridges P		Barrett Kevin 635	7070 9410	NICOTT DEVELOPMENT CORP-5522 C043 984-6000
4650 42112	Brotherion Allen ,2540 C054 631-0530	5212 5215	Noel Scott1507 C056 351-3512		Berger L	1455 1480 4410	SCITEX AMERICA
	Shepard W K	5220	Baenninger Don1508 C056 531-0435	}	Clifton Baymond I 635	1910	CORP
	s Chapel Rd (FALMOUTH) 41040	5220 5221	McCoy Vernon1508 C056 531-8504 Atwood Larry W1507 C056 531-1658		Cooper C C	1914 4410 1831 4412	FISHER & PAYKEL
- an Lef	Pierson Carl V Jr 472-6135	5225			Daniels Gerald K 635	1167	PRODUCTN MACHNRY LTD5545 C043 891-5199
	Spegal Dorothy	5227 5229	Walters Cecil		Dean Thos W	1911 XO28 4412	KIWIPLAN INC5545 C043 791-5955
	Spegal Ronald E 472-2058	5232	Barr Ched1508 C056 841-9814		Dipaoleaux Jecque 835	015	SMITH JOS A CPA &
RESIDE		5232 5233			Dunaway P	924 4420	CO INC
Carter	Ter (HAMILTON) 45011	5233	Stigall Chas		Hadden Ward	914	MUTUAL INSURANCE
2	Taylor Homer R1941 C023 893-8814 Taylor Kent L	5301	CHURCH1509 C063 531-9245		Half Larry	985 4422	COMPANY5545 C043 891-4488 Blatman Hal S5545 C043 985-1100
2 6	Taylor Keni L1941 C023 893-8814	5309	Sanderler Mark G1509 C063 631-1714		Henry Kevin W	855 4422 676 4422	Cresci Jos V Jr5545 C043 984-2800
10	Molinsky Edw P1941 C023 894-6681	5310 5312	Sanderler Mark G1509 C063 631-1714 Carroll Katie1510 C063 731-8365 NORWOOD WELDG		Henry Robt F	796 4422 1947 4422	Kleinman Jerome J5545 C043 984-2800
18 22	Parker Chas E1941 C023 863-8626 Madden Gabe1941 C023 868-8408		CO			120 4422	Kleinman Jerome J MD-5545 C043 984-2800
26	Crouchar Elia1941 C023 888-8958	5313 5313	McKeehan Edwin1509 C063 631-5008		Hoskins Dewey Sr 635	855	Kleinmen R Mara5545 C043 984-2800 Lehman Carol5545 C043 984-2800
RESIDE		5315	Robinson S1509 C063 351-6228			096 4422	
Carter	way Dr (MILFORD) 45150	5317 5318	McKeehan Jimmy1509 C083 351-5047 Robinson S1509 C083 351-6228 Voges Greg1509 C083 396-8528 A 1 ALERT MOVG		Humphries Lonnie 635	270	PHYSICAL THERAPY & BODYWORK CNTR -5545 C043 985-1120 MONTGOMERY
5430	Randolph Gary9624 R002 831-2230	9310	SERV1510 C063 841-0071		Ihrig Jos 635 Kemme Cathy 535	692 988 4422	MONTGOMERY
5432	Randolph Gary9624 R002 831-2230 Klesch Richard J9824 R002 831-7740	5319 5320	SERV		Kremer David 635	1616	PROFESNL ASSOCIATES INC5545 C043 984-2800
5433 54 3 4	Dale L B9646 R002 831-9567 Schmid Carl L9624 R002 831-0544	5320	HEATG INC1510 C063 531-1170		Listerman Michael L 635 Mallory Chas A 635	190 4422	Piloffi Dana J5545 C043 985-1120
5437	Griffie Chas	5321 5323	HEATG INC		Mallory Douglas 635	737	Shonlield Lee J5\$45 C043 984-2800 LINNABARY &
5438 5441	Armstrong John P9824 HUU2 831-8677 Burit Howard9846 R002 831-7974	5323	INNOVATIVE INK1510 C063 731-7077		McMannon Tom 635 Milligan Wm C 635	1078	ASSOCIATES -5545 C043 793-5080
5447	Burit Howard	5327 5329			Moore Bruce 635	2680	
5450	Singleton Bill 11 & Vivian G	5331	Buschhaus Ernest1528 C063 531-7898 Daniels Lee1528 C063 531-7251		Neace Frank	7432 4434 2522 4434	HARBOUR FINANCIAL
5451	Valentiner N Lora9646 Fl002 248-2008	5333	Daniels Lee		Ortlieb Blaine	789 4434	GROUP INC5545 C043 891-4060 PIA MERCHNDSG5545 C043 984-2003
5457 5458	Valentiner N L072	5335			Painter Earl W 635	720 4434	TITAN VALUE
5467	Smay Howard L9646 R002 831-3830	5337	Stroup Wm		Painter Robt L 635	914 4440	EQUITIES GROUP INC-5545 C043 891-4060
5472 5473	Padgett C K9624 R002 831-5755 Gamer D9646 R002 831-2109	5339	Nanier Paul1551 C063 531-4830		Pape Jas	1908 4440	
5480	Strief Douglas R9624 R002 248-0911	5341 5343	Napier Paul1851 C063 531-4661 Burkhart Chas R1551 C063 351-5578		Riley Ray	038 4440	BERGMAN GROUP INC
5482 5484	Peveler Chas & Becky -9624 R002 831-7645 Handel Jack K9624 R002 576-1309	5345 5347			Riley Ray 635 Roberts Rhonda 635	966	
5486	Kitle John N9624 R002 831-9427	5349	Burgess E D1551 C063 731-6293 Emerson Warren H1551 C063 351-7927		Schack Leonard 635	302	DIAMOND MACH CO :5545 C043 891-4222
RESIDE	NTS 19	5350 5354	Hamilton A1550 C063 631-4345 Moore Billy B -1550 C063 531-1452		Schalk Chas 635	537 4440	Newcomer E A
Cartha	age Ave (CINCINNATI)	5355	Hamilton A		Schertler Stephen 635 Schneider Jack J 635	1245 4440	Scardina V5545 C043 791-5688
	Beresford Wm 531-2587	5360 5362	Carson Ovia		Schof Ervin F 635	3172 4444	Kunimura Wayne K
	NORWOOD CITY	5364	Carroll Thos E1550 C063 351-8913		Schof Frank	182 2527 4450	CPA5545 CU43 791-8090
	SCHOOLS (NORWOOD VIEW	5368 5370	Portlock Robt1550 C063 531-8012	1	Smith Margaret &		INSTITUTE5545 C043 891-2100
	ELEM SCHL) 396-5528 SCHOOLS-PUBLIC &		MKT1550 C083 531-3939 SHAFER'S TAVERN1024 C063 731-4423	1	Claude 635	818 4450 429	FINNIGAN MAT TECHNL SUPPORT5545 C043 891-4560
	SCHOOLS-PUBLIC & PAROCHIAL (NORWD	5400 5401	SHAFER'S TAVERN1024 C063 731-4423 Debrunner N J1023 C053 631-4852	1	Sundin D & R 635	063 4460	BAXTER-PEAS5545 C043 792-7600
106	VIEW ELEMNYDY) 208.5526	5402			Thornberry Edw S & Jean	782 4464	BAXTER-PEAS5545 C043 792-7600 Silverman Marc H5545 C043 984-2700 Silverman Marc H5545 C043 984-3700
106 115	Mason Jas5408 C072 B21-4670 ALTHAN INC5407 C072 B21-3610	5403	Debra1024 C063 531-2531 Zimmermen Beinh J -1023 C063 531-9838		Turner C W	244 4464	Silverman Rick5545 C043 984-3700
115	NEW K L 5407 C072 821-4885	5405	Meece Wm1023 C063 841-1747		Usleaman Jeffrey A 635 Yaden Anna 635	1144 4464	AND LEDGE AND AS COLUMN
115 138	New K L5407 C072 821-4885	5406 5409	Meece Wm		Zappa Halph 635	509 4464	Silverman M
	TRI-STATE AUTO	5410	Dunigen Jas1024 C063 531-1954		ENTS 60	4464	Silverman M5545 C043 984-3700 Silverman Stuari5545 C043 984-3700
140		5411 5411	Clark H1044 C063 351-4591 Fad Jas A1044 C063 351-3719	Carti)11 DEC.	DENTS 21 BUSINESSES 28
211	Gelhaus Joe5470 C072 821-7180 GELHAUS JOE	5411	Kernedy A D1044 C063 731-3520	4213	Kopp Frank R2313 C030 867 Schwab Michael J2314 C030 894	763	ver PL (HAMILTON) A5011
211	LANDSCPG -5470 C072 821-7180	5411 5411	Mason Judy1044 C063 731-4235 O'Brian K A1044 C063 731-5871	4214 4229	Schwab Michael J2314 C030 894	523 Car	VEL FI (FIAMILION) 45011
217	Prewitt Timothy5470 C072 821-4707	5411	Young Glen1044 C063 731-2925 A BRAUN AND SONS	4230	10/Vey Honaid2313 C030 894	2185 320	Jackson M A
223 232	Newport G. Craig5470 C072 821-7565	5416	A BRAUN AND SONS	4239	Preson M 2314 C030 867 Powers A I 2313 C030 867 Bittinger A L 2313 C030 887 Spivey Darrell 2313 C030 893 Janos John 2314 C030 893 Hamilton Harold 2314 C030 886	487 330	Mills M M3302 C043 887-6436
234	Ball Dan 15410 C072 821-8011 Thompson Michael5410 C072 761-7356 LOCKLAND CITY	5416	ROPERS 1024 C063 531-0574 BRAUN A & SONS ROOFERS 1024 C063 531-0574 BRAUN A & SONS ROOFERS 1024 C063 531-0574 BROOFERS 1024 C063 531-0574 ROOFERS 1023 C063 731-0574	4240 4249	Spivey Darrell2313 C030 856	3981 331 3638 340 5005 341 5650 350	Jackson Acie3301 C043 868-9817 Prince S3302 C043 887-8224
607	LOCKLAND CITY		ROOFERS1024 C063 531-0574	4250	Janos John2314 C030 893	005 341	McGuire Choice3301 C043 863-6977
	SCHL DIST (ARLINGTON	5416	Roofers1024 C083 531-0574	4260 4280	Harris Buell2314 C030 863	650 350 3093 351	Leverette John C3302 C043 853-2536 McGuire E3301 C043 808-1703
507	PRIMARY)5464 C072 751-1502 SCHOOLS-PUBLIC &	5417	Hooters	4281	Harris Buell2314 C030 866 Richardson Justus Jr2313 C030 894	054 360	Hemphill Johnny &
607	PAROCHIAL	5419 5423	WRIGHT'S REPR	4290 4301	Traub Anthony2314 C030 858 Miller Chas K2315 C030 856	5545	Anita3302 C043 856-9824
	/ARI INGTON		SERV1023 C083 531-6475 RANKINS TANNING	4306	Tincher Carl2316 C030 883	943 371	Reid M
663	PRIMARY)5464 C072 761-1502 Monahan Dan5464 C072 761-8735	5500	HANKINS TANNING HUT	4311	Skotnicki J C2315 C030 844	1344 381	Watson I . 43301 C043 883-5183
665		5503	HUT	4321	Johnson Scott & Connie2315 C030 868	7449 1318	Reid J
671	Rubarg Mike5464 C072 948-9408	5505	Sommers Gil1025 C063 396-/584	4327			Cain Willie H3303 C043 844-1274
679	INC5464 C072 761-9616	5507 5509	Knick Roy1025 C063 351-5146 Norlleet John1025 C063 351-5112	4357 4387	Richardson Jeffrey L2315 C030 867 Michalak Robi2315 C030 887	334 1328	Cain Willie H
881	LICHTY'S KITCHEN5464 C072 821-0020	5511	Huber Chas1025 C063 531-1806 Seminatore Raymond1026 C063 631-9101	4396	Enneking Richard2316 C030 887	308 1334	Ray Florine3304 C043 863-0908
681 5012	GEMERITI MACHS INC	5512 5513		4397 4406	Leck Michael R2315 C030 863	892 1335	Phillips Harry3303 C043 883-9895
5102	BELVEDERE CAPE	5514	Leigh P J1026 C063 731-7897	4407	Spears J M2379 C030 887 Spradlin Randall2380 C030 887	3061 1341	Colomba Aprile D 2000 C043 007-1303
5108	Allen Robi1506 C056 631-0979	5515 5517	Dawes Wayne1025 C063 351-4205	4416	Wilson Mike D	9968 1344	
5109 5113	Cahall C M1505 C056 631-9280	\$520	Dawes Wayne	4417 4444	Clarke Dick2380 C030 844 Sebastian Jas C2379 C030 898	377 1352	GRADIEN AS ASSESSMENT OF ASSES
5113	Perreault K1505 C058 351-1926	5600	ALFORD MOTORS1028 C063 351-7800		ENTS 26		DENTS 23
51 15 51 17	Perreault K	5601 5607	McDonald Tim W1027 C083 731-2018 Price Wm L1027 C063 531-4408 CLOWN ALLEY				ver Rd (CINCINNATI) 45242
	Collins Glen1505 C056 531-8433	5612	CLOWN ALLEY			1634	
5119 5120	Gibson A E1506 C056 531-2764		PRODS INC1028 C063 396-8080	3751	Espelage Howard J5824 C006 385	564	INC

1995

Langdon Farm Road

602 Landis Cir to Langland St \$1 (HAMILTON) 45011
Galfin Donald 3144 C043 883-4718
Brooks Alter 3144 C043 883-4718
Brooks Alter 3144 C043 883-4718
Lewis Ella 3142 C043 885-4818
Lewis Ella 3142 C043 885-8785
Brooks Alter 3144 C043 885-785
ST PHILIPS C05 3144 C043 885-785
ST PHILIPS C05 3144 C043 885-785
ST PHILIPS C05 3145 C043 886-9544
Cover Theo 3145 C043 886-9544
Cover Theo 3145 C043 885-9519
Covery Allen 3145 C043 885-9519
Covery Allen 3145 C043 885-8519
Covery Allen 3145 C043 885-8519
Covery Allen 3145 C043 885-8519
MILES FLUMBG C0 3191 C043 886-8537
MILES FLUMBG C0 3191 C043 886-8357
MILES FLUMBG C0 3191 C043 886-3570
Philips To C043 886-3570
Philips To C043 886-3570
MONTH C043 886-3513 MONTH C043 886-3513
MICHAEL ST C043 45011 Lane St (HAMILTON) Lang Dr (CINCINNATI) Landis Cir (HAMILTON) (cont'd) Langdon Farm Rd (CINCINNATI) (cont'd) (cont'd) 1120 1123 1131 1141 1144 1148 1205 Address 1107 1108 1111 1118 1119 Zip+4CarrRt Phone 752-3688 752-7801 753-7967 752-8338 752-1728 s Weilinga Jas P Tillery Michael C & Elizabeth Grail Michael P Hanz J L Mann Lowell E Reist Wm C Weblanholm Fred Johnson Martin & Teresa Kinnett Ron Wetz C L Baker Chas A Leuges L L Address Zip+4CarrRt Phone -9666 R003 868-2869 Address ...9617 R003 896-7293 ...9666 R003 896-8272 ...9617 R003 668-9209 ...9617 R003 869-0814 ...9666 R003 868-1444 ...9617 R003 895-3738 RESIDENTS 6 1217 1221 1229 1231 1232 1235 1251 1253 1254 Lang Rd (CINCINNATI) 45244 523 Shannon Chas Wm ... RESIDENTS 1 2450 Lang St (CINCINNATI) 45210 2495 -1344 C079 684-9115 -1396 C079 721-6133 -1142 C057 784-1916 -1142 C057 421-4472 Crawford Katrina Hall D Baxter Steven Oliver Garfield4650 C020 731-2211 ...1315 C040 351-3744 ...1315 C040 551-3986 ...1315 C040 351-0999 ...1315 C040 351-1993 ...1315 C040 531-15917 ...1315 C040 531-15917 ...1315 C040 731-3334 ...1315 C040 331-3345 ...1315 C040 331-3786 RESOURCE ASSN INC
Buller R P
Brady J
Bullington Nolan
Eades J B
Wheeler Roy
Marrone John J & Jen
Thomas Darryl
Tucker Fredk D
Allen K D
Moren Arthur E
Wetson Lois A & John
M Landis Ln (CINCINNATI) 1254 1255 1256 1258 1259 1260 1270 45231 s Ln (CINCINNATI) 45231
Meyer Mary 4537 C079 551-4755
Daniels Valene 4538 C079 522-4058
Daniels Valene 4538 C079 522-4058
C079 522-523
Jones Barbara 4538 C079 521-3203
Bernamn Mc Cullough 4537 C079 521-3217
Gliston Peggy 8 Jas 4539 C079 522-3699
Clark John M 4539 C072 521-3676
Davenport Jas 4583 C079 521-4670 RESIDENTS 4 Langdon Farm Rd (CINCINNATI) 45237 RESIDENTS 20 BUSINESSES 2 Lanes End Cir (FLORENCE) 41042 1301 1305 1325 End Cir (FLORENCE) 41042
Steele Paul 3122 C010 288-803
Myele Frank 3145 C010 284-7043
Myele Frank 3145 C010 284-7044
Shuman P A 3129 C010 282-904
Shuman P A 3129 C010 282-904
Shuman P A 3129 C010 282-964
Shuman P A 3129 C010 282-914
Shuman P A 3129 C010 282-914
Batiston Roger 3145 C010 282-9882
V012 Thos A 3129 C010 282-914
Beaton Jun 3145 C010 282-985
Lonnaman N 3145 C010 282-885
Nollie 3145 C010 282-8858
Nollie 3145 C010 282-8858 nark Cres (HAMILTON) 45013 10375 10380 10381 10392 10393 10393 2803 Bakker Connie & Scott
2805 Lett J R .
2811 Hoff John S .
2821 Satzorano Ethel .
2825 Asfour Naboeh R .
2825 Asfour Naboeh R .
2825 Asfour Naboeh R .
2825 Johns Wm A .
2826 Bakker Connie Wm A .
2827 Bakker Connie Wm A .
2828 Shope Richard L .
2829 Spepf Richard L .
2829 Spepf Richard L .
2829 Spepf Richard L .
2827 Moore T .
28275 Moore T .
28275 Moore T . 10393 RESIDENTS 13
Lanes Mill Rd (HAMILTON) ACO COATRAS INC 9315 ROS 863-8050
JACO WATERPREQ
INC 9315 ROS 863-8050
Mayberry D 9315 ROS 864-1025
Giklison David A 9315 ROS 884-1025
Giklison David A 9315 ROS 881-103
Himes Andy 9312 ROS 996-1175
MCGONIGE-MILUVILLE
UNITED METH 9315 ROS 863-6388 2298 2298 BUSINESS 2370 2410 2410 2465 2487 2850 2980 3009 3027 3041 3059 3095 3121 3133 3137 3150 3185 3201 3213 3249 3283 RESIDENTS 27 1878 1878 1882 1882 1882 1884 1884 1886 1897 1897 1897 1899 1903 Landmark Dr (BELLEVUE) 100 RESIDENTS 18
Langiand St (CINCINNATI) BUSINESSES 2 45229
 RESIDENTS 6
 BUSINESSES 2

 Landon Ct (CINCINNATI)
 45229

 27
 Gwens Carse
 -2907 C070 221-5977

 28
 Nash Henry
 -2907 C070 961-9106

 32
 Crocks Mathrew
 -2907 C070 961-951

 33
 Mitton Lilie
 -2907 C070 961-951

 37
 Mitchell Loren
 -2907 C070 961-5019

 38
 Bridges P
 -2807 C070 221-3931
 1903 1911 1911 1915 1916 1916 1917 1917 1917 1918 1918 1919 1920 1920 1931 4124 4125 RESIDENTS 23 Lanette Dr (CINCINNATI)

1003 Chapman John M A BUSINESSES 5 45230 4130 4133 4139 4140 4141 4142 4145 4146 4148 4149 4150 4150 4150 4159 RESIDENTS 6
Landy Ln (CINCINNATI) 45215 24 24 24 1988 2020 EGINGTON AUTO
CARE
MIDWEST AUTO
EXCH
A709 C020 731-3352
MIDWEST AUTO
EXCH
A709 C020 351-2600
FAWN
AWN
AWN
AWN
SERNORE AUTO
SALE
A709 C020 351-2300
SERNORE AUTO
SALE 24 24 2020 24 2020 MIDWEST AUTO
PAWN
A709 C020 351-2300
PAWN
A711 C020 531-3500
PETZE C0MST A711 C020 731-8200
PETZE C0MST A711 C020 731-8200
PETZE C020 4231 4233 4239 4239 4239 4241 4242 4243 4244 4244 4246 4250 4250 4252 4253 4264 4268 4268 4308 4308 24 2020 CAMPET CLEANERS 3400 CU78 483-8600
TEASDALE FENTON
CLINES 3400 C078 483-8600
VALLEL BOOK 3400 C078 733-9575
WIDMERS CAPPET 3400 C078 483-8625
WILLIAMSBURG
HOUSTRIES MANUACTURING
INC 3400 C078 733-8618
WITTMAR LABELS 3400 C078 733-8618
WITTMAR LABELS 3400 C078 733-8822
SSES 19 24 2150 2150 2160 2200 2204 2205 24 24 1124 1125 1128 1129 1132 1133 1140 1141 2212 BUSINESSES 19 2212 2217 Lane Ave (CINCINNATI) 45214 1653 Olding Elmer J1559 C076 471-8549 2224 2226 2234 2235 2238 2242 2324 2348 2352 1144 1145 1148 1149 Lane Dr (COVINGTON) RESIDENTS 42
Lang Dr (CINCINNATI) BUSINESSES 1 45244 Berber Luther C E S ELECTRICAL CONTRS Hensley E B & Juanita 752-0034

Cincinnati, OH

<u>TP</u> ✓

R. L. Polk Co.

SEYMOUR AVE 1989

EYMOUR AV-Contd	102 Johnson Richd J 761-6250	814 Foraker Fredk J @ 761-1511	4#Walfram C
7 Lykes	108 Foster Joyce Mrs @ 948-1405	822 Blessing James P @ 821-7167	5855 Apartments
8 Vacant 9 Vacant	114 Clark Richd B @ 761-5925	823 Lynch Jim Mower Service Lynch James G © 821-1491	1#Lawson L 2 Czanik Anna Mrs © 741-4350
19 Hillcrest Garden Apts	116 Saint Charles Borromeo Catholic Church Rectory 821-2971	826 Matre Eliz C Mrs @ 821-7497	3 Vacant
1 Jeffers 2 Clevenger	Koegel Victor C Rev 119 Sisters Of Notre Dame Convent	827 Vacant 830 Wilson Wm	4 Stahley C M 385-0532 RICHWILL CT BEGINS
3 Jordan	761-4712	831 Mogle Charles H @ 821-0160	6866 Apartments
4 Vickers M L 5 Robinson L 731-8405	Angelea Mary Sister 123 Mouch Thos K @ 761-1831	901 Reno James R 821-3227 904 Brinck Carl G @ 821-4643	1 Adams John R 741-4476 2 Trimble David 741-2806
6 Lane C D	124 Seymour Residence Inc retirement	907 Siefert Francis A @ 761-1938	3 Hodges Lee
21 Hillcrest Garden Apts 1 Halbert Cornelius 351-8050	home 821-7665 ★Miyar Josefina 948-8173	919 Goller Richd A © 923 Johnston Brad R © 821-4956	4*Booth Thos M 741-3791 5859 Apartments
2 Angel Leroy 531-0963	127 Hohlt Rose M Mrs @ 821-8376	931 Rains Carl L @ 821-3479	1 Clark Jenny M Mrs 741-4994
3 Holmes 4★Kinsey L 531-0219	Davis Mary L 821-6062 129 Webb S E 3 821-8827	935 Medley Carl C @ 939 Guilford Mark	2 Zoz Hilda 385-3079 3 Bush Bernadette M Mrs 741-4656
5 Hoskins	Peace Kenneth Jr 761-7062	940 Rumpke Bernard J @ 821-7808	4 Ferrier Robt 5863 Apartments
6 Vacant 025 Grossman Richd 531-3839	133 Morrison Eleanor R @ 761-1425 135 Knoop Dorothy E Mrs @ 821-7817	1005 Weber Edw G @ 761-9829 1008 Saylor Charles @ 821-6601	1 Foster Christopher D 385-4366
027 Fallon John R 631-1187	VAN KIRK AV INTERSECTS	1009 Cox Phyllis Mrs	2 Mathis 3 Bhatt Jagbish B 385-4717
)29 Hillcrest Garden Apts 1 Lewis N J 631-6398	200 Vacant 203 Zins Eliz A 948-9172	1012 Tanner Margt E Mrs @ 821-7439 1013 Mouch Annette E Mrs @ 821-4661	4 Sims Preston D 385-0104
2 Murley James E	★ Gates	1018 Vacant 1020 Ries Robt J @ 761-3878	5870 Apartments 1 Vacant
3 Vacant 4 Childs B 351-4667	208 Leigh May B Mrs © 821-4163 211 Brown Robt 761-9588	1021 Goodin Paul E 🛭	2 Broomal Albert H 385-9679
5 Williams	Crawford Emma L 531-9908 215 Coleman Evelyn M Mrs © 761-7056	1027 Chapman M Allan 761-7809 1032 Winner E B Mrs © 821-0622	3 Kelly 4★Ward Tucker
6 Lawson A 531-1022 053 Vacant	218 Vacant	1034 Fluegeman Peter P 821-9331	5873 Apartments
055 Watson 057 Hillcrest Garden Apts	221 Donner Michl *Hubble Bruce	1035 Ross Geo 1037 Lo Buono Geo J @ 821-1326	1≢Jani P 2 Hill Bonnie 923-3070
1 Adams Emma L Mrs 731-4503	222 Leigh Terrence A 761-9449	1043 Rechel Andy @ 761-2578	3 Miller B
2 Hill 3 Lambert S 351-0459	223 Shadoan Boyd F @ 821-1113 227 Moran Dorothy M Mrs @ 821-8863	★Maffey Paul A 761-8388 1044 Mills Mary ❷ 821-4122	4 Morton 5876 Apartments
4 No Return	230 Roots Richd C @ 761-3054	1045 Junker Edwin G @ 821-4117	1 Hendricks M
5 Downing Janet M 731-1419 6 Vacant	BOAKE AL ENDS 233 Frerick Wm A © 821-6122	1051 Schuster Peter @ 761-9821 1056 Klein Joseph @ 821-7571	2 Vacant 3 Vacant
061 Hillcrest Garden Apts	234 Whitescarver Vernon O @ 761-0988	1064 Fletcher G 761-4228	4 Crouse Jas 741-4123
1 Nickerson 2 Parker	ROSEWOOD INTERSECTS 237 Mc Coy Cecil L @ 761-5359	1070★Winkle M C 761-5548 1076 Wilkinson Carol Mrs © 761-3655	5877 Apartments 1 Wilkens B A 741-0107
3 Gordon Edna V Mrs 631-3617	241 Carthage Tot Lot (Playground)		2 Haegele Chas R Jr 741-4731
4 Anderson 5 Mc Kinney	C S X TRANS CROSSES DILLWARD AV BEGINS	SHADY LA (HYDE PARK)-FROM	3 Carter 4 Timpe Candace 923-4179
6 Vacant	300 Apartments	2816 OBSERVATORY AV NORTH	5880 Apartments
065 Hillcrest Garden Apts 1 Vacant	1 Eng Robt N 2 Guthrie Russell 948-8567	ZIP CODE 45208	1 Baker Bobbie 741-3672 2 Beyer Georgiana Mrs 741-8847
2 Adams James A 351-0830	3 Butcher	3410 maculay R Wallace © 871-6225	3 Baxter Edith M Mrs 385-0844
3 Vacant 4 Smith Audrey	4 Heisel A E 821-8941	3411 Murray Mary C Mrs @ 321-5157	4 Ransom Wm R 385-1961 5★Sissom James D
5 Vacant	5 Bollinger Timothy 6#Mc Michle Larry 821-4640	3414 Darpel Bernard J @ 871-2975 3415 Lamping Ronald C @ 321-3804 3419 Gibby Paul G @ 321-2544	5881 Apartments
6 Freeman 069★Weber Marion C Mrs	7 Hogvelt 8 Magnus Richd A 761-4378	3419 Gibby Paul G © 321-2544 3423 Colyer Gary 321-7874	1 Brown Cynthia A 741-9020 2 Manguit
071 ★Pate Patricia	9 Vacant (Apts 9-11) 12*Neubauer Dan 761-1872	Vacant	3 Elsasser
081 Stewart Beverly lwyr 531-6173 085 Vacant	302 Apartments	ASHMONT AV BEGINS ASTORIA AV ENDS	4 Bowling Karen J 5886 Apartments
092 Karl's Beverage Service beer carry	1 Schneider Debra J		1 Holwadell
outs 631-4674 095 Cooper & Co Inc elec razor sis	2 Hauer Judith A Mrs 3 Rutherford Ruth Mrs 761-5961	SHADYMIST LA -FROM 2630	2 Davis 3★Doepke Henry F 385-5721
631-6066	4 O' Regan Patrick W	KIPLING AV NORTH	4≢Weber R
Cooper's Watchworks (Div Of Cooper & Co Inc) elec razor &	304 Roy Fern Mrs @ 761-4894 306 Roy Rio Mrs	ZIP CODE 45239	5890 Shady Mist Apartments Cl#Costican Ryan
watch repr 631-6226	308 Dillon James E @ 948-1513	5816 Apartments	C2≠Johnson Steven 385-9095 C3 Ettang D J 385-4579
098 Compton's Sunoco Service 531-9442 174 Commercial Storage & Distribution	310 Hatter Otis F ② 312 Hatter James F ③	1 Koepke P 385-8306 2 Patel Narendra H 741-0036	C4★Miller L L 385-8595
Serv whse mdse 731-1200 ZIP CODE 45212	314*Warren Naomi 761-6804 318 Vacant	3 Joshi Kalapana 4 Joshi Dineshchandre 385-8802	C5 Mueller Christine 923-3281 C6 Jennings
250 Cincinnati Gardens Inc (Rental	333 General Electric (Aviation Serv	5817 Apartments	C7≢Kennedy
Hall) 631-7793 Kenko Corporation property	Operation) 948-5000 360 Aberdeen Express trucking 761-4545	1 Dittmer 2★Russell Rex A	C8*Lackman Darren 741-3436 C9 Crawford
management 351-9110	Ward Trucking 948-9400	3 Stockmeier Jamie L 385-4741	5891 Apartments
Robinson Gerald J lwyr 351-9110 LANGDON FARM RD INTERSECTS	Express Freight Lines trucking 761-7373	4 Engel CHESTERFIELD CT BEGINS	1 Schneider Thos F 385-1914 2 Keeling Bryon 741-0683
270 Mark's Motors used car sis & serv	National Express trucking 948-9400	5824 Apartments	3mGregory D 385-0051
731-4273 280 National Motor Car Co used autos	408 Herman's Automotive Service 821-8699 415 American Excelsior Co Inc shipping	1 Brandewiede Laura A 741-1437 2 Vacant	4 Wise Darnell 741-1830 5895 Apartments
531-4991	761-7384	3 Kuethe James	1 Vacant
CARTHAGE CT BEGINS	Matlack Incorporated trucking firm 761-9713	4 Brown Geo 5825 Apartments	2 Warren 3 Sweet Richd J Jr 385-6958
116 EVMOITE AV E -PROM 7100 VINE	Valley Record Storage Co 821-4822	1 ★Taylor Clint 385-2789	4★Rieman Sandy 385-9135
EYMOUR AV E -FROM 7100 VINE EAST	428 Oldfield Equipment Co (Whse) 427 Green Sales Co auto parts 761-4748	2 Vacant 3 Mathews	5898 Apartments B1 Jackson Everett P 923-3673
ZIP CODE 45216	427 Green Sales Co auto parts 761-4748 Crocker H S Co Inc (Whse)	3 Mathews 4★Buckshorn Sherry 386-4822	B2★Carroll Erin
Miller Melody	428 Vacant 430 Oldfield Equipment Co irrigation	5831 Apartments 1 Blum Wm H	B3 Piket Wm Jr 741-8174 B4 Schmitt Brian W 385-4396
Seymour Shell Oll Co gas sta 948-9835 5 Clark Eug 🏽	equip & sups 821-5582 Bon Development Co (Oldfield	2 Gillespie Robt	B5 Laporta B6 Ball
POPLAR LA BEGINS	Equipment Co) truck terminals	3 Geiger D 4 Watson Geo C Rev 741-4648	B7 Belton Myra
B City Fire Dept (Eng Co No 2) 352-2302	821-5582 Barry's Tire Service auto body repr	5835 Apartments 1 Grow Randy	B8★Freland Deborah B9 Gilley
City Fire Dept (Ladder Co No 14)	821-6722	2 Hendricks	Bl0 Vacant
CON RAIL UNDERPASS 10 Butscha A & E Co sht mtl wkrs	431 Trans Continental Sys Inc trucking 821-4774	3⊭Loze Randy 4 Adams Mark 741-0413	5899 Apartments Al*Hubbs
761-1919	434 Allegheny Freight Lines Inc trucking	5838 Apartments	A2≢Chapman V
MARKET PL BEGINS LONGVIEW INTERSECTS	761-7550 435 Oldfield Rental Equipment 821-5582	l*Austin J 741-3964 2 Linville D	A3mtHarper V A5 Locey
PADDOCK RD INTERSECTS	436 J-Weld steel fabricators 761-8685	3 Bahr Penny Y	A6★Leonard D
131	440 Great Coastal Express trucking 821-3311	4 Sharp Lester V 5844 Apartments	A7 Rothweiler Eric 923-1336 A8 Dobbins Mary A 385-7299
EYMOUR AV W (CARTHAGE)	580 E & J Truck Serv Inc parking lot	1 Conroy Mark 385-8270	A9 Bryant
FROM 7100 VINE WEST	581 Vacant	2 Ervin 3★Smith A	13
ZIP CODE 45216	588 Tri City Tank Wash Inc 761-9680 MILL CREEK BRIDGE	4 Egbers Robt A 741-7544	SHAFFER AV (WESTWOOD)-FROM
Apartments 1 Watt Mary	620 Armbruster Fred L @ 821-4883	5845 Apartments 1★Burnett	3131 BRACKEN WOODS LA WEST AND NORTHWEST
2 Shouse Irene J Mrs	644 Harris Edw S @	2 Kropfeld	
3 Barrow Myrtle M Mrs 761-3516 4 Brickweg David 761-5772	726★Taylor Scott 761-6568 732 Rumpke Robt H ⊕ 821-4540	3 Sutton 4 Bowery	ZIP CODE 45211 2668 Apartments
FREET CONTINUED	738 Taylor Robt Jr @	5848 Apartments	1 x Lay Wm B 481-8218
Baumgartner Helen E Mrs 761-6884 Reel Pro Workshop recording studio	742 Burdsall Jos @ 821-0180 746 Brinck Delbert H @ 761-2089	1 Guertín K 385-5779 2★Mc Partland E A 741-1962	2★Scott J L 3★Gibson D M
831-4669	754 Wells Robt W @ 761-1256	3 Schoumacher	4 ★ Carraher L
Cadle Roger L © 761-0910 Rigney Christine Mrs ©	758 Lindsey Howard @ 797 Clements Franklin V @ 821-6797	4 Burns Michl L 741-0944 5849 Apartments	2670 Apartments 1 Lucas Matt 481-9098
Wheeler Chester 821-9206	800 Monahan Nola K Mrs @ 821-1872	1mGaguard M	2 Schmid Frazer
★Wesley Pamela 948-8424	801 Fletcher Joseph E @	2★Walker Denton 741-9636	3 Allen Carls
FAIR PARK AV INTERSECTS	811 Phillips B 821-4531	3#Stewart J	4 Schmid G 481-3736

Carthage Court

1989

		71	★ NEW NEIGHBO
96 AROTHERS ST (MADISONVILLE)	BUDD BEGINS 640 Custom Forging Inc blacksmith	1118 Ritchie Paula R 244-6646 1119 Vacant	6121 Horn Margt E Mrs @ 681-3693 6125 Gould John G @ 541-6272
FROM 4700 PEABODY AV EAST	241-3848 656 Devou V N Supply Co The mach sup	1120 Metz Mark @ 251-6520	6129 Back James E Jr @ 542-3659
ZIP CODE 45227	241-3549	1124 Wagner Ronald H @ 471-8456 1127 Smith Edw J @	NORTH BEND RD INTERSECTS 6220 Goulandris John A @ 681-8413
708 Vacant 718 Bowers Trucking 561-7714	705 Vacant 707 Dover Elevators Co (Ofc) 241-6000	1133 Haverkos Dore L 251-0285 Burger Paul H 921-2362	6223 Soward Timothy E 541-6531
Bowers John B 561-7714	W 7TH ST INTERSECTS	1134 Robinson Rosella H Mrs @ 251-4086	6224★Kramer S L 681-3956 6225 Ebbeler Robt E ❷ 681-3853
722 Vacant 724 Vacant	709 Skeffingtons Formal Wear annex 711 Skeffington's Formal Wear 621-3004	1135 Casey Russell E @ 1137 Dolan B M @ 921-3510	6229 Pourlous Fred S 6232 Vacant
730≢Huff J M 561-7676 732 French Tracy 561-1680	134	GLENWAY AV INTERSECTS (NOT OPEN BETWEEN GLENWAY	6233 Waller Freda ©
300 Amison Doreen 271-0380	CARRAHEN AV (BOND HILL)	ÁV	6234 Kriegel Myrtle C 541-4237 6237 Hymel Brian © 542-8732
310 Arthur Electric Co contr 271-8452 Aspec Product Development Corp	FROM 5500 READING RD EAST	AND 1216 CARSON AV) 1216 Vanover Geo F © 251-4573	6238 Hedges Donna E @ 541-8418 6241 Vacant
plastic molds 561-9923 WHETSEL AV INTERSECTS	ZIP CODE 45237 1710 Werst Esther C © 242-8558	1218 Hagy Loretta M Mrs @ 471-6485	6242 Coon Thes @ 542-1493
	Barnett Mark	1222 Clance Wm @ 921-2681 1226★Bunger Ken M 921-3092	6244 Mc Guinness Edw B @ 541-6806 *Hawkins Steven 541-1588
ARPATHIA AV (PLEASANT	1711 Stuckert Nancy Mrs 641-0014 ★Ware P A ❸	1228 Bedinghaus Steph F @ 251-4236	6245 Ferris Timothy
RIDGE)-FROM 5500 LESTER RD	1712 Vacant	1230 Richmond David A @ 921-1143 1232 Allen Edw @ 251-0560	Fischer Douglas 6247 Hawley Christopher L © 541-4509 6248 Nadler Wm © 681-9290
EAST	1715 Owen Arth F @ 242-9528 Owen Elaine Mrs med records	1233 Morris 1234 Miller Louis H @ 251-3450	6248 Nadler Wm © 681-9290 6252 Ragossi Edgar
ZIP CODE 45213	consultant 242-3571	1236 Grimes Russell @ 251-3708	6254 Stallman Emma K 🛭 541-2354
330 Ambassador South Nursing Home 631-1310	1716 m Owens L E 1717 Owen Frances E Mrs © 242-9528	1237★Orsini C © 47 1-1538 1238 Vacant	6256 Morgan David N © 542-8661 6257 Hoeweler Laura C Mrs © 541-1306
	1718 Baldwin Lucille @ 242-4282	MAYFIELD AV BEGINS	6261 Shea James M @ 541-6897
ARPENTER ST (RIVERSIDE) 71	1719★Dangerfield Darlene 1722 Harrison Irene ❷ 242-1155	1300 Colley Terrence K @ 251-0588 1310 Soldano John B @ 471-9354	6284 Wehrmeister Jill A @ 681-7281 6285 Trammell Ben H @ 541-3530
FROM OHIO RIVER NORTH INTERSECTING 3416 SOUTHSIDE	Scott Wilma D 242-4644 1723 Solomon Lottie B @ 242-7284		6268 Arata James L @ 542-8433
AV	1727 Coleman Gerald E Jr 242-1884	CARTHAGE CT -FROM 2250	No Return 6269 Baird Shirley B Mrs @ 681-7752
ZIP CODE 45204	1728 Brown Pearlie M Mrs @ 242-0217 1731 Michaux Thos H @ 641-3933	SEYMOUR AV SOUTHEAST (CONTINUATION OF CARTHAGE	6274 Linhardt Frank A @ 541-2028
MISSISSIPPI INTERSECTS	★Mason M B 242-1494	(CONTINUATION OF CARTHAGE AV NORWOOD)	6275 Sikic Adrian @ 542-6438 6278 Kascner Keith @
C S X TRANS CROSSES	CARRAHEN CT BEGINS 1734★Phillips Mary	ZIP CODE 45212	6280 Hartman Ruth Mrs 541-4554
168	1735 Mc Dade Carrie W Mrs 242-6050	5913 Vacant	Kauermann Marie L Mrs @ 681-1855
ARPLIN PL (AVONDALE)-FROM 3230 HARVEY AV EAST	Marchbanks Fannie L Mrs 242-9033	5916 Allsion Josephine D 531-6953 5917 Hafle Peter J &	6281 Wingard Cleon J @ 541-9353
	1736★Pride G	5923 Cooper Karen	6282 Motz Gary 681-5842 PEASLEE AV ENDS
ZIP CODE 45229 DI Henderson Walter	1739 Watkins 1740 Davis Emma L Mrs © 242-5645	5924*Daugherty Janice A 351-2592 Rear Wathan Ruth	6283 Willenborg Louise B Mrs 541-7607 6287 Snyder John L 542-6020
★Parker Willa D	1741 Vacant	5927 Vacant	6300 Hood Robt W 681-8922
02 Langford Ernest 961-2891 Hyneman Carol J Mrs 281-3911	1743 Brantley Alverta L 641-1446 1746 Rogers Evelyn Mrs	5930 Vacant 5936 Smith Electrochemical Co platers	6301 No Return 6304 Huesken Timothy J © 542-6810
03 Warren Emery 559-0213 ★Ford Cheryl	★ Noels Tom	351-7227	6307 Chadwick Alma J Mrs @ 541-5475
34 Washington Dorothy 281-2417	1747 Blanchard B Williams Leroy Jr ©	5938 Ral Partha Enterprises Inc 631-7335 5951 Vacant	6308 Kippenbrock Albert F @ 541-0137 6311 Osterbrocks Shirley M Mrs 681-0322
Blackshear Barton *Batton Minette	1750 Milton Eloise D Mrs 242-6854	LANGDON FARM RD	6312#Statt Paul E @ 681-6106
05 Anderson Jacqueline H 281-6926	Weatherspoon Johnny 242-6138 1754★Gladden Sarah ©	INTERSECTS	HARBESON AV INTERSECTS 6403★Roat Steph © 541-6770
06±Whit∏eid Fred ★Haggard B	Strickland NEWFIELD AV INTERSECTS	CARY AV (COLLEGE HILL)-FROM	6408 Thurman Wm M @ 542-1988
07 Colbert Linda 559-0735		1700 CEDAR AV NORTH	6409 Artlay Consulting Techniques mamt consit 542-7455
★Henderson Shirley ★Jones Audrey M	CARRAHEN CT -FROM 1731	ZIP CODE 45224	Layman Arth E @ 542-7455 6417 Pieper Fred C @ 541-9029
08#Harris Bridgette	CARRAHEN AV SOUTH	5902 Apartments	6418 Wirtle Chas @ 881-3222
★Wilson Carmella 09 Mc Kee Obbie L 751-5123	ZIP CODE 45237	1 Hard Donald 2 Robinson Anna M 541-1337	BIRCHWOOD AV ENDS 6420 Fisk Maurice D @ 541-4410
11 Browning Frances L 221-4213	5410 Smith Earl G Jr Rev @ 641-2028	3★Penney Edgar L 542-9158 4★Baker J W 542-1111	6423★Vockell D J
12 Herring Henry © 961-3324 14 Gray Matthew L @ 281-0755	5411*Turner Mark A 242-2050 5414*Taylor Aaron 242-1265	4★Baker J W 542-1111 5904 Apartments	6427 Trunnel Phyllis T Mrs © 681-2966 Tilson Lyn 681-1184
15 Wade Lucille P Mrs @ 861-5495 16 Brown Gardner 281-0667	5415 Vacant	1 Newman Edith Mrs 681-1504	6435 Miller Fred Mrs
19 Russell Cheryl L	5418 Sherman S Les @ 641-3156 5419 Franklin Cecil M @ 242-9408	2 Forbes Clara M Mrs 541-1175 3 Vacant	6436 Kress Judith A Mrs © 681-5161 6437★Messmore Robt J 542-6816
20★Cowans Ludie © 21 Robinson Eug © 281-2613	70	4 Breaker Gladys 541-5613 5908 Corbett Edna J Mrs 681-1862	6439 Wetzel Harold P @ 681-6387
23 Walker Rena B Mrs @ 281-1797	CARREL ST (COLUMBIA)-FROM	5911 Apartments	
24 Davis Ida Mrs © 751-0082 26 Jordan Morris A	4018 KELLOGG AV NORTHEAST	1 Couples Hazel M Mrs 681-0618 2 Gerros Bessie Mrs 542-0429	CASEY DR -FROM 4694 ASHTREE
Jordan Eddle @ 221-8659	ZIP CODE 45226	3 Renner Thelma S 681-4269	DR NORTH
27 Wiley Sarah Mrs © 221-1086 29 Anderson Jacqueline E	217 Kelly Robt Construction genl contr 871-3485	4 Wilson Roger A 541-3883 5914 Apartments	ZIP CODE 45223 1701-29 Ashwood Apartments 541-3000
30 Guin Eleanor G Mrs @ 221-4795	Ware Robt K	1 Hadley Sally 541-5016	101a±O'Bannon C E
32 North Louise @ 221-1768 33#Carter Daryl A @ 861-7066	HOLBROOK AV ENDS 227≉Edwards Lawrence	2 Shinkle Herbert L 681-4791 3 Barton Pauline 681-3423	102a Lee Carolyn Mrs 541-0199 103a Glenn Jackie Mrs
34 Vacant ALAMEDA PL INTERSECTS	230 Vacant	4 Boggs Timothy 681-3824	104a Mc Intire Gregory
36 Hampton Frank D @ 221-5789	234 Harding Arlus 321-5031 DUMONT INTERSECTS	5917 Apartments 1 Cirrincione Gertrude T 541-6760	201a Singleton 202a★Dixon Cath 542-4029
38 Sherrill 39 Orso	CON RAIL CROSSES	2 Brichler Martha M Mrs 541-6049	203a Vacant
40 Kelly Harold Ø 221-3783	164	3 Stegeman 4 Gill Mark L	204 Warner Florence E 542-8988 1703 Ashwood Apartments
Tripp Will 961-0061 41 Carlton Paul 281-5876	247 N-Ren Corporation (Stge) PFAFF AL ENDS	5923 Apartments 1 Walters	101b Vacant 102b★Hail Reginald
43 Smith Sammie L @ 881-4304	270 Goodman Freda S Mrs 🛮	2 Moses Keith B 541-8411	103b Colbert Eloise 542-5870
45 Burns Howard @ 47 Henderson Willa M Mrs @ 861-7649	Dunn Clarence E 321-4177 276 Moore James	3★Balmer Geraldine L 542-3862 4 Spangler John K 541-3778	104b Vacant 201b Vacant
47% Golden Arlethia W Mrs © 281-0708 48 Roper Louis © 221-6074	278 Clark Morton 871-0835	5927 Apartments	202b Harris Roberta
noper House The step down halfway	Pierson Candy AIRPORT RD INTERSECTS	1 Miller Helen C 2 Bosco Benedict J 541-4070	203b Davis Georgia 204b Vacant
hse 221-1311 49 Romine Sell ❷ 751-6739		3 Clayton	1705 Ashwood Apartments 101c Samples James 591-0370
50 Vacant	CARSON AV (PRICE HILL)-FROM	4 Craver C MARLOWE AV ENDS	102c Weary Theola 452-0518
51 Myrick Cleveland @ 751-6367 52 Vacant	3700 WARSAW AV NORTH	6011 No Return 6013 Mc Donald Timothy @ 681-0951	103c Vacant 104c Clifton Clifford
564 Jones Robt E 281-1639	ZIP_CODE_45205	6015 No Return	201c Lewis Raymond
READING RD INTERSECTS	1019 Finke Edw F @ 471-9445 1020 Saint Lawrence Parish Sch 921-4996	6024 Hoover Douglas 541-3186 6025 Perfected Colour color film prints	202c≭Johnson J 203c Vacant
CARR ST -FROM 1100 MEHRING	1021 Allen Harold S @	542-9550	204c Peerson Nettie
WAY NORTH	1023 Krekeler Thos F 471-2095 1025 Lighthouse Renewal Center 471-7619	Stueve Donn H © 542-9550 6028 Dennis Rachel	1707 Ashwood Apartments 101d Jackson Lillie
ZIP CODE 45203	LA CLEDE AV INTERSECTS	6030 Lee Dorothy C Mrs @ 681-0662	102d Annis Audrey
504 Therm-Tec Destruction Serv Of Ohio	1104 Trentman Loretta M Mrs @ 921-0691	6031 Croucher Gerald H 542-9176 6032 Rahn Richd F @ 541-6184	103d Vacant 104d Cowan Bertha 681-7703
incinerator 651-5070 565 Belmer H Company wire goods mfrs	Bradley Eliz Mrs 921-8593	6035 Melzner Douglas W	201d Rusher Diane 542-4938
491-9041	1105 Smith Estle H @ 921-3501 1109 Lee Vickie L Mrs @	6037 Stevens John W @ 542-5443 6049 Stringer S 542-2015	202d Vacant 203d Clark Caronetta 542-8485
W 6TH ST INTERSECTS	1110 Smith Gary H 471-5208	6053 ★ Girten Paul W Jr @ 681-2803 6055 ★ Murrison Peter W @ 541-8445	204d Vacant
(NOT OPEN PERSON	1111 Golay Edwin H 251-7614 1114★Sencewald Mark	ELKTON PL ÉNDS	1709 Ashwood Apartments 101e Hudson Carolyn 542-8219
(NOT OPEN BETWEEN 513 & 640) CONRAIL UNDERPASS	★King Harold 1115 Vacant	6103 Paddock Marcelle M Mrs @ 542-0709 6109 Merz Theo P @ 542-6080	102e Searles Elane 681-0413 103e Ghee Evelyn 541-3669
C S X CROSSES			

<u>TP</u> -

1989

Langdon Farm Road

LAKEVIEW ST-Contd	2 Pinkston Reginald		3 Braizle	4≢Darrow John P 531-2064
325 Shaw Wm J 662-2188	3★Brooks Harold		4 George Etta Mrs 531-2934	5 Vacant
327 Buschbacher Anthony	4≠Pittman Zachery	1860	Hillcrest Garden Apts	6 Sims
3329 No Return	5 Vacant		1≢Claire Robt 841-9268 2 Thurlkill Emestine 731-7271	1919 Hillcrest Garden Apts 1 Scott
3335 Stephans Joan 3337 Vacant	6★Wella Kimberly MULBERRY ST INTERSECTS		3 No Return	2 Vacant
3337 Vacant 3339 Mitsos Constantine N Rev 661-6439	1905 Apartments		4 Eyler Melvin P 351-8320	3 ★ Kirk
3341 Ware Mary E Mrs 661-7913	1 Lee Olane		5 Francisco	4 Thomas
	2 Vacant		6 Ross J 731-0962 7★Deal Kevin 351-5612	5 Brazile 6 Vacant
4'	•	R 1RAA	7mDeai Kevin 351-5612 Hillcrest Garden Apts	6 Vacant 1920 Hillcrest Garden Apts
LAKEWOOD AV (CORRYVILLE) FROM 3135 JEFFERSON AV WEST	PEETE INTERSECTS	~ 1000	1 Adams	1 Tucker Jos 631-5449
PROM 3130 DEFFERSON AV W231	MULBERRY INTERSECTS		2 Sherman	2 Vacant
ZIP CODE 45220	GOETHE INTERSECTS		3 Harris Jimmie L 731-3823	3 Pride
BISHOP INTERSECTS	DORSEY INTERSECTS		4 Brown 5 Alfred	4 Gray
8	17		8 Smith	5 Armstrong 6★Mc Creary Lynn
LAMBERT PL (MT LOCKOUT)	LANGDON FARM RD (PLEASANT	1870	Hillcrest Garden Apts	1922 Hillcrest Garden Ants
-FROM 1 BLK WEST OF 1001 OMAR PL EAST	RIDGE)-FROM 6900 READING RD		1 Wilder	1 Singleton 2 Iacouitti Lewis 351-5481
OMAR PL EAST	EAST		2 Hunter	2 Iacouitti Lewis 351-5481
ZIP CODE 45208	ZIP CODE 45237		3 Johnson Willa 4★Wilson J 531-7530	3 Ingram Phyllis 4 Fulton Wm N 631-4012
3953 Kennedy James J @ 871-9481	1800 Allen Nancy J 631-0271		5 Wilfong	5 Clack
3253 Kennedy James J @ 871-9481 3256 Glueck James J 871-8636	1800 Allen Nancy J 631-0271 1802±Early A D 631-1434		6★Carter Lorna 531-8559	6 Jackson
3267 *Raabe Tony 871-9491 3260 Mc Lellan Margt G Mrs © 321-0309 3261 Roberts Carl J © 871-2981 3264 Gianis John T © 321-8197	1804 Hillcrest Garden Apartments 1 Mayes Irine 531-1537	1872	Hillcrest Garden Apts	1924 Vacant
3260 Mc Lellan Margt G Mrs @ 321-0309	1 Mayes Irine 531-1537 2 Johnson Edna		1 Vacant 2 Vacant	1926 Gray Donna M 351-5207 1931 Hillcrest Garden Apts (Annex)
3264 Gianis John T @ 321-8107	2 Johnson Edna 3 Ollver Ruth 731-3971		3 Brown Ernestine Mrs 396-6487	Hillcrest Garden Apartments
3265 Beirne Sandra K Mrs © 871-5289	4 Norman Dolores A 731-8152		4 Martin Wayne C 351-1174	731-7700
OMAR PL BEGINS	1806 Hillcrest Garden Apartments		5 Mohamoud Djamel 531-8791	1935 Hillcrest Garden Apts 1 Winkler Emil M 351-0609
3302 Strietmann Geo G @ 871-9547	Bemt Vacant	1054	6 Sherman Glen Hillcrest Garden Apts	1 Winkler Emil M 351-0609
3303 Heldman Paul W @ 871-1278	1 Brown Earl Rev 631-1651 2 Lewis	1874	Hillcrest Garden Apts 1 Corn Paul 351-4021	2 Vacant 3 Marcus Barry S 351-2914
3308 Donovan Jos B @ 321-1023 3307 Laurence J M 321-8070	2 Lewis 3 Vacant		2 Mincey Clinton	4 Vacant
3309 Edwards David S @ 871-9148	4 Mitchell		3 Gray	1936 Hillcrest Garden Apts 1 Herald Raymond 731-1029
3310★Brodbeck Robt T © 871-3720	5★Harris Lena 731-5120		4 Carr	1 Herald Raymond 731-1029
3311★Mc Nett Richd D © 871-6596 3312 Douglas Robt © 321-5637	6 Vacant		5★Harner Beth 631-6712	2 Early 3★Lawrence S A
3312 Douglas Robt © 321-5637 3313 Compston John J © 321-1112	1808 Hillcrest Garden Apts 1 Webb	1979	6 Vacant Hillcrest Garden Apts	owlawrence o A 4±Jones Jo A
3315 Daniel Bruce J @ 871-5338	2 Cantrell Robt B 531-8380		1 Vacant	RHODE ISLAND INTERSECTS
3315 Daniel Bruce J © 871-5338 3316★Cavanaugh Brian © 321-7795 3317★Miller J Michl © 321-7622	3★Trice J		2 Chambers D A 631-4732	1960 Sheffield Wilmond B 731-6135
3317★Miller J Michl 321-7622	4 Derdan Kenneth		3 Turner Victor 351-1659	1961 Vacant
3318★Wilkens Shaun ♥ 321-0909	5#Johnson Robin		4 Barnes Jas 631-6069	1962 Mitchell Amanda 1963 Lauzon Pauline
3320 Van Ausdall Chot © 871-6153 3325 Mink Mitchell © 321-9342	6≠Richards Anthony 1816 Hillcrest Garden Apts		5 Parker 6#Seav K M 396-6288	SEYMOUR AV INTERSECTS
3329 Wu Virginia L Mrs @ 871-5971	Bamt*Donegly Irvin	1882	6±Seay K M 396-6288 Hillcrest Garden Apts	EAGLE CT BEGINS
3332 Eby Clyde R @ 871-8926	1 Taylor		1★Allen Horrace	2020 Norwood Auto Mart used auto sis
HERSCHEL AV INTERSECTS	2 Turner		2⊭Clemon Floyd	351-2600
10	3 Baldwin Richd		3 Green Marvin T 631-4421	2150 Fenton Rigging Co 631-5500
LAMBSTON ST (CUMMINSVILLE)	3 4 Vacant 5 Rivera		4★Roberson Gregory 396-6292 5 Vacant	2160 Detzel Construction genl contrs 631-3100
FROM 4416 COLERAIN AV	6 Brown		6 Wilson	
NORTHEAST	1818 Hillcrest Garden Apts	1884	Hillcrest Garden Apts	122
	1 Tidwell Christine 531-6882 2 Harper O E 731-8538		1 Phillips Vinnie	PENN CENTRAL CROSSES
ZIP CODE 45223	2 Harper O E 731-8538		2 Summerlin 3 Sebastain	WIEHE RD BEGINS 2200 Big John's Food Mart 351-1236
WASHBURN ENDS	3 Vacant 4 Hall Terry 631-5877		3 Sebastain 4 Finn	2200 Big John's Food Mart 351-1236 2204 Valet Cleaners 531-9559
5	. 4 Hall Terry 631-5877 5★Lyles S R 841-9186		5 Vacant	2205 Barrows Corporation sign patrs
LANDON CT (AVONDALE)-FROM	6 Mc Clendon		6±Joseph G S 731-7543	731-6000
3400 BURNET AV EAST	1820 Hillcrest Garden Apts	1886	Hillcrest Garden Apts	2210 Vacant
71D CODE 45000	1 Vacant 2 Redell Fred W 531-2053	Bsmt	Allen	2212 Schuster's Inn restr 631-1331 Schuster Enterprises mfr rep
ZIP CODE 45229 23 Vacant	2 Redell Fred w 531-2053 3 Ponder Susan		1 Hogan E V 531-0926 2 Miller Lisa 531-6752	631-1331
27 Vacant	4 Vacant		3 Vega	2214 Whitis Eva 351-0734
28 Grover H H Mrs	5★Williams Jas E		3 Vega 4 Smith Floyd 831-9702	Chitwood Dwain
29 Hull H H	6 Vacant	1888	Vacant	2217 Muller Industries Inc industrial
30 Roland Jackie Mrs 221-1836 31★Williams A	1822 Hillcrest Garden Apts 1 Vacant	1890	Williams Herbert G Early Eric	finishes 351-7300 2218 Vacant
#Smith Mark	1 vacant 2*Bailey H E 631-1385	1894	Walton Deondra 631-5886	2222 Vacant
★ Weaver Charles	3★Holloway T	1897	Hillcrest Garden Apts	2224 Orth Clemens G @ 731-5007
32 Crooks Matthew L 961-3756	4 Vacant		1 Gadson	★ Orth James E Jr 731-1249
33 Milton Lillie Mrs 861-5449	1836 Hillcrest Garden Apts		2 Vance John R 351-6147	Walker Ray
34 Anderson Bennie M 751-6529 35 Mitchell M D	1 Vacant 2 Vacant		3 Swafford Jos 4 Cross	FARMDALE RD BEGINS 2226*Jones Bryan
36 Bolden Corrine B 861-7229	3 Takamoto James 731-9395		5 Parrish	2234 Bahr Henry F @ 731-0107
37 Mitchell Lorene Mrs @ 961-5019	4 Vacant		6 Rice	2235 Hilton Davis Co (Div Pmc Inc.)
38±Moore Annie 751-7834	5≉Miller J		Vacant	841-4000
6	. 6 Haynes L 1838 Hillcrest Garden Apts	1901	Dillingham Thos 841-0053 Hillcrest Garden Apts	2238 Jennings Evelyn V Mrs © 531-1029 2242 Camp Leegertha Mrs © 731-8572
LANE AV -FROM 2107 SELIM AV	Bsmt≢Williams Fred 531-6425	1903	ншсгезт Garden Apts 1 Feldhaus Vera J Mrs 731-3644	2246 Peterson Robt ®
EAST	1 Nickels Brent 631-4439		2 Brown	2246 Peterson Robt @ ELBROOK AV BEGINS
	2 Rodgers		3 Harrison Norflee D Rev 531-7537	2316 Davis Arlo J @ 731-5219
ZIP CODE 45214	3★Tyus D E 531-8766		4★Harrison Robt	MAYFLOWER AV BEGINS
1653 Olding Mildred C Mrs @ 471-8649	4 Boyd 5 Sandman		5★Denson R 6 Thompson Florence 531-8094	2324 Maher Donald © 351-2816 2344 Cunningham Reida M © 731-5878
	6 Jackson	1910	Mc Cloud Thos J	2344 Cunningnam Reida at @ 101-0015 2345 Hilton Davis Co (Ofc Annex)
LANG ST -FROM 100 E MC MICKEN	1840 Hillcrest Garden Apts	1911	Hillcrest Garden Apts	841-4000
AV NORTHEAST	1 Zeichner Ruth Mrs		1 Vacant	2346 Robbins Lawr D 631-9702
ZIP CODE 45210	2 Miller R John 351-5150		2 Chenault Eula	2348 Barasch Rae E Mrs © 631-8089 2352 Schlueter Edna M Mrs © 731-8352
ZIP CODE 46210 1705 Apartments	3 Johnson M D 731-1844 4 Underwood		3 King Allen 731-5153 4 Vacant	GRACELAND AV BEGINS
26 Brookins Nellie Mrs 579-1716	1844 Cummings R 631-3035	1912	Martin Rav	2360 Tartaglia Arth A 351-1544
27 Kelley Paul 421-3866	1846 Roundtree Albert	1913	Hillcrest Garden Apartments	Warner Roy ◎ 351-1544 2363 Evers John W Jr @ 631-0175
28 Bailey W Ruth Mrs 241-4398	1848 Wooten J 351-1471		1 ★ Daniels	2363 Evers John W Jr @ 631-0175
29★Stokes	1849 Hillcrest Garden Apts		2 Ghantous Issam	2364 Lotz Clayton D ⊚ 631-4779 2372 Zeciski Edw ©
1706 Apartments 751 Baker D 651-0494	1 Belser 2 Howell Charles A @ 631-8496		3 Pope 4 Vacant	2372 Zeciski Edw © 2376 Thomas Charles E ©
751 Baker D 651-0494 752 Jones Hellena	3 Vacant	1916	4 vacant Hillcrest Garden Apts	2380 Allen Sheri 841-1502
753 Davis	4★Cameron P 351-3169		1 Kinder Geneva B Mrs 531-6970	HAMMEL AV BEGINS
1711 Mc Millan O	5 Taylor Aretha M Mrs 531-6751 6 Harris S 531-6608		2 Taylor	2402 Vacant
Phillips K	6 Harris S 531-6608		3 Mackey 4 Bolds Michl V	2406 Copeland Ruby D Mrs @ 631-4655 2410 Lunsford Gregory @ 351-5449
1713 Cox Jason 621-9076 Mc Gill Angela	1850 Henry Charles 1851 Hillcrest Garden Apts		4 Bolds Michl K 5 Allen	VOCEMITE DE REGINS
Mc Gill Angela ★Young Debbie	1≉Dukes P		6 Walker V 351-3260	2450 New Life Outreach Church 631-6781
1715★Freeman Otis 721-1935	2 Mc Kinney Victoria 531-1128	1917	Hillcrest Garden Apts	2405 Greater Cincinnati Employers
E CLIFTON AV INTERSECTS	3 Vacant		1 Vacant	Institute organization 731-2211
1801 Apartments	4★Godby P 631-0520		2 Gilmore Clarence J	ZIP CODE 45212
1 Gray Geo	5 Vacant		3 Kennedy Raymond N 531-9813	2500 Gllardi Matthew J @ 731-8057 2503 Butler Robt
2 Pinkson Reginal 3 Rutherford Johnny L	6 Martell GRAFTON AV ENDS		4 Erkins 5 White	2507 Vacant
4 Rivers Curtis	1852 Means Oberta Mrs		6 Sierra	2511 Bullington Nolan O @ 351-0999
	1854 Simonson Malisa	1918	Hillcrest Garden Apts	2515 Eades Joanne B Mrs @ 351-1933
5★Williams Valerie 579-8403			1 Mac Farland Herbert	2519 Wheeler James R @ 591-1150
5★Williams Valerie 579-8403 6 Vacant	1858 Hillcrest Garden Apts			0500 G-614 M D-L. I. 901 4097
5★Williams Valerie 579-8403	1858 Hillcrest Garden Apts 1 Joseph Golda S Mrs 781-7543 2 Cornelius Lloyd		2 Cobb Lucille 396-7529 3#Hillman Dwight 731-5872	2523 Garfield M Robt Jr 631-4087 2527 Marrone John J @ 631-5917

TP ✓

SEYMOUR AVE 1983

MOTE AT COM		395		1 3
MOUR AV—Contd 5 Pantedos Helen Mrs 631-3175	Flanagan Francis J Rev 119 Hatley James	823 Lynch Jim Mower Service Lynch James G @ 821-1491	1 O'Hara Thos L 542-1118 2 Czanik Robt S 385-4234	Ι'
6 Trembly	Hatley Robt	826 Matre Eliz C Mrs © 821-7497	2 Czanik Robt S 386-4234 3 Czanik Anna Mrs © 741-4350	1 0
7★Rosati N J Apartments	123 Mouch Thos K @ 761-1831 124 Seymour Residence Inc retirement	827 Wright Kath F Mrs ©	4★Brown B	
1★Blasing Bertha M 841-1050	home 821-7665	830★Hall Chas ⊚ 831 Mogle Charles H ⊚ 821-0160	RICHWILL CT BEGINS 5856 Apartments	-
2*Thacker Stella M 531-4485 3 Jones	Miyar Josefina	901 Brinck Goldie L Mrs © 821-2325	1 Adams	1
4 Hackett Thomas J 731-6648	127 Hohlt Wm H ⊚ 821-8376 129 Putteet Moselle C Mrs ⊚ 821-4429	904 Brinck Carl G © 821-4643 907 Siefert Francis A © 761-1938	2 Bhatt Jaglish B 385-4717 3*Joshi Bhupendra H 741-3655	i
5 Rom Julie A 351-8486	Moore Timothy L 821-4914	919 Goller Richd A @	4 Grimes Donald	1
6 Lane C D Apartments	133 Morrison Eleanor R @ 761-1425	923 Huxel Harry J © 821-0834 931 Rains Carl L © 821-3479	5859 Apartments	ΙT
1 Maco Alice M Mrs	135 Knoop Lester M ⊚ 821-7817 VAN KIRK AV INTERSECTS	935 Medley Carl C @ 821-1494	1 Clark Jenny M Mrs 741-4994 2 Vacant	Н
2 Hinyschla Nancy M Mrs 731-8187 3 Vacant	200 Marion Wm H 761-3925 Doyle Nancy	939 Roth Joe 821-9671	3 Bush Bernadette M Mrs 741-4656	_
4*Bazel Cooper A	Campbell S Carol Mrs	Grivois Frank 761-7377 Banks Joseph	4 Bikas Manuel 385-5625 5863 Apartments	i
5*Grubbs D L 351-5292	Vacant	940 Rumpke Bernard J @ 821-7608	1★Raterman John S 741-9513	ı
6 Daniel Stewart N 531-1576 6 Grossman Richd 531-3839	Marion Jerry Rudd James	1005 Weber Edw G © 761-9829 1008 Rumpke Carmel C Mrs © 761-0824	2 Root Debra 385-4336 3★Torry Lynn	İ
Fallon John R 631-1187	203 Hunt Edmund L 821-9494	1009 Cox Phyllis Mrs 821-6022	4 Buck James 741-9847	۱ ۾
Apartments 1 Lewis N J 631-6398	*Claunch Ben 948-1825	1012 Tanner Raymond D ⊚ 821-7439 1013 Mouch Annette E Mrs ⊚ 821-4661	5870 Apartments	디얼
2 Green Marge Mrs 631-5887	208 Leigh Dewey © 821-4163 211 Heizmann Henrietta Mrs 821-2658	1013 Mouch Annette E Mrs © 821-4861 1018 Mc Donald Linda Mrs © 761-9070	1#Ward Charles 2 Bolin	
3 Garnett Delbert 351-4102	Taylor Timothy W	1020 No Return	3★Fry Mary Mrs	Ι,
4 Linemann Christine F Mrs 631-7436 5 Popp Gladys C	215 Coleman Evelyn M Mrs © 761-7056 218 Lux Rodney H © 821-1978	1021 Goodin Paul E © 1027 Hall Charles 821-6475	4★Degen Elaine E 741-8058 5873 Apartments	L
6 Torry Neil A 531-6984	221 Anderson Danl R 761-2220	1032 Winner E B Mrs © 821-0622	1*Dodge J M 741-8935	
Vacant	222 Bender Avery O @ 821-4525	1034 Vacant	1*Dodge J M 741-8935 2 Foster Chris 385-4366	
6 Burnett Wm P 351-4546	Taylor Leona ®	1035 York J H 821-2318 1037 Lo Buono Geo J ⊚ 821-1326	3 Burke Richd E 741-4242 4 Flinner Larry R 385-8302	1944
Apartments 1 Stewart Walton 351-2470	223 Shadoan Boyd F © 821-1113 227 Moran Dorothy M Mrs © 821-8863	1043 Macht Wm A @ 761-3512	.5876 Apartments	1
2 Avers Kath	230 Roots Richd C @ 761-3054	1044 Hinterlong Helen E Mrs ◎ 761-5205	1 Noakes Ronald D 385-8721	l
3 Zimmerer Cathy L 731-7668 4 Hays E J 731-7293	BOAKE AL ENDS 233 Frenck Wm A @ 821-6122	1045 Junker Edwin G © 821-4117 1051 Schuster Peter © 761-9821	2 Hamberg John M 741-7849 3 Matthey Dennis 591-0856	l H
4 Hays E J 731-7293 5 Walker	234 Whitescarver Vernon O @ 761-0988	1051 Schuster Peter © 761-5621 1056 Rumpke Edw H @ 781-2071	4★Donohew Sandra 741-9035	Ι "
6 Shackelford David E 531-5663	ROSEWOOD INTERSECTS	1064 No Return	5877 Apartments	1
Apartments 1 Boseman	237 Mc Coy Cecil L @ 761-5359 241 Carthage Tot Lot (Playground)	1070 Morgan Roy © 761-7582 1076 Wilkinson Carol Mrs © 761-3655	1 Butler Virginia 2 Elsasser Donald W 385-4616	1
1 Boseman 2 Thomas Maynard 351-0402	251 Vacant	TOTO A HINTINGIA CONTOLINIA CO LOT-0000	3 Haegele Charles R Jr 542-5137	ı
3★Gordon Edna V Mrs 631-3617	CHESSIE SYS CROSSES	96	4 Robinson Douglas 385-9136	1
4*Lail Anthony	DILLWARD AV BEGINS 300 Apartments	SHADY LA (HYDE PARK)—FROM 2816 OBSERVATORY AV NORTH	5880 Apartments 1★Baker B	1
5 Hwa Sheyuh 731-2857 6 Moore Melvin 531-5857	1 Earl James A		2*Sumpter S	1
Apartments	2 Doepker Wm	ZIP CODE 45208 3410 Adams Ronald W 871-8611	3 Bernhard 4 No Return	931
1 Vacant 2 Adams James A	3 Shepherd Charles 4 Schlie G	3410 Adams Ronald W 871-8611 3411 Murray Mary C Mrs 321-5157	5881 Apartments	331
3 Steinbergen Wilhelmina Mrs	5 Cundiff Geo A	3414 Darpel Bernerd J © 871-2975	1 Townes	1
351-6105	6 Jacobs Terry	3415 Lamping Ronald C ⊚ 321-3804	2 Vacant 3 Wheeler	i
4 Smith	7 Scherff Glenn E 8 Grippa Scott	3419 Wilson Cecil E ⊚ 871-6634 3423 Vacant	4★Black Karen J 741-8761	E
5 Avery Teresa 6 Vacant	9 Harris J L	ASHMONT AV BEGINS	5886 Apartments	
9 Vacant	10 Duncan B L 821-4112	ASTORIA AV ENDS	1 Beck Irvin W 741-4635 2 Vacant	
1 Angel	11 Thinnes Edw Jr 761-6705 12 Freeman W	165	3 Blank Janet A Mrs 541-6269	
1 Osborne Of Cincinnati photographic laby 841-1300	302 Apariments	SHADYMIST LA -FROM 2630	4 Cullum Richd P 385-2762	ယ
5 Osborne Of Cinti Ofc (Annex)	1 Vacant	KIPLING AV NORTH	5890 Shady Mist Apartments C1 Schlanser	4
2 Karl's Beverage Service beer carry	2 Hauer Judy A Mrs 3 Rutherford Ruth Mrs 761-5961	ZIP CODE 45239	C2+Wehrle David M 385-4431	412
outs 631-4674 5 Cooper & Co Inc 631-6066	4 O'Regan Patrick	5816 Apartments	C3+Onley Michl D 741-9070	
Cooper's Fixery elec razor & watch	304 Roy Lawrence © 761-4894	1 Vacant 2 Lehman Charles B 385-6613	C4*Helton Wayne 385-4348 C5 Henderson Mary J Mrs 385-8345	Erie
repr 631-6226 8 Swifton Sunoco Service 531-9442	306 Roy Ria J Mrs 308 Dillon Jas E ⊚ 948-1513	3 Conner Barbara J 741-7368	C6+Collier Michl A	
4 Cincinnati Merchandise Warehouses	310 Hatter Otis F @	4 Gallagher, Peggy	C7 Nelson Vernon C8★Renfro Michl J 741-8649	æ
· Inc 351-0110	312 Hatter James F ⊚	5817 Apartments 1#Schomaker Christopher R 741-4250	C9 Schroer Russell	
Advance Transportation Systems truckers 531-7755	314 Villani Victor G 761-6804 318 Hammons Thos C ⊚ 761-2737	2 Cooper	5891 Apartments	
Cincinnati Trucking Inc 351-1986	333 General Electric (Aviation Serv	3 Nedderman Mark E 741-7767	1 Vacant 2 Burress Barbara 385-5692	õ
IP CODE 45212	Operation) 948-5000 360 Interstate Motor Freight freight	4 Winfield CHESTERFIELD CT BEGINS	3 Tenkman Laura L 741-9948	Avenue
0 Cincinnati Gardens Inc (Rental Hall) ANGDON FARM RD INTERSECTS	360 Interstate Motor Freight Treight forwarding 761-6200	5824 Apartments	4★Brigance Carol D 741-8680 5895 Apartments	ΙĔ
0 Vacant	408 Herman's Automotive Service	1 Dinsmore Mark 385-8789 2 Pittman Carolyn 385-7130	1 Harter Deborah K 385-8828	
0 Vacant	821-8699 Home Energy Inc coal & wood	3★Buffington Bruce 385-8727	2 Wolher Harold 385-5215	4
ARTHAGE CT BEGINS	hurning htg ava 761-4276	4 De Chemin Michl 385-7130	3 Olszko Mark J 385-2487 4 Fuller Thos D 385-8028	ĺũ
116	415 American Excelsion Co Inc 761-7384	5825 Apartments ne 1 Smith G M 385-5791	5998 Apartments	45208
YMOUR AV E -FROM 7100 VINE	E & J Truck Service Inc truck engit parts & serv 821-4142	2 Holbrook Smith D 741-8199	Bl Mc Graw K L 385-4277	18
AST	Cowden Factory Outlet Store denim	& 3 Vacant	B2*Diers Barbara A 741-6161 B3 No Return	1
IP CODE 45216	casual clo 821-9771	4 Skiles Thelma M 385-1543 5831 Apartments	B4★Zang Sharon J	
Deeg Mary A Mrs	426 Oldfield Equipment Co (Whee) 427 Green Sales Co auto parts 761-4743	1 Dinn W H	B5±Starkey Timothy J 385-5118	1
eymour Shell Oil Co 948-9835 Clark Eug ©	Crocker H S Co Inc (White)	2 Bostick Clyde V 741-9161	B6 Woosley Jesse B7 Ross David 741-7812	I
Vacant	428 Indianhead Truck Lines 761-3266	3 Vacant 4 Zoz Robt W 741-2870	B8 Secrest D	1
OPLAR LA BEGINS	430 Oldfield Equipment Co irrigation equip & sups 821-5582	5835 Apartments	B9#Brooks Guy G 741-4160 B10 Collins Robt E	ı
City Fire Dept (Eng Co No 2) 241-6700 City Fire Dept (Ladder Co No 14)	Matlack Incorporated trucking firm	1 Wilkerson	5899 Apartments	1
ON RAIL UNDERPASS	761-3713	2 Jones Gregg 385-4642 3*Schnur Robt D 741-9194	1 Vecent	1
Butscha A & E Co snt mu wars	431 Warner-Amex Cable Communications 821-5300	4 Vacant	A2 Wilson Arlo Jr 385-9651 A3 Grote James M 385-4606	1
761-1919 MARKET PL BEGINS	434 Allegheny Freight Lines Inc trucking	5838 Apartments 1*Stivers Jeffrey I 741-8402	A4 Centrulla Lawrence E 741-7841	1
ONGVIEW INTERSECTS	761.7550	2 Jahel Patricia 741-4709	A5 Bankemper	1
ADDOCK RD INTERSECTS	Mid American Lines Inc trucking 761-7810	3 Bahr Penny 385-1747 4*Felty Ann 741-8704	A6★Koeller Jeffrey A 385-0215 A7 Lampl Eric H 385-8992	1
131	435 Oldfield Rental Equipment 821-0082	4★Felty Ann 741-8704 5844 Apartments	AR Meekers	ı
YMOUR AV W (CARTHAGE)	49C TWold steel fabricators /01-0900	1 Holt Floyd	A9≠Keller Churies J 741-3878	1
ROM 7100 VINE WEST	440 Intertrax Inc (Georgia Hwy Exp) trucking 948-1130	2≢Buelterman T A 385-4782	. 139	1-7
IP CODE 45216	581 Vacant	3 Kuhns 4★Watkins Diane S 385-1781	SHAFFER AV (WESTWOOD)-FROM	Tel.
Apartments	MILL CREEK BRIDGE	5845 Apartments	3131 BRACKEN WOODS LA WEST AND NORTHWEST	1:-
watt Marv	606 Penrod Douglas F 620 Armbruster Fred L @ 821-4883	1 Vacant	WIN MONTHAME	
Shouse Irene J Mrs	CAA Horrig Rdw S ©	2 Hyland Gil R 591-2056 3 Schiferl Cath R 741-4473	ZIP CODE 45211	2
Barrow Myrtle M Mrs 761-3516	706 Matre Albert A @ 821-0402	4 Boland James A 741-7763	2668 Apartments	믆
PER CANTINIED	732 Rumpke Robt H © 821-4640	5848 Anartments	1 Harris Julius E 661-8827 2 Fisher	3
Douggestner Helen E Mrs 761-6884		1 Vacant	3 Burton	
Cadle Roger L eng © 761-0910 Rigney Christine Mrs © 821-7487	746 Brinck Delbert II @ 101-2003	2 Yates 3 Schomacher	4±Schulz R	13
Shurte Voncile Mrs 821-4515	754 Wells Robt W © 761-1256	4 Vacant	2670 Apartments 1 Vacant	871-
FAIR PARK AV INTERSECTS	797 Clements Franklin V @ 041-0101	5849 Apartments	2 Fraziers	'n
2 Vacant		1 Taylor 2★Schuhmann E	3★Snyder Gary 4★Ables Samuel E	ĭŏ
a T Ves A				
8 Foster Joyce Mrs ⊚		3 Vacant	5 Wuest Rainh G 662-2729	1-
8 Foster Joyce Mrs © Flemming Kevin 4 Clark Richd B © 761-5925 5 Saint Charles Borromeo Catholic	801 Fletcher Joseph E @ 761-4245 811 Hanson Ronald G @ 761-0489 814 Forsker Fredk J @ 761-1511 822 Blessing James P @ 821-7167	3 Vacant 4 Vacant 5855 Apartments	5 Wuest Ralph G 662-2729 2680 Apartments	-8818

Carthage Court

1983

		B	
CARREL ST—Contd AIRPORT RD INTERSECTS	4 Gill Mark L 5923 Apartments	103a Vacant 104a Vacant	204n Murry Blanche M 681-03 1720 Apartments
	1★Saylor Bill	201a Hayes Darlene D 681-2787	101m Nelson Frhat 842.6179
CARSON AV (PRICE HILL)—FROM	2 Hill Donald E 681-7278 3 Schlenker	202a Johnson Andrea 203a Vacant	102m≠Smith Lane 103m Vacant
3700 WARSAW AV NORTH	4 Vacant	204 Warner Florence E 542-8988 1703 Ashwood Apartments	104m Thomas Brantley 201m Vacant
ZIP CODE 45205	5927 Apartments 1 Saylor Lee 681-5870	101b Porter Linda	202m Jenkins Robt 541-8423
1010 Saint Lawrence Pariah School 921-4996	2 Bosco Benedict J 541-4070 3 Mc Daniel Willard G 541-6280	102b Vacant 103b Vacant	203m Singleton Kenneth 204m#Green Geo L
1019 Finke Edw F © 471-9445	4 Schneider Richd E 681-5217	104b Vaulx Winona	1721 Apartments
1021 Allen Harold S © 1023 Krekeler James A 251-5773	MARLOWE AV ENDS 6011 Schabsberle Margt M Mrs ©	201b Vacant 202b King Diana	101o Roberson Brenda 102o Vacant
1025 St Lawrence Parish School (Library)	681-3324 6013 Mc Donald Timothy © 681-0951	203b Vacant 204b Steward Linda 541-5521	103e Vacant 104e Murrall Victor 681-2545
471-7720 LA CLEDE AV INTERSECTS	6015 Horstmeyer Danl	1705 Apartments	2010 Bettis Julia 541-2783
1104 Trentman Loretta M @ 921-0691 Bradley Eliz Mrs 921-8593	6024 Vacant 6025 Childers Doyle E © 681-8088	101c Sample James 102c★Weary Theola 452-0518	2020 Vacant 2030 Bains Dolores
1105 Smith Estle H ⊚	★Stove Ray	103c Vecent 104c Ginandt Wm L 681-6926	2040 Mobley Dollie 1723 Apartments
1109 Overberg Cath E Mrs © 471-9651 1110 Vacant	6028 Sweeney Richd T @ 542-0363 6030 Lee Dorothy C Mrs @ 681-0662	201c Jackson Dolores 542-4679	101p Vacant
1111 Hoover Curtis © 921-1974 Vinup Edwin H © 921-3784	Dunn Leona P 541-7215 6031 Kleemeier Eleanor A © 681-0881	202c Vacant 203c Swain Gene	102p Upshaw Patricia C 541-56 103p Wallace Johnnie 542-6229
1114 Niehaus Marleen	6032 Rahn Richd F © 541-6184	204c Etter Norma	104p★Allgeier David 541-5038
King Charles © 251-1552 1115 Larkin Gerald F 921-5770	6035 Pick David J @ 591-0623 6037 Stevens John W @ 542-5443	1707 Apartments 101d Sheffield Lilly 681-8065	201p Vacant 202p Vacant
Riggs Mary A 244-7046	6049 Pater Mary L Mrs © 542-6059	102d Williams Yvonne	203p Vacant 204p Vacant
1116 Beckroege Robt P ⊚ 1117 Huber Albert A 921-8457	6053 Voegele M Joe © 542-4295 6055 Simpson Steven M © 542-3751	103d Vacant 104d Vacant	1725 Apartments
1118 Brocki Leonard P @ 471-5019	ELKTON PL ENDS	201d Rusher Diane 542-4938 202d Canty Ethel P 591-0080	101q Vacant 102q*Caslleberry F
1119 Allen Clara L Mrs ⊚ 921-2167 1120 Vehr Norman C ⊚ 251-6520	6103 Paddock Marcelle M Mrs © 542-0709 6109 Merz Theo P © 542-6080	203d Clark Caronetta 542-8485	103q Williams Mary
1124 Wagner Ronald H @ 471-8456 1127 Smith Edw J @	6111 Forbes Willis S Jr @ 541-5946 Ficker Frances C 541-6857	204d Vacant 1709 Apartments	104q Vacant 201q Reed Ernest K 542-7323
1133 Burger Paul H ⊚ 921-2362	6119 Hoover Douglas W @ 542-3758	101e Ayers Patricia	202q Vacant
Brewer Mildred M Mrs 471-7578 1134 Robinson Rosella H Mrs @ 251-4086	6121 Horn Margt E Mrs © 681-3693 6125 Gould John G © 541-6272	102e Vacant 108e Knight Loretta B 541-1518	203q Chapman Margt 681-0288 204q Dubose Willie 542-6348
1135 Casev Russell E @	6129 College Hill Community Baptist	104e Robinson	1727 Apartments 101r Mc Near Robt L 681-883
1137 Staffenberg Joseph J ⊚ 921-6575 GLENWAY AV INTERSECTS (NOT OPEN BETWEEN GLENWAY AV	Church 681-0134 Correll James J Rev 681-0134	201e Jordan Geraldine 202e Carr Laverne	102r Vacant
(NOT OPEN BETWEEN GLENWAY AV	NORTH BEND RD INTERSECTS	203e Vacant 204e Vacant	103r Snell Eve 591-0302 104r Rice Charles
AND 1216 CARSON AV) 1216 Vanover Geo F @ 251-4573	6220 Vacant 6223 Socol Geo mírs rep © 542-0205	1711 Apartments	201r Vacant 202r Adkins Denise
1218 Hagy Loretta M Mrs © 471-6485	6224★Brewster Homer © 6225 Ebbeler Robt E ⊚ 681-3853	101f Vacant 102f Elliott Zola 681-1188	203r Ball Gwendolyn 541-8848
1222 Vacant 1226 Seiler Walter V @ 921-0165	6229 Hunt David L @ 541-8187	103f Barron John 104f Jordan Charlotte 542-8368	204r Avery Patricia Mrs 681-8 1729 Apartments
1228 Bedinghaus Donald A @ 251-4236 1230 Richmond David A @ 921-1143	6232 Riesenberger Stanley L @ 541-6436 6233 Waller	201f*Hardin C	101s Vacant
1232 Allen Edw @ 251-0560	6234 Kriegel Otto R @ 541-4237	202f Coley John 681-0672 203f Annis Audrey	102s Crawford Patricia 103s Wilbourn Esther
1233 Eichhold Clara A Mrs @ 471-3702 1234 Miller Louis H @ 251-3450	6237 Green Steph G ⊚ 541-5861 6238 Brewster Ruth L ⊚ 681-3360	204f Lawson Willie B Mrs 542-6029	104s Anderson David
1236 Westendorf Hilds E Mrs © 921-2276	6241 Hoffman Charles D © 541-1117 6242 Mangino Bruce E © 542-6316	1712 Apartments 101g Walker Dolores 542-6294	201s Vacant 202s Foster Karen
1237 Bimmerle Charles F © 921-0535 1238 Flohn Mary C Mrs © 471-2008	6244 Mc Guinness Edw B @ 541-6806	. 102g Vacant	203s Vacant 204s Choate Alice
MAYFIELD AV BEGINS 1300 Colley Terrence K © 251-0588	Vacant 6245 Vacant	103g Vacant 104g Brown Deborah	ZOAB CHORLE ALICE
1300 Colley Terrence R © 251-0000 1310 Soldano John B © 471-9354	Coleman Donald 591-2705	201g Phipps Deborah	CASPER ST -FROM 1866 DENE
. 170	6247 No Return Hawley Christopher L 541-4509	202g Vacant 203g Ballard John N 541-1143	SOUTH
CARTHAGE CT -FROM 2250 SEYMOUR AV SOUTHEAST	Ewald Gary ⊚ 591-1500 6248 Lendler Marc ⊚ 591-0176	204g Jones Daryl 681-2814 1713 Apartments	ZIP CODE 45225
SEYMOUR AV SOUTHEAST (CONTINUATION OF CARTHAGE	6252 Dieckmann Estelle E Mrs @	101h Davis Alfreda 591-0147	BALTIMORE AV INTERSECTS
AV NORWOOD)	541-5296 6254 Stallman Emma K ⊚ 541-2354	102h Simpson Patricia 103h Sims Lydia 542-5249	2589 Sullivan Minnie S 2592 Kidd Lester 921-0485
ZIP CODE 45212	6256 Morgan David N 🕲 542-8661	104h Vacant	2595 Burhoff Bernard J ◎ 471-259 ST LEO PL INTERSECTS
5913 Salah Sam Auto Body Shop 731-6413 5916 Dixon Bill R trucker 531-5755	6257 Hoeweler Fred Mrs © 541-1305 6261 Shea James M © 541-6897	201h Reed Ernestine 202h Washington Yvonne L 681-6608	
5917 Hafle Peter J ⊚	6264 Wilcox Kim J ⊚ 542-9484	203h Butler Francis 204h#Smith Robt	CARS AV (SOUTH CUMMINSVI)
5923 Vacant 5924 Gaylor Terry	6265 Trammell Beni H © 541-3530 6268 Arata James L © 542-8433	1714 Apartments	FROM 2006 DREMAN AV NOI TO HOFFNER
Rear Gaylor Gene	*Boullie A Fawn ⊚ 542-5398 6269 Baird Shirley B Mrs ⊚ 681-7752	101j Benty Ann 102j Robinson	
5927 Gruenemeier David 5930 Vacant	6274 Linhardt Frank A @ 541-2028	103i Harker Judith	ZIP CODE 45223 3697 Davis Ruby L 541-1734
5934 Smith Electrochemical Co platers	6275 Simon Geo P © 681-5056 6278 Schwarz Nicholas C © 681-6308	104j Smith Leo 542-6709 201j Mike Theresa 681-9389	3702 Jones Harold L
351-7227 5936 Smith Electro Chemical (Annex)	6280 Hartman Ruth Mrs 541-4554	202i Rogers Reginia	3703 Arszman Matthew R ⊚ 3704 Daniels Raymond 591-1242
5938 P L Graphics 631-7782 Citadel Miniatures U S 631-0499	Kauermann Marie L Mrs ⊚ 681-1855	203j Hardin Larry mech 541-0995 204j Parson Eliz	3706 Vacant 3707 Mc Collum Joan Mrs © 541-0
Ral Partha Enterprises Inc 631-7335	6281 Wingard Cleon J @ 541-9353	1715 Apartments 101i Webb Emma	3708 Hamant Albert C nimaces @
Manzakk Publishing 631-0419 5951 Vacant	Skogstrom Jalmar A 541-3541 6282*Motz Gary 681-5842	102i Kennedy Diana	541-2074
Vacant	PEASLEE AV ENDS 6283 Arnes Mayme Mrs © 681-1073	103i Bruce Retta N 681-8042 104i Morgan Sharon	3712 Rolland Robt @ 542-0127
LANGDON FARM RD INTERSECTS	Ollson H Scott 542-7370	201i Bolton Yvonne S	3713 Barksdale Mary Mrs
137	6287 White Naida M @ 541-6928	202i Vacant 203i Vacant	
CARY AV (COLLEGE HILL)-FROM	6301 Vierling Rose ©	204i Richards Rechel A 543-8492	3720 League Irvin V @ 541-5620 3721 Hill Wm D @
1700 CEDAR AV NORTH	6304 Huesken Timothy J @ 6307 Chadwick Alma J Mrs @ 541-5475	1716 Apartments 101k Williams Eug	3724 Harrell Sally ©
ZIP CODE 45224	6308 Kippenbrock Albert F © 541-0137	102k Vacant	3725 Rice Wm C 9 841.543
5902 Apartments 1 Hard Donald	6311 De Camp Martha M Mrs @ 541-0548 6312 Hegeman Jacques S @ 541-6986	104k+Cooh W	3727 Slaughter Frank L Mrs © 541-7 3729 Wilson Carrie L Mrs © 541-7 3730 Vacant
2 Rahshulte M G @ 681-8077	HARBESON AV INTERSECTS 6403 Smith Mello R Mrs @ 541-4704	201k Powell Geraldine 541-0302 202k Strickland Desco	3730 Vacant 3733 Vacant 3735 Warren Saml ⊚
3 Edelen John S 4 Moerlein Virginia Mrs 541-5201	 6408 Knoblaugh Armand F	203k Hampton Alice	
5904 Apartments	6409 Layman Arth E @ 542-7455 6417 Pieper Fred C @ 541-9029	204k Moore Claude 451-7137 1717 Ashwood Apts (Community Bldg)	3803 Hudson Savannah B Mrs @
1 Newman Garrett G 681-1504 2 Forbes Clara M Mrs 541-1175	6418 Buchholz Jean S Mrs @ 681-7246	541-3000	3807 Blackman James 3811 Vacant
3 Holste Clifford 681-1825	BIRCHWOOD AV ENDS 6420 Fisk Maurice D 541-4410	1718 Apartments 1011 Mulinde Paul 542-7536	3815 Vacant
4 Breaker Gladys 541-5613 5908 Corbett Edna J Mrs 681-1862	6423 Hoeweler Alma L 541-0982	1021 Faulks Nediker 1031 Johnson Lucy	
5911 Apartments 1 Couples Hazel M Mrs 681-0618	6427 Trunnel James M @ 681-2966 6435 Hirlinger Neola V Mrs @ 541-8398	104l★Howard Amas	3825 Starkey Howard 8 © 541-514 3826 Brinker Joseph B © 541-514 3829 Chenault Harold P © 681-73
2 Gerros Bessie Mrs 542-0429	6436 Kress Harold N @ 681-5161	201] Porter Tony 202] Vacant	3831 Vacant
3 Deffren Jeannette V Mrs 681-1765 4 Mill Max	6437 Lamb Charles P @ 541-8409 6439 Wetzel Harold P @ 681-6387	2031 Padgett David 542-8375	3832 Williams Claude E 3835 Banks Fletcher M Mrs © 54
5914 Apartmente	12:	. 2041 Kellums	3839 Vacant
1 Smith Eva I Mrs 542-1397 2 Shinkle Herbert L 681-4791	CASEY DR FROM 4694 ASHTREE	101n Coley Abdul 542-0239	
3 Philpot Ulus G 681-6289	DR NORTH	102n Coley Anita 542-9479 103n Vacant	POWERS INTERESPONDE F @ 68
4 Ragan John L 541-0301 5917 Apartments	ZIP CODE 45223	104n Willingham Margt	3903 Henkenberns Elmer F © 38 3905 Smith Eddie L @ 542-7335
1 Paner Gus 541-4657	1701-29 Ashwood Apartments 541-3000 101a White Molly	201n Reid Shirley 202n Vacant	3909 Vacant 3923 Knox Arth R ⊚ 681-2092
2 Patterson Kurt F 542-1142	101a White Mony 102a Shelbourn Elzetta	203n Frazier Rens	3923 Khox Arth It C Co. Love

1983

The Williams Directory Co.,

Langdon Farm Road

LANGDON FARM RD—Contd 6 Jardine David R GRAFTON AV ENDS 1852 Hopewell V L 731-7827 1854 Raynes Sylvia M Mrs 351-0846 3 Kennedy Raymond N 531-9813 4 Parara Ora M 841-1474 5 Ne Camp Robt E 531-3609 6 Cross Elwood B Jr 531-4693 Apartments 1804 Haynes Sylvia M Mrs 301-0546 1868 Apartments 1 Joseph Golda S Mrs 731-7543 2 Cornelius Lloyd 3 Hamilton Hanford A 731-1385 4 George Etta Mrs 531-2934 partments Mac Farland Price Marion 531-4817 Anderson Prince W Yuellig Walter G 631-2568 Thomas Marianna Mrs 351-1596 Apartments
1 Cleary Thos W 351-6563
2 Thurkill Ernestine 731-7271
3 Vacant Gibson Apartments
1 Raschman
2 Vacant
3 Vacant
4*Kerns B F 531-6085
5 Vacant
6 Arnold Marvin 531-3564 1919 Marshall Fothergill Frank E 531-1274 Mouldon 7 Mouldon
Apartments
1 Segal Avrum 731-6424
2 Leyrnan Boris 731-3490
3 Neumeister Rick 631-5215
4 Horton Jean D 731-4361
5 Thomas H T
6 Arcuri G S 731-5763
Apartments
1 Brown
2 An Doohui 731-1089
3*Johnson W
4*Morris Vada
5 Vacant 1920 Apartments 1 Tucker Herald Sarah P Mrs 351-8422 Ballinger Erma 351-3238 Mc Day 1870 Apartments
1 Lawson Ruth M Mrs 631-7538
2*Iacovette Tony 351-5481
3 Vacant 3 Vacant 4 Fulton Wm N 631-4012 5 Rogers Doris J 6*Matthews R 6 Vacant
12 Apartments
1 Stross Michl A 731-5180
2 Amini Jamshid 531-3699
3 Brown
4 Moore Wn D
5*Wong Va Chanh
6 Everson Eula M 351-8359 6*Matthews R
Vacant
Stark Geo A 731-9408
Hillcrest Garden Apts (Annex)
1 Hillcrest Garden Apartments
731-7700
Hillcrest Garden Apts (Rental Ofc) 531-6686 531-6868
4 Hillcrest Garden Apta (Annex) 1935 Apartments
1 Winkler Emil M 351-0609
2 Minano Emma M 531-0066
3 Vacant
4*Maines Jonas 1874 Apartments 1 Mason M B 396-7905 1 Mason M B 398-7905 2 Mincey Clinton 3 White Dorothy J 631-5796 4 North Ernest 631-6069 5 Baldwin Ronald 631-5790 6 Smith 44 Maines Jonas
1936 Apartments
1 Evans Dorothy W 631-5440
2 Wiehe Harold A 731-1605
3 Wathe
4 Cook Margt M Mrs
RHODE ISLAND INTERSECTS
1960 Sheffield Wilmond B 731-6135
1961 De Vaux N Leah Mrs 351-0314
1962 Weet James S
1963 Lauzon Pauline
SEYMOUR AV INTERSECTS
EAGLE CT BEGINS
2020 Vacant
2150 Fenton Risging Co 631-5500 1878 Apartments Collins Lula 351-0495 3 Glover
4 Dixson Eug 351-8239
5 Whiteon Billie
6*Whitehead J
1882 Apartments
1 Hogan Ellen V Mrs 531-0926
2 Rashkovsky Solomon 531-8971.
3*Gerwe R A 531-6816
4 Shparberg Max 351-4810
5 Hillman
6 Griff County Cou 2020 Vacant 2150 Fenton Rigging Co 631-5500 2160 Detzel Construction genl contrs 631-3100 5 Hillman 6 Smitson Jim C 841-1287 Apartments 1 Huffman Wanda 731-5655 2 Edwards Bob 731-1468 3 +Gill G 4 Mendelsohn E J 531-3881 4118 Vacant 4118 Vacant James Mary 4120★Fulton Edw L ⊚ 541-2371 4122 Meister Rose C Mrs ⊚ 4124★Stevens Glenna P 4128 Vacant PENN CENTRAL CROSSES WIEHE RD BEGINS 5 Rodriguez Paul J 731-2268 6 Disney T A 351-3804 1886 Apartments 2200 Spinney's Food Shop gro 731-3304 2204 Custom Cleaning Center self serv 731-6288 Apartments
Robinson Joan Mrs
1 Treadway Bessie M Mrs 731-2526
2 Schock Helen L Mrs
3 Franklin
4 Foster Roea L Mrs 841-1216 731-5283 2205 Barrows Corp sign pntrs 731-6000 2210 Miller Omar S 351-4424 2212 Schuster's Inn restr 631-1331 2214 Whitis Eva 2217 Muller Industries Inc varnish mfrs 351-7300 4 Foster Rosa L Mr 1888 Vacant 1890 Williams Herbert G 1892 Beierle Frank W 1894 Carte Curtis 2217 Muller Industries Inc varnish mfrs
351-7300

2218 Vacant
2222 Schuster Richd A 351-3830

2218 Vacant
2222 Schuster Richd A 351-3830

2224 Orth Clemens G ⊚ 731-5007

Winston J A 351-6441

FARMDALE RD BEGINS
2226 Dudley John M 731-0672

2234 Bahr Henry F ⊚ 731-0107

2235 Hilton Davis Chemical Co (Div
Sterling Drug Inc) 841-4000

2238 Jennings Evelyn V Mrs ⊚ 531-1029

2242 Camp Leegertha Mrs ⊚ 731-8572

2246 Peterson Robt ©
ELBROOK AV BEGINS
2316 Davis Arios J ⊚ 731-5219

MAYFLOWER AV BEGINS
2316 Davis Arios J ⊚ 731-5878

2316 Davis Arios J ⊚ 731-5878

2324 Mc Cane Ethel J Mrs ⊚ 631-6733

2324 Mc Cane Ethel J Mrs ⊚ 631-6733

2344 Cunningham Relda M ⊚ 731-5878

2345 Hitton Davis Chem (Ofc Annex)

2346 Stone Wm A 731-7898

2348 Barsach R G 631-8089

2352 Schlueter Melvin F ⊚ 731-8352

2360 Tartsgila Arth A 351-1544

Warner Roy ⊚ 351-7613

2363 Evers Greenhouses 531-3043

Evers John W J F ⊚ 631-0175

2344 Lotz Clayton D ⊚ 631-4779

2372 Zeciski Edw ⊚

2376 Thos Charles E ⊚

2380 Resec Robin 1894 Carte Curtis
1897 Apartments
1 Keck Hubert T 731-2870
2 Vance John R 351-6147
3 Swafford
4 Moran
5 Estrado Stella Mrs 351-1138
6 Harmon Lucille Mrs 351-7583
1899 Mc Eachirn Kim A 631-2830
1801 Carter Margt A Mrs 731-1375
1903 Apartments
1 Feldhaus Louis P 731-3644
2*Carpenter Russell
3 Harrison Norflee D Rev 531-7537
4 Shofman Abram 731-7462
5 Young
6 Thompson 4 Shoiman Aoram 731-7462
5 Young
6 Thompson
1910*Mc Creanor Thos J 531-5726
1911 Apartments
1 Vacant
2 Vacant
3 Martin Louise Mrs 631-0468
4 Sowards Lucille Mrs 351-1258
1912 Marcum Elaine 351-7332
1913 Hillcrest Garden Apartments
1 Henderson Mamie
2 Ghantous Issan 631-0193
3 Coston Annie L Mrs 531-805
4 Johnson Carl M 531-805
1916 Apartments
1 Kinder Wm B 531-6970
2 Delape Anthony F
3 Harmnons Michl 531-3373
4 Pelle Michl 731-2596
5 Mc Millan Vanessa D Mrs 631-5117
6 Brewer Hodge Wilma L Mrs 541-4
4158 Messenger Melvin
Theis Geralt
4155 vacant
Vacant
Vacant
Vacant
4156**Willey John
Junker's Tavern 541-9791
4158 Duds-In-Suds Indry
4159 Patterson Ruby © 2372 Zeciski Edw ⊚
2376 Thos Charles E ⊚
2380 Resecs Robin
Allen Sheri
HAMMEL AV BEGINS
2402 Lesh Ronald J 731-1463
2406 Neugent Timothy
2410 Lunsford Gregory ⊚ 351-5449
YOSEMTTE DR BEGINS
2450 Bardon Associates Inc tanpers 2450 Bardon Associates Inc tanners agt 531-1700 6 Brewer
1917 Apartments
1 Harvey James E
2 Gilmore Clarence J Donald L Insurance Agency 631-2500 2495 Cincinnati Industrial Institute Inc organization 731-2211

ZIP CODE 45212

ZIP CODE 45212

Z500 Gilardi Matthew J © 531-4143

Z503 Farnham Jessie W Mrs © 531-1437

Z507 Pandorf Leah E Mrs © 531-6634

Z511 Bullington Nolan O © 351-0999

Z515 Eades Joanne B Mrs © 351-1933

Z519 Wheeler J Roy © 531-1150

Z523 Rettig James W © 731-1661

Z527 Marrore John J © 631-5917

Z531 Thomas Berryl © 731-8005

Z535 Tucker Fredk D © 731-3334

Z543 Allen Patk J © 351-6785

Allen Mary K © 351-5785

FERNVIEW AV ENDS

Z693 Wilkirson Basil D © 731-4832

Z611 Toennis Dorothy C Mrs © 531-5411

Z615 Krapp Leo F © 351-3202

Z619*Aang Hoyle © 731-8861

Z627 Mabry Stanton L © 731-5887

Z631 Toennis Roger J © 731-834

Z633 Cullen Wrn R © 531-3907

Z637 Battle Lynwood L J © 631-6738

Z655 Monk Earl W 731-0598

Z665 Webster Lorene ©

Z667 Hassebrook Ann E Mrs © 731-5893

TULANE RD ENDS

Z61 Robinson Gary G © 531-7860

Z801 Hodinson Gary G © 531-7860

Z802 Hodinson Gary G © 531-7860

Z803 Hodinson Gary G © 531-7860

Z803 Hodinson Gary G © 531-7860

Z804 Hodinson Ga 4220 Gehring Lawrence ◎ 542-5836
4221 Lucas Rosemary S 541-3501
Vacant
Vacant
Vacunt
Vacunt
Vacunt
Vacunt
Vacunt
Strip Strip Strip Strip Strip
4222 Wright Kenneth R ◎
4223 Hsolway Michl E 541-4484
4224 Washam Vaughn Mrs 541-2012
Washam James E ◎ 542-2464
4225 Thomas Frank E ◎ 542-2464
4225 Thomas Frank E ◎ 542-267
4227 Meister Raymond H ◎ 541-9267
4229 Gettler Dorothy A ◎ 541-7659
4230 Vacant
Vacant
Vacant
4231 Nowell Charles E ◎ 541-0441
4233 Mitchell Judith L
Bradshaw Sandra K Mrs 591-1628
4239 Knifel Harry R ◎
Eastham Eddie L 542-0166
4240 Van Horn Constance 541-4034
4241 Tincher Herman ◎ 642-6867
Sowinski Bernard
4242 Gregory Howard J ◎ 541-7728
4243 Lafferty Joseph ◎ 681-6723
4244 Schentzer Danella Mrs ◎ 681-3336
4245 Neison Arth S ◎ 681-7032
4246 Lacey Harry A ◎ 541-0965
4248 Phillips Lloyd ◎ 681-7205
4250 Hanon Eddie L ◎ 681-9095
4252 Vacant
4253 Metcalf Robt 541-1151 4252 Vacant
4253 Metcalf Robt 541-1151
4254 Sears Floyd ⊚ 591-0132
4255 Klute Robt A ⊚ 541-3506
4256 Green Christine E ⊚
4258 Vacant
4260 Cesart Lumpus 4260 Cooper Lawrence 4262*Carter Kriss A 542-2783 4264 Vacant Hill Dolores 4266 Buchheit Thos E 541-1294 4268 Dugger Maude K Mrs © PULLAN AV INTERSECTS 121 ZIP CODE 45223 4306 Barber Luther J © 681-8079 4310 Vacant 4310 Vacant 4312 Vacant 4314 Mayer Geo H ⊚ 681-6810 Mayer Marie Mrs 541-5708 DONALDSON AV BEGINS 4328 Tipton Jeanette Mrs ⊚ 542-4863 4330 Settles Ronnie E LANGLAND ST (CUMMINSVILLE) FROM B&ORR NORTH INTERSECTING 1540 KNOWLTON Miley Sylvia Mrs 4336 Mohr Richd V ⊚ 681-5282 Miley Sylvia Mrs
4336 Mohr Richd V © 681-5282
4337 Vacant
4339 Simon Joseph F © 681-2634
BEECH HILL AV ENDS
(NOT OPEN BETWEEN BEECH
HILL AV AND GLEN PARKER AV)
GLEN PARKER AV BEGINS
4513 Parker Woods park
4515 Ebert Herbert J © 681-5485
4519 Cormendy Wm A 661-0653
4521*Brown Wm
THOMPSON HEIGHTS AV
INTERSECTS
4529 Gainer Irvin W © 541-6109
(NOT OPEN BET 4529
AND CRAVEN AV ENDS
4550 Reynolds James J © 681-7092
Vacant ZIP CODE 45223
4101 Johnson Myron G & Son Lumber Co
lbr whol 541,9800
MOLINE CT BEGINS
4112 Mid-States Glass C (Side Ent)
KNOWLTON INTERSECTS 1124 Stevens Gienna P
1128 Vacant
1128 Vacant
130 Kramer Robt A ⊚ 681-5186
1130 Kramer Robt A ⊚ 681-5186
1132 Emery Christopher ⊚
1133 No Return
1135 ***Cooper R F 542-3644
1135 ***Cooper R F 542-3644
1136 ***Coovay Thoresa M Mrs 542-5439
1137 Allen Edw ⊚ 542-5633
1138 Gits Helen Mrs
Maddox Mary
1139 Davis Juanita
**Hedger Thos
140 Henderson Mary M Mrs ⊚ 542-7365
1414 Curtis Herbert ⊚
11NGO INTERSECTS
142 Konnagan Russell R ⊚ 541-5008
Caudell Frances
143 Dick Velber L 542-6841
1444 Nuxoll Edw Jr ⊚ 681-4160
145 Herron Daisey Mrs 641-2621
Keel Junious E ⊚ 541-2486
1464 Vacant
1464 Hibbs Marie B Mrs ⊚ 541-3450
Tilley Ronald T 681-2519
149 Suttle David ⊚ 681-5560
Hodge Wilma L Mrs 541-4615
1450 Wainwright Larry
1153**Messenger Melvin 127 LANIUS LA (COLLEGE HILL) SOUTH OF 1361 HILL CREST RD NORTH ZIP CODE 45224 5400 La Boiteaux Outdoor Education Center park 542-2909 Lindholm Karl Lindholm Karl
5435 Book Wilbur R ⊚ 542-2078
5441 Bennett Eliz ⊚
5442 Anderson David S 541-7016
5449 Le Pere Elmer F ⊚ 541-7490
5452 Wing Robt ⊚
54554Johnon Robt L ⊚
HILL CREST RD INTERSECTS LANTANA AV (COLLEGE HILL) FROM 1400 GROESBECK RD NORTH ZIP CODE 45224 5700 Coleman Robt 542-0589 5701 Birchfield James D 5702 Cade Beverly 5703 Vacant 5703 Vacant
5706 Foster Alee © 542-3259
5707 Riffey Horace © 681-0306
5710 Clark Hosea © 542-6243
5711 Coston Charles R © 881-4898
5714 Butler Hanzley © 681-5065
5716 Niedergang Eugenia Mrs © 681-4020
5718 Cokley Lonnie B ©
5719 Clack Daul © 542-3633
5723 Hoehn Milton J © 541-3631
5727 Zellars Marguerite Mrs © 542-0577
Vacant
5730 Bethesda Holy Temple 542-1779
5733 Dunaway Ruby A Mrs © 541-1786
5734 Sanford Roy D © 541-8356 CHASE AV INTERSECTS
4209 Henley John 541-1867
4210 Ingleside Flats apts
1 Hood Ina R 541-2986
2 Hinkle Otto
3 Weigel Carrie E Mrs
4 Summers Gloria Mrs 541-3016
4211 Knotts Harold M @
4213 Leigh Amanda Mrs
Leigh Connie S Mrs 591-1354
4214 Lee Helen @ 542-1693

TP ✓

SEYMOUR AVE 1979

YMOUR AV-Contd	2081 Hern Sam Marine Distributors Inc	7★Bailey Tom	Harrison Bernadette M 321-8615
2 Apse Guntis 631-8720 3 Apartments	boats 731-1072 2085 Hern Sam Marine Distra (Annex)	8*Wibbels Robt J 761-7279 9 Sansone M	ASHMONT AV BEGINS ASTORIA AV ENDS
1 Johns Corol L Mrs 631-0098	2092 Karl's Beverage Service beer carry	10*King Fred 821-2952	IDIORA AV ENDS
2 Travis Eleanor M 3 Ellis Nora A Mrs 531-1569	outs 631-4674 2095 Cooper & Co Inc 631-6066	11≄Eads Jonnie R 12 Vacant	SHADYMIST LA -FROM 2630
4 Franks Ida Mrs 631-0489	Cooper's Fixery elec razor & watch	302 Apartments	KIPLING AV NORTH
5 Kennedy R J 631-1270 6 Vacant	repr 631-6226	1 Sweet Alta M 821-4928	
Douglas Steve Jr 531-2889	2098 Swifton Sunoco Service 531-9442 2174 Cincinnati Merchandise Warehouses	2 Hauer Judy A Mrs 3 Rutherford Ruth Mrs 761-5961	ZIP CODE 45239 5816 Apartments
Apartments	Inc 351-0110	4 Kelso Bessie Mrs 821-0051	1 Venable R A 741-4813
1 Žiegler Dennis C 631-5740 2 Zaretsky Sander 731-0945	Kite & Driscoll Inc food brokers 731-5700	304 Roy Lawrence © 761-4894 306 Roy Wm C	2 Vacant 3≭Gwyn David W
3 Turner	Cincinnati Trucking Inc 351-1986	308★Dillon James 948-1513	4 Brand Linda J 741-4029
4*Shah R C 631-6574 5*Steffy J 631-0399	ZIP CODE 45212 2250 Cincinnati Gardens Inc amusement	310 Hatter Otis F ⊚ 761-1453 312 Hatter James F ⊚	5817 Apartments 1 Linville Bradley
6 Anthony James M 731-4440	731-8300	314 Villani Naomi Mrs © 761-7913	2#Hermes Geo 741-8622
8 Lodge Wm C 351-3864	Midwest Sportservice Inc concessions 731-9652	318 Hammons Thos C @ 761-2737 333 Mack Shirt Corp The mfrs 761-6060	3★Donnelly R
9 Miskevich Vladimir 351-8675 1 Goodpaster Cath C 351-5231	LANGDON FARM RD INTERSECTS	360 Interstate System trucking 761-6200	4 Linville Robt 741-4868 CHESTERFIELD CT BEGINS
Apartments	2270 Garden Auto Sales used auto als 731-4979	408 Herman's Automotive Service 821-8699	5824 Apartments
1★Morgan M 531-0244 2★Mappes Eleanor C 351-1350	2280 Carl's Auto Repair 531-2437	Bain Marie S 948-9422	1 Tojo Pheobe 542-2538 2 Hail Terry 741-4620
3 Wasserman Rose 531-2693	CARTHAGE CT BEGINS	415 American Excelsior Co Inc 761-7384	3 Mc Cane Ronald E 741-4956
4 Ridgway Henrietta B Mrs 731-0009 3 Apartments	2300 Vacant 2375 Cincinnati Gardens Parking Lot	E & J Truck Service Inc truck engine parts & serv 821-4142	4 Vacant 5825 Apartments
1 Simon Ida L 731-6711	2010 Citicalias Gardens Larging 200	Cowden Factory Outlet Store denim &	1 Herrmann L
2 Nuber Charles F 351-7880	116	casual clo 821-9771	2 Niehaus Steve A 542-0318
3 Yother Herschel D 631-8394 4 Nadel Wm	SEYMOUR AV E -FROM 7100 VINE EAST	426 Oldfield Equipment Co (Whee) 427 Green Sales Co auto parts 761-4748	3 Stevenson Robt C 741-4095 4★Holbrook Smith D 741-8199
5 Yunges Frank 351-1064		428 Indianhead Truck Lines 761-3266	5831 Apartments
6 Eichbaum Jack A 531-3125	ZIP CODE 45216 6 Street Mary A Mrs 821.6024	B & P Motor Express Co trucking 761-6336	1 Deffinger David 2★Schneider
OYCE LA BEGINS 4*Boulding A A 731-5250	6 Speeg Mary A Mrs 821-6024 9 Seymour Shell Oil Co 948-9835	430 Oldfield Equipment Co irrigation	3 Van Loveren Harry R 681-0254
sensulding A. A. 731-5250 5 Apartments	15 Clark Eug @	equip & sups 821-5582	4★Winters Leroy 385-4780
1 Seeskin Anna Mrs 731-2167	17 Vacant POPLAR LA BEGINS	431 Crocker H S Co (Whee 4) 821-8682 American Fan-Tire Mate (Plant No	5835 Apartments 1★Peters Erich 385-3662
2 Friedrich Pearl Mrs 631-5174 3 Behan Minnie C Mrs 731-0302	18 City Fire Dept (Eng Co No 2) 241-6700	3) 761-3739	2 Helferich Dennis 385-2715
4 Erdman Dorathea M Mrs 351-0865	City Fire Dept (Ladder Co No 14)	432 L R Distributing Co floor covering tools & access 821-1207	3*Jordan Gregory D 741-8717 4 Press Stuart H 741-4832
5 Stiles	CON RAIL UNDERPASS 110 Butscha A & E Co sht mtl wkrs	434 Bowling Green Express Inc trucking	5838 Apartments
6 Cullen Harry J 351-4260 6 Sandige Buddy A 731-8601	761-1919	761-4922	1 Stivers
8★Baugh Bessie 351-4955	Market PL Begins Longview intersects	Mid American Lines Inc 761-7310 435 Oldfield Rental Equipment 821-5582	2 Dearing Kenneth 741-4983 3 Vacant
9 Radellff Bruce R 531-4158 0 Johnson Belle Mrs 731-3342	OKLAHOMA BEGINS	440 Intertrax Inc (Georgia Hwy Exp)	4 Worrall
1 Sein James H	PADDOCK RD INTERSECTS	trucking 948-1130	5844 Apartments 1*Tinney C
2 Welch Robt H	131	581 Ridgewood Army Weapons Plant (Under Constn) 821-3909	2 Kist Donald E 741-8345
3 Apartments 1★Roberts Randy	SEYMOUR AV W (CARTHAGE)	MILL CREEK BRIDGE	3 Weyrich Michl 542-4132
2★Yohe Virgil L 351-5316	FROM 7100 VINE WEST	606 Sprague Robt J ©	4 Shafer Donald B 385-4724
3 Jessee Magdalene M 631-7207	ZIP CODE 45216	620 Armbruster Fred L © 821-4883 644 Harris Edw S ©	5845 Apartments 1±Conroy C M 385-4636
4 Vacant 5★Tang T 731-7029	7 Apartments	726 Matre Albert A @ 821-6462	2 Hyland Gil R 591-2056
6★Rohman Joseph 631-4973	1 Ball Bob 821-4475 2 Shouse Irene J	732 Rumpke Robt H @ 821-4540 738 Taylor Robt Jr @ 821-1542	3★Bolte Kenneth 741-4483 4★Salmon Dani 741-4872
14★Benford Esther Mrs 531-4325	3 Barrow Myrtle M Mrs 761-3516	742 Roehner Verna M Mrs © 821-5382	5848 Apartments
RHODE ISLANDS AV ENDS Roselawn Park (Entrance)	4 Mc Cann Dorothy M 821-0949	746 Brinck Delbert H @ 761-2089	1 Garber Mark 591-2650
17 Apartments	STREET CONTINÚED 11 Baumgartner Helen E Mrs 761-6884	754 Wells Robt W @ 761-1256 758 Lindsey Howard ®	2±Bingham D 3±Weisgerber David J 385-3359
1 Mathes Clara W Mrs 631-0942	16 Mc Queary Clifford F © 821-4489	797 Clements Franklin V @ 821-6797	4 Fields
2 Sanchis Vernard J 731-2296 3 Siegel Frances L Mrs 731-1634	20 Rigney Christine Mrs @ 821-7487	800 Monahan Frank G © 821-1872 801 Fletcher Joseph E ©	5849 Apartments 1★Glassgow K
4★Gonzalez Denise	★Dane Robt J 761-8621 Shurte Carl L 821-4515	811*Hanson Ronald G 761-0489	2 Abbott
5 Pantedos Helen Mrs 631-3175 6 Swenson L	FAIR PARK AV INTERSECTS	814 Foraker Fredk J © 761-1511	3 Tinney Edw V 741-8042 4★Gardner Rhoda L nurse 741-80
7★Glorius Karen	102 Sneed Christine Mrs 761-7768 108★Foster Frank J ⊚	822 Blessing James P © 821-7167 823 Lynch Jim Mower Service	5855 Apartments
19 Apartments	★Morris Gloria J Mrs 761-3065	Lynch James G @ 821-1491	1 O'Hara Thos L 542-1118
1 Heinz B R 731-3697 2★Kasof E 531-7449	114 Marston Geo 761-6913 ★Proud Howard	826 Matre Eliz C Mrs © 821-7497 827 Wright Reginald N ©	 Bauerle Irma C Mrs 542-7486 Czanik Anna Mrs © 542-6486
3 Vacant	*Proud Howard *Giannini Tim	830±Wilson Wm E ◎ 761-1354	4 Ginn Geo D 542-8663
4 Spigel Fannie H Mrs 631-3785 5 Rom Julie A 351-8486	115 Saint Charles Borromeo Catholic	830★Wilson Wm E ⊚ 761-1354 831 Mogle Charles H ⊚ 821-0160	RICHWILL CT BEGINS
6 Vacant	Church Rectory 821-2971 Flanagan Francis J Rev	901 Brinck Bert © 821-2325 904 Brinck Carl G © 821-4643	5856 Apartments 1 Oder Floyd R
21 Apartments	119 Vacant	907 Siefert Francis A @ 761-1938	2 Phelps Willa M 542-0554
1 Lira B M 2*Hinyschla Nancy Mrs 731-8187	123 Mouch Thos K @ 761-1831	919 Goller Richd A ©	3 Cowie Robt W 591-1969 4★Gardner Vickie
3 Maco Alice M Mrs	124 Clark Richd B © 761-5925 127 Hohlt Wm H © 821-8376	923 Huxel Harry J ⊚ 821-0834 931 Rains Carl L ⊚ 821-3479	5859 Apartments
4 Sucre	129 Putteet Ambrose D @ 821-4429	935 Medley Carl ©	1 Člark Melvin A 741-4994
5 Edwards Charles K 6★Daniel Stewart N 731-7807	Van Zandt Jack T @ 761-5930	939★Mc Hugh Grace 761-4714 940 Rumpke Bernard J ⊚ 821-7608	2 Vacant 3 Bush Bernadette M Mrs 741-46
25 Grossman Richd 531-3839	133 Morrison Eleanor R ⊚ 761-1425 135 Knoop Lester M ⊚ 821-7817	1005 Weber Edw G ◎ 761-9829	4★Bikas M
27 Fallon John R 631-1187	VAN KIRK AV INTERSECTS	1008 Rumpke Carmel C Mrs @ 761-0824	5863 Apartments
29 Apartments 1 Bader Frieda C 351-0649	200 Marion Wm H 948-8922 Mc Lain	1009★Black Harold 761-6498 1012 Tanner Raymond D	1 Vacant 2 Foster
2 Green Oakford E 631-5887	Imwalle Martha Mrs 948-9136	1013 Mouch Annette E Mrs © 821-4661	3 Ruckey Fredk E 741-8065
3 Pomerantz Mollie 531-7489 4★Linemann Christine F Mrs	★Warner R	1018 Mc Donald Linda Mrs © 761-0629 1020 Ries Robt J © 761-3878	4★Rohrer Terri L Mrs 385-4942 5★Hadley
631-7436	★Wagner Roger W 203 Carrier Ruth Mrs 821-9192	1021≠Goodin Paul E ©	5870 Apartments
5 Oakley Lester D 351-8448	★Hunt Edmund L	1027★Dameron James E 821-0696	1 Ward Charles D 2★Gabbard Charlotte J ⊚ 385-4
6 Torry Neil A 531-6984 53★Coxespenlaub Lloyd 731-5846	208 Leigh Dewey © 821-4163 211★Woodall Dwight 761-5241	1032 Winner E B Mrs © 821-0622 1034 Ross Geo H Jr ⊚ 761-8167	3 Stout D J 741-8273
65 Gifford E S 531-8283	215 Coleman Evelyn M Mrs @ 761-7056	1035 Mc Gee Dorothy M Mrs © 821-4266	4 Koehl Edw L 385-1869
67 Apartments	218 Lux Rodney H © 821-1978	1037 Lo Buono Geo J © 821-1326 1043 Macht Wm A © 761-3512	5873 Apartments 1 Fishwick Jeffrey J 385-9425
1 Vacant 2 Vacant	221 Anderson Dan ★Durham Ruth Mrs 821-3332	1044 Hinterlong Helen E Mrs © 761-5205	2 Temming
3 Newland Kathy A 731-7668	222 Bender Avery O 821-4525	Jennings Richd 821-3793	3 Burke Richd E
4★Kay Alvin R 631-7336	Taylor Leona ©	1045 Junker Edwin G ⊚ 821-4117 1051 Schuster Peter ⊚ 761-1982	4★Sandman Gloria R 741-8495 5876 Apartments
5 Vacant 6★Samuel Ray G 351-6825	223 Pendleton Estil B © 761-0829 227 Moran Dorothy M Mrs © 821-8863	1056 Rumpke Edw H © 761-2071	1+Tohon P.I 741-8617
61 Apartments	230 Roots Richd C @ 761-3054	1056 Rumpke Edw H @ 761-2071 1064 Murphy John E @ 761-3945	2 Wittstein Bernetta Mrs 541-64 3 Matthey Dennis 591-0856
1 Slaton James	BOAKE AL ENDS	1070★Morgan Roy © 761-7552	4 Hammond Vivian
2 Thomas Maynard 351-0402 3 De Atley Wayne 731-6877	233 Frerick Wm A @ 821-6122 234 Whitescarver Vernon O @ 761-0988	1076 Wilkinson Carol A Mrs © 761-3655 CITY LIMITS	5877 Apartments
4 Ludwig Thos 351-5427	ROSEWOOD INTERSECTS		1 Butler Virginia 2 Cowell
5*Frederick Dennis 351-7272	237 Mc Coy Cecil L @ 761-5359	SHADY LA (HYDE PARK)—FROM	3 Haegele Charles R Jr 542-513
6 Lemons Albert 351-2294 65 Apartments	251 Vacant CHESSIE SYS CROSSES	2816 OBSERVATORY AV NORTH	4★Felix Michl
1 Vacant	DILLWARD AV BEGINS		5860 Apartments 1 Browning Donald 541-7214
2 Lynn	300 Apartments	ZIP CODE 45208 3410 Magnum Ronald ©	2 Troescher
3 Vacant 4★Jasin David Jr 531-2660	1★Caposela Mike 2★Mc Laughlin Lizabeth A	3411 Murray Mary C Mrs 321-5157	3 Ferria John 741-4493
5 Perricone James P 731-5464	3★Wojciechowski Philip	3414 Darpel Bernard J © 8/1-29/5	4 Wagoner Lee 741-4891 5881 Apartments
6 Vacant	4±Stacey Wm 5±De Remer Gina	3415 Lamping Carl J @ 321-3804 3419 Petro E A @ 871-6634	1 Wainscott Kim 385-2646
069 Vacant			2 Benson

Carthage Court

1979

	7	4	
CARPLIN PL—Contd	276 Powell Robt C ⊚ 321-7740	4 Ragan John L 541-0301	1701-29 Ashwood Apartments 541-3000
Thomas Jessie M Mrs 861-3825	278 Welch D	5917 Apartments	101a White Molly
554+Partridge Eug ®	Dameron Geo W @ 871-8792	1 Paner Gus 541-4657	102a Vacant
*Faulkner Karen	AIRPORT RD INTERSECTS	2 Vacant	103a Glenn Jacqueline
READING RD INTERSECTS		3 Vacant	104a Elliott Wm M Rev
17	CARSON AV (PRICE HILL)—FROM	4 Gill Mark L 5923 Apartments	201a Proffitt Marian Y 202a Vacant
CARR ST —FROM 1100 MEHRING	3700 WARSAW AV NORTH	I★Stadtmiller Elmer	203a≠Marshall Billie
WAY NORTH		2★Gill E	204 Vacant
ZIP CODE 45203	ZIP CODE 45205	3★High James M 681-5216	1703 Ashwood Apartments
	1010 Saint Lawrence Parish School	4 Vacant	101b Reese Janice 591-1784
504 American Process Grinding 721-6060	921-4996	5927 Apartments	102b Tolbert Ronald 681-9242
525 Early & Daniel Co 621-0662	1019 Finke Edw F ⊚ 471-9445	1★Ravenscraft Harold E 542-7461	103b Flynn L
555 Belmer H Company wire gds 241-4341	1021 Allen Harold S ⊚	2 Bosco Benedict J 541-4070	104b Williams P
W 6TH ST INTERSECTS	1023 Krekeler James A 251-5773	3★Mc Daniel Willard G 541-6280	201b Vacant
	1025 Archdiocesan Mission Ofc 921-4495	4★Dillon L	202b≠Neal Sadelia
ZIP CODE 45203	*Porter John E Rev	MARLOWE AV ENDS	203b Lee John
	LA CLEDE AV INTERSECTS	6011 Schababerle Margt M Mrs ⊚	204b★Branson Judy
(NOT OPEN BETWEEN 513 & 640)	1103 Wright Lewis Jr ©	681-3324	1705 Apartments
PENN CENTRAL UNDERPASS	Haller Robt	6013 Mc Donald Timothy 681-0951	101c Carter Harry
CHESSIE SYS CROSSES	1104 Trentman Loretta M © 921-0691	6015 Horstmeier Danl	102c★Shelley Sarah
SOUTHERN RY CROSSES	Bradley Eliz Mrs 921-8593	6024 Selby Ruth A Mrs © 541-6261	103c Hampton Allene Mrs 591-0954
BUDD BEGINS	1105 Brown Angela	6025 Stueve Donn H @ 542-7349	104c Ginandt Wm L 681-6926
640 Custom Forging Inc blacksmith	Witte Denise	*Eisert Terry 542-9247	201c Jackson Dolores 542-4679
241-3848	1109 Overberg Cath E Mrs © 471-9651	6028 Sweeney Richd T ⊚ 542-0363	202c Tolbert Joseph
656 Devou V N Supply Co The mach sup	1110 Trimpe John J ⊚ 921-4549	6030 Lee Dorothy C Mrs © 681-0662	203c Haggard Stuart 542-8666
241-3549	1111 Hoover Curtia ⊚ 921-1974	6031 Kleemeier Eleanor A © 681-0881	204c Etter Norma
705 United Casket Co 721-0114	Vinup Edwin H @ 921-3784	6032 Rahn Richd F © 541-6184	1707 Apartments
707 Dover Elevator Co (Ofc) 241-6000	1114 Yee Esther M Mrs @ 471-6283	6035 No Return	101d Sheffield Sarah 681-8065
W 7TH ST INTERSECTS	Koch Wm C	6037 Stevens John W ⊚ 542-5443	102d Williams Yvonne 681-4582
709 Franklin Ben Printing Co 621-0120	Williams Bonnie J	6049 Pater Mary L Mrs ⊚ 542-6059	103d★Warner Florence F 542-8988
Accurate Industries prntr 621-8311 711 Skeffington's Formal Wear formal	Weider David 921-2176	6053 Voegele M Joe @ 542-4295	104d Cowan Ellen 681-7703
wear 621-3004	1115 Branham Mary L Mrs © 244-2616 *Marsh Stella	6055 Simpson Steven M © 542-3751 ELKTON PL ENDS	201d Vacant 202d Canty Ethel P 591-0080
134	1116 Beckroege Robt P ⊚ 921-4212	6103 Paddock Marcelle M Mrs © 542-0709	203d Bonner A
	1117*Watson Gerald	6109 Merz Theo P © 542-6080	204d Cooper Wm
CARRAHEN AV (BOND HILL) FROM 5500 READING RD EAST	1118 Brocki Leonard P @ 471-5019	6111 Forbes Willis S Jr contr consultant	1709 Apartments
	Vacant	© 541-5946	101e★Mitchell Ella 41-3000
ZIP CODE 45237	1119 Allen Clara L Mrs ⊚ 921-2167	6119 Michel Wm F ⊚ 681-2477	102e★Moore Grey
	1120★Vehr Norman C ⊚ 251-6520	6121 Horn Margt E Mrs ⊚ 681-3693	103e Vacant
1710 Werst Eather C Mrs © 242-8558	1124 Wagner Ronald H @ 471-8456	6125 Hagedorn Albert A @ 542-0689	104e★Robinson Marsha
1711 Guidara Frances F © 242-1288	1127 Smith Edw J @ 921-9335	6129 College Hill Community Baptist	201e★Mack Joyce
*Ingels Nancy Mrs 641-0014	1133 Burger Paul H @ 921-2362	Church 681-0134	202e Haugabrook Frances
1712*Wietmarschen Ken C 242-8527	Brewer Mildred M Mrs 471-7578	Correll James J Rev	203e≄Mc Fadden Barbara
1715 Vacant	1134 Robinson Wm M retd ◎ 251-4086	NORTH BEND RD INTERSECTS	204e Heckler Thos
1716 Vacant	113 Murphy	6220 Vacant	1711 Apartments
1717 Owen Frances E Mrs © 242-9528	1137 Staffenberg Joseph J © 921-6575	6223 Socol Geo mfg rep @ 542-0205	101f Combs Gorman 681-0541
1718 Baldwin Lucille 242-4282	(NOT OPEN BETWEEN GLENWAY AV	6224 Broadus Burl C © 681-2677	102f★Elliott Zola 681-1188
1719 Harris Margt M Mrs © 242-0850		6225≠Elbeler Robt E ⊚ 681-3853	103f Vacant
Bird Eliz Mrs 242-8812	AND 1216 CARSON AV)	6229 Hunt David L © 541-8187	104f±Lawson Willie B 542-6029
1722 Harrison L J ©	1216 Vanover Geo F @ 251-4573	6232 Riesenberger Stanley L © 541-6436	201f±Ross Lonetta
1723 Solomon Lottie B ⊚ 242.7284	1218 Hagy Loretta M Mrs © 471-6485	6233 Artman Don G @ 542-6518	202f Smith Anna M 542-5034
1727 Coleman Gerald E 242.1884	1222 Rooks Thos ©	6234 Kriegel Otto R @ 541-4237	
Coleman Fannie Mrs © 242-6497 1728 Brown Clarence E © 242-0217	1226 Seiler Walter V @ 921-0165	6237 Green Steph G @	203f★English Audrey 204f Lawson J Mrs
★Brown Clarence	1228 Bedinghaus Donald A © 251-4236	6238 Moffett Paul E @ 681-0313	1712 Apartments
	1230 Richmond David A © 921-1143	6241 Hoffman Charles D @ 541-1117	101g*Walker Dolores 542-6294
1731 Mc Connell Pheatter Mrs © 242-1890	1232 Allen Edw © 251-0560	6242 Reidel Edna E ⊚ 681-0157	102g★Hunter Donns
	1233 Eichhold Clara A Mrs © 471-3702	6244 Mc Guinness Edw B ⊚ 541-6806	103g★Biggs Bunyon
*Micharex Thos H	1234 Miller Louis H © 251-3450	*Creevey Bernard J 541-1494	104g★Turner Angie
CARRAHEN CT BEGINS	1236 Westendorf Hilda E Mrs © 921-2276	6245 Shrewsbury Jimmy L 591-2879	201g Burton Annie
1734 Wells Martha Mrs ⊚	1237 Bimmerle Charles F ⊚ 921-0535	★Zartman Joe 591-1850	202g Wilson Juanita 591-1024
1735 Mc Dade Carrie W Mrs 242-6050	1238 Flohn Mary C Mrs ⊚ 471-2008	6247 Craig Charles F 681-7521	203g Shipman Martha 591-1268
Marchbanks Benj J @ 242-9033	MAYFIELD AV BEGINS	Wendling Charles E 541-8552	204g*Carter Bernice M 681-5254
1736 Best Kenneth	1300 Colley Terrence K © 251-0588	6248 Lendler Marc ⊚ 591-0176	
1739 Harris Jake V ⊚ 242-2116 1740*Davis Emma L Mrs ⊚ 242-5645	1310 Soldano John B @ 471-9354	6252 Dieckmann Estelle E Mrs @	1713 Apartments 101h Davis A
1741★Haynie S L 242-5443	170	541-5296 6254 Stellman Emma K © 541-2354	102h★Stevens Willie 103h Russell K
1743 Littles Emmanuel ⊚	CARTHAGE CT —FROM 2250	6256 Morgan David N © 542-8661	104h≠Thomas Virginia
★Jordan Esther B Mrs 242-4514	SEYMOUR AV SOUTHEAST	6257 Hoeweler Laura C Mrs © 541-1305	201h Reed R
1746 Rogers Evelyn Mrs 242-0960	(CONTINUATION OF CARTHAGE	6261 Shea James M © 541-6897	202h Simpson Hattie 541-8310
Mink Clara E Mrs 242-4082	AV NORWOOD)	6264 Wilcox Kim J © 542-9484	203h Wilkenson Robt
Noels Tom 242-3264	ZIP CODE 45212	6265 Trammell Benj H ⊚ 541-3530	204h★Foster Gloria
1747 Bell Leo R 641-3534		6268 Weisman Agatha Mrs ⊚ 541-9055	1714 Apartments
Williams Leroy Jr ⊚ 1750 Milton Eloise D Mrs 242-6854	5916*Dixon Bill trucker 531-5755 5917 Smith James B 631-5965	6269 Baird Shirley B Mrs © 681-7752	101j Vacant
*Weatherspoon Johnny 242-6138	5923 Vacant	6274 Linhardt Frank A ⊚ 541-2028	102j̇★Kimanons Thos
1754 Durkin James F ⊚		6275±Simon Cathy W 681-5056	103j★Beile Richd
*Thompson kay 242-5617	5924 Vacant	6278 Schwarz Nicholas C © 681-6308	104j★Chapman Geo
	Rear★Gaylor Gene 631-1774	6280 Hartman Ruth Mrs 541-4554	201j★Bolton Francis
NEWFIELD AV INTERSECTS	5927 Gruenemeier David	Kauermann Marie L Mrs ©	202j★Berry Lavone
	5930 Arrow Petroleum Co oil whol	.681-1855	203j★Terry Ann
CARRAHEN CT -FROM 1781	531-2741	6281 Wingard Cleon J Jr © 541-9353	204j*Parsons Eliz
	5934 Smith Electrochemical Co 351-7227	Skogstrom J A 541-3541	1715 Apartments
CARRAHEN AV SOUTH	5936 Smith Electro Chemical (Annex)	6282 Wagner James © 642-4478	101i★Webb Emma
	5938 Greeno John S Co (FCTY)	PEASLEE AV ENDS	102i Kimmons Thos
ZIP CODE 45237	Concession Supply 631-4955	6283 Arnes Mayme Mrs © 681-1073	103i Bailey Richd
5410 Smith Earl G Jr Rev ⊚ 641-2028	5951 Theatre Candy & Popcorn Co	Trinkle Callie 541-4395	
5411 Mack Harold F @ 242-9423 5414 Brock James A @	concessionaires 631-4955	6287 Blackman Emma L @ 541-6928	104i Chatman Joann 541-3534 201i Bolton Yvonne
5415 Terrell Freddie @ 242-3399	LANGDON FARM RD	6300★Helmes Glen N 542-5367	202i Berry L
	INTERSECTS	6301 Vierling Rose ⊚	203i Perry Ann
5418 Sherman Sandy L ⊚ 641-3156	137	6304★Younger Claude T ⊚	204i*Richardson Rachel
5419 Franklin Cecil M ⊚ 242-9408		6307 Chadwick Alma J Mrs ⊚ 541-5475	1716 Apartments
70	CARY AV (COLLEGE HILL)—FROM	6308 Kippenbrock Albert F @ 541-0137	101k Williams Eug
	1700 CEDAR AV NORTH	6311 De Camp Martha M Mrs @ 541-0543	102k*Mobley Rosalyn 542-9222
CARREL ST (COLUMBIA)—FROM 4018 KELLOGG AV NORTHEAST	ZIP CODE 45224	6312 Hegeman Jacques S © 541-6986 HARBESON AV INTERSECTS	103k Vacant
ZIP CODE 45226	5902 Apartments 1★Faris David E 591-1286	6403 Smith Mello R Mrs © 541-4704	104k Randolph Irene 201k*Harrison Kathy
217 Secen Matt @ 321-9139	2 Rahshulte M G ⊚ 681-8077	6408 Knoblaugh Armand F ⊚ 541-7366	202k ≠Davis Georgia
HOLBROOK AV ENDS		6409 Layman Arth E ⊚ 542-7455	203k Houston Charles 542-0140
224★Matthews Jimmie ◎ 871-9089	3 Patterson Raymond 542-5472	6417 Pieper Fred C ⊚ 541-9029	204k * Harrison Hattie
	4 Moerlein Virginia Mrs	6418 Buchholz Robt C ⊚ 681-7246	1717 Ashwood Apts (Community Bldg)
230★Farrell Charlotte	5904 Apartments	BIRCHWOOD AV ENDS	541-3000
234★Harding Arlus 321-8890	1 Brechelt Hilda C 542-1845	6420 Hardung Clara K Mrs © 681-0572	1718 Apartments
*Stoddard John DUMONT INTERSECTS	2 Forbes Geo H 541-1175	6423 Zutz Irmgard B @ 542-2680	101l Robb D
	3 Holste Clifford 681-1825	Hoeweler Alma L 541-0982	102l Foster W
PENN CENTRAL CROSSES	4*Schumacher H H 542-5728 5908 Corbett Edna J Mrs 681-1862	6427 Trunnel James M @ 681-2966	103l*Johnson Lucv
259 Vacant ,	5911 Apartments	6435 Hirlinger Neola V Mrs © 541-8398 6436 Kress Harold N © 681-5161	104l Richardson R C 542-4338 201l Vacant
263 Vacant	1 Couples Hazel M Mrs 681-0618	6437 Lamb Charles P @ 541-8409	202l Cannon J
PFAFF AL ENDS	2 Gerros Bessie Mrs 542-0429	6439 Wetzel Harold P @ 681-6387	203l★Robinson Mae 681-2410
265 Vacant	3 Deffren Jeannette V Mrs 681-1765 4 Mc Cracken Allen 591-2839	123	2041 Kellum Mary 542-8316 1719 Apartments
267 Vacant	5914 Apartments	CASEY DR —FROM 4694 ASHTREE	101n Coley L
270 Goodman Estill W ⊚ 321-7703	1★Smith Eva I Mrs 542-1397	DR NORTH	102n*Coley Anita
272 Fichtel Ruth Mrs @ 871-2268 Case Martina	2 Shinkle Herbert L 6814791 3 Philpot Ulus G 681-6289	ZIP CODE 45223	103n Erkins Connie 104n Willingham M
			TOTAL WANTERING IN

Langdon Farm Road

Bsmt Robinson Glen 1 Treadway Bessie M Mrs 731-2526 2 Gann Howard R 351-4590 3 Northup

1979 2204 Custom Cleaning Center self serv 631-9513
2205 Barrows Corp sign pntrs 731-6000
2210 **Haggard Benj Miller Omar S 351-4424
2212 Schuster's Inn restr 631-1331
2214 **Hile Paul E 531-0421
2214 **Hile Paul E 531-0421
2217 Muller Industries Inc varnish mfrs 351-7300
2218 Braunstein Dorothy M Mrs ©
2222 **Hendrickson Marge 531-6160
2224 Orth Clemens G © 731-5007
FARMDALE RD B∑GINS
2226 Dudley John M 731-672
2236 Bahr Henry F © 731-0107
2235 Hilton Davis Chem Co (Div Sterling Drug Inc) 841-4000
2238 Jennings Evelyn V Mrs © 531-1029
2242 Camps Leegertha Mrs © 731-8572
2246 Peterson Robt ©
ELBROOK AV BEGINS
2316 Davis Arlos J © 731-5219
MAYFI OWER AV BEGINS 2246 Peterson Robt ⊚
ELBROOK AV BEGINS
2316 Davis Arlos J ⊚ 731.5219
MAYFLOWER AV BEGINS
2324 Mc Cane Chester C ⊚ 631.6733
2324 Mc Cane Chester C ⊚ 631.6733
2324 Mc Cane Chester C ⊚ 631.6733
2324 Cunningham Relda M ⊚ 731.5876
2326 Stone Wm A 731.7898
2326 Stone Wm A 731.7898
2326 Schluster Melvin F ⊚ 731.8352
2360 Tarataglia Mary M Mrs 351.1544
2363 Evers Greenhouses 531.3043
Evers John W Jr ⊚ 631.0175
2372 Vacant
2376 Thos Chap E ⊚ 351.4273
2380 Banta M H ⊚
Boelseher Norma H 731.5645
HAMMEL AV BEGINS
2402 Metcalfe Melvin L © 731.9245
2406 **Petry Gerald D 351.1123
**Young Faula N 631.1656
2410 Wiley Thos V ⊚
YOSEMITE DR BEGINS
2456 Bardon Stir Inc tanners agt 531.700
S P Agency ins 531.8700
2495 Cincinnati Industrial Institute Inc
organization 731.2211

2450 Bardon Stix Inc tamers agt 531-1700
S P Agency ins 531-8700
2495 Cincinnati Industrial Institute Inc
organization 731-2211
ZIP CODE 45212
2500 Gilardi Matthew J ◎
2503 Farnham Jessie W Mra ◎ 531-1437
2507 Pandorf Leah E Mrs ◎ 531-6999
2515 Edilington Nolan O ◎ 351-0999
2515 Eades Douglas G Rev ◎ 351-1993
2519 Wheeler J Roy ◎ 531-1150
2523 Rettig James W ◎ 731-1661
2527 Gardner Joseph J ② 731-0900
2531 Thomas Darryl ◎ 731-8005
2525 Tücker Fredk D ◎ 731-3334
2543*Alien Patk J ◎ 351-5785
FERNYIEW AV ENDS
2603 Heller Leo C ◎ 541-9149
2611 Toennis Norbert F ◎ 531-5411
2631 Toennis Norbert F ◎ 531-5411
2631 Toennis Roger J ◎ 731-5893
2632 Webster Wm C ◎ 531-0907
2637 Battle Lynwood L ◎ 631-8738
2555*Monk Earl W 731-6598
2655 Webster Wm C ◎ 531-0866
2867 Hassebrock Ann E Mrs ◎ 731-5893
TULANE RD ENDS
FAIRWAY DR ENDS
FAIRWAY DR ENDS
S261 Helmison Gary G ◎ 531-7880
2803 Fleming Margt ⊚ 351-1981
2819 Martin Frank L ◎ 731-0961
2811 Braden Zigmund V ◎ 351-1981
2819 Martin Frank L ◎ 731-0961
2825 Afsour Nabeeh R ◎ 351-1660
2831 Bunkowski Kenneth D ◎ 841-9029
2835*Jones Wm A 361-3321
2847 Prather Lloyd ⊚ 841-9035
2858 Yebster H Fredk ⊚ 551-1618
2860 Losantiville Country Club (Stge)
351-5820
2853*Refiel Robt M ◎ 631-2637
2855 Apartments

▼#Rown D

2863*Reffel Robt M @ 631-2637

2863*Reffel Robt M © 631-2637 2875 Apartments 1*Brown D 2*Hill E B 731-8265 3 Reith Loretto Mrs 631-0968 4*Beumer C 531-8977 MONTGOMERY PIKE INTERSECTS

LANGLAND ST (CUMMINSVILLE) FROM B&ORR NORTH INTERSECTING 1840 KNOWLTON

ZIP CODE 45223 4101 Johnson Myron G & Son Lumber Co Ibr whol 541-3800 MOLINE CT BEGINS

MOLINE CT BEGINS
4112 Vacant
KNOWLTON INTERSECTS
4118 Full Deliverance Church Of Christ
4120 Freeman Barbara © 681-3066
4122 Meister Rose C Mrs © 541-7646
4124 Cook Charles R © 591-0541
4127 Parks Woodworking Co (Stge)
4128 Meade Terry R Rev 541-1156

4130 Kramer Robt A © 681-5186
4132*Emery Christopher ©
4133 Tussey Walter © 542-1837
4135 Leach Flem © 589-0432
4136 Reed Jack
4137*Kates Marvin 541-1571
4138 Gits Helen Mrs
4139 Vacant
4140 Henderson Mary M Mrs © 542-7365
4141 Curtis Herbert © 541-7792
LINGO INTERSECTS
4142 Konnagan Russell R © 541-508 4141 Curtis Herbert © 541-7792
LINGO INTERSECTS
4124 Konnagan Russell R ⊚ 541-5008
★Caudell Frances
4143 Dick Velber L
4144 Nuxoll Edw ⊚ 681-4160
4145 ₩241ers Abbie Mrs 541-7397
Keel Junious E ⊚ 541-2485
4146 Barker James
4148 Hibbs Marie B Mrs ⊚ 541-3450
Tilley Ronald T 681-2519
4149 Suttle David ⊚ 681-5560
Hodge Wilma L Mrs 541-4615
4150 Wainwright Larry
4153 ★Ashbrook Henry A 591-1560
★Harvey Evelyn Mrs
4155 ★Richards Jerome
★Hillis Robt
★Knost T J 591-1871
4156 Saunders Charles
Junker's Tavern 541-9791
4158 Duds-In-Suds Indry
4159 Patterson Ruby ⊚

CHASE AV INTERSECTS

CHASE AV INTERSECTS
4205 Vacant
4207 Gentry Charlene 542-9003
4209★Henley John 541-1867
4210 Ingleside Flats apts
1 Hood Ina 541-2996
2★Eads Ann K
3 Weigel Carrie E Mrs
4 Summers Watson 541-3016
4211 Knotts Harold M @ 681-0155
4213 Leigh Amanda 681-3820
Leigh Connie S Mrs 591-1354
4214 Lee Helen © 542-1693
4217 Henaley Wm @
4220 Gehring Lawrence © 542-5687
4221 Lucas Rosemary S 541-33501
Mautz Richd L 541-6376
Von Ushm Herman © 542-0139
4222 Wright Kenneth R © 541-5829
4223 Caldwell Raymond ©
4224 Washam James E © 542-0484
4224 Washam Vaughn Mrs 541-2012
Washam James E © 542-270
4227 Meister Raymond H © 541-8367
4229 Gettler Dorothy A © 541-7659
4230 Shaffer Wm H © 541-8350
Cooper Beullah
4251 Moore Charles 542-1752
4233 Coleman Harvey D
Bradshaw Sandra K Mrs 591-1622

119

230 Snaffer wm ri ⊕ 041-3530

231 Moore Charles 542-1752

233 Coleman Harvey D

Bradshaw Sandra K Mrs 591-1628

2399 Krifel Harry R ⊚

Eastham Eddie L 542-5249

4240 Harris Tink © 591-2005

2421 Tinchen Herman ⊚ 542-6967

Sowinski Bernard

2424 Gregory Howard J ⊚ 541-7728

2424 Schreiter Joseph ⊚ 681-6723

2424 Schnetzer Joseph ⊚ 681-6723

2424 Schnetzer Joseph ⊚ 681-6723

2424 Schnetzer Joseph ⊚ 681-8922

2426 Lacey Harry A ⊚ 541-9365

Baumann Wm A 541-7942

2428 Phillips Lloyd ⊚ 681-7205

2429 Vacant

2505 Hanon Eddie L ⊚ 681-9096

2525 Klute Robt A ⊚ 541-3506

2526 Green Christine E ⊚

Vacant

2286 Mosees Anna M ⊚ 542-0300

Massey Michil R 541-3909

24260 Vacant

4268 Mosees Anna M ⊚ 542-0300

Massey Michil R 541-7661

Hill Dolores

24266 Buchheit Bertha L Mrs ⊚ 541-7669

Teeken Cath A Mrs 542-4038

24288 Dugger Fred ⊚ 591-2620

PULLAN AV INTERSECTS

2IP CODE 45223
4306 Barber Luther J ⊚ 681-8079
4310 Rottenburger Maria A Mrs ⊚
4312 Raisinger W David ⊚ 541-3618
4312 Raisinger W David ⊚ 541-3618
4314 Mayer Geo H ⊚ 681-8810
Mayer Marie Mrs 541-5708
DONALDSON AV BEGINS
4328 Tipton H C ⊚ 542-4863
4339 Settles Ronnie E ⊚ 542-5102
Miley Sylvia
4336 Mohr Richd V ⊚ 681-5282
4337 Parris Eileen K ⊚ 542-7471
4339 Simon Joseph F ⊚ 681-2634
BEECH HILL AV ENDS
(NOT OPEN BETWEEN BEECH
HILL AV AND GLEN PARKER AV)
GLEN PARKER AV BEGINS

LANGDON FARM RD—Contd 2 Redell Fred W 531-2053 3 Vacant 4*Wymer L 5*Hassas Bijan 721-9476 6*Fairbanks Dyan 4*Suding 1888*Greve Neal A 351-3326 1890 Barrett David 351-5621 *Taft 1822 Apartments 1★Ward Richd L 631-5041 #Taft David 361-5621

#Taft 1832*Cook Loretta 631-0666
1894 Carte Curtis
1897 Apartments
1 **Keck Hubert T 731-2870
2 Vance John R 351-6147
3 **Turner Hillard
4 **Kleiman Henry 351-0884
5 Green R L 631-6519
6 Harmon Larry 361-7583
1899 Klein James T 531-5129
1901*Broughton Alvin M
1903 Apartments
1 Feldhaus Louis P 731-3644
2 **Vaske H
3 Brossart 2 Vacant 3*Wilburn Oma Mrs 4 Vacant 3 % History Onto Mrs 4 Vacant
1836 Apartments
1 Bachman
2 * Fritts Charlie 731-5075
3 * Jones Jewell S 731-9395
4 Gutman L A 731-7707
5 * Locke C R 631-3678
6 Volk Lorna J 731-6754
1838 Apartments
Bemt*Hall John 731-4192
1 Delaney
2 Kenneweg Nancy 531-2242
3 * Young Marcella E 631-1902
4 Howard
5 * Schuman Michl S 731-8964 2*Vaske H
3 Brossart
4*Shofman Abram 731.7462
5 Stappert M Mra 351.7263
6 Durham
1910 No Return
1911 Apartments
1 Christerson Curtis
2 Church 4 Howard 5*Schuman Michl S 731-8964 6 Hale Wade 731-7351 1840 Apartments
1 Zeichner Ruth Mrs
2 Fuchs Rebecca R Mrs 631-2419 2 Chensult 3*Howell R R 351-3762 3 Vacant
4 Rouda Frances M Mrs 351-3251
1844*Renfro Charles
1846 Manley
1848 Jordan Charles T 731-5988
1849 Apartments
1 Easter Eileen 531-1645
2*Howell Charles A 631-8496 4 Vacant
1912*Marcum Ruth Mrs
1913 Hillcrest Garden Apartments
1*Anderson J 1*Anderson J
2 Clouse
3 Caddell
4*Shostak Izrail 531-1663
1916 Apartments
1*Kinder Wm 531-6970
2 Delape Anthony F
3 Hammons Michl 531-3373
4 Underwood S L 531-6946
5*Scoggins Cathleen D 731-2698
6 Vacant
1917 Anathments 3±Waites 4±Dillon Vickie 731-2574 5 Vacant 5 Vacant 6*Walker Rebecca 351-2231 1850*Bruce Terry J 351-3574 1851 Apartments 1 Bowling B C 2 Gilligan Violet 731-8998 9 v Vacant
1917 Apartments
1 Vacant
2 Wagner Mark F 531-4654
3 St. John C A 531-6525
4*Hensley
5*Carter Margt A Mra 731-1375
6*Bibee Gregs
1918 Apartments
1*La Fuze Herb carp 531-4260
2 Bunch Edw L 531-1599
3 Anderson Prince W 631-6362
4 Yuellig Walter G 631-2568
5 Bruce
6 Burroughs
1919 Apartments
1*Thompson Rickey W 731-7214
2*An Wonsur 631-4196
3 Hodge Lucinda M Mrs 351-0813
4*Bishop Joe L
5*Masters L E
5*Masters L E 1917 Apartments 1 Vacant 3 Thomas
4*Vugmayster Alia 731-7263
5 Barnett
6 Jardine David R
GRAFTON AV ENDS
1852*Hopewell V L 731-7827
1854*De Long Don 731-5894
1858 Apartments
1 Joseph Golda S Mrs 731-7543
2 Complies 1 Joseph Golda S Mrs 731-74
2 Cornelius
3*Alezakia Jim 631-9266
4 George Etta Mrs 531-2934
0 Apartmenta
1 Cleary Thos W 351-6563
2 Thurkill
3 Kumberlin
4*Chu Ir. 281 6680 1860 4★Chu In 351-6980 5★Pina Linda J 6*Brothers **Strouters*
7 Vacant
1866 Apartments
1*Riley Nell Mrs
2*Ackerman Thos A 351-1910
3 Vacant
4 Norris Laurette Mrs 631-8663
5*Richey R R Mrs
6 Arcuri G S 731-5763
1870 Apartments
1*Shori Jiwan 531-2453
2*An Doohui 731-1089
3*Jones Harold 531-4390
4 Lev A 731-7747
5*Blyant David A 351-1846
6 Bachman Eric R 351-2761
1872 Apartments
**Strauss Michl A 731-5180
2*Evans Robt L 351-3720
3*Libwin 4#Bishop Joe L
5#Masters L E
6 Vacant
120 Apartments
1*Oswald Peter J
2 Tarbell Donald J 631-0992
3 Thomas
4 Quishpe Jose 531-857
5#Harrison R 731-9038
6 Williams Robt K
1922 Apartments
1*Chang J C 731-890
2 Iscoutitt Tony M 351-5481
3 No Return
4*Fulton Wm N 631-4012
5 Bruning
6*Acra M K 351-5882
1924 Longberry Paul J 631-5723
1926 Stark Geo A 731-9408 Vacant 1926 Stark Geo A 731-9408 1931 Apartments 1 Delta Property Management Inc (Hillcrest Ofc) real est 731-7700 2 Delta Property Mgmt Inc (Annex) 3 Foster Ray 4 Grosheim David L 3*Litwin
4 Walden Juanita Mrs 731-8366
5 Fugett Charm
6 Jones Pauline Mrs 631-1787
1874 Apartments
1 Korsunsky Boris 731-7525
2 Bryson Shirley 631-2786
3*Raval Jay H 531-3438
4 Funk 4 Grosheim David L
1935 Apartments
1 Winkler Emil M 351-0609
2 Mappes Frank A
3 Miller Wm G 531-6504
4 Mc Raven Geo 351-0199
1936 Apartments
1 Singer Ruth E
2 Vacant
3 **Evana Ben 4 Funk
5★Krotova Thanna Mrs 731-6151
6★Viertibeck Tom 631-3150
1878 Apartmente
1★Nourna Ida 631-5629
2★Reynolds Charles O 731-0595
3 Cassell Tracy N 351-2768
4★Baker Donna Mrs 1 Singer Multi E
2 Vacant
3*Evans Ben
4*Coop Margt M Mrs
RHODE ISLAND INTERSECTS
1960*Davidson Cindy 531-6759
1961 Vacant
1962 West James S
1963*Louzon P
SEYMOUR AV INTERSECTS
EAGLE CT BEGINS
2020 Country World Auto Auction Inc
531-1166
2150 Fenton Rigging Co 631-5500
2180 Detzel Construction genl contrs
631-3100 5 Hansen 6 Saylor Thelma 351-7266 2 Apartments 1 Hogan Ellen V Mrs 531-0926 2*Rashkovsky Solomon 531-8971 3*Drennan Wm J 531-3384 4 Sena Mary R 351-4850 5 Vacant 6 Vacant 4 Apartments
1 Huffman Wanda 731-5655
2 Edwards Bob 731-1168
3 Vacant
4 Levine Rose
5 Vacant PENN CENTRAL CROSSES WIEHE RD BEGINS 2200 Spinney's Food Shop gro 731-3304 6★Dianey

<u>TP</u>

<u>Source</u>

The Williams Directory Co.,

SEYMOUR AVE 1974

Oil 1780 Apartments
1 Peel Eug 531-4474
2* Alpert K
3 Altman Hortense B Mrs 731-5415
4 Tumbleson Jean Mrs
1750 Zayrs Dept Store 531-4855
1752 Vacant
1754 Revo Discount Drugs 351-1826
1756 Home State Savings 731-7545
1760 Piece Goods Shop dry goods 841-9718
1764 Plazz Cleaners 531-902
1776 See-More Bowling Lane 731-5779 4*Carami B
5*Cottrell Ray D 731-2833
2069*Burnett Lowell H
2071 Ball Delmer W
2081 Hern Sam Marine Distributors Inc
boats 731-1072
2085 Hern Sam Marine Distrs (Annex) 1981 Apartments
1 Rega Irene Mrs 731-4079
2 Bugar Michl J 631-7259
3 Fleg Elaine N Mrs 531-8373
4 *Lebher Benj 531-6256
5 * Thurman W SETTLE ST-Contd SETTLE ST.—Contd 4717 Parker Frederic M © 561-7396 ERIE AV ENDS GRANADA BEGINS WARRICK RD ENDS MADISON RD INTERSECTS U. OR N 6 * Marson K 6* Marson K
1882 Apse Guntis 631-8720
1883 Apartments
1 Johns Carol L Mrs 631-098
2 Tofflemire Harris W 731-0037
3 Ellis Nora A Mrs 531-1569
4 Franks Ida Mrs 631-1489
5 Kennedy R J 631-1270
6 Le Protti Susan M
1984 Nelson Jeffery E 351-4502
1985 Apartments restr 2092 Karl's Beverage Service beer carry outs 631-674 2085 Hall Robert Clothes 731-1200 2088 Swifton Sunoco Service 531-9442 2174 Cincinnati Merchandles Warehouse Inc 351-0110 SEYMOUR AV -FROM 7100 PADDOCK RD SOUTHEAST NO'S REVERSED ZIP CODE 45237 1439 * Kauffmann Frank J © 761-2412 1464 Lagan Patk H 761-7092 1466 Vacant 1514 * Buddhdev Chandulal 1514 * Buddhdev Chandulal RE ES READING RD INTERSECTS
1850 Vacant
1900 Swifton Shell 531-9655
1906 Crest Hills Jr High Sch 531-8422
1926 Vondohre Edw J 631-1702
1928 Bish Thos W 731-8834
1930 Hoffmeier John C 531-8012
1931 Standard Oil Co Ohio (Br) gas sta
531-9685
1932 Wieder Mesel 531-0998
1934 Thomas Russell A
1935 Swifton Village (Rental Ofc) 531-8686
Apartments Kite & Driscoll Inc food brokers 731-5700 Pat & Joe's Complete Home Fashion 1985 Apartments

1 *Schumacher Chris 351-6785

2 Honeycutt Ruth 731-2548

3 * Zerata E 351-7476

4 Altmark Morris M 531-8438

5 * Taggert Clarence 531-2455

6 * Black E

1986 * Adams J W 731-0881

1989 * Silburn Ross L rat of Joes Complete Home Fashion Show Room (Stge) ZIP CODE 48212 2250 Cincinnat Gardens Inc amusement 731-8300 Midwest Sportservice Inc concessions 731-8652 2270 Vacant 1514 * Buddhdev Chandulal
1524 Nicholas Thes 76:1-3475
1530 Sims Kyle © 763-7347
1600 Morrow Army Reserve Training
Center 351-8505
Army Reserve Training Center
(Army Advisor) 351-8508
1601 Apartments
A * Baker Janie
B * Martin L
C * Levine D Saml 831-0349
D * Giller Kath 731-3125 FR ST ING LANGDON FARM BD INTERSECTS LANGIDON FARM RD INTERESECTS
2298 Buckeye Auto Sig 831.8678
2298 Economy Chevrolet Co (Br) 631.6425
CARTHAGE CT BEGINS
2300 Schott Inc (Used Car Dept) 731.0800
2375 Cincinnati Gardens Parking Lot 1991 Goodpaster Cath C 351-5231 1992 Apartments Apartments 1★Cohen Morris 351-8179 Aparuments

1 **Cohen Morris 351-8179

2 Spievack Rose
3 League Of Women Voters Of Cinti
(Meeting Hall) 531-0800

4 Silviam Max 631-5522

5 **Krajewaki Joseph 531-0252

6 Streitenberger Lillian E 731-9439

JOYCE LA ENDS

1836 Molloy Ann M 381-4671

1839 **Know Walter D

1941 **Reineke Cyril L 351-5830

1943 Apartments

1 Berman Isadore 531-0443

2 Heil Richd E

3 Barg Helen S Mrs 351-3295

4 Johnson Grace L Mrs 841-9246

5 **Phelps John T 631-3690

Model Apt

1947 Apartments

1 Petronents

1 Petronent 1 kJones Irene N 631-6739 2 Hibbard Ronald L 3★Wasserman R 531-2693 4 Ridgeway Henristta B Mrs 731-0009 D★Giller Kath 731-3125 DWGHIST KATA 731-3120
1611 Apartments
A Shaw Louella 351-5637
B Mc Coy Betty J 631-1539
C*Vandsveer Edna Mrs 351-8740
D Ellerbrusch Viola J Mrs 731-3704 VT L 1993 Apartments
1★Simon I L 731-6711
2 Nuber Charles F 351-7880 SEYMOUR AV E -FROM 7100 VINE D Ellerbrusch Viola J Mrs 731-3701615 Apartments
A Berry James B 351-6186
B Hoog Richd C 731-9351
C Aronoff Marian L Mrs 531-1538
D Fogel Rose Mrs 531-2603
1621 Apartments
A # Schuler T J
B Benisch Charles 731-1046
C Crawford Geo D 531-5762
D Grossman Ids L Mrs 531-6468
GLEN MEADOW'S LA ENDS
1645 Apartments 2 Nuber Charles F 351-7890
3 *Thompson Pearl
4 Alexander Mayme M Mrs 731-0285
5 *Collins D
6 Eichbaum Jack A 531-3125
JOO4*Childs Wilford L 631-9142
2005 Apartments 2005 Apartments

1 Seeskin Anna Mrs 731-2167

2 Brown Julius 351-0982

3 Lewis Ida N Mrs 731-38985

4 Erdman Dorathea Mrs 351-0865

5 Silverstein Ronald A 351-6551

6 Evans Ben F 351-6515

2008 **Silverstein Ronald A 731-8601

2008 **Dill Richd L 631-7402

2009 Raddiff Bruce R 531-4158

2010 Johnson Belle Mrs 731-3342

2011 **Keller D Model Apt
1947 Apartments
1 Reis Morris 731-8064
2 Frank Evelyn W Mrs 731-0662
3 Needelman Jacob 731-5758
4 Moore Edw E
5 Marchi Joseph L 531-2158
6 Doss Nelson
1948 Anartments A*Farland Wylene G 731-3716
B Van Maanen Everett F 731-4607
C Ritter Philip Jr 351-5498 6*Dos Neuson 1948 Apartments 1 Wells John S 531-0169 2 Thompson Marie 631-2368 3 Robb Barbara 631-2068 4 Ochler Mary C Mrs 351-7745 2011★Keller D 2012 Kiehl Raymond W 531-5756 2012 Kiehi Maymond W 531-5756
2013 Apartments
1 *Jansen B
2 *Malley K W 731-5716
3 *Singer Gary 531-1748
4 *Greilsammer Dani 531-5628
5 *Reehman Abdur 531-2645
6 *Burress R SEYMOUR AV W (CARTHAGE) FROM 7100 VINE WEST 2 * Beason F C 531-7998 1949 Apartments 1 Phelps Alta 351-0319 2 Rosen Leon 351-6726 3 Steinberg Ida S 351-2736 2*Beason F C 531-7998
3*Chapman M
4 Jones C
5 Hill Cathy
6*Robinson O
7*Littlejohn W
9 *Whitley Terri 631-4404
10 Buckhann B A 631-4209
11*Mc Donald J
0 Savrouv East Arts ZIP CODE 45216 7 Apartments 6*Burress R
2014*Zieglier Charles M 631-4142
RHODE ISLANDS AV ENDS
ws Roselawn Park (Entrance)
2017 Apartments
1*Lawson A
2 Klein Sare H Mrs 351-6038
3 Siegel Frances L Mrs 731-1634
4 Newmark Eva Mrs 731-7918
5 Pantedos Helen Mrs 631-3175
6 Wethington Robt L 731-8390
7*Moses C 7 Apartments
1 Ball Bob 821-4475
2 Shouse Irene J
3 Barrow Myrtle Mrs 761-3516
4 Mc Cann Dorothy M 821-0949
STREET CONTINUED
11*Baumgarther Helen E Mrs 761-884
16 Vacant
20 Rigney Christine Mrs © 821-7487
*Serwana Okel E Mrs
FAIR PARK AV INTERSECTS
10 Shead Christine Mrs 781-7268 4 Boyle Florence A 531-2398 5 Hughes Minnie Mrs 531-3326 6 Cox Henrietta 6 Cox Henrietta
1951 Apartments
1 Koebbs Raymond H 631-5784
2 Becker Joseph L 351-8699
3 Martin Charles L
4 Sandow Joseph E 351-0361
5*Collins K
6 Thatcher Carol P 631-5790
1955 Mathews H
1956 Vacant
1957*Kersting Frank 631-5663 11 ★ Mc Donald J
1670 Seymour East Apta
12 ★ Darden S
13 ★ Lackey C
14 ★ Neal H
15 ★ Lucas S
16 ★ Carter Leroy S 551-8493
17 Jackson M L
18 Bush A
19 ★ Holland Cornelius 531-5729
20 ★ Victor L
21 ★ Niggins M 6 Wethington Robt L 731-8390
7*Moore C
2019 Apartments
1 Frede Geo J 631-0384
2 Daugherty Donald W 531-3122
3 Knox Parris B 351-5456
4 Spigel Fannis H Mrs 631-3785
5 Rom Julie A 351-8456
6*Moore Donald C Jr 351-8054
2021 Apartments
1 Brevort Ronald L 351-1786
2 Phillips Carol 631-8440
3 Maco Alice M Mrs
4*Ford Hal 731-1235
4*Murphy Edw FAIR PARK AV INTERSECTS
102 Snoed Christine Mrs 761-7768
108 Wesselkamp Guy T
108 Keelsey Eitz 821-3179
114 Teegarden Robt 761-9540
115 Saint Charles Borromeo Catholic
Church Rectory 821-2971
119 **Schappacher Russell D 821-7562
123 Mouch Thos K © 761-1831
124 Clark Richd B © 761-6925
127 Hohlt Wm H © 821-8376
Vscant
28 Evitest Ambress D © 621-4429 CITCHILIAN, CINO 43613 1956 Vacant 1957 *Kersting Frank 631-5663 1958 Hollenbeck Francis 351-8436 1959 Apartmenta 1 Hauer Abr 351-3258 2 Golde Eva Mrs 731-3987 3 Yother Herman 631-7107 4 Wolfson Lillian 731-0142 21★Riggins M 22★Middlebrook Robt 23 ★ Sampson Steven J 531-4360 1672 Seymour East Apts 2 Seymour East Apts
24 * Barnes T
25 * Turner S
29 * Davis H
26 * Williams Louis C 631-1699
27 * Tillery Derrick W 531-5352
28 * Terrell Robt J 841-9181
29 Davis Susanne 631-8237
30 * Milles J
31 Sillimond Dorothy Mrs 631-7792
32 * Dobbins J
33 * Fhillips C
34 Brown Homer F 631-3881
35 Owens W
4 Seymour East Apts 4 Wolfson Lillian 731.0142
5 Hessel Ida R Mrs 731.3485
6 Krakovaky Jack 351.2891
1960 * Wilkins Marcus 531.5988
1964 Smith Jeffrey
1966 Fischer Helen M Mrs 631.9174
1968 Apartments
1 Nelson Margt V 731.8483
2 Royce Beulah L Mrs 531.8632
3 Labowitz Kate J
4 * Pence A
1969 Apartments Vacant
129 Puttest Ambrose D © 621-4429
Van Zandt Jack © 761-4530
33 Morrison Eleanor R © 761-1425
135 Knoop Lester M © 821-7617
VAN KIRK AV INTERESCTS
200 James Willie F
De Borde Delmer 948-1291
★Campbell Robt A 994-1816
203 Naylor Marie E Mrs 761-0854
Macht Clara Mrs 821-7174
208 Leigh Dewey © 821-4163
211 Allen Kermit J 821-0447
215 Coleman Evelyn M Mrs © 761-7056
218 Lux Rodney H 821-1978
221 Buckley Wm
Vacant
22 Peggy Anne's Beauty Shop 821-8066 3 Maco M 131 1285
4* Murphy Edw
6 Convert A
6 Vacent
2025 Siburn Ross L
2027 Fallon John R 631-1187
2029 Apartments
1 Bader Frieda C 351-0649
2* Creen Oakford E
3* Beatty M
4 Sacha Rose 531-0325
5 Oakley Lester D 351-848
6 Torry Neil A 531-6984
2063*Cook Danl L 24 H 48°Pence A 1999 Apartments 1 Smith Carl R 2 Johnson Geo A 731-4127 3 Stemmer Edw P 351-5388 4 Kuester Charles B 731-0683 5 COllinsworth Lena K 731-0548 6 Radus Lewis R 731-5145 38 Owens W

1674 Seymour East Apts
38 *Brock C
37 *Eaton Wm A
38 *Pitts L
39 Istock Harry
40 Bell Deborah 631-5174
41 *White Jerome T Jr 351-3644
42 Glick Ruth Mrs 351-1442
43 Singleton P
44 Tate Orie M
45 Vacant
46 Johnson James G 631-5086
1676 Kelly Tire Service 351-0221
SHONA DR BEGINS
1722 Knapp Shoes (Br) 531-9299 2053 *Cook Dani L 2055 Smith Retta M Mrs 531-2355 2057 Apartments 1 *Laurie R Dana 531-0630 2 Vacant 222 Peggy Anne's Beauty Shop 821-8066
Bender Avery O ® 821-8066
Taylor Leona
223 Pendleton Estil B ® 761-0829
227 Moran Dorothy M Mrs ® 821-8863
230 Roots Richd C ®
BOAKE AL ENDS
233 Frentck Wm A ® 821-8122
234 Whitescarver Veronon O ® 761-0988
ROSEWOOD INTERSECTS
237 Roger Paul M int dec ® 761-7084
251 Baltimore & Ohio Railroad Co (Frt
Sta\ 821-0811 1872 Apartments

1 Lewitch Bertha Mrs 631-3155

2 Kaelter Elaie Mrs 631-5102

3 *See Donald 351-3289

4 *Schlesinger L L 351-5729

1873 Turner Jack F 731-8859

1974 Moody Grace K 351-2867

1975 Vincer Frank

1976 Muth J C 351-2939

1977 Apartments 2 vacant 3★Signorini John 351-8475 4★Williams Fredk 531-8166 5★Pelley Sheldon 531-0865 6★White O 2061 Apartmenta I★Blain C 2 Thomas Maynard 351-0402 3*Dunn Dennis M 531-2073 4*Jasin R A 531-7756 1977 Apartmenta 1 Robinson Delphin K 351-3382 1722 Knapp Shoes (Br) 531.9299
1726 Apartments
1*Turner B Marita Mrs 531.8432
2*Hampton Larry
3 Walsh Gary 731.6867
4*English Cerl T 351.5060 2*Baugh Bessie 351-4955 3*Giuntini Gilles 531-0141 4 Levine Harry 631-7737 5*Herzbrun Michl 531-8144 6*Scott Robt D 731-9383 1980 Maddox Joseph A 731-9712 5±Cheeseman Donald K 531-8217 6±Marsco John D 631-0973 Sta) 821-0811 Erie Railroad Co 2065 Apartments BAO-CAO CROSSES 300 Apartments
1 Vacant
2*Kraft M 1 Vacant 2★Christian John 531-0978 3 Kinman Stanley 631-5138

Carthage Court

HAMILTON CRAWFORD STEEL CONSTRUCTION ERECTION

FABRICATION, ENGINEERING,

CRAWFORD 2175

32

KD'S SERVICE, Inc.
OF FRIENDLY SERVICE"
LEASING AVAILABLE
MERCEDES BENZ SHEPPARD'S YEARS

Cincinnati,



CARSON AV—Contd

1135 ★ May Fred B

1137 Staffenberg Joseph J © 921-6875
GLENWAY AV INTERSECTS
(NOT OPEN BETWEEN GLENWAY AV AV
AND 1216 CARSON AV)

1216 Vanover Geo F © 251-4573
1218 Hagy Loretta M Mrs © 471-6485
1228 Rocking thos
1228 Salier Walter V © 921-0168
1228 Bedinghaus Donald A © 251-4236
1229 Richmond David A © 921-1143
1232 Allen Edw © 251-0560
1233 Eichhold Clara A Mrs © 471-3702
1234 Miller Louis H © 251-3450
1235 Westendorf Bernard T © 921-2276
1237 Bimmerle Charles F © 921-0535
1238 Flohn Charles D © 471-2008
MAYFIELD AV BEGINS
1300 Colley Terrace K ©
1310 Salders Lobe B © 471-2854 1300 Colley Terrace K ⊚ 1310 Soldano John B ⊚ 471-9354

<u>TP</u>

CARTHAGE CT --FROM 2250 SEYMOUR AV SOUTHEAST (CONTINUATION OF CARTHAGE AV NORWOOD)

ZIP CODE 45212 5830 Economy Chevrolet (Stge Lot) 5913 Buckeye Auto Sla garage 5916 Vacant
5916 Vacant
5917 Franz Thos A 731-8405
5923 ± Costella John L 351-8917
5924 ± Gaylor Gene
Rear±Les Jim F 351-1049
5927 Gruenemeier David 731-587
5930 Arrow Petroleum Co oil producers
5931-2741
5934 Smith Electrochemical Co 351-7227
5936 Vacant
5938 Aqua Sportsman Inc plastic prod
731-5866
5951 Theatre Candy & Popcorn Co
concessionaires 631-4955
LANGDON FARM RD
INTERSECTS

CARY AV (COLLEGE HILI)—FROM

ZIP CODE 45224 ZIP CODE 45224
5902 Apartments
1 Kramer Michl L 681-1079
2 Hancock Leslie F © 541-6625
3 Patterson Raymond 542-5472
4 Moerline Virginia Mrs 5904 Apartments
1 Brechelt Hilda C 542-1845
2 Forbes Geo H 541-1175
3*Holste Clifford 3★Holste Clifford
Karbowski Gregg C 542-3665
5908 Shinkle Ethel B Mrs ⊚ 681-2567
Corbett Edna J Mrs 681-1862
5911 Apartments
1 Vacant
2 Gerros Sam P 542-0429
3 Deffren Jeannette V Mrs 681-1765
4 Shoemer Helen Mrs 681-0618
5914 Apartments

4 Shoemer Helen Mrs 681-0616
5914 Apartments
1*Welch Kenneth A
2 Shinkle Herbert L 681-4791
3*Cagle Dennis
4 Vacant
5917 Apartments
1 Paner Gus 541-4657
2 Mahoney Danl J 591-1055
3*Snelling Rod
4 Gill Mark L
5923 Apartments 5923 Apartments
1 *Goosman Mary Mrs 541-4137

2 Vacant
3 Haas Leonard T 542-0946
4 Cooperstain Jack
5927 Apartments
1 Vacant
2 Bosco Benedict J 541-4070
3 *Scott James W
4 Kirschner Judith M
MARLOWE AV ENDS
5011 Schababerle Jack W @ 681-3324
6013 No Return

6011 Schababerle Jack W ⊚ 681-3324 6013 No Return 6024 Selby Ruth A Mrs ⊚ 541-6261 6025 Barlag Gregory P ⊚ 681-3579 6028 Swency Richd T ⊚ 542-0363 6030 Lee Dorothy C Mrs ⊚ 681-0562 6031 kKleemeier Eleanor A ⊚ 681-0881 6032 Rahn Richd F ⊚ 641-6184 6035 Vacant

6032 Rahn Richd F ⊚ 541-6184
6035 Vacant
6037 Stevens John W ⊚ 542-5443
6049 Pater Mary L Mrs ⊚ 542-6059
6053 Lauterbach Charles W ⊚ 681-6669
6055 Falk Wm A ⊚ 681-0591
ELKTON PL ENDS
6103 Paddock Marcelle M Mrs ⊚ 542-0708
6109 Merz Theo P ⊙ 542-6080
6111 Forbes Willis S Jr bldg contr ⊚
541-6946
6119 Michel Wm F ⊚ 681-2477
6121 Horn Robt E ⊚ 681-3693
6125 Hagedorn Albert A ⊚ 542-0689
6129 College Hill Community Baptist
Church 681-0134
NORTH BEND RD INTERSECTS

6220 Middleton Joseph A ©
6223 Socol Geo míg rep © 542-0205
6224 * Broadus B C 681-2677
6225 Evans Sherman B © 541-7666
6229 Hunt Devid ©
6232 Ricesonberger Stanley L © 541-6436
6233 Artman Don G ©
6234 Kriegel Otto R © 541-4237
6237 Dolle Helen M Mrs © 541-1383
6238 Moffett Paul E © 661-0313
6241 Hoffman Charles D © 641-1117
6242 Reidel Edna E © 661-0157
6244 Mc Guinness Edw B © 541-8806
**Gallagher Paul E acct
6245 * Harmon Loretta Mrs
Vacant
6247 Craig Charles F 681-0170
Wendling Charles E 541-8552
6248 Meyer Joseph J © 542-4114
6262 Dieckmann Estelle E Mrs ©
541-5296
6255 Vacant

2248 Meyer Joseph J © 542-4114
c552 Dieckmann Estelle E Mrs ©
541-5296
c541-5296
c541-5296
c541-5296
c555 Stallman Enma K © 541-2354
c256 Vacant
c257 Hoeweler Fred H © 541-1305
c561 Shas James M © 541-8897
c564 Luggen Jerome A auctioneer ©
542-9484
c266 Trammell Benj H ©
c5626 Weisman Agatha M Mrs © 541-9055
c269 Baird Shirley B Mrs ©
c274 Linhardt Frank A © 541-2028
c275 Eken James P © 681-0785
c280 Vacant
Kauermann Marie L Mrs ©
c81-1855
c280 Vacant
Kauermann Marie L Mrs ©
c81-1855
c281 Wingard Cleon J © 541-9453
c282 Mrc Carthy Peter J © 542-3498
PEASILEE AV ENDS
c283 Arnes Mayme Mrs © 681-1073
Trinkle Callie 541-4996
c287 Blackman Emma I . © 541-6928
c300 × Hood Robt W © 681-4300
c301 Viering Rose ©
c304 Keller Mildred B © 542-5592
c307 Chadwick Alma J Mrs © 541-043
c312 Eicher Rowens J © 541-043
c312 Eicher Rowens J © 541-053
c432 Eicher Rowens J © 541-736
c408 Knoblaugh Armanh F © 541-0137
c311 De Camp Martha M Mrs © 541-054
c312 Eicher Rowens J © 541-704
c408 Knoblaugh Armanh F © 541-036
c408 Layman Arth E © 542-745
c408 Knoblaugh Armanh F © 541-736
c408 Layman Arth E © 542-745
c417 Pieper Fred C © 681-7246
EIRCHWOOD AV ENDS
c412 Fieper Fred C © 681-7246
EIRCHWOOD AV ENDS
c424 Trunnel James M © 681-6572
c425 Zutz Irmgard 542-2680
c3chewker Margt A 542-0933
c427 Trunnel James M © 681-2966
c438 Hirlinger Neela V Mrs © 541-8398
c438 Kress Harold N © 681-6397

CASEY DR —FROM 4694 ASHTREE

CASEY DR —FROM 4694 ASHTREE DR NORTH

ZIP CODE 45223 ZIP CODE 45228

1701-29 Ashwood Apts 541-3000

101a★White Molly

102a Watterson Kenneth 681-5255

103a Vacant

104a Williams Karen

201a Profitt Marian 542-2633

202a Merriweather Malvina

542-5173

203a Marshall Billie

204 Flowers Voiselle 542-6373

204 Flowers Voiselle 542-6373
1703 Apartments
101b Vacant
102b Black John
103b Kelly James
104b Whitehead Patricia A 542-3583
201b Bray Earl
202b Freeman Alice 591-0549
203b Lee Sandra
204b Rankin Robt

1705 Apartments 101c Vacant 101c Vacant
102c Haggard Michl
103c Haggard Michl
103c Hampton Allene Mrs 591-0954
104c Johnson Reginald
201c Jackson Dolores 542-4679
202c Tolbert Joseph
203c Ziegelmier Dennis
204c Etter Norma
1707 Apartments
101d Sheffield Sarah 681-8065
102d *Williams Yvonne 681-4562
103d Kimble Maureen
104d Cowan Ellen 681-7703
201d Rusher Diane 591-0446
202d Houser Dorothy
203d Vacant
204d Chaney Carl
1709 Apartments

1709 Apartments 101e Woolfork Wade 542-6331 102e Goshade Veronica 542-2596

102e Goshade Veronica 542-259 103e Vacant 104e Lewis Donna 201e Shelton Robt W 542-6622 202e★Haugabrook Frances 203e Bowman Craig 681-7090

204e Johnson Hope 591-1251
1711 Apartments
101f Combs Lilly M 681-0541
102f**Chancellor Jerome
103f Ford Sharron J 542-0675
104f Porter Paula 542-9486
201f Waller J Viola
202f Smith Anna M 542-5034
203f Annes Audrey 541-1974
204f Gregory Juanita
1712 Apartments
101g Davis Henry
102g Driefmeyer Gregory
103g Lackey Lillian
104g Tibbs Edna
201g Vacant
202g **Wilson Juanita 591-1024
203g **Richardson Mei 681-8759

1974

202g * Wilson Juanita 591-1024 203g * Richardson Mel 681-8789 204g Denton Curtis 541-2289 1713 Apartments 101h Scott Wm 681-5777 102h Garvin Willie 103h Estes Thos 542-1130 104h Malone Janice 201h Jerdo Beatrice 542-0646 202h Simpson Hattis

202h Simpson Hattie 203h Wilson Jonathan W 541-7700 204h Vacant

204h Vacant
1714 Apartments
101j Vacant
102j ★Weaver Shirley
103j Whitehurst Dani
104j Shaw Melvin
201j Harrison Robt 541.7557
202j No Return
203j Stewart Jossie
204j Johnson Raymond
1715 Apartments

204j Johnson Raymond
1715 Apartments
101i Smith Jerry
102i Vacant
103i Vacant
104i Middlebrook Willie
201i Calloway Lonnie 542-3924
202i Jacobson Vincent
203i Perry Ann
204i Turnbow Joan
1716 Apartments

2031 Perry Ann
204i Turnbow Joan
1716 Apartments
101k Williams Eug
102k Smith Brenda
103k * Alsokson Walter
104k Patterson Pamela
201k * Williams D
202k Burton Annie
203k Houston Charles 542-0140
204k Kirkland Josephine
1717 Community Building 541-3000
1718 Apartments
1011 * Black John
102! * Neal Clara 541-5138
103! * Jones Sam E
104! Ranken Clausell
2011 Morris Ladon 681-2976
202! * Covington Robt J
203| Denson Willie B
204| Kellum Mary
1719 Apartments

1719 Apartments 101n Reid Marvin 102n Lawrence Denise 103n Erkins Connie 103n Erkins Connie 104n Montgomery Earl 681-7552 201n Reid Shirley 202n Whittaker Edw 203n Kennedy Artice 204n Mc Clinon Rudolf 1720 Apartments 101m Hearston Robt

102m Plummer Carolyn 103m Elter Lawrence

102m Piummer Carolyn
103m Eter Lawrence
104m Vacant
201m *Matthewa Jacquelinc
202m Vaughn Olivia 591-0197
203m Blokely Wm
204m Leahr Jerry
1721 Apartments
1010 Coley Lee
1020 Wilson James
1030 Halbrook Robt
1040 Williams Sharon
2010 Dykes Janet P
2020 Staples Angela
2020 Rawls Tery
2040 *Ajones C
1723 Apartments
101p Freeman Louis
102p Mc Cray Rosetta
103p Clarke Dennis
104p *Locke Leon
201p Ingram Charles
202p Cargile Freddie A
203p Walker Robt 542-4193
204p *Baylor Wm C
1725 Apartments
101q Payne Darnell 542-7258
102q Vacant
103q *Payne Darnell 542-7258
102q Vacant
103q *Rauserau R
201g Burgess Wallace 642-2002

103q★Daniela James 104q★Raussrau R 201q Burgess Wallece 542-2002 202q Pryor Deborah 541-0996 203q Kinebrew John 541-4184 204q Dubose Willie 1177 Apartments 101r★Walker Evelyn 681-0553 102r Haydon Walter 103r Sanders Steph 542-8556 104r Fairbanks Virgil

201r Owens Sandra 202r Finnell Olivia 542-8573 202r Davila Genice 203r Taylor Ervin 204r Vacant 204r Vacant
1729 Apartments
101s Chambers Shirley
102s Roddy Deborah
103s * Wilbourn Esther 542-5013
104s Clarke Darrell 542-7633
201s * Reid Serrecia
202s Wise Brenda
203s Watkins Wm E 542-0425
204s * Senior Alice

CASPER ST --FROM 1866 DENHAM SOUTH

ZIP CODE 45225
BALTIMORE AV INTERSECTS
2589 White Jack
2589 Kidd Geo 471-6339
2592 Kidd Lester 251-3642
2593 Marshall Allen 251-4623
Speigner Elvelyn Mra 471-4430
2595 Burhoff Bernard J © 471-2591
ST LEO PL INTERSECTS

CASS AV (SOUTH CUMMINSVILLE) FROM 2006 DREMAN AV NORTH TO HOFFNER

ZIP CODE 45223 DREMAN AV ENDS 3697 Davis Milton M © 541-1734 3699 Vacant 3899 Vacant
3701 Southers Charles 542-5863
3702 Jones Harold I. ◎ 542-2534
3703 Arszman Bernard J ◎
3704 ★Perkins Brends
3705 Jordan Lee F 681-5059
Cale Jacqueline
3707 Vacant
3708 Hamant Albert C furnaces ◎
541-2074
3709 Evans Steph D ◎ 681-1365
3712 Rolland Robt ◎ 542-0127
3713 ★M Kinney Ebrle Mrs 861-11

3712 Rolland Robt © 542-0127 3713 ★Mc Kinney Ethel Mrs 861-1141 3716 Vacent 3717 Vacent 3720 League Irvin V © 541-0525 3721 Harkness Robt L Jr 542-3023 3723 Vacent

3721 Harkmess Robt L Jr 542-3023
3723 Vacant
3724 Harrell Deborah ⊚ 542-2268
3725 Rice Wm C ⊚ 542-5202
3727 Slaughter Frank L ⊚ 541-5438
3729 Wilson Carrie L Mrs ⊚ 541-7040
Rhoads Ora L Mrs
3730 Vacant
3732 Vacant
3733 Vacant
3733 Vacant
ELMORE INTERSECTS
3903 Hudoson Savannah B Mrs ⊚ 541-5819
3907 Vacant
3811 Starks Elms Mrs 542-8047

3811 Starks Elma Mrs 542-8047

3811 Starks Elma Mrs 542-8047
3815 Vacant
3821 Harden Marcus © 541-6462
3825 Vacant
3826 Brinker Joseph B © 541-6147
3829 Vacant
3831 Minders Geo © 541-1440
3832 Williams Claude E trucking ©
681-2874
3835 Banks Clifford © 542-1411
3839 Mitchell John © 542-0388
3840 Vacant

3839 Mitchell John © 542-0386
3840 Vacant
3842 Blum Geo © 681-1902
POWERS INTERSECTS
3903 Henkenberns Elmer F © 681-7662
3905 Smith Princess 541-7729
3909 Wharton Eliz 541-8345
3913 Richardson Bobbie R Mrs

3913 Richardson Bobbie R Mrs
3916 Miefert Albert H ⊚ 541-0876
3917 Ford John L ⊚ 541-9318
3920 Vacant
3923 Knox Arth R ⊚ 681-2092
3927 Harris Emory ⊚ 541-5174
3931 Vacant
3932 Rahe Harold A ⊚ 681-5781
3936 No Return
3937 Fitzhue Saml H paper hanger ⊚
681-2012
3943 Marshall Clamion M ⊚ 681-0084
3947 Watson Arth R ⊚ 542-2565
HOFFNER INTERSECTS

CASSATT AV (FAIRVIEW)—FROM 2379 FLORA WEST

ZIP CODE 45219 ZIP CODE 45219
341 Stoppelkamp Herman F ⊚ 621-0467
342 Allen Edw ⊚ 651-4121
Gutting John
344 Menke Alma E ⊚ 241-1404
345 Auto Livery Service Co funeral rental
equip 241-1260
Ambulance Auto Coach Co 241-1260
Niesen Ray J Auto Livery Service
auto rental 241-1260
347 Niesen Ray J ⊚ 421-3747
Brandt Joseph J 241-1636

Langdon Farm Road

The Modern Up-to-Date Method

[Getting Accurate Information Quickly
Saver — A Money Maker For Every Business
Let Us Show You How

n Every Office .5

4

ENT nc.

hain Saws or Sanders int Sprays 1 Shampoo **Nachines** dammers ctric Saws /all Paper Steamers Pumps

VTRACTORS' QUIPMENT

METAL ETECTORS

1669 twood Ave.

1-5125 1-1275

```
LAKEVIEW ST—Contd
3251 Lakeview Plaza
3256 Schroeder Robt G 662-2255
3257 Smith Carol A Mrs
3259 Pyle Wm B 662-9998
3260 Hover Ralph W @ 481-7793
3261 Finn Howard W 662-1156
3263 Metr Robt 662-9892
  3283 Metr Robt 662-9892
3264 Fogelman James K ⊚ 661-0232
3267 *Roemer Margie
3268 Ries Anna Mrs ⊚ 661-8239
3269 Halloran Thos G
3271 Pekel Herb 481-3791
3273 Armor Terry A 481-6612
3277 Allen Maurice J 662-5655
3278 Schooler Depthy M Mrs 481-2718
3281 *Clabough Earl P 662-9862
3283 Vacant
3281 **Clabough Earl P 662-9862
3283 Vacant
3287 Lesoganich Paul M 662-8870
3289 Mc Nett Malcolm M 662-4549
3291 Mueller Kenneth P 661-7958
3293 Roberson Edison E 662-2717
DAYTONA AV ENDS
3301 Brenner Cath E 662-5540
3303 Heber Vane J 662-0571
3305 Heber Vane J 662-0571
3307 Nelson Mc Donald S 461-0372
3313 **House Pam F 661-6411
Kasper Alphonse J 661-9371
3315 Lofd Terence W 662-8282
3317 Oerther Kenneth J 662-6097
3319 Wabb Charles E 481-8674
3323 Farrer Lawrence A © 662-0472
3325 Shaw Wm J 662-2188
3327 Little Jeanette D Mrs 662-0890
3326 Thompson Robt D 662-0799
3335 Haas Frances A 661-6083
3337 Smith Wm J 662-9033
3339 Mitsos Constantine N Rev 661-6439
3341 Ware Saml M 661-7913
        3283 Vacant
```

<u>TP</u>

LAKEWOOD AV (CORRYVILLE) FROM 3135 JEFFERSON AV W

ZIP CODE 45220 47★Prechtt Deborah 861-0596 ★Del Corso Leonard J 281-4270 BISHOP INTERSECTS

LAMBERT PL (MT LOOKOUT) —FROM 1 BLK WEST OF 1001 OMAR PL EAST

ZIP CODE 45208
3253 Gardner Ward D ◎ 321-5834
3255 Murphy Edw L ◎ 321-4088
3257 Sweeny Andrew E ◎ 871-1797
3260 Mc Clellan J Micheel ◎ 321-0309
3261 Roberts Carl J ◎ 871-2981
3264 Arnold Thos ◎ 321-4042
3265 Starkey Bernard S ◎ 321-8726
OMAR PL BEGINNS
302 Reiter James F 871-8474
3303 Shannon Juse K Mrs ◎ 321-4055
3306 ★Hock Thos P ◎ 321-7488
3307 Blank Louise I Mrs ◎ 321-892
3309 ★Edwards David S ◎ 871-9148
3310 ★Kelsey Michl C @ 321-4152
3311 Ahlstrom Michl ◎ 871-4388
3312 Gaines Terry D ◎ 871-9275
3313 Compston John J ◎ 321-1112 ZIP CODE 45208 3316 De Vorc Raiph E © 871-0949
3317 Richter Elsa K Mrs © 321-7461
3318 Stocker Ross © 871-2348
3320 Kammer Theresa A © 321-0460 3325 Vacant 3329 Wu Virginia L Mrs © 871-5971 3332 Eby Clyde R © 321-6057 HERSCHEL AV INTERSECTS

LAMBSTON ST (CUMMINSVILLE) FROM 4416 COLERAIN AV NORTHEAST

ZIP CODE 45223 WASHBURN EDNS

LANDON CT (AVONDALE)—FROM 3400 BURNET AV EAST ZIP CODE 45229 23* Ashley Robt 24 Vacent 25 Howard Walter ® 26 ★ Jones Sylvia 27 White David 28 Smith Allene W Mrs ⊚ 281-0843 30 Vacant 31 Vacant 32 Vacant 32 Vacant 33 Coleman Leon 861-3673 34 Anderson Jordan 751-6529 35 Shamel Sarah Mrs 221-6193 36 Anderson Joe 961-5127 37 Mitchell Lorene Mrs ⊚ 961-5019

```
LANE AV ---FROM 2107 SELIM AV EAST
ZIP CODE 45214
1646 Hilltop Concrete Corp ready mixed
251-1600
Hyllgarth Co Inc real est 251-1100
1653 Olding Mildred C Mrs © 471-8649
LANG ST —FROM 100 E MC MICKEN
AV NORTHEAST
ZIP CODE 45210
1705 Vacant
1706 * Alexander Johnnie M Mrs
*Curtia Cole
*Kenneny Charlie
1709 Vacant
1711 Monnie Terrance R
1713 Vacant
1713 Vacant
1715★Hurley Algine 381-4234
E CLIFTON AV INTERSECTS
E CLIFTON AV INT.

1801 Apartments

1*Redding Glorita

3 Burton Mable

4 Vacant

5 Vacant

6 Madden Donald
1805 Apartments
1 Vacant
        1 Vacant
2 Pinkston Willie M
3 Smith R
    4 Buchanan Saml
5 Vacant
6 Vacant
PEETE INTERSECTS
 1905 Vacant
     PEETE INTERSECTS
MULBERRY INTERSECTS
GOETHE INTERSECTS
DORSEY INTERSECTS
```

LANGDON FARM RD (PLEASANT RIDGE)—FROM 6900 READING RD

ZIP CODE 45237

ZIP CODE 45287
1800 * Bogart James
1802 * Toledo C A
1804 Apartments
1 * Lowden C A 631-0318
2 Roysdon Earl V 731-3016
3 Holder J 4 ★ Ratterman Joseph F 351-3533 4 ★ Ratterman Joseph F 351-1806 Apartments
Bsmt ★ Cleary Dan P 531-8024

1 Mc Nabb Clara T Mrs
2 Bursztyn Icek 631-1798

3 ★ Depre Michl J 531-1499

4 Shick Gordon R 731-8627

5 Sullivan A D 631-6802

6 ★ Connor J A 731-9540

1808 Apartments 6 * Connor J A 731-9540
1808 Apartments

1 Heller Robt F 731-2259
2 * Merrick Ted N 731-6693
3 Magness Clifford 631-5127
4 Messer Ann M Mrs
5 * Neal H
6 * Hudson Wendell R 531-2715
1816 Apartments
Bentt Sheffleld Willmond B 731-6136
1 * Kennedy R
2 * Blackburn Harold 731-0363
3 No Return

2*Blackburn Harold 731-0353
3 No Return
4*Vairo J
5*Bedow R
6*Driffneyer K
1818 Apartments
1 Metzler Thos A
2 No Return
3*Nepomny Aschy Y 531-7968
4*Rashkovsky Victor 531-7715
5*Wagers Bruce 731-6186
6 Criswell Margo
1820 Apartments 6 Criswell Marge
1820 Apartments
1 *Fraze Tom 531-0490
2 Rodell Fred W 531-2053
3 *Wiseman Wm T 531-8621
4 Smith G Alberta
5 *Kuhn R
6 Brady John T 361-8317
1822 Apartments
1 Kellar David 731-4195
2 Ponder S
3 * Jorgenson Kevin
4 * Fishkin Isak 831-8546
5 Jewell Lowell T 531-6872
6 Baumer Robt F II 731-0016
1836 Apartments

6 Baumer Robt F II 731-0016
1836 Apartments
1 Casey Anna R
2 Doerman Charles L 351-8497
3 *Witt J
4 Telles Paul A 351-8877
5 * Marinelli Gene 531-5166
6 *Volk Lorna J 731-6754
NEWFIELD ENDS
1838 Apartments 1836 Apartments Bant Kirschbaum Allen L 351-1297 1 Nadel Wm 631-6886 2★Hyland C

1974 3★Long W 4★Vega Silvano L 531-5976 5★Vega Martin 6 Hale Wade 731-7351 6 Hale Wade 731-7351
1840 Apartments
1 Zeichner Ruth Mrs
2 Fuchs Isidore C 631-2419
3 Freeman Dorothy Mrs 631-4964
4 Rouda Frances M Mrs 351-3251
1844 Woebkenberg Marilyn Mrs 731-0006
1846 Loeb Albert 631-2158
1848 Jordon Charles 731-5988 1844 Woebkenberg Marilyn Mrs /31-000
1846 Loeb Aibert 631-2755
1848 Jordon Charles 731-5988
1849 Apartments
1 Vacant
2 Stephens Rebecca W Mrs 351-2231
3 Langsdale Win L 351-8134
4 Myers Dani D 531-5209
5 Robbins Nora A 531-1820
6* Mullenix David C 531-2058
1850 Wonderly Tyrone H
1851 Apartments
1 ★ Creech Clarence A 531-0973
2★ Gilligan Violet 731-8998
3★ Daniels Marvin L
4 Dunn Wilms T Mrs 631-3967
6★ Barr K
6 Jardine David R
GRAFTON AV ENDS
1852★Cooper Ken D
1854 Ritchie Francis B
1565 Apartments
1 Joseph Golda S Mrs 731-7543
2★ Monday Jerry 351-8563
3★ Tummler Karen 631-5742
4 George Etta Mrs 531-2934
1860 Apartments
1 ▼Dawn J
2★ Ryan B
3★ Pitkin David W 351-1159
4★ Easter E 531-7640
5 Ragle Flora 731-3261
6 Morris David A 351-8042
7★ Orchard John S 531-2434
1866 Apartments
1 ★Gross Dennis B 531-8567
2 Gilbert Pansy L Mrs 351-7481
3★Jones H
4 Norris Loretta G Mrs 631-8663
5★ Sidelko Steve
100

4 North Lorenta G Mrs 631-806
5*Sidelko Steve
1870 Apatrhænts
1*Hammons Paul C 351-0120
2*Butler Henry L Jr 631-8145
3*Lang D L
4*Chun Kilke
5*Smith A

5★Smith A 6★Little Mary 631-9226 6*Little Mary 531-220
1872 Apartments
1 *Evans Bruce K
2*Hursy C
3 Roellig Paul H 631-0968
4 Walden Junnita Mrs 731-8366
5*Adamkiewicz G
Jones Pauline Mrs 631-1787
1874 Apartments

1874 Apartments 1 Vacant

1874 Apartments

1 Vacant

2★Orlando C

3★Gaines Richd 351.7567

4 Crawford Jim D 731.2862

5★Woodyard Dean A 531.0736

6★Dorsey John D 631.0257

1878 Apartments

1 Vacant

2★Robinson H

3★Firt Michl 531.6690

4★Martin A

5★Benedict Jeffrey P 531.1630

6 Hendren Richd J 631.8951

1882 Apartments

1 Brandes Charles E

2 Gray Tilman 631.5713

3 Paine Gary L

4 Sena Mary R Mrs 351.4860

5 Vacant

4 Manning M

1884 Apartments

1884 Apartments

1*Rhoten Barry 351-9095

2 Edwards Bob 731-1466

3*Palmer Robt V 531-2496

4 Levine Rose 531-3881

5*Gower C

6 Payne Robt L 731-8605

1886 Apartments Bsmt Mc Guire F D 631-4163 Bamt Mc Guire F D 631-4163
Asher Tommy Jr 361-7308
2 Gann Howard R 351-4590
3*Mugraner Fracia
4*Biellauskas D 731-9273
1888 Knight Bennie L
1890 Binkley W
1892 Vacant
1894 *Dahl Otis Jr
1897 Apartments

1897 Apartments 1 Brossart Frank C 2 Vance John R 351-6147 3 Gabbard Arnold 351-0802 3 Gabbard Arnold 301-0802
4 Hammer Frank E Jr 731-9542
5 Vacant
6 Richter Charles F 351-8411
1899 Mc Donald Gerald W
1901 Butterfield Mark G

1903 Apartments
1 Feldhaus Louis P 731-3644
2*Keck Hubert T 731-2870
3*Watring Ronald L 531-5065

4 Meagher Joseph X 631-1465 5 Vacant 6 Vacant 1910 ★ Lutt Terry D 351-4561 1910 **Lutt 1erry D 551-4061
1911 Apartments
1 **Distler H
2 **Yee C
3 O'Leary Dani J 731-4541
4 Merriweather Andrew J 631-5179
1912 **Bilby Steve E 351-0108 1913 Apartments
1 * Shipley H
2 * Barlage Joseph C 531-8974
3 Vacant
4 * Benavides Mary

4★ Benavides Mary
1916 Apartments
1 White Evelyn 351.4458
2★ Burkgauch C
3★Gibson Herbert L 531.6184
4 Barr Robt A
5★Rigsby Robt J 531.8846
6★Gough P 531.7474 6*Gough F 031-444
1917 Apartments
1 Spangler Marcia S
2*Brinker D
3 Perkins Michl J 531-8929
4 Davidson James P 631-4106
5 Vacant
6*Coburn Choster 631-3227

6 * Coburn Chester 631-3227

1918 Apartments
1 Shah Kiranchdra 731-0414
2 Jones Herbert L Jr 351-5754
3 * Anderson Prince Jr 521-6362
4 Yuellig Walter G 631-2568
5 Zapata Gustav 531-1650
6 Slack Richd D

1919 Apartments
1 * Knight C
2 * Gumm Rodney Jr
3 Hodge Cindy M Mrs 351-0813
4 Larue Jerry 731-5766
5 Vacant

5 Vacant
6 Cosco Thos E 351-9024
1920 Apartments
1 Bhatia Chandler K 531-0571
2 Snyder Dailas J 731-7881
3 Minges Dave W 631-5759
4*Kamper Bobbie Mrs 351-906
5 Henson Dwayne W 531-3449
6 Williams Robt K 1922 Apartments 1 Vacant

1 Vacant 2*Yu Kyungsang 351-1196 3 Vacant 4 Kadetz Nettie Mrs 731-4254 5 Vacant 6 Clark Linda Mra

1924 Landa Mrs
1924 Langberry Paul
1926 Stark Geo A 731-9408
1931 Apartments
1 Balson P Muriel Mrs 351-7473
2 Wait P
3 Vacant
4 Kraft Howard R

1935 Apartments
1 Winkler Emil M 351-0609 2 Mappes Frank A 3★Campbell C M 531-1592 4★Itakin J

4 * Itskin J
RHODE ISLAND INTERSECTS
1836 Apartments
1 Singer Ruth E
1 Evans Dorothy W
2 Sickinger Edwin E 531-6251
3 * Mericovitz M R 731-0253
4 Cook Margt M Mrs
1960 Shead Labethel 631-0155
1961 Veard Ronald L 631-0071
1962 * Kilpatrick Larry R 631-0712
1963 Vacant

1962 Kilpatrick Larry n 93-7-12 1963 Vacant SEYMOUR AV INTERSECTS EAGLE CT BEGINS 2020 Kenwood Chrysler Plymouth Garden Lot 591-2525 2150 Seven Up Bottling Co 242-5151

122

PENN CENTRAL CROSSES

WICHE BEGINS

2200 Spinney's Food Shop gro 731-3304
2204 Norge Laundry & Dry Cleaning
Village self serv 681-8422
2205 Berrows Corp sign pntrs 731-6000
2210 Bradford Wayne
Miller Ornar S

2212 Schuater's Inn restr 631-1331
2214 ★White Eva
2217 Muller Industries Inc varnish mfrs
351-7300
2218 Braunstein Dorothy M Mrs ⊚
2222 Clements Charles G
2224 Ortn Clemens G ⊚ 731-5007
FARMDALE RD BEGINS
2226 Eurove Saml ⊚ 631-1013
2234 Bahr Henry F ⊚ 731-0107
2236 Hilton Davis Chem Co (Div Storling
Drug Inc) 351-1300
2238 Jennings Evelyn V Mrs ⊚ 531-1029
2242 Sewell Ronald L ⊚ 351-7087
2246 Hughes John C ⊚ 531-9863
ELBROOK AV BEGINS
2316 ★Highlander Ernest E 641-9231
MAYFLOWER AV BEGINS
2324 Mc Cane Chester C ⊚ 631-6733
2324 Mc Cane Chester C ⊚ 631-6733
2324 Cunningham Relda M ⊚ 731-5878

<u>TP</u> ✓

SEYMOUR AVE 1969

			470	
KI	142	1 1943 APARTMENTS	2 ANDREWS MARIE E MRS	PAT & JOE'S COMPLETE HOME
.,	SEYMOUR AY -FROM 7100 PADDOCK	1 BERMAN ISADORE 531-0443 2 SMITH TIVIS R	631-6037 3 THOMAS I	FASHIGN SHOW ROOM (STGE)
- 1	RD SOUTHEAST	3 PLOST BENJ 351-2623	4 RIDGEWAY HENRIETTA E MRS	2250 CINCINNATI GARDENS INC
T	NO'S REVERSED	4 THOMPSON FRANCES L MRS	731-0009 1993 APARTHENTS	731-8300 CINCINNATI ROYALS
1	ZIP COOE 45237	631-1532 5 LUERSSEN WM H 731-3357	1 YOTHER HERMAN 631-7107	PRO-BASKETBALL CLUB
- 1	1439 KAUFMANN FRANK J 1464 LAGAN PATK H 761-7092	6 LETTER BRENT 731-2613	2 NUBER CHARLES F 351-7880	731-6060. THEATRE CANDY & POPCORN CO
1	1466 KAHN ISAAC I 671-1822	1947 APARTHENTS 1 WALTZ FRANK C 731-4946	3 RIKER JAY A 631-0713 4 ALEXANDER MAYME M MRS	CONCESSIONERS 631-4955
- 1	1492 HARRIS LANNIS # 761-7417	2 FRANK EVELYN W MRS	731-0285	MIDWEST SPORTSERVICE INC
g	1514 CORNETT GENE • 1524 SOBEL JACK	731-0662	S SATTLER JOSEPH G 731-3609 6 ROSEN HARRY 631-0661	CONCESSIONS 731-9652 2270 VACANT
1	1530 SIMS KYLE 761-7347	3 NEEDELMAN JACOB 731-5758 4 WEINER LOUIS 251-5134	JOYCE LA BEGINS	LANGDON FARM RD INTERSECTS
TE	1600 MORROW ARMY RESERVE TRAINING CENTER 351-6505	5 STEVENS WM M 531-3084	2004 DE GRASSE WESTON 631-6664	2280 PADGET PAUL AUTOS USED
- 1	ARMY AREA MICE SHOP	6 HERBST BENJ 531-7182	2005 APARTMENTS 1 SEESKIN ANNA MRS 731-2167	CARS 631-8875
	351-6505	1948 APARTMENTS 1 CHOMEL JOHN A 731-5906	2 GIRTON LENA H 351-1882	2300 SCHOTT INC (USED CAR DEPT)
	ARMY RESERVE TRAINING CENTER (ARMY ADVISOR)	2 STEWART STEVEN L 531-6273	3 BAUM JOYCE M 731-2540	731-0e00
- 1	351-6505	3 HAYES N 531-4928 4 DEHLER HERBERT R 351-7745	4 KUHLMAN JOHN C 531-2642 S SILVERSTEIN RONALD A	2375 ECONOMY CHEVROLET CO (BR) USED CARS 631-6425
_	1601 APARTMENTS	1949 APARTMENTS	351-6551	0325 CARS 031-0423
ا ڊ	A HENDERSON NETTIE W MRS 731-6857	1 VACANT	6 ERDMAN DOROTHEA MRS	
•	8 VACANT	2 ROSEN LEON 351-6726 3 STEINBERG IDA S 351-2736	351-0865 2006 HICKOK GEO M 531-0563	SEYMOUR AV E -FROM 7100 VINE
.	C BAVERMAN L M MRS 531-0349	4 BOYLE FLORENCE A 531-2398	2008 VACANT	EAST
.	D HARRISON JAMES 1611 APARTMENTS	5 ROBINSON FREDONIA MR5	2009 ABIRACHED JOSE 731-1221	710 0005 45016
- 1	A SHAW LOUELLA 351-5637	531-7743 6 COX HENRY	2010 JOHNSON STANLEY E 731-3342 2011 STRIFF FRED C	ZIP COOE 45216 6 POLLARD JANE A MRS 821-3362
- 1	B MC COY BETTY J 631-1539	1951 APARTMENTS	2012 KIEHL RAYMOND W 531-5756	9 SEYMOUR SHELL OIL CO 821-9835
1	C EHRENFELD PETER REAL EST 731-5683	1 MOSS HELEN M 531-7092	2013 APARTMENTS	15 CLARK EUG • 821-0026
, [D SCOTT BESSIE A MRS	2 MITCHELL CHARLES L	1 WALKER E 2 KOHN HILDA 351-3487	17 CLEMENTS CHARLES M 821-0744 NO RETURN
1.	1615 APARTMENTS	631-1266 3 MARTIN CHARLES L 631-1266	2 KOHN HILDA 351-3487 3 RITTER BETTY MRS 631-5988	18 CITY FIRE DEPT (ENG CC NO 2)
	A CORYELL MARY E B LOWITZ LILY A MRS	4 SANDOW JOSEPH E 351-0361	4 STOOPS RICHD R 631-9905	821-9731
	531-1429	5 SMITH STANLEY G 351-3339 6 FOX NORRIS J MRS 731-8501	5 THAYER BYRON E 531-5257	CITY FIRE DEPT (ENG CO NO 48) 821-9731
	C ARONOFF MARIAN L MRS	6 FOX MORRIS J MRS 731-8501	6 ENGLE DAN L 731-2707 2014 CDM8S CLARENCE H 351-6033	CITY FIRE DEPT (LADDER CO NO
ad	531-1538 D FOGEL WM 531-2603	351-1793	RHOOE ISLANDS AV ENDS	14) 241-2525
, I	1621 APARTMENTS	1955 SAYRE CHESTER V 731-0345	WS ROSELAWN PARK (ENTRANCE) 2017 APARTMENTS	LEBANON INTERSECTS
ľ	A LEVINE ARNOLD S 731-1970 B DU BOIS GAIL A 531-5423	1956 VACANT 1957 MUIR LAWRENCE W 531-7243	1 HARVEY HERMAN E 351-5782	110 BUTSCHA A & E CO SHT MTL
- 1	B GRAHAM THERESA A	1958 VACANT	2 PARSONS HILDEGARDE K	WKRS 761-1919
1	C CRAVEN GARY D 531-0022	1959 APARTMENTS 1 HAUER ABR	3 LEHER MODSEY MRS 4 NEWMARK EVA MRS 731~7918	MARKET PL BEGINSLONGVIEW INTERSECTS
d.	D GRDSSMAN 1DA L MRS 531-5468	2 GOLDE EVA MRS 731-3987	5 KENNEDY MARJORIE J MRS	OKLAHOMA BEGINS
0		3 COLVIN LAWRENCE 731-6085	6 HAVERKOS LARRY S 731-0475	PADDOCK RD INTERSECTS
_	1645 APARTMENTS	4 WOLFSON LILLIAN 731-0142 5 MORRIS CARL W 731-3235	7 BLACKBURN BRUCE ¥ 731-3264	
	A HASLITS M B van maanen evert f	6 KRAKDVSKY JACK 351-2891	2019 APARTMENTS	131
	731-4607	1960 SHAFF PAUL H 731-3390	1 FREDE GEO J 631-0384	SEYMOUR AV W (CARTHAGE)—FROM 7100 VINE WEST
	C RITTER PHILIP JR 351-5498	1964 HAHN JEFFREY 631-0645	2 GLEICK MIRIAM F MRS 531-7332	1
	D CDX HAZEL A 1657 APARTMENTS	1968 APARTMENTS	3 KNOX PARRIS B 351-5456	ZIP CODE 45216
	A VACANT	1 LUEBBERS LAWRENCE F 531-2801	4 SPIGEL FANNIE H MRS 631-3785	1 SHOUSE IRENE J
- 1	B DUDLEY JOHN F 531-0503	2 NELSDN MARGT V 731-8483	5 SEBASTIAN CHRISANTHY MRS	2 BARROW MYRTLE M MRS
	C REDHON BARRY L 531-2219	3 LABOWITZ KATE J 351-0570	631-0265	761-3516 3 HAARMAN HELEN 821-2776
	O VACANT 1662 RICHEY ROBT F 631~0528	4 CLARK DAVID 731-5376	6 SCHEINER AUG 731-4196	4 SCHABABERLE AGNES M MRS
	1672 SCOTT MARY E MRS 351-3505	1969 APARTMENTS 1 ANDREWS CARL W 731-2168	2021 APARTMENTS 1 MEURER WM L 531-7894	821-7717
}	1676 KELLY TIRE SERVICE	2 CHARLES THEO C 351-6861	2 GRIFFIN HENRY R 731-0165	STREET CONTINUED 11 OHIO SKIN DIVERS (STGE)
'	351-0221 1722 KNAPP SHOES (BR) 531-9299	3 LORIG MARGT	3 MACO A	15 CLARK ARNOLD 761-8086
- 1	1726 APARIMENTS	4 CLIFTON MARION C 631-6303 5 VACANT	4 HUBBARD AMY 351-7289 5 FLINT DONALD V	16 GANNON ROBT L ● 761-2606
- 1	1 CHILDERS FRANCIS V	6 GUINN WM M PRIVATE	6 FICKE SHIRLEY M	17 CLEMENTS CHARLES 821-0744
- 1	2 VACANT 3 WAL5H GARY 731—6967	INVESTIGATOR	2025 SILBURN ROSS L 2027 GUT JAMES B 731-3530	20 RIGNEY CLIFFORD # 821-7487 BALLS RAYMOND 761-7880
- 1	4 BROWNING DONALD H	1 LOEB AMY R MRS 351-1171	2029 APARTHENTS	FAIR PARK AV INTERSECTS
	351-3772 1730 APARTMENTS	2 KAELTER ELSIE MRS	1 BADER FRIEDA C 351-0649	102 SNEED CHRISTINE MAS
SI	1 TULLY WM	631-6102 3 COHEN IDA S MRS 631-0590	2 BURRUS LOUIS ¥ 631-2708 3 FRED SARAH B MRS 631-6481	108 LAMPE JOSEPH 8 * 821-2949
۷ J	2 HUFF CHARLES C 731-9422	4 STELTENKAMP ELMER J	4 SACHS ROSE 531-0325	114 AKRON & CHICAGO TRUCKING CO
- 1	3 ALTMAN HORTENSE B MRS 731-5415	731-8015	5 KERSTING L	(DORMITORY) TEEGARDEN ROBT 761-9540
	4 TUMBLESON H	1973 TURNER JACK F 731-5859 1974 BURRILL GILES M	6 TORRY NEIL A 531-6984 2053 WILSON DONALD T 731-4303	115 SAINT CHARLES BORROMED
	1750 ZAYRE CORP 531-4855	1975 VINCENT FRANK	2055 SMITH RETTA	CATHOLIC CHURCH (RECTORY)
1	1776 SEE-MORE BOWLING LANES 731-5779	1975 VINCENT FRANK 1976 SCHELLING JOSEPH E	2057 APARTMENTS	821-2971 119 ONEY JAMES L 761-2824
	197-0114	731-2939	1 HETH CHESTER E 731-1732 2 NEAL FRED 631-0798	123 MOUCH THOS K + 761-1831
- 1	170	1977 APARTMENTS 1 HUTCHINSON ROBT L	3 VACANT	124 CLARK RICHD # 761-5925
	READING RO INTERSECTS 1850 JONES J A CONSTRUCTION	751-1769	4 BARNES BERTHA 731-9132	127 HOHLT WM H # 821-8376 DRAKE HAROLO 821-3347
- 1	(UNIT INC) 531~1810	2 RUSH B	5 HATT LDUIS H 531-0488 6 YANCY MICHL 351-5813	129 PUTTEET AMBROSE D .
- 1	UNIT INC LAND DEVELOPERS	3 BROWN STEPH H 4 LEVINE HARRY 631-7737	2061 APARTMENTS	821-4429 VAN ZANDT JACK # 761-4530
1	531-3732 A R A SERVICES (SWIFTON	5 VACANT	1 HUSSONG JOHN F 731-5964 2 THOMAS MAYNARD 351-0402	VAN ZANOT JACK # 761-4530
ŀ	CENTER) VENDING MACH	6 LUERS RAY	2 THOMAS MAYNARD 351-0402 3 MC GINNIS CAROL 351-4826	761-1425
J	731-3078	1980 MADOOX JOSEPH A 731-9712 1981 APARTMENTS	4 FOWLER FRANK G 531-3242	135 KNOOP LESTER M • 821-7817 VAN KIRK AV INTERSECTS
- 1	CREST HILLS COUNTRY CLUB PRO-SHOP GOLF EQUIP	1 FRUEHLING SAE	5 COLLINS MICHL W 631-2007 6 NEIGHBORS WM A 531-4221	200 JAMES WILLIE F
1	731-9006	2 BUGAR MICHL J 631-7259		BAKER RALEIGH
ı	1926 BOBERG KENNETH G 531-9231 1928 MIRARCH FRANK A 351-2569	3 HORWITZ HAROLD 351-4270 4 LEHER BENJ 531-6256	2065 APARTMENTS 1 WILSON ROBT D 531-1679	ELDRIDGE BLANCH 203 NAYLOR MARIE E MRS 761-0854
1	1928 MINARCH FRANK A 351-2569 1930 ELLIOT JOSEPH JR 351-4878	5 YAZDIAN ALI	2 CRIST GLEN R 731-1461	203 NAYLOR MARIE E MRS 761-0854
i	1931 STANDARD DIL CO (BR) GAS	6 SMALL WM	3 RAND R	211 ALLEN DAVID E • 821-6481
	STA 521-9685 1932 VACANT	1982 CAPLAN MURRAY C 631-8973	4 PARRETT CLIFFORD M 351-2497	215 COLEMAN EVELYN M MRS • 761-7056
	1934 THOMAS RUSSELL A	1983 APARTMENTS 1 KURESMAN SAML 531-3495	5 FRANKENBERG DOUGLAS H	218 LUX ANNA A MRS .
-1	1935 SWIFTON VILLAGE (RENTAL	3 KATZ IRVIN 351-5586	531-4613	221 PENDLETON BILLY R 761-2490
J	OFC) 531-6686 APARTMENTS	4 FRANKS IDA MRS 631-0489	5 HUTCHENS B E 351-3322	PENDLETON ELVIN J 222 PEGGY ANNE'S BEAUTY SHOP
ļ	1 SOMMERS BERTHA M	5 VACANT 6 VACANT	2069 SHELTON S 2071 RYAN RUBY E MRS 631-9731	821-8066
-	2 KOSHOVER MICHL	1984 HUTZEL BETTY E MRS	2081 HERN SAM MARINE	BENDER AVERY 0 . 821-8066
	3 LEAGUE OF WOMEN VOTERS OF CINTI (MEETING HALL)	1985 APARTHENTS	DISTRIBUTORS INC BOATS	223 PENDLETON ESTIL B • 761-0829
- 1	531-0600	1 SMITH EDDIE L 731-5916 2 HEDRICK PERRY	731-1072 2085 CONEY CHEF 731-4200	227 MORAN DOROTHY N MRS 4
	4 SILVIAN MAX 631-5592	3 EICHBAUM JACK A 531-3125	DEMRIC ENTERPRISES	821-8863
	5 BARNETT CORRINE MRS	4 ALTHARK MORRIS M 531-8438	731-4300	23D ROOTS RICHD C • 761-1917
		5 HUMPHREYS JAMES W	2092 KARL'S PONY KEG BEER CARRY DUTS 631-4674	233 FRERICK WM A . 821-6122
	631~3499		2095 HALL ROBERT CLOTHES	234 WHITESCARVER VERNON 4
	631~3499 6 SNEDEKER HELEN 8 MRS 631-4627	631-6486 6 JACKSON THOS E 531-1889		761~0988
	631-3499 6 SNEDEMER HELEN 8 MRS 631-4627JOYCE LA ENDS	6 JACKSON THOS E 531-1889 1986 MATUSZEK JOHN R 731-2399	731-1200	
	631~3499 6 SNEDEKER HELEN 8 MRS 631-4627	6 JACKSON THOS E 531-1889 1986 MATUSZEK JOHN R 731-2399 1989 BECRAFT OLIVER W 731-9487	731-1200 2098 SWIFTON SUNDED SERVICE	ROSEWOOD INTERSECTS 237 YOUNG JACK 821-2207
	631-3499 6 SNEDEKER HELEN B MRS 631-4627	6 JACKSDN THOS E 531-1889 1986 MATUSZEK JOHN R 731-2399 1989 BECRAFT OLIVER W 731-9487 1991 FULK C F 631-0529 1992 APARTMENTS	731-1200 2098 SWIFTON SUNDED SERVICE 531-9442 2174 CINCINNATI MERCHANDISE	ROSEWOOD INTERSECTS 237 YOUNG JACK 821-2207 251 BALTIMORE & OHIO RAILRGAD
	631-3499 6 SNEDEKER HELEN B MRS 631-4627JOYCE LA END5 1936 VACANT 1939 DEVAUD J HENRI 631-4399	6 JACKSDN THOS E 531-1889 1986 MATUSZEK JOHN R 731-2399 1989 BECRAFT OLIVER W 731-9487 1991 FULK C F 631-0529	731-1200 2098 SWIFTON SUNDOL SERVICE 531-9442	ROSEWOOD INTERSECTS 237 YOUNG JACK 821-2207 251 BALTIMORE & OHIO RAILROAD CO (FRT STA) 821-0811
	631-3499 6 SNEDEKER HELEN B MRS 631-4627	6 JACKSDN THOS E 531-1889 1986 MATUSZEK JOHN R 731-2399 1989 BECRAFT OLIVER W 731-9487 1991 FULK C F 631-0529 1992 APARTMENTS	731-1200 2098 SWIFTON SUNDED SERVICE 531-9442 2174 CINCINNATI MERCHANDISE	ROSEWOOD INTERSECTS 237 YOUNG JACK 821-2207 251 BALTIMORE & OHIO RAILROA

<u>TP</u>

Carthage Court

Cincinnati,

Telephone 621-9143

Street Main 1440

Gincinnati,

-0334 241 m 21 (AC TELEPHONE

40 East McMicken

CARPLIN PL (AVONDALE)CONTD	١.
520 LEBIS BR U 4 221-0120	ľ
HARRIS LULA 861-1088	١.
221-2618	١,
524 SPENCER CLOTEILIA HRS 4 751-2484	L
526 BRYANT EVERETT 961-6688	Ŀ
INDDAN FRATE 221-6659	L
527 WILEY AURTRES C ● 221-1086 529 MURVIN BECTON 861-7029	Г
530 GUIN LINCOLN • 221-4795 530 GUIN LINCOLN • 221-4795 532 MILLER WILLIE J • 861-4799 533 CARTER PHILLIP • 751-8415 534 GOOMS WILLIE P • 281-4012	l
533 CARTER PHILLIP • 751-8415	L
534 GOMS WILLIE P # 281-4012 	ľ
TACANT	ı
538 MADARIS DOROTHY J MRS 539 VACANT	1
DUEEIN INSEPH 861-1389	2 2 2 2 2
540 KELLY ELIZ H MRS @ 221-3783 541 WATSON JESSE REV @ 861-6808 543 GREEN HENRY E @ 961-2593]
543 GREEN HENRY E ■ 961-2593 545 Hoskins Madison ● 751-0077	13
545 HOSKINS MADISON + 751-0077 54T HENDERSON WILLA M MRS +	:
861-7649	١.
548 DANIELS CLYDE • 221-1950	1 1 1
549 BAUER SAML @ 281-6472 550 MATHES EDDIE L	13
551 MYRICK CLEVELAND • 751-6367	-
551 MYRICK CLEVELAND • 751-6367 552 CLARKE EDW G • 221-4041 THOMAS GUS 861-3825	
554 NICHOLS CLARA MRS @	:
221-7926 Perdue Marion 861-9973	
READING RD INTERSECTS	-
	li
17	13
CARR ST -FROM 1100 WEST FRONT NORTH	1
	1
ZIP CODE 45203 513 EARLY & DANIEL CO 521-0662	1
21 ZIP CODE 45203 (NOT OPEN BETWEEN 513 & 640)	١.
(NOT OPEN BETWEEN 513 & 640)	l
PENN CENTRAL UNDERPASS 	ı
SOUTHERN RY CROSSESBUDD BEGINS	ŀ
640 CUSTOM FORGE SHOP	
BLACKSMITHS 241-3848 656 DEVOU V N SUPPLY CO MACH	1
5UP 241-3549 709 FRANKLIN BEN PRINTING CO	'
709 FRANKLIN BEN PRINTING CD 621-0120	1
711 SKEFFINGTON'S FORMAL WEAR	
FORMAL WEAR 621~3004	١,
	1
134 CARRAHAN AV (BOND HILL)—FROM	١,
5500 READING RD EAST	1
ZIP CODE 45237	
1710 WERST HENRY W @ 242-8558 1711 GUIDARA FRANCES F @ 1712 NC CARTY MICHL J 242-0923	,
1712 NC CARTY MICHL J 242-0923	,
1715 MANTEL PEARL MRS 242-1683 1716 VACANT	,
1717 OWEN FRANCES E MRS .	1
242-9528 171B VACANT	1
1719 HARRIS GEO T HORSE TRAINER	•
242~0850 MULLALLEY EDW M	
1722 HUNTER ADELE N MRS .	1
242-0797	1
SARTER WILLIE 242-0896 1723 SCHMIDTGDESLING HILDA W	,
MRS 242-9645	
BUENTE HELEN A 1727 VACANT	1
1728 BROWN CLARENCE E .	1
242-0217 Brown Pearly M Mrs	1
1731 MC CONNELL PHEATTER	
242-1890	
DENTHRIFF THADDEUS 242-0781	:
CARRAHAN CT BEGINS	١.
1734 BUDNIK DORA MRS • 242-9233 1735 GUICK RDDSEVELT 242-0784	
1736 GROSSMAN SARAH • 242-9233 1739 SELTZER MORRIES • 242-9296	١.
1739 SELTZER MORRIES • 242-9296 SIEGEL SARAH MRS 242-9332	-
1740 VACANT	1

1740 VACANT 1741 BORTZ MAMIE G MRS 242-9565 JOHNSON MARGT V 242-6951 1743 MONLEY KILLIS C JR .

1743 MONLEY KILLIS C JR ◆
242-6879
1746 LAZARUS JOSEPH H 242-0960
MINK CLARA E MRS 242-0778
1747 GABBARO DAVID E ◆
DEES SHIRLEY H MRS
1750 ABRAHAM LOUIS M
KUNNELL WH C 242-9087
1754 DURKIN JAMES F ◆ 242-9697
FLAHERTY HELEN E MRS
242-2915
---NEWFIELD AV INTERSECTS

1237 BIMMERLE CHARLES F .

921-0535

```
1969
                                                                                        134
CARRAHAN CT -FROM 1731 CARRAHAN
AV SOUTH
  CARTHAGE CT -FROM 2250 SEYHOUR
AV SOUTHEAST (CONTINUATION OF
CARTHAGE AV NORWOOD)
                                                                                        ---ZIP CODE 45212
5830 ECONOMY CHEVROLET (STGE
                                                                                      CARREL ST (COLUMBIA)-FROM 4018
KELLOGG AV NORTHEAST
 RELLIGG AV MONTHEAST

--ZIP CODE 45226

217 SECEN MATT 321-9139

222 VACANT

--HCLEROOK AV ENDS

224 FERDON DEWEY ● 321-0600

225 WHITINOTIN WH.

227 WEBER GEO ●

230 LITTLE PAUL G HAULING ●

231-0752

233 VACANT

234 WEBER MOLLIE V MRS

235 TAYLOR PHYLLIS R MRS

--DUMONT INTERSECTS

--PENN CENTRAL CROSSES
  259 SHAFFER CHARLES . 871-1084
                                                                                          --- INTERSECTS
 CARY AV (COLLEGE HILL)-FROM
1700 CEDAR AV NORTH
                                                                                       278 BAUMAN ALMA @ 321-7276
MILLER CORNELIA MRS
    321-7308
---AIRPORT RO INTERSECTS
  CARSON AV (PRICE HILL)-FROM
3700 WARSAW AV NORTH
 ---ZIP CODE 45205
1010 SAINT LAWRENCE PARISH
5CHOOL 921-4996
1019 HUFF EUG M & 471-3411
1021 ALLEN HAROLO S &
1023 NO RETURN
KREKELER EDWIN C 251-5773
1025 LYNCH ROSEMARY 921-6510
SISTERS OF CHARITY CONVENT
                                                                                        681-2567
CORBETT EONA J MRS
681-1862
5911 APARTMENTS
                                                                                        5911 APARTMENTS
1 GRANT STEPH A S41-3656
2 GERRUS SAM P 542-0429
3 GALLACHER WH E 541-4388
4 NULLIN E CATH WRS
542-2759
5914 APARTMENTS
921-6510
                                                                                                4 APARTMENTS

I DE CORREVONT ANDREW
542-3229
2 PAYNE RON L 681-2896
3 SHINKLE HERBERT L
681-4791
4 JACKSON ROBT F 541-5999
7 APARTMENTS
1 BIRMINGHAM MARTIN L
541-7661
2 RACZKO WM 681-4650
3 MAGGUIRE MAUREEN 681-6688
4 HEITHAUS VIRGINIA L MRS
541-2239
  THADAY EOLL
                                                                                      5923 APARTMENTS
                                                                                       6025 KLEEMEIER STELLA H
681-0881
HENSHAW ELLEN A 541-2468
6028 SWEENEY RICHD T ● 542-0363
6030 LEE DUROTHY C MRS ●
681-0662
6031 KNUEPER HERMAN ● 541-5866
                                                                                      GO31 KNUEPFER HERNAN © 541-5866
GO32 RAHN RICHO F © 541-6184
GO35 STOLL CHARLES C © 681-0460
GO37 STEVENS JOHN W © 542-5443
GO49 PATER MARY L MRS ©
542-6059
GO35 POTYNTER DALE L © 542-1261
GO55 FALK WM A © 681-0591
——ELKTON PL ENDS
6103 PADDOCK MARCELLA M MRS ©
681-6176
G109 MERS THEO P © 542-6080
```

```
6111 FORBES WILLIS S JR BLDG
CONTR • 541-5946
FICKER FRANCES C MRS
541-3526
    1541-3526
6119 KINCH DONALD A 681-4161
6121 HORN ROBT E 0 681-3693
6128 DIERSING MATHILOA R MR5 6
541-7237
MC GORON DONALD J 541-0154
6129 COLLEGE HILL COMMUNITY
BAPTIST CHURCH 681-0134
---MORTH BENN RD INTERSECTS
6220 MIDDLETON JOSEPH A 6
541-8410
6223 SCCOL GEO MFG REP 6
542-0205
6224 GENTER ALEX C 0 541-7648
6228 EVANS SHERMAN 8 0 341-7666
6229 HOFFMEIRE LOUISE •
681-4658
6232 RIESENBERGER STANLEY L •
354-6436
6233 EVEN ROBT B • 541-1496
6234 KRIEGEL OTTO R • 541-4237
6237 FOLLE EDGAR P • 541-1363
6238 MOFFETT PAUL E • 661-0313
6234 HOFFMAN CHARLES D •
6242 REIDEL EDNA E • 681-0157
6244 KRIEGEL DONA E • 681-0157
6244 KRIEGEL EDNA E • 681-0157
6244 KRIEGEL EDNA E • 681-0157
6246 KRIEGEL EDNA E • 681-0157
6246 KRIEGEL EDNA E • 681-0157
6247 CRAIG CHARLES 681-0170
TODD DOROTHY H MRS
6245 VACANT
TODD DOROTHY H MRS
6245 VACANT
6247 CRAIG CHARLES 681-0170
TODD DOROTHY H MRS
6246 FOLLOW HARLES FOLL
             6229 HOFFMEIER LOUISE .
           681-4658
6232 RIESENBERGER STANLEY L •
6308 KIPPENBROCK ALBERT F • S41-0137
6311 DE CAMP MARTHA M MRS • 541-0543
6312 ELCHER ROWENA J • 661-0325
---HARBESON AV INTERSECTS
6403 SNITH NELSON J • 541-4704
6408 KNOBLAUGH ARNAND F • 541-7366
6409 LAYMAN ARTH E • 542-7455
6417 PIEPER FRED C • 541-9029
6418 BUCHHOLZ ROBT C • ---
01RCHWOOD AV ENDS
6420 HARDUNG CLARA K • 681-0572
6429 BOLTON ROBT R 541-0077
SCHWENKER MARGT A 542-0533
         6308 KIPPENBROCK ALBERT F .
    6423 BOLTON ROBT R 541-0077
SCHWENKER MARGT A 542-0933
6427 TRUNNEL JAMES N 681-2966
VACANT
6435 HIRLINGER NEGLA V MRS •
541-8398
6436 KRESS HAROLD N • 681-5161
6437 LAME CHARLES P • 541-8409
6439 WETZEL HAROLD P • 681-6387
         CASPER ST -FROM 1866 DENHAM
    ---ZIP CODE 45225
---BALTIMORE AV INTERSECTS
2590 WARMAN NOAH 0 • 471-7305
2592 WITT FRANK A • 471-7988
2593 BEDFORD CECIL • 921-7353
2595 BURHOFF JULIA A MRS •
471-2591
---ST LEO PL INTERSECTS
         CASS AV (SOUTH
                        CUMMINSVILLE)-FRDM 2006
DREMAN AV NORTH TO HOFFNER
         ---ZIP CODE 45223
```

SEYMOUR AVE 1958

SETON AV (Price Hill)—Contd

1138 \(\) Mass Elmer C \(\) \ ----١. ur rmen 1850" RFR OOD ING RING north to 5409 Madison ru (not open between Bramble av and Roc)

4109ARelsz Gro
41109ARelsz Gro
41109ARelsz Gro
4120 Luder construction
4137ABargo James R
4140 Myers Gene L
4141ACHOPS Henry
4141ACHOPS HENRY
4141ACHOPS HENRY
4141ACHOPS HENRY
4141ACHOPS HENRY
4141ACHOPS HENRY
4145 Luder Gostruction
4145 Luder construction
4153 Luder Construction
4153 Luder Construction
4203 Agent Albert
4203 Agent Albert
6417 ABrown Walter B
65 Simichael's Catholic
65 Simichael's Catholic
65 Simichael's Catholic
66 Connetery
4713 Agents Walter B
67 Connetery
4713 Agents Walter B
67 Connetery
4713 Agents Gerbard H
67 Connetery
4713 Agents Gerbard H
67 Connetery
4714 Agents Gerbard H
67 Connetery
4715 Agents Gerbard H
67 Connetery
4716 Luder Construction
4717 Agents Walter B
67 Connetery
4718 Luder Construction
4718 Luder
u build you see KOZ EL MES RDS

ATION TING

Kirby 465

D'K

IIDT C.

thing

4L \TE

shed

bar

80

WN

В ınd

DS

ETS r and y Sis. 3) 117

SEVERN AV (Clifton) — From Greenhill av west, 1 block north of Dell Eva la

SEWARD ALLEY — From 510
Clark north to Lincoln Park dr
Federal al begins
Hopkins intersects
Lincoln Park dr intersects

SEYBOLD ALLEY From
Eastern av north and west, 1
west of Collins

1514 Acartier Oscar O
1524 Ajenkins Carlton J
1524 Ajenkins Carlton J
1524 Ajenkins Carlton J
1520 Ajenkins Carlton J
1530 Apartments Seymour dr begins
1601 Apartments
ANWitte Glove B

BABetran Glove B

BABetran Glove B

BABetran Glove B

C Bauerman Elsine
DAWissman Harold J

1611 Apartments
A Kurtti Jos
B Cox Chas A
CABrucher Jack A
DAFART Righd D

1615 ART Righd D

1616 Apartments
A C Vacant
DAFroehle Wm R

1621 Apartments
A Fisher Arth H
B Vacant
CAShaffernocker Edw C
D No return
CAShaffernocker Edw C
D No return
E Vacant
CAShaffernocker Edw C
DAFOENDER

1645 Apartments
A Vacant
CARitter Phillip Ir
DAKoster Walter E

1657 Apartments
A Hanck Riche G
CAKessel Stenior P
DAKoster Walter E

Street continued
1622 AMIGHE Bruce E
1662 AMIGHE Bruce E
1672 AGolden Harry
120 Cochewitz Harry
120 Cochewitz Harry
121 CARLTON B

1722 AGOLDEN B

1730 Apartments
1 AMIGHER Bruce E
1734 ADAIN B

1730 Apartments
1 AMIGHER Bruce F
1730 Apartments
1 AMIGHER Bruce
1734 ADAIN B

1742 AFARTH B

1742 AFARTH B

1743 Apartments
1 AMIGHER Bruce
1744 ADAIN B

1744 ADAIN B

1745 AKROWN B

1744 ADAIN B

1745 AKROWN B

1745 AKROWN B

1746 ARMON B

1747 ARMON B

1746 ARMON B

1747 ARMON B

1748 ARMO

1951 Apartments

1 Griley Dorothy J
2 Atwell Emmett M
3 Vescant
4 Asandow Jos E
5 Alaren Ruth Mrs
6 Apesskoff Louis

Street continued
1984 Awasserman Martin
1985 Alexenan Frank
1987 Allill Frank D III
1989 Apartments
1 Vacant
2 AFrampton Jas E
3 Awingins Jos C
4 Achristopher Al
5 Apriments
1 Vacant
2 Apriments
1 Vacant
1989 Apartments
1 Vacant
1989 Apartments
1 Vacant
1980 Akaroles Jromo J
1944 Graven Stanley N
1960 Akaroles Jromo J
1944 Graven Stanley N
1960 Akaroles Jromo J
1960 Agartments
1 Vacant
2 Apartments
1 Vacant
1 Apartments

1993 Apartments

1 Gross Robt
2,Deutscher Harold J
3 Vacant
4 Beavers Jas Tt
5,Buchanan Robt C
6,Denny Archite E
2004 AMeyer Edw A
2005 Apartments
1,0 Murray Lavern D
2,0 Smith Fredk B
3 Gunterman Susan
4,0 Schroder John R
5,0 Vongos Wm P
8,0 Vongos Wm P
2008 Among Robt J
2008 Among Robt J
2010 Amartment J
2011 Lallaman Gene E
2012 Apartments
1,8 Style J
2013 Apartments
1,8 Style J
2014 Wellenberger Harold ir
5,0 Akobson Bent P
4 Duffey John R
6,0 Daily John R
2014 Welrick Nath K
2017 Apartments
1 Rau Harold

2017 Apartments

1 Rau Harold
2 \(^{\Delta}\)Seeley Wm R
3 \(^{\Delta}\)Collen David
4 Harty Raymond E
5 \(^{\Delta}\)Rollins Ronald G
6 \(^{\Delta}\)Cakley Lester D
7-8 Vacant

7-8 vacant
2019 Apartments
1 Morgan Jas P
2 AStants Louis jr
3 AJones Dorothy M Mrs
4 ASpigel Fannie H Mrs
5 AMarcus Louiss
6 ACahill Wm J

SAMINOS DATA

SOLITA PARTINITA

2021 Apartment

ASanders Max D

ASanders Max D

ASanders Max D

ASanders Max D

ASANDERS

ASANDERS

ASANDERS

SAMINES

SAMINES

ASANDERS

ASANDE

o Vacant
2061 Anartments
1 \(\Delta \) Clipper Alex
2 \(\Delta \) Wieting Philip F
3 \(\Delta \) Aufmann C Robt
4 \(\Delta \) Winggrad Leonwrd
5 No return
6 \(\Delta \) White Edwin H

5 No return
6 \(\) Whith Edwin \(\) H
2065 \(\) Apartments
1 \(\) Alliger \(\) Artill
2 \(\) Wilson \(\) Ernest \(\) R
3 \(\) Weishard \(\) Paul
4 \(\) Jonishard \(\) Faul
5 \(\) Assignment
5 \(\) Assignment
5 \(\) Assignment
15 \(\) Assignment
15 \(\) Assignment
16 \(\) Artight
17 \(\) Artight
18 \(\) Artig

Co Ohio Nati Guard Hq Hq Co 1st Bn ACInti Gardens Inc Midwest Sportswire-Concessionaires Langdon Farm rd intersects

SEYMOUR AV E—From 7100
Vine east to Paddock rd (formorly E 71st) on V

1 Lawmorn Jone A
7 A Schanberte Oscar E
ARegner Raymond J
9 Gilland Theo I
15 Amanthey Elnora Mrs @
ASears Robt E
17 Richardson Haskill @
Doyle Louis R
18 After Dept Laddor Co No
14
Labaran (7-1)

14
Lebanon intersects
NYCRR underpass
120ADrake Bossie S Mrs
122ASteckburger Wallace
Longview intersects
Oklahoma bogins
Paddock rd intersects

SEYMOUR AV W (Carthage) — From 7100 Paddock rd west 7 Apartments 1 Shouse Irene J 2 ABarrow Myttle Mrs 3 Argener Raymond E 4 ASchababerle Agnes M Mrs

Size of the property of the pr

227 AMoran Richad P ©
230 ARorts Richad C ©
230 ARorts Richad C ©
234 AWhitecarrer Elma'
237 AWSON Rosswood Intersets
Se cor AEric RR Co (frt sta)
Baltimore & Ohio Railroad
Co (frt sta)
Se cor AEric RR Co (frt sta)
Se cor AEric RR Co (frt sta)
Se cor AEric RR Co (frt sta)
Se cor AEric RR Co (frt sta)
Se cor AEric RR Co (frt sta)
Se cor AEric RR Co (frt sta)
Se cor AEric RR Co (frt sta)
Se cor AEric RR Co (frt sta)
Se cor AEric RR Co (frt sta)
Se cor AEric RR Co (frt sta)
Se cor AEric RR Co (frt sta)
Se AAROR CO (frt sta)
So (frt Sta

408 Herman's Garage auto
Tept
Apticker Herman @
Apticker Herman @
40 Aproduction Saw &
420 Aproduction Saw &
420 Aproduction Say &
420 Aproduction Say &
430 Apricked Equip Co
Antron-Chicago Transposition Co Inc.
438-40 Alchemsmans Express
Ridgewood Ordnance Inc
Ridgewood Ordnance Inc
Mill Creek Bridg

DATE OF THE PROPERTY OF THE PR

1012 Aschnee Walter L (1)

A Williams Raulte G

1013 A Graves Geo C (2)

1018 A Graves Geo C (3)

1018 A Graves Geo C (3)

1021 A Westerli Jass R (3)

1021 A Westerli Jass R (3)

1021 A Westerli Jass R (3)

1032 A Wilner Wm A (3)

1034 A Ungruhe Chas L (3)

1035 A MeGeo Chas (3)

1036 A Graves Geo C (3)

1037 A LeBuono Geo J (3)

1036 A Graves Geo C (3)

1036 A Rumpke Edw H (3)

1046 A A Gray Jass P (3)

1064 A Gray Jass P (3)

1076 A Rumpke John H (3)

1076 A Rumpke John H (3)

2810 A Beologan Bennet Jass G (3)

2810 A Beologan Bennet Jass G (3)

2800 A Gravia Maryn C (4)

2810 A Beologan Bennet Jass G (3)

2810 A Beologic Bennet Jass G

SEYMOUR COURT — From 1644 Seymour av north be-yond Center la Center la intersects

\$

SEYMOUR DRIVE—From 1600 Seymour av north beyond Cen-ter la

SHADWELL (Fairmount) — Changed to Grand av

SHADY LANE — Changed to Overbrook pi

SHADY LANE (Hyde Park)
From 2816 Observatory av
north to Ziegle av
1810,00°Connell Arth M ©
3410,00°Connell Arth M ©
3411,Murray Jos D ©
3414,Murray Jos D ©
3419,Camele Jos N ©
3410,Camele Jos N ©
3410,Came

SHAFFER AV (Westwood) —
From 3200 Bracken Woods is
west and northwest to Fischer
pl
2670 Apartments
1. Grobe Jas W
2. Dorn Robb L
3. Grobe Jas W
2. Dorn Robb L
4. Huddson Wayne D
2080 Apartments
1. Peterson R J
2. Alwords Mardene
3. Garlswoid Victor T
Street continued
2086 Astachling Mary L Mrs @
ATucker Noah A
2088 Astachling Mary L Mrs @
ATucker Noah A
2088 Astachling Mary L Mrs @
2086 Astachling Mary L Mrs @
2080 Astachling Hard Mrs @
2090 Astachling Hard Mrs @
2104 Astachling Mrs @
2105 Astachling Mrs @
2106 Astachl

ÄGuethlein Ätalph J & Sons pilstr

2771ASchare Philomena M
ARtece Marvol W

2773ABran lage Frank A
2775ALonn Roth A
2775ALonn Roth A
2775ALonn Roth A
2775AWHE Geo E
2777AWSSOS WM C
2775AMIller John H

2781APeng Jos H
2781APeng Jos H
2781APeng Jos H
2781APeng Jos H
2781APeng Jos H
2781APeng Jos H
2781APeng Jos H
2781APeng Jos H
2781APeng Jos H
2781APeng Jos H
2781APeng Jos H
2781APeng Jos H
2781APeng Jos H
2781APeng Jos H
2781APeng Jos H
2781APeng Jos H
2781APeng Jos H
2781APeng Jos H
2781APeng Jos H
2781APeng Jos H
2781APeng Jos H
2781APeng Jos H
2781APeng Jos H
2781APeng Jos H
2781APeng Jos H
2781APeng Jos H
2781APeng Jos H
2781APeng Jos H
2781APeng Jos H
2781APeng Jos H
2781APeng Jos H
2781APeng Jos H
2781APeng Jos H
2781APeng Jos H
2781APeng Jos H
2781APeng Jos H
2781APeng Jos H
2781APeng Jos H
2781APeng Jos H
2781APeng Jos H
2781APeng Jos H
2781APeng Jos H
2781APeng Jos H
2781APeng Jos H
2781APeng Jos H
2781APeng Jos H
2781APeng Jos H
2781APeng Jos H
2781APeng Jos H
2781APeng Jos H
2781APeng Jos H
2781APeng Jos H
2781APeng Jos H
2781APeng Jos H
2781APeng Jos H
2781APeng Jos H
2781APeng Jos H
2781APeng Jos H
2781APeng Jos H
2781APeng Jos H
2781APeng Jos H
2781APeng Jos H

2781APeng Jos H

2781APeng Jos H

2781APeng Jos H

2781APeng Jos H

2781APeng Jos H

2781APeng Jos H

2781APeng Jos H

2781APeng Jos H

2781APeng Jos H

2781APeng Jos H

2781APeng Jos H

2781APeng Jos H

2781APeng Jos H

2781APeng Jos H

2781APeng Jos H

2781APeng Jos H

2781APeng Jos H

2781APeng Jos H

2781APeng Jos H

2781APeng Jos H

2781APeng Jos H

2781APeng Jos H

2781APeng Jos H

2781APeng Jos H

2781APeng Jos H

2781APeng Jos H

2781APeng Jos H

2781APeng Jos H

2781APeng Jos H

2781APeng Jos H

2781APeng Jos H

2781APeng Jos H

2781APeng Jos H

2781APeng Jos H

2781APeng Jos H

2781APeng Jos H

2781APeng Jos H

2781APeng Jos H

2781APeng Jos H

2781APeng Jos H

2781APeng Jos H

2781APeng Jos H

2781APeng Jos H

2781APeng

<u>TP</u>

Carthage Court

CAROLINA AV (Bond Hill) -	CA
Contd 1507 A Montgomery Richd E	~
1509 à Flaig Right G	_
1510 Fitzsimmons John T	5
1511 AMcCandlish A P @ 1512 AJentz Wm P @	
151 (A Doblman Julia MIS (0)	
1515 Altomore Marion S Mrs	
Kidder Jack	l
ADarding Geo A	
1517 Beatty Loraine Mrs	ł
1518 Campbell Mary E Mrs	6-
Ackman Margt M Mrs	١.,
1519 Dittrich Eliz F Mrs @ 1521 Simms Frank	6
AClements Francis	6
1522 Lambers Albert J	-
Clement Jas M 1525 \Schomaker John J @	6
ABresser Johanna J Mrs	1
1526/Lambers Anna K Mrs @	6
Dissel John L	

CARONDELET From Salu-taris av east to Poach al, 1 north of Columbus pkwy (not open) pen) Peach al intersects (not open)

CAROTHERS (Madisonville)

From 4700 Peabody av east to Whetsel av 5708_\$\text{Label{Accelerate Peabody}}

57108_\$\text{Label{Accelerate Peabody}}

5714 Fribble Frank P fr \$\text{G}\$

5718_\$\text{Galanes John}\$

5718_\$\text{Galanes John}\$

5712_\$\text{Lonzie}\$

5722_\$\text{McCullough Irene }\text{G}\$

5724_\$\text{Lonzie}\$

5724_\$\text{Lonzie}\$

5732_\$\text{Label{Accelerate Peabody}}

5732_\$\text{Lonzie}\$

5732_\$\text{Lonzie}\$

5800_\$\text{Cohh Luther }\text{G}\$

5810_\$\text{Lutomatic Sprinkler Corp}\$

of America

of America

Universal av interseets

CARPATHIA AV (Pleasant Ridge)
—From 5500 Lester rd east (not open)

CARPENTER (Riverside)—From Ohio River north to Mississippi intersecting 341.6 Southside av Southside av Southside av Southside av Southside av Horsects 200-04 Willis Jos Acoker Mae S Mrs Awells Martha M Mrs 212 Authenoney Martha M Mrs 212 Authenoney Martha M Autra (Della Sella Elwood D AFinley Perry M Amairer Robt F (Della Helton Tee Akoth Wm G 218 Amore Wm E (Della Mississippi intersects

723 Garth Plumer 725.4 Robinson Robt Fredrick Geo W 8th intersects 725.4 Robinson Robt Fredrick Geo W 8th intersects 802 Alackson Johnnto 502.4 Lipscomb Viola 503.4 Prewitt Ruth Mrs Agardner Ralph A ir 504.4 Franklin Curtis 505.4 Woods Holland 505.4 Woods Holland 505.4 Woods Holland Adames Iyory 509.4 Balley Herbort E 511.4 Hollhan Geo C 6 511.4 Stallworth Wm 515.4 Wayle Hansel R 6 524.4 Spencer Frank K 6 526.4 Drawne Hansel R 6 524.4 Spencer Frank K 6 526.4 Drawne Hansel R 6 530.4 Guin Lincoln 529.4 Wiley Autres 6 530.4 Guin Lincoln 529.4 Wiley Autres 6 530.4 Guin Lincoln 529.4 Miler Wiley Autres 6 534.4 Copies Rich R 6 534.4 Green Honry 6 534.4 Copies Rich R 6 534.4 Green Honry E 6 535.4 Hughes Louis 6 554.4
```
ARR — From 1100 W Front north to Gest

513-39 \( \tilde{\Delta} \) Early \( \tilde{\Delta} \) Daniels Co

The feed mfrs

Sibilay av ends
Sibilay av ends
Sibilay av ends
V6 th intersects

Alekary ends

Apolashick Jerome
1754 \( \tilde{\Delta} \) Daniels (Assauch Sary)

Apolashick Jerome
1754 \( \tilde{\Delta} \) Daniels (Assauch Sary)

Apolashick Jerome
1754 \( \tilde{\Delta} \) Daniels (Assauch Sary)

Apolashick Jerome
1754 \( \tilde{\Delta} \) Daniels (Assauch Sary)

Apolashick Jerome
1754 \( \tilde{\Delta} \) Daniels (Assauch Sary)

Apolashick Jerome
1754 \( \tilde{\Delta} \) Daniels (Assauch Sary)

Apolashick Jerome
1754 \( \tilde{\Delta} \) Daniels (Assauch Sary)

Apolashick Jerome
1754 \( \tilde{\Delta} \) Daniels (Assauch Sary)

Apolashick Jerome
1754 \( \tilde{\Delta} \) Daniels (Assauch Sary)

Apolashick Jerome
1754 \( \tilde{\Delta} \) Daniels (Assauch Sary)

Apolashick Jerome
1754 \( \tilde{\Delta} \) Daniels (Assauch Sary)

Apolashick Jerome
1754 \( \tilde{\Delta} \) Daniels (Assauch Sary)

Apolashick Jerome
1754 \( \tilde{\Delta} \) Daniels (Assauch Sary)

Apolashick Jerome
1754 \( \tilde{\Delta} \) Daniels (Assauch Sary)

Apolashick Jerome
1754 \( \tilde{\Delta} \) Daniels (Assauch Sary)

Apolashick Jerome
1754 \( \tilde{\Delta} \) Daniels (Assauch Sary)

Apolashick Jerome
1754 \( \tilde{\Delta} \) Daniels (Assauch Sary)

Apolashick Jerome
1754 \( \tilde{\Delta} \) Daniels (Assauch Sary)

Apolashick Jerome
1754 \( \tilde{\Delta} \) Daniels (Assauch Sary)

Apolashick Jerome
1754 \( \tilde{\Delta} \) Daniels (Assauch Sary)
ARR — From 1100 W Front north to Gest

Sargent ends

513-39 Early & Daniels Co
The feed mfrs
Silvely av ends
E&ORr errors
E&ORr errors

640-46 AEllenhee Foods Inc
whol gro
642-48 AEllenhee Foods Inc
Whol gro
643-51 APeurlocoff Herman &
CO Inc waste dirs
CO Inc waste dirs
Shamm Henry
Ferkins Wm
ADent Geo
ADent Geo
ADent Geo
ADent Geo
ABrolle Alice
AEllasingame Alfons
ABrolle Alice
ADavis Jas
AThomas John
Silvely av ends
ABrolle Alice
ABlasingame Alfons
ABrolle Alice
ADavis Jas
AThomas John
Silvely ABrolle
ABROLLE
ABROLLE
ABROLLE
ABROLLE
ABROLLE
ABROLLE
ABROLLE
ABROLLE
ABROLLE
ABROLLE
ABROLLE
ABROLLE
ABROLLE
ABROLLE
ABROLLE
ABROLLE
ABROLLE
ABROLLE
ABROLLE
ABROLLE
ABROLLE
ABROLLE
ABROLLE
ABROLLE
ABROLLE
ABROLLE
ABROLLE
ABROLLE
ABROLLE
ABROLLE
ABROLLE
ABROLLE
ABROLLE
ABROLLE
ABROLLE
ABROLLE
ABROLLE
ABROLLE
ABROLLE
ABROLLE
ABROLLE
ABROLLE
ABROLLE
ABROLLE
ABROLLE
ABROLLE
ABROLLE
ABROLLE
ABROLLE
ABROLLE
ABROLLE
ABROLLE
ABROLLE
ABROLLE
ABROLLE
ABROLLE
ABROLLE
ABROLLE
ABROLLE
ABROLLE
ABROLLE
ABROLLE
ABROLLE
ABROLLE
ABROLLE
ABROLLE
ABROLLE
ABROLLE
ABROLLE
ABROLLE
ABROLLE
ABROLLE
ABROLLE
ABROLLE
ABROLLE
ABROLLE
ABROLLE
ABROLLE
ABROLLE
ABROLLE
ABROLLE
ABROLLE
ABROLLE
ABROLLE
ABROLLE
ABROLLE
ABROLLE
ABROLLE
ABROLLE
ABROLLE
ABROLLE
ABROLLE
ABROLLE
ABROLLE
ABROLLE
ABROLLE
ABROLLE
ABROLLE
ABROLLE
ABROLLE
ABROLLE
ABROLLE
ABROLLE
ABROLLE
ABROLLE
ABROLLE
ABROLLE
ABROLLE
ABROLLE
ABROLLE
ABROLLE
ABROLLE
ABROLLE
ABROLLE
ABROLLE
ABROLLE
ABROLLE
ABROLLE
ABROLLE
ABROLLE
ABROLLE
ABROLLE
ABROLLE
ABROLLE
ABROLLE
ABROLLE
ABROLLE
ABROLLE
ABROLLE
ABROLLE
ABROLLE
ABROLLE
ABROLLE
ABROLLE
ABROLLE
ABROLLE
ABROLLE
ABROLLE
ABROLLE
ABROLLE
ABROLLE
ABROLLE
ABROLLE
ABROLLE
ABROLLE
ABROLLE
ABROLLE
ABROLLE
ABROLLE
ABROLLE
ABROLLE
ABROLLE
ABROLLE
ABROLLE
ABROLLE
ABROLLE
ABROLLE
ABROLLE
ABROLLE
ABROLLE
ABROLLE
ABROLLE
ABROLLE
ABROLLE
```

G70 Ranch Richal
G74 Ranch Richal
G74 Paramount Grill restr

W 7th intersects
700 Paust Abr gryth intersects
700 Paust Abr gryth intersects
701 Paus Paus Paus
702 Paus Paus
703 Paus Paus
703 Paus Paus
704 Paus Paus
705 Paus
705 Paus
706 Paus
706 Paus
707 Paus
708 Paus
709
725 Arabinson Robt
Fredrick Geo

W 8th intersects

AJenkins Sammy
AMoore Shelby

803 Larkin Wm

806 Smith Leomard R

807 ABlack Alonzo

813 AChenault Anna Mrs

813 AChenault Anna Mrs

815 ACesegers Mildred

AMontgomery Eyste Mrs

AMontgomery Eyste

816 Cannon John H

AThonnas Cora Mrs

W gth

817 AMoore Louize Mrs

W gth

23

Richmond intersects

CARRAHAN COURT (Bond Hill)
—From 1731 Carrahan av to
irrele end
5410,ABerger Irwin ©
5411,AUdelman Saml G @
54142,ALIWin Mortis J @
5415,AMack Leroy @

CARREL (Columbia)—From Old River north to 4100 Eastern av Anchorage av intersects Hall ends Agate ends

Anthorage av intersects Hall ends Agate ends Kellogg av intersects Monk Jas W Spurlock Seth ir Friedrick Char C Spears Jas R Spurlock Seth ir Friedrick Char C Spears Jas R Spurlock Seth ir Friedrick Char C Spears Jas R Spears R Spe

234, Kahles Virginia Mrs @
235, At Shares Virginia Mrs Crosses
245, At Shares Virginia Mrs Crosses
247, Poters John
247, Poters John
247, Poters John
251, Edwards Nelson N @
Buriew Emma Mrs
255, Achapman Alhert @
255, Achapman Alhert @
255, Achapman Alhert @
255, Achapman Alhert @
256, Achapman Alhert @
256, Achapman Alhert @
257, Achapman Alhert @
267, Achapman Mrs
270, Achapman Mrs
270, Achapman Mrs
272, Awiedemann Ernst H @
Aprekett Roy L
274, Littleford Bros Ine
236, Powell Robi C
275, Almann Chra @
Amiller Geo
Eastern av intersects

CARRIE ALLEY — From Coates al north to 1530 Pullan av Pullan av Intersocts

CARSON AV (Price Hill)

From 3700 Warsaw av north beyond Mayfield av (not open between Gleinway av and Wossels av)
1010-20\(\Delta\) Sich in the control of
1237∆Bimmerie Chas F @ 1238∆Flohn Chas D @ Mayfield av begins 1306∆Beeler Stanley J @ 1310∆Solciano John B @

1958

CARTER (Columbia) - From Dumont northeast 1/2 block, 1 east of Carrel

CARTHAGE COURT — From to Norwood city limits norther to Norwood city limits norther to Norwood city limits norther to Norwood to Norwood to Norwood to Carthage av (Norwood) 5830APremium Coal & Oll Co 5916 Willer Evin J 5917APleper Louise C Mrs @ 5920APolymer Chemical Co glue mfrs 5920APolymer Chemical Co Glue mfrs 5923AC 1916 Julier Myllier Jos A Sons genl Contra Courts September 1918 Courts S

5930 Marreo Metal Finishing Co
Life)
5930 Arrow Petroleum Co
whol gas and oil
5936 Asmith Electrochemical
Co platers
5938 Ablg Four Industries Inc
Lools
A Henderson Tire Changer
Div

Langdon Farm rd intersects

CARY AV (College Hill)—From
1700 Coder av north beyond
Harbeson av
5911 Apartments
5911 Apartments
2 AMCDaniel Robt E
3 Acasey Nathan R
4 Vacant
5917 Apartments
1 Astathis Andrew W
2 Apaganski Donald J Rev
3 Aconoros Earl E
4 Alteithaus Vincent J
5923 Anartments

SAConnors Earl E
4AHeithaus Vincent J
5923 Apartments
1AWhite Wm L Jr
2AHaynes Calbe Jr
3ABole Adrian A
4ABlum John W
5927 Apartments
1AVick Robt L
2Abosco Benedict J
3AWare M Ruth
4AAhreus Herber
6016AAusting Lawrence B
6017AForber Stetlin A Mrs
ALusby Russell H
6024AHayes Harry H
6035AHeinbaw Eilen A
AKlemeler Stella H
6028 Smith Clyde 0
AManegold Harry
6030AEe Lowell J
603AKeinberg Minnia D
603AKeinberg Minnia

AMelnberg Minnie D mars

8031AKneupfer Herman @

8032AFielder Genevieve Mrs

©

8035ARoil Waiter C @

8035APiere & Murrison potrs

AMurrison Peter @

8040AShull Kenneth S

8040AShull Kenneth S

8040AShull Kenneth S

8055AMarshall Nataile M

Mrs @

8103APaddock Albert W @

8103APaddock Albert W @

8103APaddock Albert W @

8110ARodock Albert W @

8121AHorn Roht E @

8121AHorn Roht E @

8121AHorn Roht E @

8122ANchieuer John N @

AKramer Clitton

8220ANrotheuer John N @

8220ANrotheuer John

North Bend av Intersects

8220ANrotheuer John

8223AReisenberge Klishey @

8223AReisenberge Klishey @

8233AReisenberge Klishey @

8234ABerlege Olto R @

8235ADleichem B @

8234ABerlege Beller B @

8244AMcGuinness Edw B @

8245ABernecker Elennor C Mrs

AParke Bennice A Mrs @

8252ADleickman Hugo O @

8255ADleickman Hugo O @

8255ADleickman Hugo O @

8255ADleickman Hugo O @

8255ABernecker Elennor C Mrs

AParke Bennice A Mrs @

8255ABernecker Elennor C Mrs

AParke Bennice A Mrs @

8255ABernecker Elennor C Mrs

AParke Bennice A Mrs @

8255ABernecker Elennor C Mrs

AParke Bennice A Mrs @

8255ABernecker Elennor C Mrs

AParke Bennice A Mrs @

8255ABernecker Elennor C Mrs

AParke Bennice A Mrs @

8255ABernecker Elennor C Mrs

AParke Bennice A Mrs @

8255ABernecker Elennor C Mrs

AParke Bennice A Mrs @

8255ABernecker Elennor C Mrs

AParke Bennice A Mrs @

8255ABernecker Elennor C Mrs

AParke Bennice A Mrs @

8255ABernecker Elennor C Mrs

AParke Bennice A Mrs @

8255ABernecker Elennor C Mrs

AParke Bennice A Mrs @

8255ABernecker Elennor C Mrs

AParke Bennice A Mrs @

8263ABernecker Elennor C Mrs

AParke Bennice A Mrs @

8263ABernecker Elennor C Mrs

AParke Bennice A M

CARY AV (College Hill) —
Contd
5283 Aarnes Lester ®
AMason Willard E
5287 ABlackman Emma L ®
Feasies av ends
6300 APurdy Kenneth E
6301 AVierling Monica
6304 AField Marshall E
6304 AField Marshall E
6304 AField Marshall 5304 Action wick Alma J Mrs
6307 Achaevick Alma J Mrs
6307 Achaevick Alma J Mrs
6311 ADeCamp Martia Mrs ©
6311 2 Smith Chiester A @
6312 Smith Chiester A @
6312 Smith Chiester A @
6408 Aknoblaugh Armand F @
6408 Aknoblaugh Armand F @
6408 Aknoblaugh Armand F @
6418 A Fairenbruck Herbert E @
6418 A Fairenbruck Herbert E @
6418 A Fairenbruck Herbert E @
6423 A Pieper Fred C @
A Pressler Harry S
6427 A Fressler Harry S
6428 A Fressler Ha

CASPER — From Norton north beyond Denham, intersecting 1865 Ealtimore av StLeo's pl intersects StLeo's pl intersects StLeo's pl intersects Author Frank 2590/Autor Authory R © 2592/Autor Author R © 2592/Autor Autor R © 2595/Burloff Julia Autor B Baltimore av intersects Denham intersects

CASS AV (South Cumminsville)
—From Faraday rd north to Hoffner, intersecting 2020 Dreman av Person av Person av ends 3693 Davidson Cari AMCConnell Gartand 3697 ATaylor Wilbert J © 3699 AFisher Chas W © 3701 AHenn Raymond J © 3702 AFisher Chas W © 3701 AHenn Raymond J © 3702 AFisher Chas W © 3704 AHopper Artifuction of Strand Carlor Company of Strand Carlor Carl

CASSATH AV (Fairview)—From 2379 Flora west to Ravine 341 AStoppelamp Herman @ 342 ABrune Philip P @ Akthin Jos 344 AMenekee Alma 345 Ambulance Auto Coach Co 346 Hempelman Chas @ 347 Vacant

CASTINE (Delhi)—From Nat-chez north to VanWert, 1 east of Kennebec (not open) VanWort begins

Ravine intersects

CLC SF H SH Q 415 Tel CF 1-7 Re P RI

1-

M

F

Ontana I **YYINe** Ĭ WE DELIYER 1100

Kernen

SEYMOUR AVE 1952

SETON AV—Contd
1019 ALeitz Raymond G Aniclois Wilbur
1020 Alleas Lawrence A (1)
1023 Allear Raymond G Aniclois Wilbur
1020 Alleas Lawrence A (1)
1024 Fay Ida Mrs (1)
1024 Fay Ida Mrs (1)
1025 Agrands Henry P (1)
1028 Almoff Harry P (1)
1028 Almoff Harry P (1)
1030 Agreen Jesse M (1)
1030 Agreen Jesse M (1)
1030 Agreen Jesse M (1)
1035 Alcientendahl Arth R (1)
1036 Albeherty John Jr (1)
1036 Albeherty John Jr (1)
1036 Albeherty John Jr (1)
1041 Activation John F (1)
1041 Activation John F (1)
1041 Activation John F (1)
1042 Vacant Vincent av begins
1100 Amelonough Mabel K
Arecher Lerby J
1101 Alcient John F (1)
1101 Alcient John F (1)
1101 Archiver Lerby J
1101 Alcient Lerby J
1102 Alcient Lerby J
1103 Alcient Lerby J
1114 Vacant
1115 Alcient R (1)
1125 Alakins Herbert R
Alcient Lerby 1615 Apartments
(A) Cohen Jerome
(B) Amorell L David
(C) AGershon Philli
(C) AGershon Philli
(D) AFroning Jas F
1616 ADay Geo C
1617 Apior Don L
(C) Taylor Don L
(C) Perry Glenn
(D) Achain Sur or begins
(C) Perry Glenn
(D) Apartments
(A) Duffy Wm H
(C) Vacaunt
(C) Perry Glenn
(D) Agartments
(A) Duffy Wm H
(C) Vacaunt
(C) Perry Glenn
(D) Agartments
(A) Duffy Wm H
(C) Vacaunt
(D) Agartments
(A) Duffy Wm H
(C) Vacaunt
(D) Agartments
(A) Duffy Wm H
(C) Vacaunt
(D) Agartments
(A) Duffy Wm H
(C) Agartments
(A) Duffy Wm H
(D) Agartments
(D) Agartment 1134 ABrockhoff Anna E Mrs

1135 AFreeman Rosalle

1136 AMass Elmer C

1136 AMass Elmer C

ABrockhoff Wm F

1140 ABrockhoff Wm F

1141 ABrockhoff Wm F

1142 ABrockhoff Edw J

1143 AGlowcod Realty Serv

Ebbers Clifford

Glenway av Intersects Glonway av Intersects

SETTLE (Madisonville)—From

½ blook south of Bramble av
north to 6409 Madison rd
(not open between Bramble av
and Roo)

Bramble av intersects
(Not open between Bramble av
and Roo)

Roe Intersects

4617 Dowling Jas. V AG17 Dowling Jas L.
es StMichael's Catholic
Cometery
4717 AParker Fredric M @
Granada boglis
Warwick rd ends
Maddson rd intersects SEVERN AV (Clifton)—From Greenhill av west, 1 block north of Doll Eva Ia (No houses) SEWARD ALLEY—From 510 Clark north to Lincoln Park Federal al begins Hopkins intersects Lincoln de intersects SEYBOLD ALLEY — From Eastern av north and west, I west of Collins

1002ATHIL THANGHER
1014AFAIDY GOO C
1030AVINCENT FRANKIN P
1048 Apartments
1ASAIGHIN GOO C
1030AVINCENT FRANKIN P
1ASAIGHIN GOO C
1ASAIGHIN GOO C
1ASAIGHIN GOO C
1ASAIGHIN GOO C
1ASAIGHIN C
1ASAIGHI Eastern av north and west,

I west of Collins

SEYMOUR AV — From 7100

Paddock rd southeast to Norwood city limits

1430 Alfarrison Sami
1404 AStephona Jas T
1407 ASpeeg Wm J ®
1514 ACarrier Oscar O ®
1524 Affanos Rohi A
1530 AKielin Ruth
1530 AKielin Ruth
1500 AHamilton County Voterans Emergency

Incompany of the County Voterans Emergency

(A) AWisomity Jorold

(B) Ayates Dorothy nurse

(C) AMecConnaughey John

(D) Kiger John W
1600 Countr Earl F
1600 No return

1601 Apartment

(A) AWisomity John W
1604 Countr Earl F
1605 No return

(A) AWisomity John W
1606 Countr Earl F
1607 No return

(B) AWatle Horace

(A) AWeller Wm

(B) AWatle Horace

(C) Veent

(D) AKupifarle Arth T
1614 AAbney Jas L ® Langdon Farm rd begins SEYMOUR COURT From
1644 Seymour an oroth beyoud Center In
712BATrann Bug F
713BA Weddilms Leinzy D
7135A Selier Frank Intersects
7140 Proder Wm J
7141 Wondruff Lawrence J
7149 Wilder Chester N
7155 Sheets Goo Jr

7163 Klett Clifford E
7169 AColetta Armond V
7178 No return
7196 Vacant
7200 Alose Everett
72011 AZloba Paul J
7202 Dunlevy Richd P
7204 Vacant
72016 Kostus Sherman L
72060 Alosus Sherman L
7210 Allosus Sherman L
7213 AWingenfield Fred
7216 Alose
7217 AEvans Walter O 7216ADlekey Frank A
7217AEvans Walter 0

1160 Seymour av north beyond Center la
7113AMonahan Wm P
7117 Greeley John A
7121 Vacant
7132 Loutian Edwin B
7136 Howell of the W
7144 Woodruff Lawrence J
7142AStacey Jas R
7143 McMullen Jas W
71441 Woodruff Lawrence J
7142AStacey Jas R
7143 McMullen Jas W
71441 Woodruff Lawrence J
7142AStacey Jas R
7143 McMullen Jas W
7144A McMullen Jas W
7145ACkiechner John N
7150AClark Ernst S
7151AAktins Clyde D
7153 Mayor Robt W
7154AWinders John F
7157AAClamikewicz Lee S
7161 Rabil Harby D
7161 Rabil Harby D
7171 ARBIT HARBY D
7172 ARBIT HARBY

SHADWELL (Fairmount) Changed to Grand av SHADY LANE — Changed to Overbrook pi

SHADY LANE (Hyde Park)
From 2816 Observatory av
3410 AO'Conneil Arth M ©
3411 ANGEREY JOS D Ø
3411 ANGEREY JOS D Ø
3416 ADERICA STORM STOR

nw corAstMary's Parcehial Sch
Erica vo Intersects

Ziegle av hegins

1009

SHAFFER AV (Westwood) —
From 3200 Bracken Woods
in west and northwest to
Fischer 1200 Bracken Woods
in west and northwest to
Fischer 1200 Bracken Woods
in west and northwest to
Fischer 1200 Bracken Woods
in west and northwest to
Fischer 1200 Bracken Woods
in west and northwest to
Fischer Bracken

200 Apartments
1 Brown Donald F
2 King Marshall A
3AHommel Jeannine
1 Brown Donald F
2 King Marshall A
3AHommel Jeannine
2 King Marshall A
3AHOMMEL Bracken
3 Continue
2 Continue
3
2756AVorwerck Jacob ©
2757 Varent
2759ASchardt Arth P ©
2760AHolub Carl ® acet
2761ASandman Gilbert
2762ARanz Geo S ®
2763AMains Archie H ®
2763AMains Archie H ©
2763AHofmann Wm A ®
2767AKleemeier Harry W ®
2768ASchort Fred C ®
2769AHofmann John ©
2769AHofmann John ©
Arolf John A
AGuethielin Ida Mrs ®
ARolf John A
AGuethielin Ralph J Sons AGuethlein Ralph J Steontr Contr Contr 27714Miller Wilbur JØ Dege Wm GØ 2773ABramlage Frank A @ 2775 Ison Robt A 2770ARuff Geo EØ 2777AHavens Pearl Mrs @ ALarsen Jerome E Alarsen Jerome E.

2770 Asisen Jerome E.

2780 Amerikortar G.

2780 Amerikortar G.

2781 Alega de Holo

2783 ANolte Ethel Mrs G.

2785 Anolte Ethel Mrs G.

2785 Anolte Ethel Mrs G.

2786 Alalkenhol Cath A Mrs G.

2787 Amrischen John B.

Alarsen John B.

2787 Amrischen John B.

2788 Ablibury Romilia Mrs G.

2789 AHellmund Walter G.

2790 ASchneenan Donald H.

2792 Awarten Eug

Aperkins Donald G.

2793 Abraneamp Philomena Mrs 2703 ABrancamp Philomena Mrs © 2706 Alfarter Frank L © 2706 Vacant 12797 AZanitsch Jos © 2800 ABeeh Jos © 2801 ABrophammer Anna Mrs © 2804 ARebinolz Wilhert A © 2803 ACrolley Isabell © 2803 ACrolley Isabell © 2813 ACrolley Isabell © 2813 ASI SACHARON MARTIN L © 2814 ASI SACHARON MARTIN L © 2815 ABROPAT FINE C MARTIN L © 2815 AGROPAT MARTIN L © 2816 AGROPAT MARTIN L © 2816 AGROPAT MARTIN L © 2818 AHAVEROS HARTY C

2818AGeohegan Edmund H ®
2820AHain Bernard E ®
2821ATrement Henry G ®
2822AWeinle Frank ®
2823AJanssen Cath M Mrs ®
AThischert Rose Mrs 2827 ARohe Geo L @ 2831 ASchulte Edw W @ 2832 ASchmidt Otlida M Mrs ASchmidt Frank R pntr Hess Frank L 2835 A Woll Albert F 2836 A Lille Clara E Stewart Frank J (1)

2885AW011 Albert F
2880ALIIIIe Clara F
Slowart Frank J ©
2830ABalsen Wm H ©
2840AFlottman Edw L
2843AKroger Henry J ©
ARchicanp Bornard E
2844AWcstrleit Wm P ©
2844AWcstrleit Wm P ©
2844AWcstrleit Wm P ©
2850AHallik Frank A ©
2850AHallik Frank A ©
2851 Osamoyer Ellz Mrs ©
2851 Osamoyer Ellz Mrs ©
2855AMassa Arth R ©
2855AMassa Arth R ©
2855AMassa Arth R ©
2856ABalsen Hullur G ©
2856AMassa Arth R ©
2856AMassa Arth R ©
2866AMart Ellz Mrs ©
2867AHass Robit W ©
2867

2895AFriedman Cath D@ AFiedler Chas W@

2898 A Hagon Chas W @ 2899 A Vold Edw @ Fischer pl intersects

SHANNON (Riverside) 71
1 block to Wyandot, 1 north
of Hilisdale av
4026/Gerland Clas @
4036/Rastor Clas @
4044 Corbett John P @
Wyandot Intersects (steps)

SHARP ALLEY — From 28
Back north to 123 Mulberry
(stops from E Clifton av to
Mulbers (No louises)
E Memicken av Intersects
Clifton av Intersects
Clifton av Intersects
Pecto Intersect
Mulberry Intersects
Mulberry Intersects

Linshaw et ber
3431 Apartments
1 Assansone Soddy
2 ABrokaw Newton A
3 Assawer Ada A Mrs
4 A Hargrave Harold H
5 Dilughes Myrl
6 Vacant
7 A Comer Gertrude 6
8 A Mosher Frances Mrs
9 A Thompson Paul W
Street continued

3436 Apartments
1AHigh Carl R
2AWuest John
3ACorcoran Edw J
4ADolle Alvin C E
Street continued

4,Dolle Alvin C E
Street continued
3437 Shaw Ants
bent Sleight Roy A
101,AFrice Bernice C
102,AFrice Bernice C
103,AFrice Bernice
104,AFrice Bernice
104,AFrice Bernice
105,AFrice 1

7

SHASTA PLACE (Fairmount)

— West 1 hlock to 2530

10 Indi av 1 hlock to 2530

210 3 Herzig John A @
210 4 A Berni Anthony 60
219 5 A Knauer Albert W @
219 6 A Taylor Ernest H @
219 6 A Taylor Ernest H @
219 6 A Taylor Ernest H @
210 5 A Knauer Albert W @
210 5 A Knauer Albert W @
210 5 A Knauer Albert W @
220 5 A Knauer Albert W @
220 7 A Knauer Albert W @
220 7 A Knauer Albert W @
220 7 A Knauer Albert W @
221 1 A Whitz Leonard J @
221 1 A Whitz Leonard J @
221 5 A Knauer Knauer Bellith B @
221 6 A Wasters Edith B @
221 6 A Wasters Edith B @
2224 A Graves Cora L Mrs @
Orland av Intersects

SHATTUC AV (Linwood) —
78

5205AHariman Gertrude W.

Mrs (b)

SHAW AV (Hyde Park)—From
2800 Observatory av north
to Wasson rd
3415 Apartments
1 AChapman Henry S
2 Mittalloin Christine
4 ADunbar Veric
Street continued
3416 Apartments
1 ASprague Caroline F Mrs
2 AWeit Thos B
3 ATanahan Ann
4 ASprib Halte
5 Baker Edwin J
6 AYeasel Russell N
7 Dutton Adelaide
8 AChapman Leona I
8 ACHAPMAN LEONA
1 No return
2 Akamm Leona I
8 AWinkelman Geo
4 ASelver Funde
5 ASprague Caroline
1 No return
2 Akamm Leona I
8 AWinkelman Geo
4 ASelver Funde
5 ASprague
1 No return
2 Akamm Leona I
8 AWinkelman Geo
4 ASelver Funde
8 ASPRAMM Leona I
8 AWinkelman Geo
8 ASSPRESS ASPRESS
8
Street continued
3430 Apartments
JARIGOIDH Verna J
ARIGOIDH Warian L
3 No return
4.8hafter Irene I,
5.Abronner Herman B
6.AHertzman Stara R
7.AStevenson Millie Mrs
8.Pourre Ida J.W
9.ARadike Land W
Limbaw et begins

7ou Sew Up



Househol and Industria

Retail Wholesal



Downtow 1722 RA PA 804 4736 Montgon Norwood

ALPH LINE SERVI



We Sup

Towels

Aprons

Coats

Dresses

Table Linens

Sheets **Pillow** Cases

Work Clothe

<u>TP</u> -

Carthage Court

1952

x 18, Evanston Sta., C		OCINNATI AND NORWOOD	E097ACestalle Y-b- v o	CASS AV—Contd 3712 ABowns In Grant A @ 3712 ABowns In Grant A @ 3713 ABots In Grant A @ 3713 ABots In Grant A @ 3716 ABoltman Edw @ 3716 ABoltman Edw @ 3716 ABoltman Edw @ 3720 ABoltman Edw @ 3721 AFahey Martin S @ 3721 AFahey Martin S @ 3722 ABoltman Win A @ 3723 ABoltman Win A @ 3725 AHartman Win A @ 3727 ALeonard Peter P @ 3729 AOwens Win @ 8730 AJung Mae Mrs gro 3732 ABoltman Grant Bellow B 3732 ABoltman Bellow B 3803 AMueller Fred& W @ 3803 AMueller Fred& W @ 3803 AF FredBake Aculse L Mrs 3821 ADrummond Loretta Mrs 3821 ADrummond Loretta Mrs
ARPENTER—Contd 215 Maurer Robt F @ Baker Wm M	702ARobinson John L 703ABraun Julius delica-	211 A Tackett Quenton E 214 Spurlock Seth	5927ACostello John L © 5930AArrow Petroleum Co gas and oil whol 5936ASmith Electrochemical	3712 ABowie Fur W
Baker Wm M APalmer Andrew J ASaunders Fay P 216 Brunett Margt Mrs 218 Garvey Howard E Mississippi intersects	tessen Parton Walter Quatkemeyer Helen 704 Parterson J D	AHeath Forest 216 Wyrick Keith Stags Walter 217 \(\) Sullivan John L \(\)	5936ΔSmith Electrochemical	3713ASteinmann Clarence R ANeff Chas
216 Brunett Margt Mrs 218 Garvey Howard E	Reid Rosie Mrs	217ASullivan John L @ 218ASpink Sally Mrs 222AKrous Annabelle @	Co platers Amicro Metal Finshing Co platers	3716AHoltman Edw @ 3717ABiggs Roy @
	ADillard Louemma Mrs Bell Marylin Mrs	Brawley Esther Mrs	Co platers 5938 ABig Four Carbide Tool . Co Inc ABig Four Industries	3721 AFahey Martin S @
ARPLIN PLACE (Avondale) — From 3230 Harvey av east to Reading rd	705 Harris Dora Mrs McCall Clara Mrs ADrinks Benj	Holbrook av ends	ABig Four Industries	3723AGroll Theo J @ 3724AStrasser Roy M
east to Reading rd	706 Shields Henry B	223 AArnett Edw @ 224 AMarshall Lawrence @ 225 Lindsey Frank A @ saw filer 227 Aweber Geo E @	ΔHenderson Tire Changer Co 5944 No return	3725AHartmann wm Att
ABradshaw Earl	706 Shields Henry B Arnold Eug Arnold Eug 707 The Shields Henry 707 The Shields Henry 708 Arnesdell Wm 708 ARobbins Arth AMCPhaul Louis T Sartor Bert Triumpi Church Tournel Lutra V Mrs 709 Hocker Hugh	227 A Weber Geo E @	Langdon Farm rd intersects	Baston Clinton R
APost Larry Keg Jas E	ATruesdell Wm 708ARobbins Arth	229 No return 230 AAbney Howard S Collier Nora	CARY AV (College Hill) — From 1700 Cedar av north	Jung Jack C @ 3732 Ageis Cliff W @
APost Larry Keg Jas E 503 AEhoodin Ell AErmetz Robt ANichols Lucille ANichols Lucille ANichols Lucille 505 AG ABORD SOBORD SOBOR	AMcPhaul Louis T Sartor Bert	Collier Nora 233 AFerdon Dewey @ 234 AKahles Wendell @ AParks Hubert 235 ATaylor Raymond C @	From 1700 Cedar av north beyond Harbeson av	3733AGroll Rudolph A @ 3735AMaschmeier Wm H @
ANichols Lucille 504ACaine Thos P ir	Triumph Church ATurner Laura V Mrs	AParks Hubert 235 ATaylor Raymond C @	Marlowe av ends 6011APflester Carrie Mrs @	Elmore intersects 3803AMueller Fredk W@
AGINDY Sam 05ACook Richd C	709 AReid Ollie Hocker Hugh	76 Dumont intersects Penna RR crosses	GO11APHester Cartie Mrs © GO13AKraus Joarte Mrs © GO13AKraus Joarte Mrs © GO13AKraus Joarte Mrs © GO13AKraus Joarte Mrs © GO17AFPORDE Estella A Mrs © ALusby Russell H GO24AHayes Harry H@ GO25AHenshaw Ellen A AKleemeter Stella H GO28 Smith Clyde © AManegold Harry W GO30ALee Lowell J © GO30ALee Lowell J © GO30ALee Lowell J © GO37AFIETE HERMON © GO37AFIETE & Murrison Potts APIerce Clarence GO49AKelly Eliz M @ GO55AGNI Russell K Marshall Natalle W Mrs	3807 Phillips Alma Mrs (2)
ASchenker Michl	709/Reid Offie Hocker Hugh AForte Thos 719/Stanley Jas AWilson Jeanie A Mrs Bailey Wm C 721/AErwin Mamie L Mrs	Penna RR crosses 245 Forsee Claude	ALusby Russell H	ARichter Clarence J
AWeiss Fred A	Bailey Wm C	Penna RR crosses 245 Forsee Claude ADemaris Lula P 247 Dignan Edw Mrs @ 249 AFchi Nettie Mrs @ 251 AEdwards Nelson N @ 252 AChapman Albert @	6025AHenshaw Ellen A	3821 ADrummond Loretta Mrs
AWeiss Fred A ASaunders Jas OSAWeiler Geo A 100 Rissover Simon 111AHolilan Geo 112AKincald Henry 12AKincald Henry 11AKincald	Wise Levi	249 AFehl Nettie Mrs (0) 251 AEdwards Nelson N (0)	6028 Smith Clyde @	SET OF THE CONTROL LONG AND
511 AHolilian Geo C	VISE LEVI Luckey Jos Beeks Chester 723 ABravard Ray 725 Rayborn Lucille Mrs	255 A Chapman Albert @	6030 ALee Lowell J@ AMeinberg Minnie D Mrs	3825 AReis Elmer O @ 3826 ARrinker Jos B @
ASamuel Francis		256 A Estell Wendell H @ 259 A Forthuber Dorothy E	6031AKneupfer Herman @ 6032AFielder Ernest L	3829 ABricka Wm H @ AKlanke Frank J
515AWade Edwin 516AGray Matthew	Sweet Patsy Creekmore Chas	AFoltz Arth (1) 262ATepe Mathilda E Mrs (2) 263AGauldin John W (2)	6035ARoll Walter C@ 6037APierce & Murrison patrs	3831 ASchmidt Alf P@ 3832 ABrayrock Earl
519APeterson Wm 520APayne Hansel A@	W 8th intersects 802∆Scott Albert	Pfaff al ends 265 AEdwards Lilly Mrs @	AMurrison Peter @ APierce Clarence	3835AFortman Wm A @ 3839ABuschmiller Raymond J
521 A Robinson Gene 523 A Gordon Richd F @	ATerry Edw Bosaw Orville	266 A Snider Ernest O @ 267 Dietrich A Nicholas @	6049AKelly Eliz M@ 6053ASnell Fred E@	3849 Abusenminer Raymond 3 3840 AClosterman Frank J@ 3842 Amastrullo Jas @ Powers intersects 3903 Sanger Dorothy Mrs @
Grote Kenneth G	803AGamble Geo W Cunningham Josephine	AKing Wm E 268AWoods Robt T (2)	ÓMarshall Natalie W Mrs	9842AMastrulio Jas @ Powers intersects
116 A Grey Matthew 116 A Grey Matthew 116 A Francis Man	SO2AScott Albert ATerry Edw Bosaw Orville SO3AGamble Geo W Cunningham Jasephine AJackson Willie SO5 Anderson John SO6 Perry Fannie Mrs SO7ABlack Alonzo AHarris Maggle SO1 Anderson John SO1 Alberts Dani SO1 Alberts Mrs SO3 Arters Dani	266 ASnider Ernest O (1) 267 Dietrich A Nicholas (2) 268 AWonds Robt T (2) 270 Aweille Jas (3) 270 Awiedemann Ernst H (3) 274 Awiedemann Ernst H (4) 274 No return 276 APowell Robt C (2) 278 Allier Geo ABauman Clara Eastern av intersects		3842_Mastrullo Jas @ Hierseets 3803 Sanger Powers interseets 3803 Sanger Powers interseets 3805_ARansey Powers interseets 3805_ARansey Powers 3805_ARansey Powers 3805_ARansey Powers 4805_ARansey Powers 4805_ARansey Powers 4805_ARansey Powers 4805_ARansey Powers 4805_ARansey 480
AMurvin Becton	806 Perry Fannie Mrs	272AWiedemann Ernst H @ Hoobler Jacob	6103AFosdick Cedric E @ 6109APartl Jos F @ 6111AFicker Frank B AForbes Willis S ir @	Adrain Paul J
532ACamp Jas 533AFeldman Sol@ junk	AHarris Maggie Mrs	274 No return 276 APowell Robt C@	ĀForbes Willis S jr ⊚ contr	ADasch Richd
534 A Dotson Eug B 535-37 Carpin Apts	811AFlakes L D 813 Chenault Anna Mrs	ABauman Clara Eastern av intersects	6119∆Bosken Leonard L ⊚ 6121 Vacant	3917AHolzmueller Carl W @ 3920ALeigh Philip
1 AMason Ralph 2 AKelly Francis L	815 Meierjohan-Wengler Metalscraftsman	119	6125ADiehl John N@ AKemmer Julius E	AEngel Howard J 3923AWernsing Eliz Mrs @
3 Hartman Jacob T 4 Lockridge Jos E	Metalscrattsman Dlaters AJohnson Dicie Mrs 816 Awalton John C Bridges Mattle Mrs Cannon John H AMason Norvel	CARRIE ALLEY—From Coates alley north to 1530 Pullan	ALammers J Wm	3927 A Sippel Theo E @ Mrs @ Mrs @
rref continued 336ARgers Eug 338AHlgdon Claude H 539AMewman Morris ARosen Ike 540AKelly Eliz 541AWolf Maurice P 541AWolf Maurice P 545ASImpson Engl E 545 Henderson Carter 6	816AWalton John C Bridges Mattie Mrs	(No houses) Pullan av intersects	6220 A Norton Floyd A @	3932ATrusler Jas M
538AHigdon Claude H 539AMewman Morris	AMason Norvel	2.0	6224AGenter Martin H	3936 MAIlen Edw Bu
540 A Kelly Eliz	ASmith Jas W AWashington John 817 AMoore Louise Mrs W 9th intersects	CARSON AV (Price Hill) — From 3700 Warsaw av north beyond Mayfield av (not open	6229 AHoffmeier Louis @	ALeonard John J
541 A Wolf Maurice P @	W 9th intersects		6233 A Even Anna K Mrs (6234 A Kriegel Otto R (6)	ABorges Clifford T Hoffner Intersects
545 A Simpson Benj E @	Richmond intersects	sels av) 1010-20AStLawrence Parish School 1019ASchulitheis Carl J @	6237ADolle Edgar P R © 6238AMoffett Paul E ©	39
547 14 ABehrendt Henry 548 A Galastri Eurico	943ABestrice Foods Co 948AWilliams Anderson	School 1019ASchultheis Carl J@	6241AFrech Jacob B © 6242AReidel Casper @	CASSATT AV (Fairview) —
547 Henderson Carter (1) 547 Henderson Carter (1) 547 H. Debrendt Henry 548 A.Galastri Eurico A.Valerio Rita Mrs A.Danlels Ciyde 549 A.Bauer Saml (1)	Chatman Edw	1021ARolnoir Walter G G Bondick Jas D	6244AMcGinness Edw B @ ABehrens Beatrice Mrs	Ravine 341 AStoppelkamp Herman @
549ABauer Saml @ 550 Apartments	Patterson Berry Patterson Berry	1019\\$Schultheis Carl J\(\bigcit{0} \) 1021\\$Kolhoff Walter G\(\bigcit{0} \) Bondick Jus D 1023\\$\times \text{Piye Walter H} \) 1025\\$\times \text{Sisters of Charity} \) Laclade av Intersects	6245AWolf Arth L(I) AMuehlenhard Wm	ABruno Philip P
550 Apartments 1 Lowe Ada 2-3 \(\Delta \text{Williams Earl M (0)} \)	Richmond intersects 948 (ABeatrice Foods CO 948 (AWIlliams Anderson Wynn Gelene Mrs Chatman Edw Gharman Edw Johnson Bury 950 Lang Lottie Mrs Hicks John ADavis Hazel Mrs Collins Mary Mrs Mauys Wm 951 AJohnson Wille L ACOlvin Wm Jackson Raymond	Laclade av intersects 1103 Donnelly Edw D Kenney Margt 1104 A Trentman Loretta 1105 A Heldel Clara E Mrs © 1109 A Overberg Cath © 1110 A Schnurr Geo L © A Huber Edw 114 Mear Francis H	CONT. CO	Ravine 341\Stoppelkamp Herman @ 342\Murray Chas H \[\Delta Bruno Philip P \] 345\Ambulance Auto Coach \[\Coaction Coach \] \[\Coaction Coaction Coach \] \[\Coaction Coaction Coach \] \[\Coaction Coaction Coaction Coach \] \[\Coaction Coaction Coacti
4 H00ver Jas	Collins Mary Mrs Mauvs Wm	1104 A Trentman Loretta	ASicreveid Louise	346 AHempelman Jos C @ 347 Astewart Geo W @ ASauter Edw J Rayine intersects
7 Rudd Mark R	951 AJohnson Adeline Mrs ARggers Willie L	1109AOverberg Cath @ 1110ASchnurr Geo L @	6254ADunaway Wm F @	ASauter Edw J Rayine intersects
9 Smith Herbert	AColvin Wm Jackson Raymond	1111AFoote Wm J @ AHuber Edw	6257AHoeweler Fred H@ 6261ABittman Mabel Mrs	73
12 Stewart Robt O	952 Smith John H Howe Myrtle C Mrs Gest intersects	ABedinghaus Frank E	6264 AHoorman Howard P @ 6265 AStrecker Chas F	castine (Delhi)—From Nat- chez north to VanWert, 1 east of Kennebec (not open)
15 AMartin Wm F		Matthey Nellie Mrs	6268 Weisman Chas F @ 6269 Usinger Anna Mrs @	(No houses) VanWert begins
5 Bray Paul 6 Lampe Anna 7 Rudd Mark R 8 Scott Wayne 9 Smith Herbert 10-11 Duncan Martin 12 Stewart Robt O 14 Stewart Robt O 15 Martin 15 Stewart Robt O 15 Martin 16 Walnest Curtis 16 Walnest Curtis 17 Walnest Continued 18 Walnest Continued	CARRAHAN AV (Bond Hill) ——From 5500 Reading rd as the following from 5000 Reading rd ——From 5500 Reading rd ——From	ABecker Eliz ACody Ella M 1116AHomer Theo C @ 1117ASchell Andrew J	6248\(\Delta\)Klein Kathryn E Mrs \(\text{0}\) 6224\(\Delta\)Liceweid Louise \(\text{0}\) 6224\(\Delta\)Liceweid Louise \(\text{0}\) 6225\(\Delta\)Licemenn Huge \(\text{0}\) 6225\(\Delta\)Licemenn Hog \(\text{0}\) 6225\(\Delta\)Licemenn Fe \(\Delta\) 6261\(\Delta\)Litman Howard \(\Phi\) 6261\(\Delta\)Litman Howard \(\Phi\) 6265\(\Delta\)Lirecker Chas \(\Phi\) 6265\(\Delta\)Lirecker Chas \(\Phi\) 6265\(\Delta\)Lirecker Chas \(\Phi\) 6276\(\Delta\)Lirecker Chas \(\Phi\) 6275\(\Delta\)Schmeuszer Howard \(\Delta\)	98
552AWolfson Lena Mrs 554 Vacant	east beyond Grafton av	1116AHomer Theo Co 1117ASchell Andrew J 1118ALengerich Robt C	6278\Delimetar Taraca T	CASTLE PLACE (Madison- ville)—From ½ block south of Verona av north to 6400
	1711AGuildara Mary R @	ALonneman Alvin J	6280 Alleman Harry J 6281 AGeiger Russell	Erie av
ARR From 1100 W Front	1712 ARobers Frances Mrs 1715 ASher Anna Mrs (1)	ALconseman Alvin J 1119 ASandman Edw @ 1120 AScholten Raymond H @ 1124 Kloepfer Carl J @ AFitzgerald Jas E 1127 ARussell Wm E	6282 A Jenkins Jas C @	4623 AElliott Robt H @ 4627 AMcMurray Wm E @ 4630 ACcoper Caroline @
north to Gest Sargent ends	1716AGibbemeyer Henry J@ 1717ASchwartz Harry S@	AFitzgerald Jas E	6287 ABlackman Ada Mrs	4630 ACcoper Caroline @ Verona av ends
517-39 A Early & Daniel Co (laby) Sibley av ends	1718AMarcus Jos J@ 1719AHerman Allen	1199 A Durger Poul H @	6300 Purdy Kenneth E @	4701AGroves Allen V @ 4702ABurdsall Clarence
Sloo intersects W 6th intersects	1722ALevine Morris @ ASchwartz Wm_L	1134ARobinson Wm M@ acct	63C4AMadden Raymond S @ 63O7AChadwick Maurice P @	4705 Steuer Henrielta Mrs (0) 4706 ASchoolfield Verner F (0)
Zechary ends	ARichardson Irene S	1134 Akohinson Wm M @ 1135 Alexa Bernard F @ 1137 Arurell Helen Mrs @ 1137 Arurell Helen Mrs @ (Not open between Glenway av and Wessels av) Wessels av ends 1216 Aschrader Mayme @	6308AKippenbrock Albert F@ 6311ADeCamp Martha Mrs @	4701AGroves Allen V @ 4702ABurdsall Clatents 4705 Steuer Henrietta Mrs @ 4706ASchoelfield Verner F @ 4710ASchaefer Paul W @ 4713AMcDonough W m J @ 4713AMcDonough W m J @ 4714ADavis Paul Jok E @
NYCRR underpass	AHorwitz Jack @	(Not open between Glenway av	6312ASmith Chester A (0) Harbeson av ends	4717ACheatham Zack E@
Southern Ry crosses	AGrimmer Herbert G (1)	Wessels av ends	6408AKnoblaugh Armand F@	4718 Cluthe Edw J@
			Peasies av ends 6300 ÅPurdy Kenneth E ⊕ 6301 ÅVierling Monies ⊕ 6304 ÅMadden Raymond S ⊕ 6304 ÅMadden Raymond S ⊕ 6307 ÅChadwick Maurice F ⊕ 6301 ÅKipenbrock Albert F ⊕ 6312 ÅSmith Chester A ⊕ 6312 ÅSmith Chester A ⊕ 6403 ÅHoffmeier John H ⊕ 6406 ÅKnoblaugh Armand F ⊕ 6406 ÅKnoblaugh Armand F ⊕ 6406 ÅSmith Mayme Mer 6423 ÅFizgelborn Ger 6427 ÅWittekind John Jr ⊕ 6436 ÅMuth Ellz Mrs ⊕ 6436 ÅMuth Ellz Mrs ⊕ 57,	4714\(\tilde{\Delta}\) Davis Paul J 4717\(\tilde{\Delta}\) Chestham Zack E (6) 4718\(\tilde{\Delta}\) Chestham Zack 4718\(\tilde{\Delta}\) Chulch E (4) 4718\(\tilde{\Delta}\) Chulch E (4) 4719\(\tilde{\Delta}\) Wendell Jack P (6) 4722\(\tilde{\Delta}\) Chones Maude D (6) 4722\(\tilde{\Delta}\) Chones Maude D (6) 4725\(\tilde{\Delta}\) Holzhaib Jullus M (6) 4726\(\tilde{\Delta}\) Dohnson Homer T (6) 4727\(\tilde{\Delta}\) Zix Arth J (6) Eris av intersects
Co (ofc) 643-51 APetricoff Herman & Co Inc (whse) 650 Chapman Henry	Carrahan et begins 1734 AElkus Fred A 1735 AFowelankey Abr Alump Herman 1736 AElkus Robt S 1740 ARUmer Meyer © 1740 ARUmer Meyer © 1743 AWarran Edna Mrs 1746 AGreen Alvin J ABrowne Chas ir 1747 ABolsinger Ethel C Mrs	1218\(\Delta\) Schrader Edw\(\empty\) 1222\(\Delta\) Fox Everett R\(\empty\) 1226\(\Delta\) Seiler Walter V\(\empty\) 1228\(\Delta\) Schultheis John M\(\empty\)	6427AWittekind John Jr @	4725ÅHolzhalb Julius M @ 4726ÅJohnson Homer T @
Anderson Wille D	ALump Herman 1736 AElkus Robt S	1228ASchultheis John M @	6436 Muth Eliz Mrs @	4727AZix Arth J@ Erie av intersects
AJohnson Hubert 652 Church og God ABrown Gardner Roper Louis	1739 Vacant 1740∆Miller Meyer @	1228ASchutthers John M © 1230ARomback Jos X © 1232 Goldfuss Chas © 1233AScheek Anna Mrs 1234ALink Geo F © 1236AWestendorf Bernard T © 1237ABlmmerle Chas F © 1238AFlohn Chas D © Mayfield av begins	CASPER — From Norton north beyond Denham Intersecting	
Roper Louis Cody Roosevelt	1743 Warren Edna Mrs	1234 ALink Geo P @ 1236 A Westendorf Bernard T @	1865 Baltimore av StLeo pl intersects	
653 A Your Friendly Dry Cln	ABrowne Chas ir	1237 A Bimmerle Chas F @ 1238 A Flohn Chas D @	2589 AList Ermund F 2590 AHuber Anthony R @ 2592 AMetz Alvin @ 2593 ATrippel Frank J @ 2595 Burhoff Julia A Mrs	1 7510 AFrenk Corl (A)
AJones Eddie L Williams Lester 654 Ford Mollie Mrs gro	ACharking Len 3	Mayfield av begins 1306∆Beeler Stanley J@	2592AMetz Alvin @ 2593ATrippel Frank J@	CONT.
Lucas Lymon J OLucas Lennie 656 Matthews Chas	ACharkins Leo J 1750 ASnyder Leslie G ABraunstein Jack 1754 ALevy Robt W@ ASchwartz Carl B @ ASchwartz Carl B @	1306 ABeeler Stanley J @ 1310 ASoldano John B @ Gray Elmer jr		7523 ASchababerle Jacob J @
	1754 Levy Robt W @	76	Denham intersects	7601 Antenucci Frank L @
ABrodie Alice E 658ABlank Walter Davis Jas W Braswell Jesteh	114	CARTER (Columbia) — From Dumont northeast 1/2 block, 1 east of Carrel		7605ATessel Edw E 7608AFram Bertha Mrs @
DIADACH TESTON	CARRAHAN COURT (Bond	CARTHAGE COURT — From	Hoffner, intersecting 2020	7609ARonnebaum Nellie R Mrs 7612ATavel David @
660 Roland Wm ∆Brown Eug	HIII) — From 1731 Carrahan av In a semi-eirele 5410 A Berger Irwin @ 5414 A Litwin Morris J @ 5414 A Litwin Morris J @ 5415 A Spenshein Alan @ contr 5418 A Hyman Beni @ 5419 A Stigler John J @	CARTHAGE COURT — From Norwood city limits north to		7515 ABeckham Wayne H@ contr 7519 AKulback Hyman @ 7523 Aschabherle Jacob J@ Northwood dr begins 7601 Antenucel Frank L@ 7604 ASchwindt Carl F 7603 AFram Berths Mrs @ 7604 ASchwindt Carl F 7603 AFram Berths Mrs @ 7602 AFram Berths Mrs @ 7603 AFram Berths Mrs @ 7603 AFram Berths Mrs @ 7603 AFram Berths Mrs @ 7604 ARawelman Mellie R Mrs 7612 ATravel Dutle 7616 ABlumberg Adron @ 7617 AHanselman John C@ 7620 AMoskowitz John @ 7620 AFrager Edw @ 7625 ABeroset John F 7228 AEGdins Jas Mrs @ 7629 AHall Frances Mrs @ 7632 ATvirteliab Arnold J@
Morris Chas APhillips Yancey	5411AOvermann Carl J@ 5414ALitwin Morris J@	junction of Seymour av and Langdon Farm rd, continua- tion of Carthage av (Nor- wood)	3693 No return 3697 A Taylor Wilbert J @ 3699 A Fisher Chas W @	7617AHanselman John C@ 7620AMoskowitz John @
668 ABeckham Willie	5415 Sonenshein Alan @ contr 5418 Hyman Benl @	wood) 5830APremium Coal & Oli Co	3701 AHenn Raymond J @ 3702 ASeaman Robt H	7621 ARauchman Jake 7624 APrager Edw @
Walker Marcellus		5915 AWade Vernon Co contrs 5916 AWiller Ervin J@	AArnold John N @ 3703 AKlocke Edith M @	7625 ABeroset John F Ir (0) 7628 AEddins Jas B
660 Roland Wm Afrown Eug Arony Eug Arony Eug Arony Aro	CARREL (Columbia) — From Ohio River north to 4100 Eastern av	5917 A Pleper Herman F @ 5920 A Polymer Chemical Co	3704 ABaltrusch Fred A @ 3706 ASchmogrow Fred T @	7629 AHall Frances Mrs (i) 7632 ATurteltaub Arnold J (ii) 7633 ARosen Sam (iii)
W 7th Intersects	Anchorage av intersects	wood) SegoOpermium Cosi & Oll Co 5915AWade Vernon Co contrs 5916AWlifer Ervin J@ 5917APleper Herman Co 5920APolymer Chestal Co 5922AWade Follow 5924AWade Follow 5924AWade Follow 5924AWade Follow 5924AWade Follow	3699 ĀFisher Chas W @ 3701 ĀHenn Raymond J @ 3701 ĀHenn Raymond J @ 3702 ĀSeaman Robt H ĀArnold John N @ 3703 ĀKlocke Edith M @ 3704 ĀBaltrusch Fed A @ 3706 ĀSchmogrow Fred A @ 3706 ĀBaltrusch Fed A @ 3708 ĀHandt Ālbert C @ 3709 ĀHendt Albert C @ 3709 ĀMenke Wm H @ Virgin John	7633ÅRosen Sam (1) 7636ÅCronin Craig F (1) 7637ÅCanter Abr (1) 7640ÅRomas Roy E (1) 7641ÅBernstein Louis (1)
700 A Faust Abr gro 701 A Abrams Willie A White Jas	Hall ends (not open)	AWiller Jos A Sons	3709 Menke Wm H @	7640 ARomas Roy E @ 7641 ABernstein Louis @
ATTINIA Yea	Kellogg av intersects	genl contrs	f ArtRin aong	

Source

The Williams Directory Co.,

LANGDON FARM RD

LA CROSSE AV (Madison-ville) — From city limits north to 4134 Eric av 4003AHvel Leonard G 4004AGage Harold E @ 4012AGolle Richel B @ 4015AThomas Wm A @ 4018AMcMahon Thos F 4021ACostello John B @ 181migno av begins 4100 Stallings Frank L 4103ABader Albert H @ 4104ADenges Gilbert W @ 4104ADenges Gilbert W @ 4107 McGarthy Thos 4129ABrueneman Anthony J ABrueneman Anthony J & 4133AKochler Albert S @ 4137AMontag Geo J @ 4137AMON

Cincinnati, PHONE PARKWA

of O

STREET Bureau

SIXTH

EAST

Credit

n u

2

7

LIVILIN SNOS

Tower

Carew

Floor

LADD ALLEY—From 934
Barr north to W 8th
(No houses)
W 7th intersects
VanHorne intersects
W 8th intersects W 8th intersets

LAFAYETTE AV (Clifton)
— From 3900 Clifton av west and southwest to Ludiow av 300 Vacant 318 Abitinor Margt S Mrs © 325 A Patition Harry S © 333 A Patition Harry S © 341 A Price Thos P © 352 A Crabbs Geo D © A Renner Gordon G 363 A Meliah Thus G © 378 A Josin Julia J Mrs rear A Stidham Harriet av ends 401 A Spritz Stanley R © 403 Schraffenberger Geo Ir west of the standard of th North Cliff la begins
407ATyrreh Gerald F
429AHuenfeld Welter B®
439ABenedict Jas B®
54 wASSarlet Oaks Home
440ABethesela Home for the
Aged
15AGutter of the Sacred
Heart
Religious of the Sacred
Heart
525ACtivet of the Sacred
Heart
524AKraus Fred
525ACtivet of the Sacred
Heart
524AKraus Fred
525ACTIVET
527APhiles Virginia Mrs
524AKraus Fred
525 Dant Leo J
ws Mt Storm Park
726AUlland Harold
525 Dant Leo
374Apartments
1ADanaly John C
2APetty Jas W ir
3 Augusbygen Marpey
AMuster Floyd N
Schultz Dortha
AMuster Floyd N
Schultz Dortha
78AYaughan Robt W
AJungles Raymond W
AWildnauer Walter R ir
Hungler Jas
880ABammerlin Arth W®
ABungler Jas
880ABammerlin Arth W®
300ALyle Jos W®
100 Berett Street
1 Ludiow av Intersects
Lafavette Circle O North Cliff la begins LAFAYETTE CIRCLE
(Clifton)—West 2 blocks
to Clifton av
101.ABoox Elmer J®
115.ACoven Henry F
125.AMellush Walton G®
129.AWarren Roy L®
Marjorle av ends
Lafayette la begins
142.AMitchell Adele W Mrs Larayette la begins

142 AMiddhell Adele W Mrs

147 ATercell Harold O.

151 ABunsinger Paul D.

155 ADorsey Jas J.

155 ADorsey Jas J.

155 ADorsey Jas J.

AStreent Wm.

AStevenson Geo.

161 AGiannestras Micholas J.

166 AUlman Charlotte E.

174 ABunsinger Chas W.

177 AShapiro Lee H.

177 AShapiro Lee H.

177 AShapiro Lee H.

178 ABunsing Chas W.

179 AShapiro Lee H.

170 Lee H.

170 AShapiro Lee H.

170 AN H.

220ASchmidter Wm C@ 222AMaertz Chas@ 225AIngle John W jr@ 230ALeimberger F Wm@ Clifton av intersects LAFAYETTE LANE (Clifton)—West 1 block to 141
Lafayette cir
AOwens Louis B @
Lafayette cir intersects LAFEUILLE AV (Westwood) — From Queen City av north to 2700 Harrison av 200 Author to 2700 Harrison av north to 2700 Harrison av north to 2700 Harrison 2881 AFries Carl Ag 2881 AFries Carl Ag 2882 ASperber Jos J jr @ 2885 ASperber Jos J jr @ 2900 Awterstrown Walter W @ 2903 ASchuster Wm C @ 2903 ASchuster Wm C @ 2914 ASterneberg Chas F @ 2914 ASterneberg Chas F @ 2914 ASterneberg Chas F @ 2914 AFrisk Louise La begins 2925 AErikr Louise 12 Begin LAIDLAW AV (Bond Hill)
— From StBernard city
limits east to Matlock av,
intersecting 5000 Paddock
rd rd
735 \(\text{N&RyCo} \) (terminal trainmstr's ofc)
rear Broxterman Albert J
Henry R
Hyde Wm
N&WRy crosses Henry R B
Hyde Wm
NaWRy crosses

800 \(\) Cities Service Oil Co

1000 \(\) Wheeler Willis

1100 \(\) Description (out plant and ofc)

1000 \(\) Wheeler Willis

1100 \(\) Description (out plant and ofc)

1100 \(\) Description (out plant and ofc)

1100 \(\) Description (out plant and ofc)

1100 \(\) Abelie Edw

1100 \(\) Description (out plant and ofc)

1100 \(\) Abelie Com \(\) O

1100 \(\) Description (out plant and out 114:14 Onderdusus

114:2A Berning Walter F®

114:6A Stadeker Bernard ®

1202 Paddock of Intersects

1203 Partments

1 Starteer Edw

2 Actives Essie Mrs

3 Actives Essie Mrs

3 Actives Essie Mrs

1214:A Guthrie AM H®

1215 Middleton Jos A®

1216 Apartments

1216 Apartments

14 Oct. Leo C

2 A Luebocraman Louisa A

3 Whita ®

3 A Whiting Chas A

4 A Whiting Chas A

3 A Whita B

1216 Apartments

1 A Reece Chas

2 A Soy Geo W

3 A Holmes Lester E

4 A Harless D L

Street continued

1224 A Reynolds Claude J

1227 Tensi Richd C

1227 Tensi Richd C

1228 A Whiting Chas Wrs ®

A Georganson Roy H

1228 A Whinger Herschel H ®

1232 A Whinger Herschel H ®

1236 A Schunder Wester

1236 A Schunder Wester

1237 A Kleine Herman ©

1303 A ReDonald Kain Mrs ®

1303 A Ackermann Wn E

1307 A Strucher Pleas

1300 A Meyer Stanley A ®

1812 A Biedenham Jos T
1813 Gue Harry L
1815 A Wisser Gustav G ©
1816 A Leewe Elmer J ©
1820 A Bosken Leonard L
1821 S Atless Gaither
Guilfoyle John
Amaning Frank M
1822 A Klock Chas E
1823 A Back Wan
A Bond Co wallpaper clnr
A Back Wan
A Bond Co wallpaper clnr
A Back Wan
A Bond Co wallpaper clnr
A Bond Co wallpaper
A B LAIRD ALLEY From
Beekman west to VanHart,
1 south of Queen City av
(not open)
(No houses)
Harrison av
Shadwell intersects
Segar av
Intersects
VanHart intersects 1439 ARauchman Louis ©
Elmshade av intersects
1502 ABeard Thos A ©
1503 AGaliagher Anne E Mrs
©
1504 ASchuler Carl ©
1507 AChristain Jas W ©
1510 AWaters G Bain ©
1511 ARactinger Edw ©
1514 ARall John A ©
1514 ABl John A ©
1518 ABstein Rodney O ©
1519 AKroll Mark
1522 AStitzman Fred G ©
1523 AFoster Raiph ©
1523 AFoster Raiph ©
1524 ARalloney Dan E ©
1527 ARadolph Carl J ©
1530 AInsram Hinton T ©
1530 AInsram Hinton T ©
1531 ABarris Willard H ©
1535 AMulter Jos M ©
1535 AMulter Jos M ©
1535 AMulter Sawin R ©
Parkdale av Intersects LAKEMAN — From 1700 Blue Rock north to Chase

Blue Rock norm to av
av
4111 Herbers Burwill
4115 Sisters of Charity
4117 Herbers Jos H
Amichael Albert G
Beusterien Cath Mrs ©
4118 Albender Chas S ©
4118 Albender Chas S ©
4120 Awolfensperger Einer ©
4121 Aboerstier Ciem ©
Tudor a begins 4121 ABoerstier Clem ()
4122 Vacant 4400ra al begins
4123 AForter Henry ()
4124 Abregen Chas B ()
4125 AFINE Chas B ()
4126 AFINE CHAS B ()
4126 AFINE CHAS B ()
4127 AREchte John E ()
500 Fuchs Jos
4130 AWolf Milford J ()
4130 AWolf Milford J ()
4130 AWolf Milford Bernard

Lackner Bernard

1947 4132AThome Louis E @
4133 Bella Jos @
41343 Bella Jos @
41345 Bennard A @
4135 Hennekes Jas W
4136 Henn Martin J @
4137 Cassy Anna M @
4137 Cassy Anna M @
4138AMcKenzie Eliz Mrs @
4140 Thaxton Casper T
4141 Preston Alf
ANOONAN WM J
AWOUR Benj
ANOONAN WM J Action Elmor Andrew Mr. J. A. Wolf Berling A. Wolf Berling A. Wolf Berling A. A. Scherff Ewald © 4148A Buetinger Irrin J. A. Grobs Albert J. Ø. 4150A Otto Wilbert L. Ø. A. A. Buble Lula Mrs. 4153A Renner Albert W. G. Grael Edw. 4154A Werner Ida V. Mrs. Schwier Richd H. jr. 4155A Becker Hannah T. Mrs. 4155 ABecker Hannah T Mrs
AShepard Harrison L
Photog
ALTON John L
AFfolm Peter C ©
4157 AStrasse Jacob J ©
4138 ABerady Harry ©
4143 ABerady Harry ©
Held Paul ©
Held Grace
Jenkins Ambrose P ©
4161 AKillian Ambrose P ©
4162 AKroger Amelia Mrs ©
4163 AWeste Geo W ©
1164 AReardon Anne J ©
Glasse av intersects LAKESIDE AV (Oakley)—
From Harrow av southeast 1
block, 1 east of Orkney av
(not open)
(No houses) LAKEVIEW (Westwood) —
From 3530 Schwartze av
morth beyond Daytom av
3226ADole Robt J@
Aboftus Mary O Mrs
dremkr
3260 Wendt Marie A Mrs
3264ABusche Trank D@
3268 Ries Geo W@
iree surg
Daytona av ends LAKEVIEW DRIVE (Pleasant Ridge)—From 6478
Ridge av west 2 blecks
10.1 AZimmernan Donald S
10.2 AParish Virgil D ©
110.2 Storhenson Robt G ©
Hudson pkwy intersects
112 APinel Emil O © Hudson pkwy intersects
1122Pinel Emil Uc

Lakewood AV — From
3135 Jefferson av west to
Bishop
5AR all Eimer I
APerry Chas J
Operry Chas J
Oper

45-47 Augusta Apts
Apartments:
1 Sinninger Jessie nurse
2 Bange Walter E
3 Ajakeway Oarrie B Mrs
4 Kral Geo J
5 ADulty Olga K Mrs
Street centinued
46 ATople Gertrude H Mrs

Linville Earl
Bishop Intersects LAMBERT PLACE (Mt Lookout) — From Omer pl 3253 Laing. Wm C@ 3253 Laing. Wm C@ 3257 Alichey John L@ 3260 Vacant

LAMBERT PLACE (Mt
Lookout) — Contd
3261 AMerz Maurice ©
3264 AHines Harry K ©
3265 AHudson Halbert A ©
3303 AWilliamson John ©
3306 AMcClure Robt B ©
3307 AWilliams Chas F ©
3309 Osborne Dan B
3310 ASpringmeier Clifford W 3310ASpringmeier Clifford W
3311ADaugherty Raymond B
3312AManley Joe E©
3313AMerey Joe E©
3315ADerey Joe E©
3315ADerey Joe Entit ©
3315ADerey Joe Entit ©
3315ADerey Joe Entit ©
3315ADerey Joe Entit ©
3317ARichter Chas T©
3317ARichter Chas T©
3317ARichter EØ
3317ARichter Lawrence G@
3317ARichter Chas T©
AKrammer Theresa M@
3320AWalker Chas T
3320AWalker Chas T
3325 Zimmerman Rott F©
3329AWarne Bert M@
3332AJucchaur Alvin A©
Herschel av Intersects LAMBSTON — From 4416
Colorain av northeast to
Washburn
4210Akyole Wm C@
4212Akyole Jule H @
4218AElier Frank A@
4218AElie Wm O@
4220AWright Wayne P@
Washburn ends LANCASTER — From Ohio
River north beyond 1900
Eastern av (not open)
(No houses)
Eastern av intersects (No houses)

Eastern av intersects

LANDON COURT (Avondale)—From 3400 Burnet
av east ½ bleck
20 Mills Jos L
McOord Jas W ele cinr
21 bent McDonald John H
Apartments
7 AWartik Lena Mrs
9 AKeller Victor S
10 Akingelman Siegfried
11 AHeiman Chas
12 AMiller Sami
13 Buglione Sami
Street continued
22 Apartments
14 Awartik Lena Mrs
15 Buglione Sami
Street continued
22 Apartments
14 Awartik Lena Mrs
15 Akaufman Julius
16 AGurline Rose Mrs
17 ALevy Harry M
18 AKaufman Julius
19 Arrye Harold B
Street continued
23 Sciencider Harry
24 AWeiss Herman
Amarant Regina Mrs
25 Sacks Herman B
26 AStrauss Morris
27 ADrucker Paul
28 Awolson Sami
29 ALatimer Gardner
30 ASchwartz Tillie Mrs
31 ABloom Sami
32 AGereller Jean
33 AEsstein Anna Mrs
34 ASsander Julius
35 ASchwart Semia
36 Lebman Bernard
37 Vacant
38 AGethman Simon ©

LANG—From 100 Mers Sandituman Simon ©

LANG—From 100 E MeMicken av northeast to Dorsey (steps between Seitz
and Dorsey)
1705 Dangler Nicholas
1706 ABulkoetter Anna Mrs
1707 Carter Wm H
1708 Lane's Garage
auto-repre
1709 Vagel Johanna Mrs
1711 Sinder Geo F
1715 Darke Chifford
Schmelzi John ©
E Clifton av intersects
1801 Richards Walter H
1805 Apartments
14ARose Wm F
2 Holy Einest R
3 Dressel Bdwin G
4 Segal Meyer
5 Lessel Chas P
16 Moore Ida
Street continued
1809 Stumpo Frank
1805 Aweneryer Margt
Mrs Ø
Seitz begins
(Steps between Seitz begins Mrs (Seltz begins (Steps between Seltz and Dorsey) Goethe intersects Dorsey intersects LANGDON FARM ROAD
(Pleasant Ridge) — From
Seymour ave east to 5800
Montgomery pike
nw cor Hull Sami G fill sta
spilbecker R A Co
paint ming
2149 Wilson Jas S coal
2150 Highway Equipment Co
Penna RR crosses
Wiche begins

Appendix 7

Agency Documentation

Dusty Rhodes, Hamilton County Auditor Search By Owner... generated

generated on 2/3/2016 9:34:11 AM EST

Parcel ID	Address	Current Owner	Sale Date	Sale Price
120-0004-0001-00	2249 SEYMOUR AVE	CINCINNATI GARDENS LLC	12/17/2013	\$0
120-0004-0003-00	2275 SEYMOUR AVE	CINCINNATI GARDENS LLC	12/17/2013	\$0
120-0004-0062-00	CARTHAGE CT	CINCINNATI GARDENS LLC	12/17/2013	\$0
120-0004-0063-00	2250 SEYMOUR AVE	CINCINNATI GARDENS LLC	12/17/2013	\$0

Search performed on 2/3/2016 9:34:05 AM. With search terms:

Owner name begins with cincinnati gardens



Hamilton County Auditor Dusty Rhodes

East Court St., Cincinnati, Ohio 45202 - (513)946-4000 - dusty rhodesiafuse net



Online Property Access

|< First << Prev Next >> Last >| RETURN TO SEARCH LIST Property 1 of 1

Parcel ID 120-0004-0001-00 **Address**

2249 SEYMOUR AVE

Index Order Parcel Number

Tax Year

2015 Payable 2016

	Property Information	
	- CINTI CORP-CINTI CSD INNATI CSD	Images/Sketches
Appraisal Area 02600 - BOND HILL	Land Use 499 - OTHER COMM STRUCTURE	
Owner Name and Addre CINCINNATI GARDENS L 2250 SEYMOUR AVE CINCINNATI OH 45212 (call 946-4015 if incorred	C CINCINNATI GARDENS LLC 2250 SEYMOUR AVE CINCINNATI OH 45212	Comments Training
Assessed Value 794,100	Effective Tax Rate 87.643979	Total Tax \$70,156.82

WS SEYMOUR AVE AC IRR R2- T4- S35 NW

Appraisal/	Sales Summary
Year Built	1943
Total Rooms	0
# Bedrooms	0
# Full Bathrooms	0
# Half Bathrooms	0
Last Sale Date	12/17/2013
Last Sale Amount	\$0
Conveyance Number	
Deed Type	WE - Warranty Deed (EX)
Deed Number	304676
# of Parcels Sold	4
Acreage	14.582
Front Footage	2855.00

Tax/Cradit/Value S	ummary
Board of Revision	YES(15)
Rental Registration	No
Homestead	No
Owner Occupancy Credit	No
Foreclosure	No
Special Assessments	Yes
Market Land Value	527,730
CAUV Value	0
Market Improvment Value	1,741,100
Market Total Value	2,268,830
TIF Value	0
Abated Value	0
Exempt Value	0
Taxes Paid	\$35,357.78
Tax as % of Total Value	0.000%

Motes

1) bor #13-704111 no change 1) 1-6-05 30 YEAR TIF ABATEMENT BEGAN 2003 THRU 2032 1) 01/04/1999-SEE BOR #97-15913-DISMISSED-APPRAISER MM

I Want To...

Start a New Search Email the Auditor View the Online Help Auditor's Home

View:

Property Summary Appraisal Information Levy Information Transfer Value History Board of Revision Payment Detail Tax Distributions **Images** Special Assessment/Payoff TIF/Abated Value Tax Bill Tax Lien Certificates CAGIS Online Maps Aerial Imagery **Owner Names**

Print:

Current Page Property Report

Copyright © 2009-2016, DEVNET, Inc. All rights reserved. wEdge version 4.0 Data updated: 2016/02/02

Legal Disclaimer Privacy Statement



Hamilton County Auditor Dusty Rhodes

38 East Court St., Cincinnati, Ohio 45202 - (513)946-4000 - dusty rhodesiifuse net



Online Property Access

|< First << Prev Next >> Last >| RETURN TO SEARCH LIST Property 1 of

Parcel ID 120-0004-0003-00 **Address**

2275 SEYMOUR AVE

Index Order Parcel Number

Tax Year

2015 Payable 2016

	Property Information	
Tax District 001 - CINTI School District CINCINNATI	CORP-CINTI CSD CSD	Images/Sketches
Appraisal Area 02600 - BOND HILL	Land Use 499 - OTHER COMM STRUCTURE	and the same
Owner Name and Address CINCINNATI GARDENS LLC 2250 SEYMOUR AVE CINCINNATI OH 45212 (call 946-4015 if incorrect)	Mailing Name and Address CINCINNATI GARDENS LLC 2250 SEYMOUR AVE CINCINNATI OH 45212 (call 946-4800 if incorrect)	orthis Revisitation accompanies
Assessed Value 54,660	Effective Tax Rate 87.643979	Total Tax \$4,989.84

SEYMOUR AVE FT IRR R2-T4-S35 NW

Appraisal/	Sales Summary
Year Built	0
Total Rooms	0
# Bedrooms	0
# Full Bathrooms	0
# Half Bathrooms	0
Last Sale Date	12/17/2013
Last Sale Amount	\$0
Conveyance Number	
Deed Type	WE - Warranty Deed (EX)
Deed Number	304676
# of Parcels Sold	4
Acreage	4.186
Front Footage	1018.00

Tax/Credit/Value Sum	mary
Board of Revision	YES(15)
Rental Registration	No
Homestead	No
Owner Occupancy Credit	No
Foreclosure	No
Special Assessments	Yes
Market Land Value	123,780
CAUV Value	0
Market Improvment Value	32,410
Market Total Value	156,190
TIF Value	0
Abated Value	0
Exempt Value	0
Taxes Paid	\$2,594.53
Tax as % of Total Value	0,000%

Notes

1) bor #13-704111 no change 1) 1-6-05 30 YEAR TIF ABATEMENT BEGAN 2003 THRU 2032 1) 01/04/1999-SEE BOR #97-15913-DISMISSED-APPRAISER MM

I Want To ...

Start a New Search

Email the Auditor View the Online Help Auditor's Home

View:

Property Summary Appraisal Information Levy Information Transfer Value History Board of Revision Payment Detail Tax Distributions Images Special Assessment/Payoff TIF/Abated Value Tax Bill Tax Lien Certificates CAGIS Online Maps Aerial Imagery **Owner Names**

Print:

Current Page Property Report

Copyright © 2009-2016, $\underline{\text{DEVNET, Inc.}}$ All rights reserved. wEdge version 4.0 Data updated: 2016/02/02

Legal Disclaimer | Privacy Statement



Hamilton County Auditor Dusty Rhodes

38 East Court St., Cincinnati, Ohio 45202 - [513]946-4000 - dusty-rhodes of use ne



Online Property Access

| < First << Prev Next >> Last >| RETURN TO SEARCH LIST Property 1 of 1

Parcel ID 120-0004-0062-00

Address CARTHAGE CT

Index Order Parcel Number

Tax Year

2015 Payable 2016

	Property Information	
Tax District 001 - CINTI C School District CINCINNATI C	ORP-CINTI CSD	Images/Sketches
Appraisal Area 02600 - BOND HILL	Land Use 499 - OTHER COMM STRUCTURE	
Owner Name and Address CINCINNATI GARDENS LLC 2250 SEYMOUR AVE CINCINNATI OH 45212 (call 946-4015 if incorrect)	Mailing Name and Address CINCINNATI GARDENS LLC 2250 SEYMOUR AVE CINCINNATI OH 45212 (call 946-4800 if incorrect)	C) Companie (service
Assessed Value 7,580	Effective Tax Rate 87.643979	Total Tax \$712.88

Appraise!/	Sales Summary
Year Built	
Total Rooms	
# Bedrooms	
# Full Bathrooms	
# Half Bathrooms	
Last Sale Date	12/17/2013
Last Sale Amount	\$0
Conveyance Number	
Deed Type	WE - Warranty Deed (EX)
Deed Number	304676
# of Parcels Sold	4
Acreage	0,440
Front Footage	248.00

Tax/Credit/Value Summary				
Board of Revision	YES(15)			
Rental Registration	No			
Homestead	No			
Owner Occupancy Credit	No			
Foreclosure	No			
Special Assessments	Yes			
Market Land Value	21,660			
CAUV Value	0			
Market Improvment Value	0			
Market Total Value	21,660			
TIF Value	0			
Abated Value	0			
Exempt Value	0			
Taxes Paid	\$380.71			
Tax as % of Total Value	0.000%			

١,	en.	-	-		-	•
ń	12	_	ı			
e	챙	77	Ξ.	40		

1) bor #13-704111 no change

I Want To...

Start a New Search

Email the Auditor View the Online Help Auditor's Home

View:

Property Summary Appraisal Information Levy Information Transfer Value History Board of Revision

Payment Detail

Tax Distributions Images

Special Assessment/Payoff TIF/Abated Value Tax Bill

Tax Lien Certificates CAGIS Online Maps Aerial Imagery **Owner Names**

Print:

Current Page Property Report

Copyright © 2009-2016, DEVNET, Inc. All rights reserved. wEdge version 4.0 Data updated: 2016/02/02

Legal Disclaimer Privacy Statement



Online Property Access

| < First << Prev Next >> Last >| RETURN TO SEARCH LIST Property 1 of 1

Parcel ID Address **Index Order** Tax Year 120-0004-0062-00 CARTHAGE CT Parcel Number 2015 Payable 2016 Pictometry Aerial (magory [View Full-Size] 03/23/2015 1 of 41 Select Date

12000040062

© 2016 Pictorietry

I Want To ...

Start a New Search

Email the Auditor

View the Online Help Auditor's Home

View:

Property Summary

Appraisal Information

Levy Information

Transfer

Value History

Board of Revision

Payment Detail

Tax Distributions

Images

Special Assessment/Payoff

TIF/Abated Value

Tax Bill

Tax Lien Certificates

CAGIS Online Maps

Aerial Imagery

Owner Names

Print:

Current Page

Property Report

Copyright © 2009-2016, DEVNET, Inc. All rights reserved.

wEdge version 4.0

Data updated: 2016/02/02

Legal Disclaimer | Privacy Statement



Hamilton County Auditor Dusty Rhodes

138 East Court St., Cincinnati, Ohio 45202 - (513)946-4000 - dusty rhodes@fuse net



Online Property Access

|< First << Prev Next >> Last >| RETURN TO SEARCH LIST Property 1 of 1

Parcel ID 120-0004-0063-00 Address

2250 SEYMOUR AVE

Index Order Parcel Number Tax Year

2015 Payable 2016

	Property Information		
Tax District 001 - CINTI CORP-CINTI CSD School District CINCINNATI CSD		Images/Sketches	
Appraisal Area 02600 - BOND HILL	Land Use 400 - COMMERCIAL VACANT LAND		
Owner Name and Address CINCINNATI GARDENS LLC 2250 SEYMOUR AVE CINCINNATI OH 45212 (call 946-4015 if incorrect)	Mailing Name and Address CINCINNATI GARDENS LLC 2250 SEYMOUR AVE CINCINNATI OH 45212 (call 946-4800 if incorrect)		
Assessed Value 5,400	Effective Tax Rate 87.643979	Total Tax \$503.80	

WS SEYMOUR AV 8732 SQ FT R2-T4-S35

Approisal/Sales Summary			
Year Built			
Total Rooms			
# Bedrooms			
# Full Bathrooms			
# Half Bathrooms			
Last Sale Date	12/17/2013		
Last Sale Amount	\$0		
Conveyance Number			
Deed Type	WE - Warranty Deed (EX)		
Deed Number	304676		
# of Parcels Sold	4		
Acreage	0.200		
Front Footage	156.00		

Tax/Credit/Value Summary			
Board of Revision	YES(14)		
Rental Registration	No		
Homestead	No		
Owner Occupancy Credit	No		
Foreclosure	No		
Special Assessments	Yes		
Market Land Value	15,420		
CAUV Value	0		
Market Improvment Value	0		
Market Total Value	15,420		
TIF Value	2,920		
Abated Value	0		
Exempt Value	0		
Taxes Paid	\$267.16		
Tax as % of Total Value	0.000%		

- 20	i k		_	x.		_		
1,	٠.	٤,	ħ	ž.	8	ą	Ē	

1) bor #13-704111 no change 1) 1-6-05 30 YEAR TIF ABATEMENT BEGAN 2003 THRU 2032

I Want To...

Start a New Search

Email the Auditor View the Online Help Auditor's Home

Property Summary Appraisal Information

View:

Levy Information Transfer Value History Board of Revision Payment Detail Tax Distributions Images Special Assessment/Payoff TIF/Abated Value Tax Bill Tax Lien Certificates CAGIS Online Maps Aerial Imagery **Owner Names**

Print:

Current Page Property Report

Copyright © 2009-2016, DEVNET, Inc. All rights reserved. wEdge version 4.0

Data updated: 2016/02/02

Legal Disclaimer | Privacy Statement

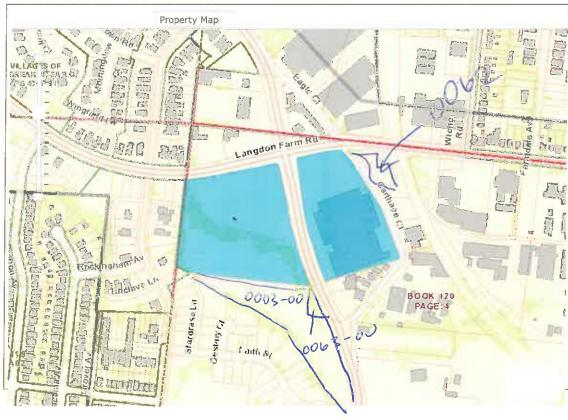
COUNTY AUDITOR ON-LINE Hamilton County Auditor Dusty Rhodes 138 Bast Court St., Cincinnall, Ohio 45202 - (513)946-4000 - dusty rhodesisfuse net

Online Property Access

| < First << Prev Next >> Last >| RETURN TO SEARCH LIST Property 1 of |

Parcel ID 120-0004-0001-00 Address 2249 SEYMOUR AVE

Index Order Parcel Number **Tax Year** 2015 Payable 2016



I Want To ...

Start a New Search

Email the Auditor View the Online Help Auditor's Home

Property Summary Appraisal Information Levy Information Transfer Value History **Board of Revision**

Payment Detail Tax Distributions **Images** Special Assessment/Payoff

TIF/Abated Value Tax Bill Tax Lien Certificates CAGIS Online Maps Aerial Imagery

Owner Names

Print:

Current Page Property Report

Copyright © 2009-2016, DEVNET, Inc. All rights reserved. wEdge version 4.0 Data updated: 2016/02/02

Legal Disclaimer Privacy Statement



Online Property Access

| < First << Prev Next >> Last >| RETURN TO SEARCH LIST Property 1 of

120-0004-0003-00

Parcel ID

Address 2275 SEYMOUR AVE

Index Order Parcel Number **Tax Year** 2015 Payable 2016



I Want To...

Start a New Search Email the Auditor View the Online Help Auditor's Home

View:

Property Summary Appraisal Information Levy Information Transfer Value History Board of Revision Payment Detail Tax Distributions Images Special Assessment/Payoff TIF/Abated Value Tax Bill Tax Lien Certificates CAGIS Online Maps Aerial Imagery Owner Names

Print:

Current Page Property Report

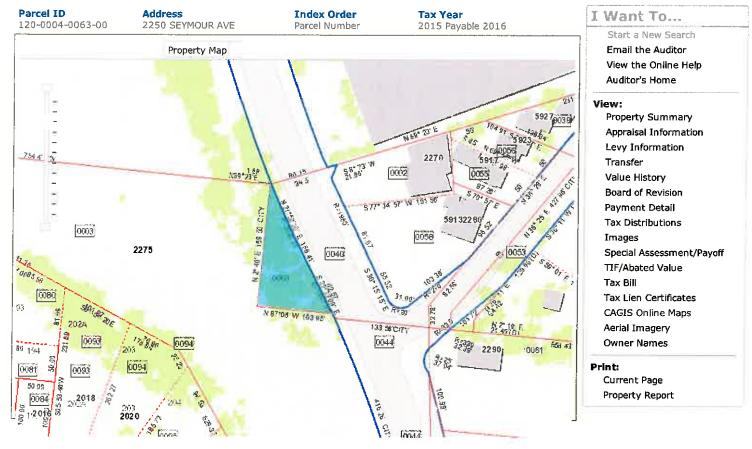
Copyright © 2009-2016, DEVNET, Inc. All rights reserved. wEdge version 4.0 Data updated: 2016/02/02

Legal Disclaimer | Privacy Statement



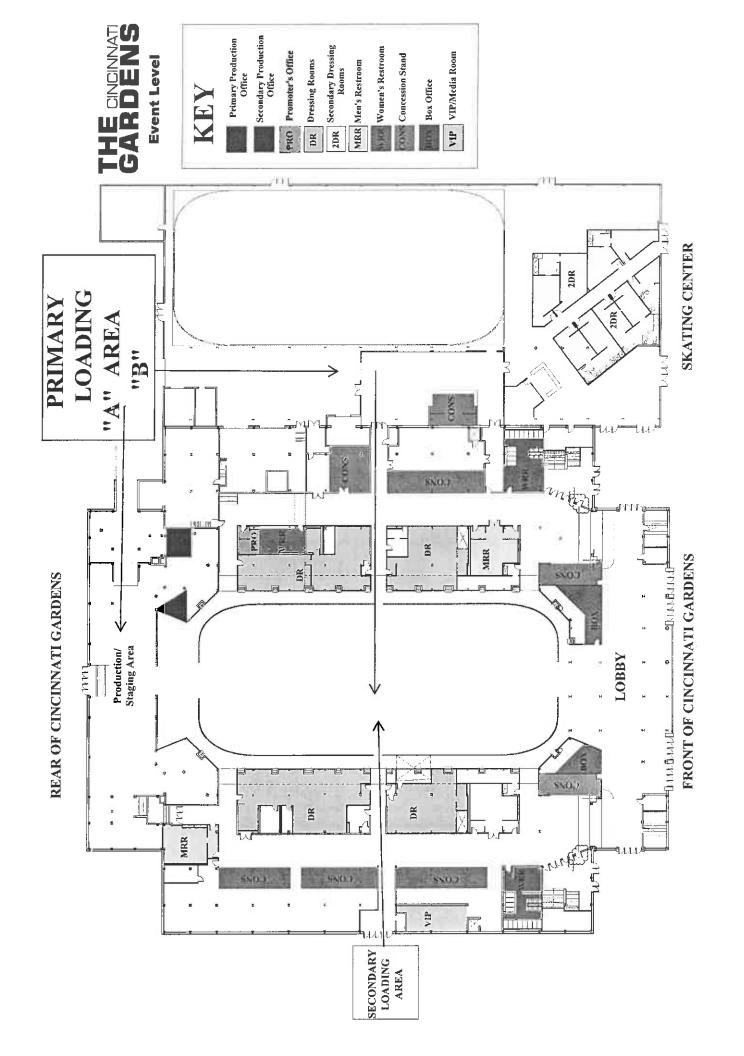
Online Property Access

|< First << Prev Next >> Last >| RETURN TO SEARCH LIST



Copyright © 2009-2016, DEVNET, Inc. All rights reserved.

wEdge version 4.0 Data updated: 2016/02/02 Legal Disclaimer | Privacy Statement



SEATING CAPACITY		10,091 permanent seats		
FLOOR				
Туре		Concrete (ice floor)		
Load		No restrictions		
Dimensions		200 X 85 (with dashers in)		
Other		Dirt installation available for animal or motorsport events		
EQUIPMENT				
Forklifts	2 sets of 6	3 - 5000 lb. 2 sets of 6 ft. extensions Maximum for height is 20 ft.		
Follow Spots	2 spots on	sight with 2 additional available		
	Clear-com communication system Outdoor sound system available for crowd control			
POWER	1 – 600amp 3 phase 4 wire 208 Y 120, along with 1 - 300 amp 3 phase 4 wire 208 Y 120. An additional 400 amp 3 phase 4 wire 208 Y 120 we can use if necessar			
RIGGING				
	Truss space is 20 ft. apart Ceiling height is 72 ft. from floor to low steel			
BOX OFFICE				
		Located in the main lobby.		
CATERING	ricketmast	er is our exclusive ticketing provider		
CATERING	may use yo	We recommend Vonderhaar Catering however you may use your own caterer. Vondrehaar can be reached at 513.554.1969		
DRESSING ROOMS				
	Four team of facilities	Four team dressing rooms with restroom and shower facilities		
PRODUCTION OFFICE				
		ck stage lines and internet available ffice available as needed		

Adam Flege

From: Adam Flege

Sent: Thursday, February 25, 2016 10:43 AM **To:** 'nancy.caldwell@com.state.oh.us'

Subject: UST Facility Information Request 2-25-16

Nancy

I have two facilities we are hoping you can get us some information for. Any historical reports for these two facilities would be very helpful:

Facility ID# 31000096 Seymour Sunoco 2098 Seymour Avenue Cincinnati, OH 45237

Facility ID# 31000504 WRI, Inc. 2150 Langdon Farm Road Cincinnati, OH 45237

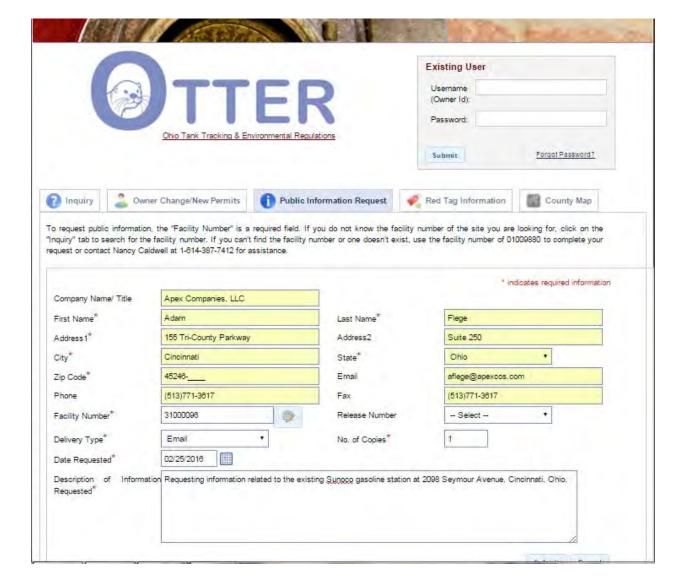
Thank you for your time!

Adam



Follow Apex on and Like us on

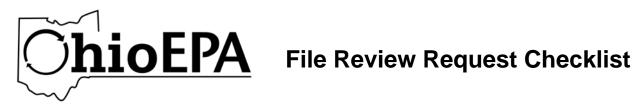
Privacy Notice: This message and any attachment(s) hereto are intended solely for the individual(s) listed in the masthead. This message may contain information that is privileged or otherwise protected from disclosure. Any review, dissemination or use of this message or its contents by persons other than the addressee(s) is strictly prohibited and may be unlawful. If you have received this message in error, please notify the sender by return e-mail and delete the message from your system. Thank you.





(Owner Id):	
Password:	

Inquiry	Owner Change/New Permits	1 Public In	nformation Request	Red Tag Information	County Map
iry" tab to se	information, the "Facility Number" is arch for the facility number. If you ca Nancy Caldwell at 1-814-387-7412 for	n't find the facility n			
mpany Name	Apex Companies, LLC			1.0	dicates required information
st Name*	Adam		Last Name*	Flege	
ldress1*	155 Tri-County Parkwe	ву	Address2	Suite 250	
ty*	Cincinnati		State*	Ohio	¥
Code*	45248		Email	aflege@apexcos.co	om
one	(513)771-3817		Fax	(513)771-3817	
cility Number	* 31000504	-	Release Number	Select	G•
elivery Type*	Email	-	No. of Copies*	1	
te Requested	02/25/2016				
scription of	Information Requesting information	n concerning the US	T facility located at 215	0 <u>Langdon</u> Farm Road, Cincinnat	i, OH.



Please Note: Pursuant to Ohio Revised Code 149.43(B)(5), you are not required to fill out this checklist or otherwise provide any public records request in writing. This checklist is intended to help facilitate your public records search by listing the manner in which records are generally maintained by Ohio EPA and accessed in the ordinary course of Ohio EPA's duties.

Revitalization (DERR):

 \boxtimes

Emergency Response Incident Reports

RCRA Corrective Action Files

Requester Name:	Adam Flege	Affiliation:		Apex Companies, LLC	
Requester Address:	155 Tri-County Parkway	•	_		
City:	Cincinnati	State:	OHIO	Zip:	45236
Requester Phone #:	513-771-3617	'			
Requester Email:	aflege@apexcos.com				
1. RECORDS REQUESTI				the facility	-
Facility or Site Names a	nd Address:	rated un	aer aurii	ng the peri	od of interest
<u>Name</u>	<u>Address</u>		<u>City</u>		County
Cincinnati Gardens	2250 Seymour Avenue		Cincinn	ati	Hamilton
angdon Farm Industrial Facility	2217 and 2219 Seymour Avenue		Cincinnati		Hamilton
Hilton Davis Co.	2235 Langdon Farm Road		Cincinnati		Hamilton
Former Barrows Corp.	2205 Langdon Farm Road		Cincinn	ati	Hamilton
2. DATE RANGE F	rom: 1940	1	o: 201	16	
3 DIVISIONS AND MA	IOR PROGRAM AREAS:				
	JOR PROGRAM AREAS:	ion of Su	rface Wa	ator (DSW)	
Division of Air Pollution				ater (DSW)	:
	Control (DAPC): Divisi	Nonpo	oint Sour	ce	:
Division of Air Pollution Stack Tests	Controls Division Controls	Nonpo		ce	:
Division of Air Pollution Stack Tests Asbestos Emission	Control (DAPC): Controls Division	Nonpo	oint Sour S/Pretrea Water	ce	
Division of Air Pollution ☐ Stack Tests ☐ Asbestos Emission ☐ Air Permits	Control (DAPC): Controls Ulation	Nonpo	oint Sour S/Pretrea Water	rce atment Permits to	
Division of Air Pollution ☐ Stack Tests ☐ Asbestos Emission ☐ Air Permits ☐ Open Burning Reg	Control (DAPC): Controls Ulation toring	Nonpo	oint Sour S/Pretrea Water se Water e Manage	rce atment Permits to	Install
Division of Air Pollution ☐ Stack Tests ☐ Asbestos Emission ☐ Air Permits ☐ Open Burning Reg ☐ Ambient Air Monit	Control (DAPC): Controls Ulation toring Sphalt Plants	Nonpo NPDES Storm Surfac Sludge Water	oint Sour S/Pretrea Water e Water e Manago Quality	rce atment Permits to ement Reports/W	Install
Division of Air Pollution Stack Tests Asbestos Emission Air Permits Open Burning Reg Ambient Air Monit Mobile Sources/As	Control (DAPC): Controls Ulation toring Sphalt Plants	Nonpo NPDES Storm Surfac Sludge Water	oint Sour S/Pretrea Water e Water e Manago Quality	rce atment Permits to ement Reports/W	Install 'atershed

(DDAGW):

Monthly Operating Reports (MORs)

Lead and Copper Files

RCRA Groundwater Files	Plan approvals, well logs, etc.
RCRA Closure Files	Ground Water Quality Characterization
	Underground Injection Control files
Site Assessments	
Division of Materials and Waste Management (DMWM):
Solid Waste Section:	Hazardous Waste Section:
☐ Construction and Demolition Debris (C&D	D) Cessation of Regulated Operations
□ Scrap Tires	RCRA C-Hazardous Waste
Composting	
☐ Open Dumping	
Infectious Waste	
Municipal Solid Waste Landfills/Incinerator	rs
Municipal Solid Waste Transfer Stations	
Residual/Industrial Solid Waste Landfills	
Solid Waste Management Planning	
Beneficial Use	
Division of Environmental and Financial4. COMMON PUBLIC DOCUMENT TYPES	Assistance
☐ Final Permits/Licenses/Authorizations	☐ Notices of Violation
☐ Inspection Reports/Checklists	Emergency Response Incident Reports
☐ Director's Final Findings and Orders	☐ Discharge Monitoring Reports (DMRs)
☐ District Office Investigation Reports	Public Notice/Public Hearing Transcript
☐ Financial Assurance Documents	☐ Wastewater Operator Certifications
□ Water Plant Operator Certifications	Return to Compliance Letters
□ Settlement Correspondence	Bilateral Compliance Agreements
☐ Attorney General Office Referral Letters	Environmental Covenants
☐ Total Maximum Daily Load Reports	Email Communications (if checked, please
	complete Section 5 below)
5. EMAILS (Please list the following informatio	•
Sender(s): aflege@apexcos.com	 Date Range: 1940 to 2015
Recipient(s): aflege@apexcos.com	
necipieni(s).	
Program/Subject Matter: Click here to enter te	xt.

From: r5foia@epa.gov

Sent: Thursday, February 25, 2016 10:50 AM

To: Adam Flege

Subject: FOIA Request EPA-R5-2016-004158 Submitted

This message is to confirm your request submission to the FOIAonline application: <u>View Request</u>. Request information is as follows:

Tracking Number: EPA-R5-2016-004158

Requester Name: Adam E. Flege
Date Submitted: 02/25/2016
Request Status: Submitted

• Description: On behalf of the Greater Cincinnati Development Authority, Apex Companies, LLC is evaluating the property located at 2250 Seymour Avenue in Cincinnati, Ohio for an environmental assessment. We kindly ask your office to provide any information regarding underground or above ground storage tanks, spills, septic tanks or drinking water wells, code compliance, calls for emergency response, or any other items of environmental concern at the property. Please provide me with an email address or phone number of a contact if your office does not have this information, but you know where it can be found. Please reference the Site Name "2250 Seymour Avenue" in all correspondence regarding this project. Please feel free to email or reach me at any of the numbers below should you have any questions or comments.

From: r5foia@epa.gov

Sent: Thursday, February 25, 2016 10:53 AM

To: Adam Flege

Subject: FOIA Request EPA-R5-2016-004159 Submitted

This message is to confirm your request submission to the FOIAonline application: <u>View Request</u>. Request information is as follows:

Tracking Number: EPA-R5-2016-004159

Requester Name: Adam E. Flege
Date Submitted: 02/25/2016
Request Status: Submitted

• Description: On behalf of the Greater Cincinnati Development Authority, Apex Companies, LLC is evaluating the property located at 2205 Langdon Farm Road in Cincinnati, Ohio for an environmental assessment. We kindly ask your office to provide any information regarding underground or above ground storage tanks, spills, septic tanks or drinking water wells, code compliance, calls for emergency response, or any other items of environmental concern at the property. Please provide me with an email address or phone number of a contact if your office does not have this information, but you know where it can be found. Please reference the Site Name "2205 Langdon Farm Road" in all correspondence regarding this project. Please feel free to email or reach me at any of the numbers below should you have any questions or comments.

From: r5foia@epa.gov

Sent: Thursday, February 25, 2016 10:56 AM

To: Adam Flege

Subject: FOIA Request EPA-R5-2016-004161 Submitted

This message is to confirm your request submission to the FOIAonline application: <u>View Request</u>. Request information is as follows:

Tracking Number: EPA-R5-2016-004161

Requester Name: Adam E. Flege
Date Submitted: 02/25/2016
Request Status: Submitted

• Description: On behalf of the Greater Cincinnati Development Authority, Apex Companies, LLC is evaluating the property located at 2217 Langdon Farm Road in Cincinnati, Ohio for an environmental assessment. We kindly ask your office to provide any information regarding underground or above ground storage tanks, spills, septic tanks or drinking water wells, code compliance, calls for emergency response, or any other items of environmental concern at the property. Please provide me with an email address or phone number of a contact if your office does not have this information, but you know where it can be found. Please reference the Site Name "2217 Langdon Farm Road" in all correspondence regarding this project. Please feel free to email or reach me at any of the numbers below should you have any questions or comments.

From: r5foia@epa.gov

Sent: Thursday, February 25, 2016 10:57 AM

To: Adam Flege

Subject: FOIA Request EPA-R5-2016-004162 Submitted

This message is to confirm your request submission to the FOIAonline application: <u>View Request</u>. Request information is as follows:

Tracking Number: EPA-R5-2016-004162

Requester Name: Adam E. Flege
Date Submitted: 02/25/2016
Request Status: Submitted

• Description: On behalf of the Greater Cincinnati Development Authority, Apex Companies, LLC is evaluating the property located at 2219 Langdon Farm Road in Cincinnati, Ohio for an environmental assessment. We kindly ask your office to provide any information regarding underground or above ground storage tanks, spills, septic tanks or drinking water wells, code compliance, calls for emergency response, or any other items of environmental concern at the property. Please provide me with an email address or phone number of a contact if your office does not have this information, but you know where it can be found. Please reference the Site Name "2219 Langdon Farm Road" in all correspondence regarding this project. Please feel free to email or reach me at any of the numbers below should you have any questions or comments.

From: r5foia@epa.gov

Sent: Thursday, February 25, 2016 10:54 AM

To: Adam Flege

Subject: FOIA Request EPA-R5-2016-004160 Submitted

This message is to confirm your request submission to the FOIAonline application: <u>View Request</u>. Request information is as follows:

Tracking Number: EPA-R5-2016-004160

Requester Name: Adam E. Flege
Date Submitted: 02/25/2016
Request Status: Submitted

• Description: On behalf of the Greater Cincinnati Development Authority, Apex Companies, LLC is evaluating the property located at 2235 Langdon Farm Road in Cincinnati, Ohio for an environmental assessment. We kindly ask your office to provide any information regarding underground or above ground storage tanks, spills, septic tanks or drinking water wells, code compliance, calls for emergency response, or any other items of environmental concern at the property. Please provide me with an email address or phone number of a contact if your office does not have this information, but you know where it can be found. Please reference the Site Name "2235 Langdon Farm Road" in all correspondence regarding this project. Please feel free to email or reach me at any of the numbers below should you have any questions or comments.

From: Adam Flege

Sent:Thursday, February 25, 2016 11:02 AMTo:'CityManager@cincinnati-oh.gov'Subject:Public Information Request

Good morning,

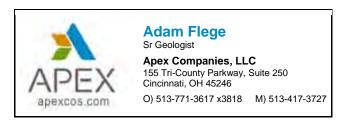
On behalf of the Greater Cincinnati Development Authority, Apex Companies, LLC is evaluating the property located at 2250 Seymour Avenue in Cincinnati, Ohio for an environmental assessment.

We kindly ask your office to provide any information regarding underground or above ground storage tanks, spills, septic tanks or drinking water wells, code compliance, calls for emergency response, or any other items of environmental concern at the property.

Please provide me with an email address or phone number of a contact if your office does not have this information, but you know where it can be found.

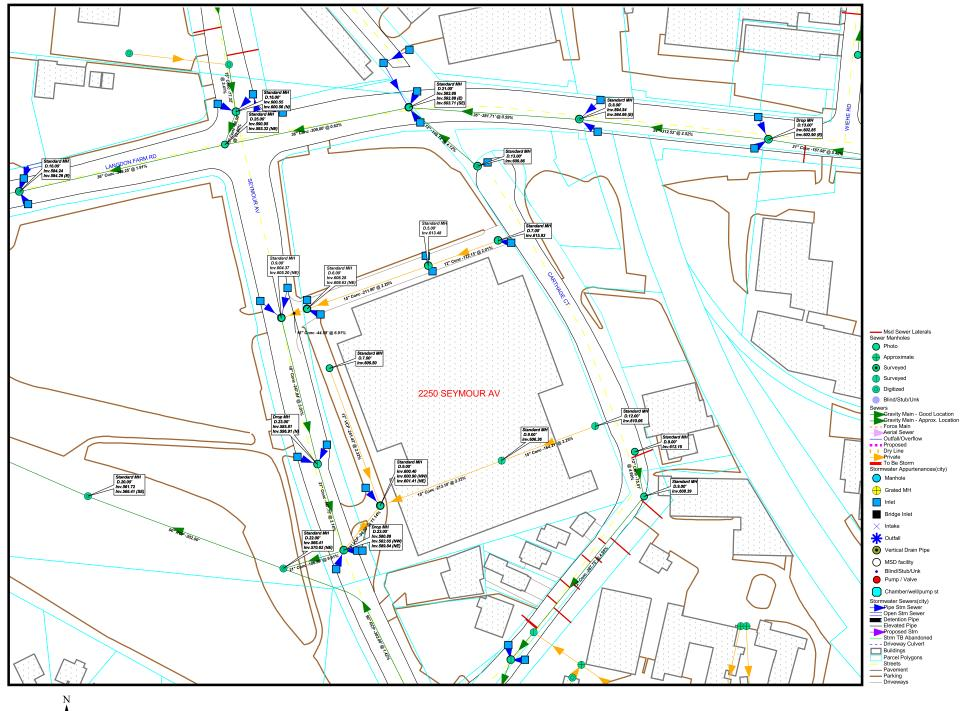
<u>Please reference the Site Name "2250 Seymour Avenue" in all correspondence regarding this project.</u> Please feel free to email or reach me at any of the numbers below should you have any questions or comments.

Thank you, Adam



Follow Apex on Pand Like us on

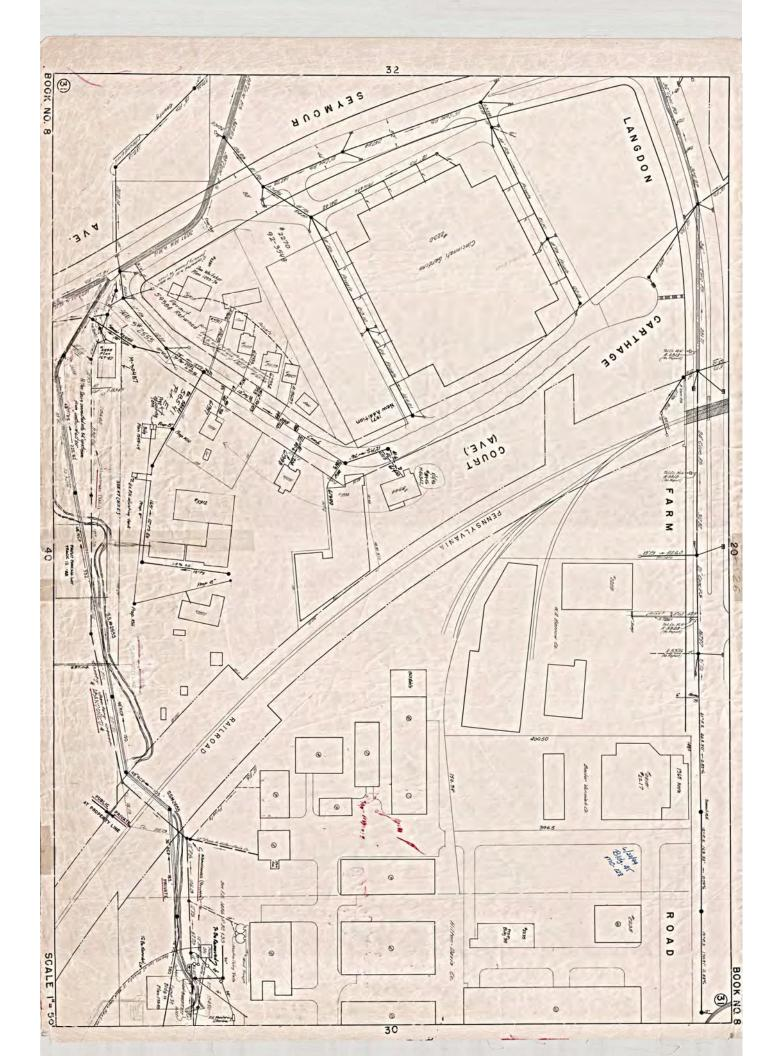
Privacy Notice: This message and any attachment(s) hereto are intended solely for the individual(s) listed in the masthead. This message may contain information that is privileged or otherwise protected from disclosure. Any review, dissemination or use of this message or its contents by persons other than the addressee(s) is strictly prohibited and may be unlawful. If you have received this message in error, please notify the sender by return e-mail and delete the message from your system. Thank you.





60 0 60 120 180 Feet

DATE: 03/03/2016 02:06:40



Appendix 8

Environmental Professional and Site Assessor Qualifications



Jane Allan, Ph.D. Project Manager/Project Engineer

Ms. Allan is a civil engineer with 16 years experience in environmental consulting and 8 years of research experience in the area of transport and remediation of contaminants in the subsurface. Ms. Allan's consulting experience includes due diligence associated with commercial and industrial property transactions, site investigation and remedial actions. Her research experience focused on the construction and monitoring of pilot scale studies on migration of chlorinated solvents and remediation using soil vapor extraction. Ms. Allan is currently involved in both the technical coordination and project management of environmental projects that address soil, groundwater and indoor air issues.

EDUCATION

- Ph.D., Environmental Science and Engineering, Oregon Graduate Institute of Science and Technology;
 1995
- B.A.Sc., Civil Engineering, University of Waterloo; 1990

PROFESSIONAL REGISTRATIONS/ CERTIFICATION/ TRAINING

- Training 40-Hour Health and Safety Training: OSHA (29 CFR 1910.120)
- Hazardous Waste Supervisor Training
- Ohio EPA Voluntary Action Program, Certified Professional CP322

GENERAL EXPERIENCE

2002 - Present Project Manager/Project Engineer, Apex Companies, LLC, Cincinnati, Ohio

Responsible for performing and managing all aspects of projects, including project management, environmental assessments, engineering, remediation, technical performance, monitoring and reporting.

- Site characterization and remediation under state voluntary cleanup programs
- Management of RCRA facility undergoing clean closure of soils unit and evaluation of closure options for groundwater unit
- Management of remediation and closure of a hazardous electric arc furnace dust waste unit
- Completion of Potential Responsible Party Study
- Management of Phase I, Phase II Environmental Site Assessments and National Environmental Policy Act (NEPA) screening

1999 – 2002 Staff Engineer, IT Corporation

Managed a variety of environmental projects from the proposal stage through final reporting and provided technical support on a number of other environmental projects.

- LTM and support for closure under Ohio VAP.
- Groundwater monitoring and Tier 2 reporting to support closure under Ohio BUSTR.
- LTM and closure documentation for an NPL site in Ohio.
- Pilot testing of bioventing system at a Kentucky UST site.
- Product recovery and LTM for a Kentucky UST site.



1995 – 1998 Research Assistant, University of Stuttgart, Stuttgart, Germany

Conducted an investigation on the movement of trichloroethylene (TCE) in heterogeneous sand packings. Coauthored proposal to German funding agency and managed all elements of the project.

- Constructed bench scale models of heterogeneous sand aquifers
- Carried out bench scale studies on the migration of TCE
- · Evaluated a numerical model for upscaling of multiphase flow

1990 – 1995 Graduate Research Assistant, Oregon Graduate Institute of Science and Technology, Portland, Oregon.

Carried out a study on mass transfer limitations during soil vapor extraction (SVE) in a heterogeneous porous medium.

- Construction of a technical scale model heterogeneous aquifer system
- Monitored a controlled DNAPL release using a variety of instrumentation
- Monitored flow and transport using tracer test
- Evaluated system performance using pilot test results
- Verified an existing multiphase flow and transport model.

PROJECT EXPERIENCE

Site Closure

Managed site assessment, remediation/risk mitigation and reporting activities for several former dry cleaning sites undergoing closure through state voluntary cleanup programs in Ohio, South Carolina, Kentucky, Tennessee and Indiana. Included interpretation of data and coordination with agency representatives.

Provided technical support during development of the remediation work plan for closure of RCRA facility that operated as a former lead smelting facility. Continue to provide technical support with evaluation of remediation options for achieving groundwater cleanup criteria for secondary MCLs and remediating acidic groundwater.

Completed closure of a hazardous electric arc furnace dust waste unit at an active steel casting facility in central Ohio. Developed and implemented sampling plan to delineate the extent of contaminated soils. Oversaw excavation and prepared closure documentation. Closure of the waste unit was received by Ohio EPA.

Assisted in development of a Closure Plan for Ohio EPA closure of a former waste pile area at an active chemical manufacturing facility in central Ohio.

Groundwater Sampling and Reporting

Managed groundwater sampling and reporting activities for a National Priority List (NPL) site in central Ohio, and provided technical support for other site reporting requirements. Provided litigation support for the client. Prepared final documentation for delisting of the site. The site has been removed from the NPL.

Coordinated maintenance activities for a Voluntary Action Program (VAP) site in central Ohio, and provided technical support for VAP reporting for the site. Prepared redevelopment packages and presentation materials for public meetings.

Completed post-closure groundwater sampling and reporting activities for a closed RCRA facility in Jacksonville, Florida. Quarterly reporting included statistical analysis in conformance with RCRA requirements.



UST Investigation and Remediation

Managed two underground storage tank closure projects overseen by Kentucky Department of Environmental Protection. One included conducting a feasibility study to evaluate the use of natural attenuation and bioventing at an active railroad facility. The other UST project involved free product recovery and quarterly groundwater sampling. A no further action letter was issued for this site.

Managed an Ohio Bureau of Underground Storage Tank Regulations (BUSTR) site, including groundwater sampling and reporting, and preparation of Tier 1 and Tier 2 Evaluations, and Remedial Action Plan. A no further action letter was issued for the site.

Potential Responsible Party Study – California

Implemented historical records review, records search, and groundwater investigation in right-of –ways using cone penetrometer. Groundwater samples were collected and analyzed in an effort to identify the potential source of contamination affecting a downgradient housing area at Moffett Federal Airfield. Groundwater concentration distribution indicated that the contamination was rising from a lower aquifer that was contaminated by a known upgraditnt Superfund Site.

Bioavailability Study, Florida

Developed bioavailability work plan and implemented study to evaluate mineral forms of lead and arsenic in soils at the Site and off-Site areas. The results of in-vitro extraction tests on soils were used to determine whether lead and arsenic in the soils were in a form that is bioavailable and justified the development site-specific risk-based cleanup levels that were higher than default cleanup levels. The study was conducted to limit the scope of off-site environmental issues.

Due Diligence

Project Manager for due diligence on commercial and industrial property transactions. In addition to Phase I ESAs and Property Condition Assessment reports, work includes conducting Phase II ESAs involving soil gas, sub-slab, soil and groundwater sampling at industrial properties and commercial properties with potential releases from dry cleaners and former service stations.

Military Housing Privatization, California

Provided comprehensive environmental services associated with privatization of military housing at Moffett Air Force Base, Fort Irwin and Camp Parks. Work included preparation of Phase I and Phase II ESAs, hazardous material surveys and O&M plans, abatement oversight, mold inspections and O&M plans, indoor air quality study to assess vapor intrusion, and Environmental Management Plans. Developed and implemented Monitoring Well Replacement and Initial Sampling Work Plan under US EPA oversight.

<u>Phase 1 and NEPA reports for Telecommunications Providers - Ohio, Indiana, Kentucky, and Pennsylvania</u>

Responsible for all client contacts and due diligence reporting required for the sitting of cellular tower antenna in various states in the Midwest. Managed and conducted NEPA screening for several telecommunication providers. All NEPA screenings included submittal to State Historic Preservation Offices (SHPO) for concurrence of no adverse effect on historic properties. Some NEPA screenings included follow-up evaluation for wetland delineation and associated permitting, or endangered species surveys. Assisted in the negotiation of a Memorandum of Agreement with Indiana SHPO to mitigate adverse impact to historic properties.

Landfill Monitoring Statistics

Provided statistical analysis of semi-annual monitoring for a landfill in northern Ohio. Completed statistical analyses of past and present data to determine if a statistically significant increase occurred indicating a release from the landfill.

Waste Water

Performed and reported on a treatability study for the removal of color from landfill leachate in Kentucky.



Drinking Water

Performed and reported on a survey of cross-connection and backflow prevention in water distribution system for a several facilities in lowa.

Emergency Response

Coordinated emergency response cleanup for a number of small mercury spills at a local utility company.

PUBLICATIONS

 Allan, J.E., J. Ewing, R. Helmig and J. Braun Scale, Effects in Multiphase Flow Modeling; The First International Conference on Remediation of Chlorinated and Recalcitrant Compounds, Monterey California, 1998.



Adam E. Flege, P.G. Senior Geologist

Mr. Flege has 13 years of environmental consulting and project management experience in site investigation, site closure, site remediation, vapor intrusion assessment and mitigation, and due diligence for residential, commercial and industrial clients. Mr. Flege has been involved with and managed a wide range of projects, including Phase I and II Environmental Site Assessments, Vapor Intrusion Assessments, and Underground Storage Tank Closure Assessments with a diverse client base, including commercial, industrial, and government clients.

EDUCATION

M.S., Structural Geology, University of Cincinnati, 2001 B.S., Geology, University of Cincinnati, 1999

PROFESSIONAL REGISTRATIONS/ CERTIFICATION/ TRAINING

- Professional Geologist, Kentucky, #2377
- Registered Professional Geologist, Georgia, PG002112
- OHSA HAZWOPR 40-hour training and 8-hour refresher

PUBLICATIONS

- "Sulfate Reduction in Five Construction Wetlands Receiving Acid Mine Drainage", MS Thesis, 2001.
- "Sulfur Isotopes as Indicators of Remediation Efficacy in Constructed Wetlands Receiving Acid Mine Drainage", Indiana Geological Survey Special Report 72, 2012.

GENERAL EXPERIENCE

2010 - Present	Senior Geologist - Apex Companies, LLC
2007 - Present	Adjunct Professor - Miami University, Hamilton/Middletown/VOA, Ohio
2007 – 2010	Geologist - WESTECH Environmental Solutions, Cincinnati, Ohio and
2005 – 2007	Geologist – Parsons, Cincinnati, Ohio
2001 – 2005	Geologist – SRW Environmental Solutions, Cincinnati, Ohio

REPRESENTATIVE PROJECTS

Drycleaner Investigation and Remediation in Marietta, Georgia

Managed the investigation and remediation of chlorinated solvent impact from a former full-service drycleaner in a tenant space in a shopping center in Marietta, Georgia. The investigation involved soil, groundwater, sub-slab vapor, and soil-gas sampling inside and around the drycleaner tenant space. Remediation activities involved source removal by excavation of impacted soils from inside the drycleaner tenant space, and groundwater remediation by in-situ chemical oxidation of existing drycleaning solvent impact by sodium hydroxide activated sodium persulfate. Vapor Intrusion was mitigated by installation of a sub-slab depressurization system. The assessment and remediation activities at the site prevented the site from being listed on the hazardous site inventory list in Georgia.

Environmental Assessment of a Brownfield Cleanup Program site in Jamestown, New York.

Managed the investigation of the release of chlorinated solvents from two former drycleaners in an onsite tenant space and an offsite tenant space of a shopping center in Jamestown, New York. The investigation involved soil boring and monitoring well installation, soil and groundwater sampling,

Adam Flege Resume Page 2

indoor air, soil-gas, and sub-slab vapor sampling. Prepared cost proposals and work scopes, the Brownfield Cleanup Program application, the Investigation Work Plan, the Interim Remedial Action Plan involving the installation of a sub-slab depressurization system, the Source Area Investigation Work Plan, and the Groundwater Delineation Work Plan.

Vapor Intrusion Mitigation at a Former Drycleaner in Columbus, Ohio

Managed the investigation of the release of chlorinated solvents from a former drycleaner in a tenant space of a strip mall in Columbus, Ohio. The investigation involved soil boring and monitoring well installation, soil and groundwater sampling, sub-slab vapor sampling, and Johnson Ettinger vapor intrusion risk modeling. Oversaw the installation of a sub-slab depressurization system to mitigate the risk of vapor intrusion into the tenant space.

RCRA Closure of a Former Lead Smelting Facility in Jacksonville, Florida

Helped to prepare a RCRA Closure Report for a \$24 million site remediation project in Jacksonville, Florida for submittal to the Florida Department of Environmental Protection. Summarized and compiled project specifics including excavation of lead and arsenic impacted soils, treatment of these soils through ex-situ mixing with a soil stabilization reagent, off-site disposal as a non-hazardous waste, and confirmation soil sampling. Tracked the \$24 million budget from project start up through completion providing weekly updates of project budget status and prepared monthly invoices.

Phase II Property Assessment of an Ohio EPA VAP Site in Middletown, Ohio

Designed a Phase II Identified Area Sampling Plan at an industrial facility in Middletown, Ohio as part of the preparation of a State of Ohio Voluntary Action Program NFA Letter. The Phase II Sampling Plan included evaluating the direct-soil contact, groundwater ingestion, and soil/groundwater to indoor air exposure pathways and involved the collection of environmental media including soil, groundwater, and sub-slab vapor/indoor air. Prepared the Phase II Property Assessment Report documenting property assessment results and the exposure pathway evaluation.

Remediation of Lead Impacted Soils at an Ohio EPA VAP Site in Middletown, Ohio

Designed, implemented, and oversaw the remediation of lead impacted soils through in-situ soil stabilization at an industrial facility in Middletown, Ohio as part of a State of Ohio Voluntary Action Program Cleanup. Portland cement was mixed with approximately 2,200 cubic feet of soil in-situ and allowed to cure for 48 hours prior to removal and offsite disposal. Performed post-remediation soil sampling and oversaw offsite disposal of resulting non-hazardous soils.

Investigation and Remediation of Chlorinated Solvent Impact at a Former Dry Cleaning Facility in Lexington, Kentucky

Implemented investigation of soils impacted with chlorinated solvents from a former dry cleaning facility at a retail shopping center in Lexington, KY. Prepared a Remedial Action Plan specifying soil removal using a mini-excavator and hand digging methods from an area behind the former drycleaner crossed by several utility trenches, including an active gas line, water line, irrigation line, sanitary sewer main and sewer laterals. Performed post-excavation in-situ bioremediation of the excavation cavity walls through an application of CL-OUT. Performed post-excavation confirmation soil sampling and waste profile sampling. Performed waste characterization and permitting of hazardous soils and oversaw offsite disposal. Managed project during investigation, remediation, and surface restoration activities.

Investigation and Bioremediation of Chlorinated Solvent Impact at a Kentucky Brownfield Cleanup Program Site in Erlanger, Kentucky

Implemented investigation of soils, groundwater, and sub-slab vapor impacted with chlorinated solvents from the historical use of the property as a drycleaner in Erlanger, KY. Performed sub-slab vapor sampling and Johnson Ettinger Modeling to characterize the soil/groundwater to indoor air exposure pathway. Prepared a Remedial Action Plan for in-situ bioremediation of impacted groundwater beneath the former drycleaner to address the vapor intrusion issue. Performed 3 monthly injections of CL-OUT into fixed injection points installed on 10-foot centers throughout the former drycleaner building. Performed post-injection sub-slab vapor and groundwater sampling to



Adam Flege Resume Page 3

confirm bioremediation progress. Managed project during investigation, remediation, and post-remediation sampling.

Investigation and Remediation by Chemical Oxidation of Chlorinated Solvent Impact at a Former Metal Fabrication Facility in Fairfax, Ohio

Implemented investigation of soils and sub-slab vapor impacted with chlorinated solvents from a former metal fabrication and parts cleaning facility in Fairfax, Ohio. Performed sub-slab vapor sampling and Johnson Ettinger Modeling to characterize the soil to indoor air exposure pathway. Prepared a Remedial Action Plan for in-situ chemical oxidation of the impacted soils beneath the former metal fabrication facility to address the vapor intrusion issue. Performed two monthly injections of Regen-Ox into fixed injection points installed on 15-foot centers throughout the facility. Performed post-injection sub-slab vapor sampling to confirm chemical oxidation remediation success.

Investigation of Chlorinated Solvent Impact at a Former Industrial Facility in Blue Ash, Ohio

Implemented investigation of soils and sub-slab vapor impacted with chlorinated solvents from an upgradient offsite source in Blue Ash, Ohio. Prepared a Remedial Action Plan proposal recommending mitigation of the vapor intrusion issue with a sub-slab depressurization system utilizing horizontal vacuum extraction trenches installed through the building's foundation beneath the concrete slab.

Excavation Management at an Ohio EPA VAP Site in Hamilton, Ohio

Managed portions of the remediation of a heavy metals impacted Site in Hamilton, Ohio as part of an Ohio EPA Voluntary Action Program Cleanup. Coordinated excavation locations using historical aerial photographs and onsite surveying of existing features along the perimeter of the demo'd site. Monitored and coordinated with excavation subcontractors and haulers during daily remediation activities. Oversaw onsite concrete crushing, waste characterization and removal, and site restoration activities.

Emergency and Time Critical Response Groundwater Investigation in Dayton, Ohio

Performed oversite of monitoring well installation using sonic drilling methods in response to an existing chlorinated solvent groundwater plume in Dayton, Ohio. Performed vertical profile groundwater sampling to characterize the location of chlorinated solvents in the underlying aquifer.

Kentucky Underground Storage Tank Gas Station Investigations throughout Kentucky

Performed UST Closures, Site Checks, and Site Investigations at over 20 Kentucky UST Branch facilities throughout the Commonwealth. Managed all client coordination and oversaw field activities, scheduling, report preparation and UST Branch notification/coordination.

